# Environmental Report



# Breinton Neighbourhood Area

July 2015



# Contents

Non-technical summary

1.0	Introduction	2
2.0	Methodology	5
3.0	The SEA Framework	7
4.0	Appraisal of Objectives	11
5.0	Appraisal of Options	13
6.0	Appraisal of Policies	14
7.0	Implementation and monitoring	16
8.0	Next steps	17
Appen Appen	dix 1: Initial SEA Screening Report dix 2: SEA Scoping Report incorporating Tasks A1, A2, A3 and A4 dix 3: Responses to Scoping Report consultation dix 3a: Responses to Draft Environmental Report consultation	

Appendix 4: SEA Stage B incorporating Tasks B1, B2, B3 and B4 Appendix 5: Environmental Report checklist Appendix 6: Feedback on Draft Environmental Report consultation

## Non-technical summary

Strategic Environmental Assessment (SEA) is an important part of the evidence base which underpins Neighbourhood Development Plans (NDP), as it is a systematic decision support process, aiming to ensure that environmental assets, including those whose importance transcends local, regional and national interests, are considered effectively in plan making.

Breinton Parish Council has undertaken to prepare an NDP and this process has been subject to environmental appraisal pursuant to the SEA Directive. Breinton is a small parish immediately west of Hereford city, covering an area of 667 hectares mainly south of the A438 and north of the River Wye throughout its length.

The Breinton NDP includes 9 objectives, which are designed to deliver the overarching vision on the ground, and it is intended that these objectives will be supported by 18 criteria based planning policies; no site allocations are proposed here. A range of alternative options were considered prior to reaching a decision over the format of the earlier draft plan.

The environmental appraisal of the Breinton NDP has been undertaken in line with the Environmental Assessment of Plan and Programmes Regulations 2004. Stage A of the SEA process involved Scoping and Stage B provided a review and analysis of the NDP. Stage C involved preparing a Draft Environmental Report and Stage D comprised a formal consultation on both this and the Draft Plan itself.

The NDP was then refined by the NDP steering group to reflect feedback from consultation on the Draft Plan and Draft Environmental and Habitat Regulations Assessment (HRA) Reports, as well as the proposed Main Modifications to the Herefordshire Local Plan (Core Strategy). None of these refinements materially affected the outcomes of Stage B of the SEA process, as they did not involve the introduction of new policies or change the overall aims and objectives of the existing planning policies, although some have changed order and feature earlier than they did in the draft plan. In general, the refinements related to the composition of certain sentences and phrases, minor points of accuracy in relation to technical information and references to evidence base studies and other documentation. The recommendations of statutory consultees have been incorporated where necessary, too.

On that basis, the conclusion set out in the Draft Environmental Report remains valid. That is, the Breinton NDP is in general conformity with both national planning policy contained in the National Planning Policy Framework and strategic policies set within the Herefordshire Local Plan (Core Strategy). Nor does it propose any growth that would be over and above that prescribed by strategic policies. Therefore no changes to the NDP are recommended as a result of the SEA.

Habitat Regulations Assessment (HRA) screening has been carried out as the Parish falls within the catchment for the River Wye, which is a European site (Special Area of Conservation). The HRA assesses the potential effects of the NDP on the River Wye SAC.

Once made (adopted) by Herefordshire Council, the effects of the policies within the Breinton NPD will be monitored annually via the Council's Authority Monitoring Report (AMR).

# 1.0 Introduction

- 1.1 This report forms the Strategic Environmental Assessment (SEA) of the Breinton Neighbourhood Development Plan (NDP).
- 1.2 The Breinton NDP does not propose any site allocations; whilst the settlement of Breinton is targeted for proportional growth in Policy RA1 of the Herefordshire Local Plan (Core Strategy), the NDP identifies windfalls as the principal mechanism for delivering the residual housing target. The NDP also provides general policies for guiding future development across the parish as a whole.

# Purpose of the SEA

- 1.3 SEA is a requirement of EC Directive 2001/42/EC (the SEA Directive) which requires the assessment of the effects of certain plans and programmes on the environment to ensure that the proposals in that plan or programme contribute to the achievement of sustainable development.
- 1.4 The Directive was transposed into domestic legislation through the Environmental Assessment of Plans and Programmes Regulations 2004 and which applies to plans with significant environmental effects.
- 1.5. A screening opinion was carried out on the Breinton NDP and it concluded that due to the range of environmental designations in and around the parish, there may be significant environmental effects and consequently an SEA would be required.

# **About Breinton**

- 1.6 Breinton is a small parish immediately west of Hereford city. The parish covers an area of 667 hectares mainly south of the A438 and north of the River Wye throughout its length.
- 1.7 In spite of its proximity to Hereford, the parish is very rural away from the ribbon development along the A438 and has experienced limited expansion over previous plan periods; hence it is sparsely populated with a density of 1.3 persons per hectare.
- 1.8 The neighbourhood area boasts many natural features, with 21 Special Wildlife Sites and 24 Sites of Importance to Nature Conservation either within or bordering the parish. There are numerous built heritage assets, too, including listed buildings, Scheduled Monuments and non-designated assets.
- 1.9 The vision for Breinton in 2031 is as follows:

"To develop Breinton as a sustainable, rural parish, essentially producing food and providing vital opportunities for informal, outdoor recreation and tourism through enhancing its outstanding natural environment and green infrastructure assets for the benefit of local residents and visitors from Hereford City and further afield".

- 1.10 The 9 NDP objectives which underpin this vision are:
  - 1. To promote a level of housing growth to help meet the indicative housing target for Herefordshire that is proportionate to the size of Breinton parish and it's settlements so that the parish retains it's essentially rural character.
  - 2. To ensure that new housing developed in Breinton over the plan period provides a suitable range of tenures, types and sizes of homes so that opportunities are provided for local people of all ages to continue to live in the parish.
  - 3. To promote the highest possible environmental standards, by encouraging landowners and developers to exceed minimum standards required by existing regulations.

- 4. To protect the best quality agricultural land and soils as scarce national resources and support the growth of local agriculture and extensive fruit growing, by wherever possible using farming methods and practices that protect the environment and preserve the distinctive rural landscape of this part of Herefordshire.
- 5. To protect Breinton parish's limited community assets and to encourage provision of additional, appropriate community assets.
- 6. To protect and improve a network of links to, from and within Breinton.
- 7. To continue as an area free of chemical, airborne, noise or light pollution on the boundary of Hereford City: providing recreational opportunities including walking, running, cycling, riding and river based activities in exceptional countryside.
- 8. To protect and enhance the traditional heritage and landscapes such as the parish's designated and non-designated heritage assets, traditional orchards, hedges, low density, dispersed settlement pattern, and fine rural views including along the Wye and to the Black Mountains.
- 9. To support the growth of existing businesses.

# **Context of Neighbourhood Plans**

- 1.11 NDPs are a relatively new type of planning document that form a key part of the Government's localism agenda. They enable local communities to develop plans that reflect local aspirations, in accordance with strategic policies.
- 1.12 The Breinton NDP must therefore conform to national planning policy set within the NPPF and strategic level local policy including the Herefordshire Local Plan (Core Strategy).
- 1.13 The Herefordshire Local Plan (Core Strategy) was submitted to the Secretary of State for Independent Examination on 23 September 2014. Public hearings (Examination in Public) were held from 10 to 25 May2015 and some modifications to the Plan will be proposed, in order to ensure its soundness. These proposed Main Modifications were subject to a six week consultation which ran from 20 March to 22 May2015. This consultation process concerned the proposed modifications to the Plan that arose as a result of the EiP in general, and the hearing in particular. The plan will be adopted at an as yet unspecified date in 2015, subject to the EiP outcome.
- 1.14 The Saved Policies of the Herefordshire Unitary Development Plan (UDP) will be used as the basis for determining planning applications until such time as the Local Plan (Core Strategy) is adopted by the Council, unless material considerations indicate otherwise.
- 1.15 Paragraph 2016 of the NPPF and Planning Practice Guidance set out the weight that may be given to relevant policies in emerging plans, including NDPs, and indicated that weight can be given to relevant policies in emerging NDPs according to:
  - The stage of preparation of the emerging plan (the more advanced the preparation, the grater the weight that may be given);
  - The extent to which there are unresolved objections to relevant policies (the less significant the unresolved objections, the greater the weight that may be given); and
  - The degree of consistency of the relevant policies in the emerging plan to the policies in this Framework (the closer the policies in the emerging plan to the policies in the Framework, the greater the weight that may be given).
- 1.16 This part of the NPPF is reinforced by Planning Practice Guidance published in March 2014, which is clear that an emerging NDP may be a material planning considered once it has reached submission/local authorities publication stage (Regulation 16). This is reinforced by recent ministerial statements and case law (West Sussex), all of which have demonstrated that an emerging NDP may be a material consideration at the end of the local authority publication stage.

- 1.17 Table 4.21 of the Local Plan (Core Strategy) lists Breinton among the settlements which it considers to be sustainable locations for growth in line with the provisions of Policy RA2.
- 1.18 Once made (adopted) by Herefordshire Council, the Breinton NDP will have a role in guiding future development proposals within the Parish, by setting out policies against which planning applications will be determined.

# Structure of SEA

- 1.19 The structure of the document is as follows:
  - Section 2 Explains the SEA methodology and summarises the comments received in respect of the SEA Scoping Report
  - Section 3 Introduces the Breinton NDP objectives and the SEA framework
  - Section 4 Appraises the objectives set within the NDP against the SEA framework
  - Section 5 Appraises the options set within the NDP against the SEA framework
  - Section 6 Appraises the policies set within the NDP against the SEA framework
  - Section 7 Discusses the implementation and monitoring of the NDP
  - Section 8 Concludes the SEA report by outlining next steps

# 2.0 Methodology

- 2.1 The SEA process comprised several stages and which are summarised, in some detail, below.
- 2.2 Stage A involved 4 tasks and culminated in a Scoping Report:
  - *Task A1:* Identified and reviewed relevant policies, plans and programmes and environmental protection objectives from European, National and Local sources.
  - *Task A2:* Collected baseline information to provide a picture of past, present and likely future conditions within the area. This helped to establish indicators which will be used to monitor the effects and performance of the Breinton NDP.
  - *Task A3:* Focused on the environmental issues identified from the baseline, highlighting key issues and problems within the neighbourhood area.
  - *Task A4:* Used the information gathered from Tasks A1-A3 to develop a set of SEA objectives, sometimes referred to as the 'sustainability framework'.
  - *Task A5:* Collated the results of Tasks A1-A4 within a Scoping Report, a document which was subject to a statutory 5 week consultation.
- 2.3 Stage B involved 4 tasks and assessed the effects of the NDP.

N.B. There is no evidence within the NDP that alternative options were considered prior to launching in to the drafting of the plan and so it was impossible to undertake this element of the SEA.

- Task B1: Tested NDP Objectives against the SEA Objectives
- Task B2: Developed and refined the NDP policies.
- Task B3/B4: Predicted and evaluated the significant effects of the NDP
- 2.4 Stage C involved preparing a Draft Environmental Report. This report presented information compiled during Stage B of the SEA process and formed the Draft Environmental Appraisal of the NDP. It accompanied the Draft Plan during its formal Regulation 14 consultation with people who live, work and carry out businesses in the neighbourhood area, as well as statutory bodies listed in the Neighbourhood Planning (General) Regulations 2012.
- 2.5 Producing the Draft Environmental Report was therefore a legal requirement and the submission of this report to Herefordshire Council formed Stage D of the SEA process.
- 2.6 This Final Environmental Report represents the last stage of the SEA process, save for any changes made following the formal Regulation 16 local authority consultation.

### **Scoping Report Consultation**

- 2.7 With regard to the SEA scoping assessments, documents A1 to A4 were completed by a Herefordshire Council Planning Officer and sent to the Parish Council for comment, in readiness for a 5 week consultation with statutory bodies, pursuant to the Environmental Assessment of Plans and Programmes Regulations 2004.
- 2.8 After the document was approved by the Parish Council, the Breinton SEA Scoping Report was available to four<sup>1</sup> statutory bodies for consultation from 18 June to 23 July 2014.

This document is copyright of Herefordshire Council.

<sup>&</sup>lt;sup>1</sup> Statutory consultation bodies: Natural England; English Heritage; Environment Agency Natural Resources Wales

Please contact the Neighbourhood Planning team if you wish to reuse it in whole or part

### **Consultation outcomes from Statutory Consultees**

- 2.9 The consultation resulted in 2 responses, both of which are attached at Appendix 3.
- 2.10 Both responses were collated and incorporated within this document where relevant.

**Natural England:** List six further documents which should be reviewed as part of SEA Task A1. Also recommend that additional baseline data be sourced in respect of SSSIs, wildlife habitats, landscape character and the quality of agricultural land. The response is clear that a full HRA screen should be carried out due to proximity of the River Wye Special Area of Conservation.

Response: The six documents referred to have been added to A1 and further baseline data has been incorporated at A2.

**English Heritage:** Made general comments in relation to a range of Scoping Reports which were consulted on at the same time. Suggested that 'heritage assets' be defined and given greater coverage, as opposed to focusing solely on designated assets. Several changes to the wording of certain targets and indicators are suggested, too.

Response: Changes to the wording of relevant indicators and targets have been incorporated into A2 and A4.

Environment Agency: No comments received

Natural Resources Wales: No comments received

### **Draft Environmental Report consultation**

- 2.11 The Draft SEA was consulted on for a 6 week period between 16 February and 30 March 2015. The three statutory bodies listed above were consulted and comments received from two of these can be found in Appendix 3a, with a summary provided at Appendix 6.
- 2.12 The document was available on Herefordshire Council's website for comment during the period highlighted above, but representations were sent to the Parish Council. However, apart from the comments received from one statutory consultee, none of the representations were directed at content or structure of the Draft Environmental Report.
- 2.13 None of the respondents to the consultation disputed or requested an amendment to the SEA of the Breinton NDP and Natural England made clear that the Draft Environmental Report satisfies the requirements of the relevant legislation and regulations, and concur with its conclusions.

# 3.0 The SEA Framework

- 3.1 As mentioned previously, Stage A of the SEA identifies and reviews relevant policies, plans and programmes and environmental protection objectives from European, National and Local sources (refer to Table A1 in Appendix 2 for details of those documents that were reviewed in completing Stage A of SEA on the Breinton NDP).
- 3.2 The requirement to undertake this 'context review' is contained in Annexes 1(a) and (e) of the SEA Directive which states that an Environmental Report should include:

"...an outline of the contents, main objectives of the plan or programme and relationship with other relevant plans and programmes" and

"...the environmental protection objectives, established at international, Community or Member State level, which are relevant to the plan or programme and the way those objectives and any environmental considerations have been taken into account during its preparation"

### **Policy context**

- 3.3 The Breinton NDP will deliver the Local Plan (Core Strategy) at parish level by adding locally specific detail to strategic policies. As a consequence, the Scoping Report for the NDP was based on the context review Herefordshire Council undertook for its Local Plan (Core Strategy).
- 3.4 The results of this assessment (context review) provide the source of the local baseline data and have been incorporated into the SEA framework. It should be noted that:
  - No list of policies, plans and programmes can ever be exhaustive and that Herefordshire Council has selected those considered to be of particular relevance to the planning system;
  - New or revised plans and policies can emerge during the SEA process
- 3.5 The following plans, policies and programmes have been reviewed and, where appropriate, incorporated within the SEA Framework objectives:
  - The EC Conservation of Habitats and Species Regulations (2010) These regulations transpose the Habitats Directive in England, Wales and to a limited extent Scotland by ensuring that activities are carried out in accordance with the Habitats Directive, which is to protect biodiversity through the conservation of natural habitats and species of wild flora and fauna.
  - The EC Water Framework Directive (2000) Commits all EU member states to achieve good qualitative and quantitative status of all water courses by 2015
  - The Wildlife and Countryside Act (1981) The major legal instrument for wildlife protection in Britain, although other significant acts have been passed since. It has numerous parts and supplementary lists and schedules many of which have been amended since publication.
  - Biodiversity 2020: A strategy for England's wildlife and ecosystem services (2011) -Forms part of the UK's Post-2010 Biodiversity Framework by setting out England's contribution towards the UK's commitments under the United Nations Convention of Biological Diversity.
  - The Countryside and Right of Way Act (2000) Creates a statutory right of access on foot to certain types of open land, to modernise the public rights of way system, to strengthen nature conservation legislation, and to facilitate better management of AONBs

- The Natural Environment and Rural Communities Act (2006) Designed to help achieve a rich and diverse natural environment and thriving rural communities through modernised and simplified arrangements for delivering Government policy.
- *Revised EU Sustainable Development strategy* (2009) Sets out a single strategy on how the EU will more effectively meet its long-standing commitment to meet the challenges of sustainable development.
- National Planning Policy Framework (NPPF) (2012) Consolidates the suite of PPG/PPS into one succinct planning policy document.
- *Planning Practice Guidance (2013)* Sets out the vision, objectives and policies for the Herefordshire Local Plan (Core Strategy), which will guide development across the county up to 2031.
- *Herefordshire Local Transport Plan 3 (LTP) 2013-2015* Sets out the Council's strategy for supporting economic growth, social inclusion and reducing the environmental impacts of transport, as well as the program of investment for the period April 2013 to April 2015.
- Understanding Herefordshire Report (2014) Important to understand the place such as the local economy natural and built environment in which people live, learn and work as part of understanding their quality of life. Enable development for economy and housing to required levels and growth should be supported by sustainable transport measures.
- *Malvern Hills AONB Management Plan 2009-2014 (2009)* Identifies the issues and challenges facing the special features of the area and contains 24 guiding principles and 46 strategic objectives which will help address them.
- Wye Valley AONB management Plan 2009-2014 (2009) The Management Plan is the prime document which sets out the vision for the area and the priorities for its management.
- *Herefordshire Economic Development Strategy 2011-2016* Aims to increase the economic wealth of Herefordshire by setting out proposals and to support business growth up to 2016.
- *Herefordshire Employment Land Study (2012)* Includes employment land assessments for the plan period 2011-2031. The study includes Quantitative and Qualitative assessments of employment land, assessment of market demand and need, as well as providing forecasts and recommendations for future employment need over the plan period.
- Herefordshire Strategic Housing Land Availability Assessment (SHLAA) (2009) The SHLAA aims to justify site allocations in plans by:
  - o Identifying sites which are capable of delivering housing development
  - o Assessing sites for their housing potential; and
  - Predicting when a site could be developed for housing.
- Herefordshire Local Housing Market Assessment (LHMA) (2013) Builds on an earlier Strategic Housing Market Assessment (SHMA) developed for Herefordshire and Shropshire. Its purpose is to inform the Local Plan's policies regarding housing need and demand (for market and affordable housing) within each of the 7 Housing Market Areas (HMAs) in Herefordshire between 2011 and 2031.

- *Herefordshire Local Housing Requirements Study (2012)* Technical assessment of the housing market and potential future local housing requirements which supports planning policy regarding the amount of growth, housing tenure and housing type needed within Herefordshire up to 2031.
- *Herefordshire Rural Housing Background Report (2013)* Provides the justification for the proportional housing growth targets outlined in the Core Strategy
- Herefordshire Draft Gypsies and Travellers Assessment (2013) Assesses the accommodation needs of Gypsies and Travellers across Herefordshire.
- *Herefordshire Local Biodiversity Action Plan (2007)* Focuses conservation efforts on the areas within Herefordshire that will result in the greatest benefit for ecological networks, habitats and species.
- *Building Biodiversity into the LDF (2009)* Provides the Council's Local Plan (Core Strategy) with evidence in respect of biodiversity and geodiversity, identifying both opportunities and constraints across Herefordshire.
- *Herefordshire Green Infrastructure Strategy (2010)* Develops a framework of natural and culturally important features and functions so that planning for a sustainable future is at the heart of planning within Herefordshire.
- *Renewable Energy Study (2010)* Assesses the energy demand within Herefordshire and the ability for the county to accommodate renewable and low carbon energy technologies.
- Herefordshire Playing Pitch Assessment (2012) Produces a strategic framework, audit and assessment and needs analysis of outdoor sports pitches and facilities for Herefordshire. The document arises as a result of a recommendation in the Herefordshire and Worcestershire Sports Facilities Framework to develop local standards for playing fields and sports pitches throughout Herefordshire.
- Open Spaces Study (2006) The 2006 space audit and assessment of need is a snap shot of the quality, quantity and distribution of open space across Herefordshire.
- *Play Facilities Study (2012)* The Play Facilities Study 2012 updates the previous play facilities analysis under the Open Spaces Study 2006 and provides guidance and a framework for the development, delivery and continued sustainability of providing new and improved play facilities for children and young people in Herefordshire to 2031.
- Strategic Flood Risk Assessment (SFRA) and Water Cycle Study (2009) The SFRA provides a summary of flood risk in Herefordshire to inform the location of future development. The Water Cycle Study examines how water resources and water supply infrastructure, wastewater treatment, water quality, sewerage and flood risk could constrain growth across Herefordshire.
- 3.6 Appendix 1 of the Breinton Plan Scoping Report provides additional detail on the Plans, Policies and Programmes mentioned above and identifies the implications for the SEA and NDP.

# SEA Objectives and baseline characteristics

3.7 The SEA objectives that were used at Stages A and B of the process are listed in the following table.

SEA C	bjective
1	To maintain or enhance nature conservation (biodiversity, flora and fauna)
2	To maintain or enhance the quality of landscapes and townscapes
3	To improve the quality of surroundings
4	To conserve or where appropriate enhance the historic environment and culture heritage
5	To improve air quality
6	To reduce the effect of traffic on the environment
7	To reduce contributions to climate change
8	To reduce vulnerability to climate change
9	To improve water quality
10	To provide for sustainable sources of water supply
11	To avoid, reduce and manage flood risk
12	To conserve soil resources and quality
13	To minimise the production of waste
14	To improve the health of the population
15	To reduce crime and nuisance
16	To conserve natural and manmade resources

- 3.8 The SEA objectives detailed above conform to the SEA Directive, and are derived from the Sustainability Appraisal undertaken for the Herefordshire Local Plan (Core Strategy) 2011-2031.
- 3.9 Baseline information gathered during Stage A of the SEA process provided details of the current environmental characteristics of the neighbourhood area and the status of its natural assets and features (refer to Appendix 2). This information was analysed as part of Task B2 of SEA, which looked at the extent to which the emerging NDP policies will help or obstruct these characteristics. There are four objectives for which there is no local baseline data available and therefore this provides a limitation on the baseline data and whether the NDP policies are able to move towards or away from this data, this also means that future trends cannot be predicted.
- 3.10 Following the completion of Task B2 of SEA it was apparent that the largest environmental issue within the parish, and which has an impact on the County as a whole, is water quality; the River Wye, though currently meeting all its conservation objectives, will require effective management, in order to ensure that the quality of water does not deteriorate to the point that nutrient targets are missed further downstream.
- 3.11 The NDP does not propose that sites be allocated for development and contains only criteriabased policies. On this basis, the delivery of the NDP should not exacerbate existing problems regarding water quality or have an unacceptable adverse impact, especially given that new criteria were added to housing and employment policies following the Draft Plan consultation.

# 4.0 Assessing the NDP Objectives

- 4.1 The following objectives, as set out in the NDP, aim to realise the vision for Breinton in 2031:
  - 1. To promote a level of housing growth to help meet the indicative housing target for Herefordshire that is proportionate to the size of Breinton parish and it's settlements so that the parish retains it's essentially rural character.
  - 2. To ensure that new housing developed in Breinton over the plan period provides a suitable range of tenures, types and sizes of homes so that opportunities are provided for local people of all ages to continue to live in the parish.
  - 3. To promote the highest possible environmental standards, by encouraging landowners and developers to exceed minimum standards required by existing regulations.
  - 4. To protect the best quality agricultural land and soils as scarce national resources and support the growth of local agriculture and extensive fruit growing, by wherever possible using farming methods and practices that protect the environment and preserve the distinctive rural landscape of this part of Herefordshire.
  - 5. To protect Breinton parish's limited community assets and to encourage provision of additional, appropriate community assets.
  - 6. To protect and improve a network of links to, from and within Breinton.
  - 7. To continue as an area free of chemical, airborne, noise or light pollution on the boundary of Hereford City: providing recreational opportunities including walking, running, cycling, riding and river based activities in exceptional countryside.
  - 8. To protect and enhance the traditional heritage and landscapes such as the parish's designated and non-designated heritage assets, traditional orchards, hedges, low density, dispersed settlement pattern, and fine rural views including along the Wye and to the Black Mountains.
  - 9. To support the growth of existing businesses.
- 4.2 The table below tests these NDP objectives against the SEA objectives, providing a summary of the results of Task B1 of SEA. The full results are available at Appendix 4 of this report.
- 4.3 The majority of those NDP objectives which have a relationship with the SEA framework are positively compatible with it or have a neutral effect.
- 4.4 It is impossible to appraise the full implications of NDP objectives 5, 6, 7 and 9 at this stage given the lack of detail over the exact locations of schemes that may come to fruition as a result of the implementation of these objectives (i.e. new or expanded community facilities and business premises on existing employment land).
- 4.5 Task B1 of the SEA identified the following potential conflicts between the NDP objectives and the SEA framework:
  - NDP Objective 5 conflicts with SEA Objectives 5/6/7/8
  - NDP Objective 9 conflicts with SEA Objectives 5/6/7/8
- 4.6 The potential conflicts listed above can be largely attributed to the possible rise in vehicular movements in remote locations once the NDP objectives have been realised on the ground and the attendant impacts on air quality and both contributions and vulnerability to climate change.

Key:	
+	Compatible
-	Possible conflict
0	Neutral
х	No relationship between objectives
?	Unclear, more information needed

	SEA	objec	ctives													
NDP objectives	1	2	3	4	5	6	7	8	9	10	11	12	13	14	15	16
Objective 1	+	+	+	+	+	+	+	?	?	+	0	?	?	х	х	?
Objective 2	+	+	+	+	+	+	+	?	?	?	?	?	?	Х	Х	х
Objective 3	+	+	+	+	+	х	+	+	+	+	+	+	+	+	х	+
Objective 4	+	+	+	+	+	х	+	+	?	х	+	+	+	х	х	+
Objective 5	?	?	?	?	-	-	-	-	0	0	?	?	х	+	х	?
Objective 6	?	?	?	?	?	?	х	х	х	х	х	х	?	х	х	х
Objective 7	?	?	?	?	+	+	+	+	х	х	?	?	х	х	х	?
Objective 8	+	+	+	+	+	+	+	+	0	0	0	+	х	+	х	+
Objective 9	?	?	?	?	-	-	-	-	0	0	?	?	х	+	х	?

# 5.0 Assessing the NDP Options

- 5.1 All options that were considered by the NDP steering group during the development of their plan have been assessed as part of the SEA and the summary matrix of the assessment can be found in Table B2 at Appendix 4.
- 5.2 The options covered were as follows;
  - Allocate sites for housing
  - Manage future housing using a settlement boundary
  - Allocate sites and identify a settlement boundary.
  - Manage future housing through a development management policy.
- 5.3 A 'do nothing' option was also considered, i.e. not undertaking an NDP, however this was disregarded at an early stage by the Parish Council as it was considered the majority of the community would support the work undertaken for an NDP.
- 5.4 The second option of allocating sites for housing was considered and rejected. Pursuing this option would have given greater certainty over future development within the area particularly within Breinton , where small-scale proportional growth is expected.
- 5.5 The third option of designating settlement boundaries would also have seen a positive effect on the baseline. The designation of a settlement boundary would give additional certainty and help define those areas considered as the built form and open countryside. This can aid the direction of further growth to maintain the quality of the landscape and surroundings. There is less certainty over the positive effects on the baseline as any growth with be adjudged by criteria based policy.
- 5.6 The option to designate a settlement boundary and allocate land was also favourable in terms of the SEA objectives but this too was considered and rejected.
- 5.7 The final option of producing development management criteria policies was chosen. Criteria based policy does not give the same level of certainty as the other options, as it will be more reactionary than proactive in terms of growth proposals.

NDP						В	aseline	Data/	SEA OI	ojective	es					
Policies	1	2	3	4	5	6	7	8	9	10	11	12	13	14	15	16
Option 1	х	х		х	х	х	х	х	х	х	х	х				х
Option 2	++	++		++	++	+	++	++	++	+	++	+				++
Option 3	+	+		+	+	+	+	+	+	+	+	+				+
Option 4	++	++		++	++	+	++	++	++	+	++	+				++
Option 5	+	+		+	+	+	+	+	+	+	+	+				+

# 6.0 Appraisal of the policies

- 6.1 A key part of developing a plan such as the Breinton NDP is developing a range of options and testing these, so that a preferred way forward can be selected.
- 6.2 The plan has been organised with a set of general overarching policies for the whole neighbourhood area and these emerging set of draft policies have been appraised for the purposes of Stage B of the SEA:
  - Policy B1: Housing development in Breinton
  - Policy B2: Rural exception sites
  - Policy B3: King's Acre Road to Swainshill and the A480 to Veldifer
  - Policy B4: Re-use of empty buildings for housing
  - Policy B5: Ensuring an appropriate range of tenures, types and sizes of houses
  - Policy B6: Sustainable design and energy efficiency
  - Policy B7: Protecting the best and most versatile agricultural land, soils and promoting agricultural development that protects the environment and preserves the distinctive rural landscape
  - Policy B8: Protecting existing and development of new community assets
  - Policy B9: Protecting local greenspaces
  - Policy B10: Moving around Breinton
  - Policy B11: Green infrastructure
  - Policy B12: Small scale renewable and low carbon energy schemes
  - Policy B13: Countryside recreation
  - Policy B14: Protecting the landscape
  - Policy B15: Landscape design principles
  - Policy B16: Protecting important views
  - Policy B17: Local heritage assets
  - Policy B18: Veldifer

# Stage B of SEA

- 6.3 In the context of Task B1 of SEA, the previous section of this report identified that many of the NDP objectives are compatible with the SEA framework, while others had either a neutral impact, no relationship with the SEA objectives or if needed; further information such as location of development. Additional policy safeguards within the NDP and Local Plan (Core Strategy) would help mitigate any possible conflicts.
- 6.4 With regard to Task B2 of SEA, the NDP policies were measured against both the SEA framework and the baseline characteristics identified during Stage A of the process; here, there was no baseline data available in respect of SEA Objectives 3, 13, 14 and 15. Full details of this appraisal are attached at Appendix 4.

N.B. The order of policies B2, B3, B4 and B5 within the NDP has changed since the Draft Plan stage.

6.5 The policies largely score as positive or neutral against the SEA objectives and will not, therefore, have an adverse impact on the baseline characteristics or immediate environmental impacts. This is because they are criteria based policies which only consider schemes on their own merits, as and when planning applications are submitted to the local planning authority.

						Ba	seline	Data/	SEA C	)bjecti	ves					
NDP Policies	1	2	3	4	5	6	7	8	9	10	11	12	13	14	15	16
Policy B1 <sup>2</sup>	+	+		+	+	+	+	+	?	+	+	?				+
Policy B2 (now Policy B4 in Submission Plan)	+	+		+	+	+	+	+	+	+	+	+				+
Policy B3 (now Policy B5 in Submission Plan)	+	+		+	x	x	x	x	×	x	x	x				x
Policy B4 (now Policy B2 in Submission Plan)	+	+		+	+	+	+	+	?	+	+	?				+
Policy B5 (now Policy B3 in Submission Plan)	+	+		+	x	x	x	x	x	x	x	+				+
Policy B6	+	+		+	+	+	+	+	+	+	+	+				+
Policy B7	++	++		++	+	х	+	+	Х	х	Х	++				+
Policy B8	х	++		++	+	++	++	Х	х	х	х	+				++
Policy B9	++	++		++	х	х	х	х	х	х	х	++				++
Policy B10	+	+		+	+	+	+	Х	Х	Х	х	+				+
Policy B11	+	+		+	+	х	+	+	+	Х	+	+				+
Policy B12	?	?		?	+	х	++	++	Х	+	++	х				+
Policy B13	?	?		?	?	?	?	?	0	Х	0	?				?
Policy B14	++	++		++	Х	Х	х	Х	х	х	х	+				+
Policy B15	++	++		++	х	х	х	+	+	х	+	+				+
Policy B16	++	++		++	х	х	Х	Х	Х	х	х	х				х
Policy B17	+	+		++	х	х	Х	Х	Х	Х	х	х				+
Policy B18	+	+		+	?	?	?	Х	Х	Х	х	х				х

# 6.6 There are some unknown factors, particularly where the location of specific piece of development (i.e community facilities or business units) is not yet known.

- 6.7 The results of Task B3, as shown at Appendix 4, demonstrate that the cumulative impact of the NDP policies over the course of the plan period is generally positive. Although some policies may have a neutral or uncertain impact during the first 5 years of the plan period, there is no reason why they cannot have a positive effect in the medium to long-term due to policy safeguards included in the Local Plan (Core Strategy); these safeguards should avoid or mitigate against unacceptable adverse impacts.
- 6.8 Task B4 of SEA brings together the results of earlier tasks and thus identifies the cumulative impact of the entire NDP. This task, which is also attached at Appendix 4, reveals that the objectives and policies contained in the Breinton NDP are by and large in general conformity with the Local Plan (Core Strategy), which means that the cumulative effect of the plan will contribute to the achievement of the SEA objectives.
- 6.9 None of the NDP policies are considered to be in direct conflict with or propose greater levels of growth and development than strategic policies contained in the Local Plan (Core Strategy), which themselves have undergone a full Sustainability Appraisal.

This document is copyright of Herefordshire Council.

Please contact the Neighbourhood Planning team if you wish to reuse it in whole or part

<sup>&</sup>lt;sup>2</sup> Refer to Submission Plan for policy criteria

- 6.10 As mentioned in para 3.11, Policies B1, B2, B3 and B18 were refined following the Regulation 14 Draft Plan consultation and the proposed Main Modifications to the Local Plan (Core Strategy).
- 6.11 However, it is not considered necessary to re-screen these policies to determine their effect on the baseline, as the new criteria do not materially alter the aims of the policies; they merely strengthen their stance on the need to safeguard the River Wye SAC from unacceptable adverse impacts.

# 7.0 Implementation and monitoring

- 7.1 Herefordshire Council as the Local Planning Authority should make arrangements to monitor the significant effects of implementing a neighbourhood plan.
- 7.2 Indeed, Regulation 17 of the Environmental Assessment of Plans and Programmes Regulations 2004 requires the Local Planning Authority to monitor the significant environmental effects of the implementation of any NDP that was subject to SEA, in order to identify unforeseen adverse effects at an early stage and to enable appropriate remedial actions.
- 7.3 Accordingly, Herefordshire Council will monitor outcomes from the NDP policies and the results of these will be reported in the Council's Annual Monitoring Report (AMR).
- 7.4 The AMR runs from 1 April to 31 March each year and the topics covered therein include the following:
  - Housing delivery;
  - Previously developed land
  - Housing completions
  - Affordable housing conditions
  - Employment land delivery.

# 8.0 Next steps

- 8.1 The next step is to finalise the NDP and related documents and submit it for examination.
- 8.2 The NDP steering group anticipate that the NDP will be subject to Referendum at an as yet unspecified date in 2015 and hope that the plan will be Made early in 2016.
- 8.3 Any changes made to the NDP as a consequence of the local authority publicity period (Regulation 16) will trigger a review of the SEA, unless they do not materially affect the outcomes of Stage B of the SEA process.

# Appendix 1



# Initial Habitat Regulations Assessment and Strategic Environmental Assessment Screening Notification

# The Neighbourhood Planning (General) Regulation 2012 (Reg. 32)

**Conservation of Habitats and Species Regulations 2010 (d)** 

Neighbourhood Area:	Breinton Neighbourhood Area
Parish Council:	Breinton Parish Council
Neighbourhood Area Designation Date:	30 <sup>th</sup> January 2014

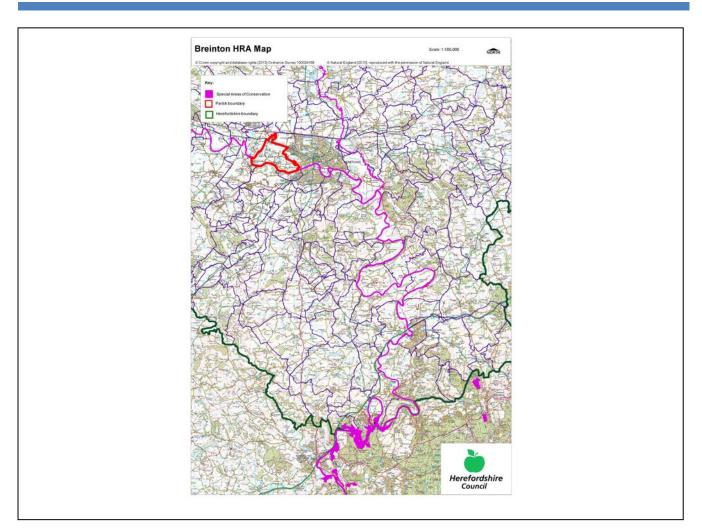
# Introduction

This Initial Habitat Regulations Assessment (HRA) and Strategic Environmental Assessment (SEA) Screening has been undertaken to assess whether any European Sites exist within or in proximity to the Neighbourhood Area which could be affected by any future proposals or policies.

Through continual engagement the outcomes of any required assessments will help to ensure that proposed developments will not lead to Likely Significant Effects upon a European Site or cause adverse impacts upon other environmental assets, such as the built historic or local natural environment.

This document is copyright of Herefordshire Council, please contact the Neighbourhood Planning team if you wish to reuse it in whole or part

# HRA Initial Screening: Map showing relationship of Neighbourhood Area with European Sites (not to scale)



# **Initial HRA Screening**

# River Wye (including the River Lugg) SAC:

Does the Neighbourhood Area have the River Wye (including the River Lugg) in or next to its boundary?	Y	The River Wye SAC runs along the southern border of the Parish.
Is the Neighbourhood Area in the hydrological catchment of the River Wye (including the River Lugg) SAC?	Y	The Parish is within the hydrological catchment of the River Wye.
If yes above, does the Neighbourhood Area have mains drainage to deal with foul sewage?	Y	There is mains drainage in Hereford.

# Downton Gorge SAC:

Is the Neighbourhood Area within 10km of Downton Gorge SAC?	N	Downton Gorge is 31.2km away from the Parish.
--	---	---

# **River Clun SAC:**

Parish Council?	Does the Neighbourhood Area include: Border Group Parish Council or Leintwardine Group Parish Council?	N	River Clun does not border the Parish.
-----------------	--	---	--

# **Usk Bat Sites SAC:**

Is the Neighbourhood Area within 10km of the	Ν	Usk Bat Sites are 34.4km away from the
SAC boundary?		Parish.

# Wye Valley & Forest of Dean Bat Sites SAC:

Forest of Dean Bat Sites?	Is the Neighbourhood Area within 10km of any of the individual sites that make up the Wye Valley & Forest of Dean Bat Sites?		Wye Valley and Forest of Dean Bat Sites are 24.9km away from the Parish.
---------------------------	--	--	--

# Wye Valley Woodlands SAC:

Is the Neighbourhood Area within 10km of any of the individual sites that make up the Wye Valley Woodlands Site?		Wye Valley Woodlands are 23.2km away from the Parish.
--	--	---

# HRA Conclusion:

The assessment above highlights that the following European Sites will need to be taken into account in the future Neighbourhood Development Plan for the Breinton Neighbourhood Area and a Full HRA Screening will be required.

# **European Site**

(List only those which are relevant from above)

River Wye (including the River Lugg) SAC

# Strategic Environmental Assessment Initial Screening for nature conservation landscape and heritage features

The following environmental features are within or in general proximity to the Breinton Neighbourhood Area and would need to be taken into account within a Strategic Environmental Assessment. In addition, the NDP will also need to consider the other SEA topics set out in Guidance Note 9a to ensure that the plan does not cause adverse impacts.

SEA features	Total	Explanation	SEA required	
Air Quality Management Areas (AQMA)	0	There are no AQMAs within the Parish	N	
Ancient Woodland	6	Ruckhall Wood (border); Priors Shell Wood (border); Old Hill Coppice (border); Newton Coppice (border); Credenhill Park Wood (border); 1 x unlabelled opposite turning to Sugwas Farm (border)	Y	
Areas of Archaeological Interest (AAI)	0	There are no AAIs within the Parish	N	
Areas of Outstanding Natural Beauty (AONB)	0	There are no AONBs within the Parish	Ν	
Conservation Areas	3	Huntington (border); Broomy Hill (border); Central Area (border)	Y	
European Sites (SAC)	1	River Wye	Y	
Flood Areas/Zones		There are Flood Zones along the River Wye in the south of the Parish	Y	
Listed Buildings	Numerous	There are numerous Listed Buildings scattered throughout the Parish	Y	
Local Sites (SWS/SINCs/RIGS)	21 (SWS) 24 (SINCs)	SWS: River Wye; Belmont Wood and Hunderton Rough (border); Breinton Wood; Cage Brook Valley & Woodlands (border); Clehonger Village Pond (border); Littlemarsh Common (border); Hayleasow Wood, Newton Coppice & Spring Grove (border); Honeymoor Common (border); Eaton Bishop Church (border); Field near Eaton Camp (border); Warlow Pool (border); Pond near Longmoor Cottage (border); Kings Acre Reserve; Pool near Magna Castra Farm (border); Two pools at Stretton Sugwas Gravel Workings (border); Pool near Stretton House (border); Pond near Huntington Court (border); Credenhill Park and Sally Coppice (border); First pond near Bunshill (border); Bishon Common (border); Field near Whitehouse Farm (border) SINCs: Broomy Hill Waterworks (border); Land adjacent to Waterworks Museum (border); Land north of Villa Street (border); Great Western Way (border); Newton Brook (border); Belmont Pool & Environs (border); Pond north of Newton Farm Open Space (border); Meadow south of St Johns Cottage (border);	Y	

			1
		Newton Farm Wet Woodland (border); Land west of Great Western Way north of Wye (border); Active railway south of Wye (border); Grafton House Orchard (border); Land west of Great Western Way, south of Wye (border); Riverside Meadow to west of Greyfriars Bridge (border); Scrub at Friary (border); 4 ponds near Breinton Road (border); Pond at Lower Hill Farm (border); Land at end of Green Lane (border); Green Lane to west of Westfaling Street (border); Moor Park (border); Pond at Huntington Court (border); Orchard at Huntington (border); Yazor Brook (border); Railway line near Green Farm (border)	
Long distance footpaths/trails	1	Wye Valley Walk	Y
Mineral Reserves	6	Between Breinton Farm and Court Farm; Kings Acre, Linden House; Kings Acre Caravan Park; Hunderton Rough to Clehonger to Allensmore (border); South of Roman Road to A438 and area between Wye and A438 (border); South of Canon Bridge (border)	Y
National Nature Reserve (NNR)	0	There are no NNRs within the Parish	N
Registered & Unregistered Parks and Gardens	14 Unregistered	Wyecliffe Court; Warham House; Belmont House (border); Cagebrook House (border); Lower Eaton (border); Sugwas Court (border); Huntington Court, Hereford (border); New Weir (border); Canon Bridge House (border); Burghill Hospital (border); Burghill Court (border); Moor House, Hereford (border); Castle Green (border); Credenhill Court (border)	Y
Scheduled Ancient Monuments (SAM)	20	Moated site south west of the Church; Eaton Camp (border); New Weir Roman Site (border); Site of Romano-British town of Magna x2 (border); Credenhill Camp (border); Medieval bridge 870m north east of Stretton Court Farm (border); Broomy Hill Pumping Station (border); The white cross at junction of five roads, Whitecross (border); Row Ditch (entrenchment) x2 (border); Wye Bridge (border); Hereford City Walls, ramparts and ditch x6 (border); Hereford Castle (border); Blackfriars Monastery, Preaching Cross and Cemetery and Chapel of St John in Hereford (border)	Y
Sites of Special Scientific Interest (SSSI)	3	River Wye (Unfavourable Recovering); Cage Brook Valley (Unfavourable Declining (part) Unfavourable No Change (part) Favourable (part)) (border); Littlemarsh Common (Unfavourable Declining) (border)	Y

# **Decision Notification:**

The initial screening highlights that the Neighbourhood Development Plan for the Breinton Neighbourhood Area:

a) Will require further environmental assessment for Habitat Regulations Assessment and Strategic Environmental Assessment.

Assessment date: 16/12/2013

Assessed by: James Latham

# **Appendix 1: European Sites**

The table below provides the name of each European Site, which has been screened in for the purposes of neighbourhood planning in Herefordshire; includes their site features of integrity; and vulnerability data. This is based on the sites individual features of integrity and their vulnerabilities, which could include distance criteria. This has been used in identifying which parishes are likely to require a full HRA Screening of their future Neighbourhood Development Plan, to establish if their plan might have Likely Significant Effects on a European Site.

### **Downton Gorge**

Site Features: Tilio-Acerion forests of slopes, screes and ravines

Vulnerability data: 10km for air quality associated with poultry units or other intensive agricultural practices.

**River Clun** 

Site Features: Freshwater pearl mussel Margaritifera margaritifera

Vulnerability data: Water quality is important to maintain the site feature. Parishes either side of the River Clun will be affected.

# **River Wye**

**Site Features:** Water courses of plain to montane levels with the *Ranunculion fluitantis* and *Callitricho-Batrachion* vegetation. Transition mires and quaking bogs. White-clawed (or Atlantic Stream) crayfish *Austropotamobius pallipes.* Sea lamprey *Petromyzon marinus.* Brook lamprey *Lampetra planeri.* River lamprey *Lampetra fluviatilis.* Twaite shad *Alosa fallax.* Atlantic salmon *Salmo salar.* Bullhead *Cottus gobio.* Otter *Lutra lutra.* Allis shad *Alosa alosa* 

**Vulnerability data:** Proximity: Developments should not be within 100m of the designated bank. Some developments beyond 100m may also have impacts based on proximity and these issues should be addressed where possible when developing NDP policy and choosing site allocations.

Water Quality: Within the whole catchment of the River Wye, which includes the River Lugg, mains drainage issues with regards to water quality are being resolved through the Core Strategy / Local Plan and development of a Nutrient Management Plan. Welsh Water should be consulted to ensure that the proposed growth will be within the limit of their consents.

Otters: "An otter will occupy a 'home range', which on fresh waters usually includes a stretch of river as well as associated tributary streams, ditches, ponds, lakes and woodland. The size of a home range depends largely on the availability of food and shelter, and the presence of neighbouring otters. On rivers, a male's home range may be up to 40km or more of watercourse and associated areas; females have smaller ranges (roughly half the size) and favour quieter locations for breeding, such as tributary streams.

Otters without an established home range are known as 'transients'. They are mostly juveniles looking for a territory of their own, or adults that have been pushed out of their territories. Transient otters may use an area for a short while, but they will move on if conditions are not suitable or if they are driven away by resident otters. Transients will have been important in extending the range of otters, but they are very difficult to identify from field signs.

Within a home range an otter may use many resting sites. These include above-ground shelters, such as stands of scrub or areas of rank grass, and underground 'holts' – for example, cavities under tree roots and dry drainage pipes."

(Source: EA website: http://www.environmentagency.gov.uk/static/documents/Business/Otters the facts.pdf accessed 09/04/2013)

# **Usk Bat Site**

**Site Features:** Annex I habitats present as a qualifying feature, but not a primary reason for site selection: European dry heaths, Degraded raised bogs still capable of natural regeneration, Blanket bogs, Calcareous rocky slopes with chasmophytic vegetation, Caves not open to the public, *Tilio-Acerion* forests of slopes, screes and ravines. Annex II species of primary reason for site selection: Lesser horseshoe bat *Rhinolophus hipposideros*, UK population 5%, although it is suggested this is an underestimate.

**Vulnerability data:** Lesser Horseshoe bats are known to migrate between 5km and 10km between their summer and winter roosts. The Lesser Horseshoe Bat is vulnerable to disturbance; light pollution; and habitat loss. Check with the planning ecologist for other issues.

# Wye Valley and Forest of Dean Bat Sites

**Site Features:** Annex II species that are a primary reason for site selection: Lesser horseshoe bat *Rhinolophus hipposideros*. Greater horseshoe bat *Rhinolophus ferrumequinum* 

**Vulnerability data:** Lesser Horseshoe bats are known to migrate between 5km and 10km between their summer and winter roosts. The Lesser Horseshoe Bat is vulnerable to disturbance; light pollution; and habitat loss. Check with the planning ecologist for other issues.

Greater Horseshoe bats are known to migrate between 20-30km between their summer and winter roosts.

NDPs closest to the European Site will need to consider:

Woodland habitat buffer.

Lesser Horseshoe Bat: Old buildings; woodland locations; sheltered valleys, extensive deciduous woods or dense scrub, close to roost sites. In areas of fragmented habitats, linear habitats such as hedgerows are important corridors. Vulnerable to loss or disturbance of both summer and winter roosts and removal of linear habitat.

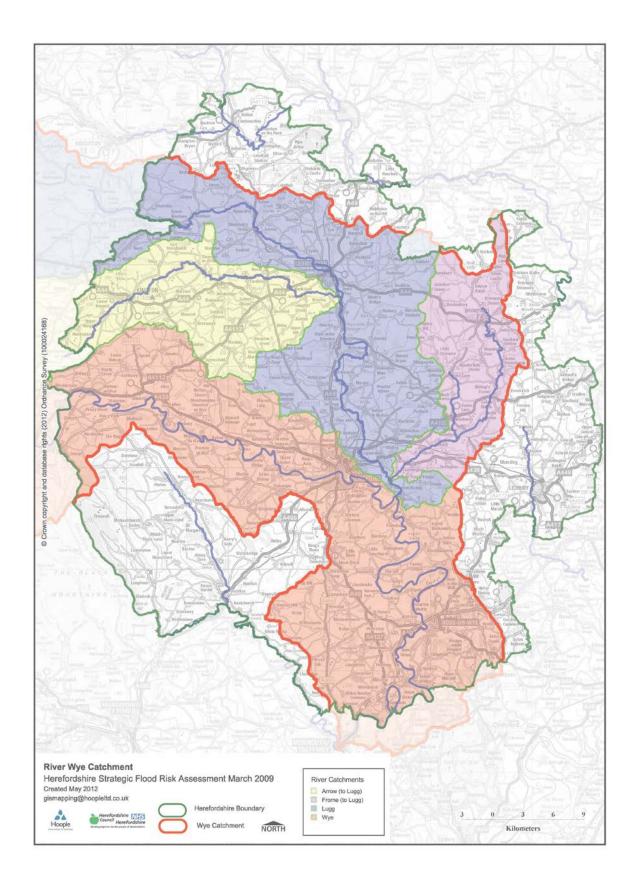
Greater Horseshoe Bat: Large buildings, pasture, edge of mixed deciduous woodland and hedgerows. Mixed land-use especially south-facing slopes, favours beetles, moths and insects they feed on. During the winter they depend on caves, abandoned mines and other underground sites for undisturbed hibernation. A system/series of sites required. Vulnerable to loss of insect food supply, due to insecticide use, changing farming practices and loss of broad-leaved tree-cover and loss / disturbance of underground roosts sites.

### Wye Valley Woodlands

**Site Features:** Annex I habitats that are a primary reason for site selection: Beech forests *Asperulo-Fagetum, Tilio-Acerion* forests of slopes, screes and ravines, *Taxus baccata* woods of the British Isles. Annex II species present as a qualifying feature, but not a primary reason for site selection: Lesser horseshoe bat *Rhinolophus hipposideros*, 51-100 residents

Vulnerability data: Lesser Horseshoe bats are known to migrate between 5km and 10km between their summer and winter roosts. The Lesser Horseshoe Bat is vulnerable to disturbance; light pollution; and habitat loss. Check with the planning ecologist for other issues. NDPs closest to the European Site will need to consider: Woodland habitat buffer. Lesser Horseshoe Bat: Old buildings; woodland locations; sheltered valleys, extensive deciduous woods or dense scrub, close to roost sites. In areas of fragmented habitats, linear habitats such as hedgerows are important corridors. Vulnerable to loss or disturbance of both summer and winter roosts and removal of linear habitat.

# Appendix 2: Wye Catchment Map



# Appendix 2

Plans and Programmes	Type of document	Date	Overview	Key message, target/objective/indicator	SEA topic(s)	Implications for the NDP and SEA
The EC Conservation of Habitats and Species Regulations	European Union Legislation	2010	These regulations transpose the Habitats Directive in England, Wales and to a limited extent Scotland by ensuring that activities are carried out in accordance with the Habitats Directive, which is to protect biodiversity through the conservation of natural habitats and species of wild flora and fauna.	The Regulations make it an offence (subject to exceptions) to deliberately capture, kill, disturb, or trade in the animals listed in Schedule 2, or pick, collect, cut, uproot, destroy, or trade in the plants listed in Schedule 4. However, these actions can be made lawful through the granting of licenses by the appropriate authorities.	<ul> <li>Biodiversity</li> <li>Cultural heritage and the landscape</li> </ul>	The Neighbourhood Plan should be compliant with all the relevant legislation and regulations.
The EC Water Framework Directive	European Union	2000	Commits all EU member states to achieve good qualitative and quantitative status of all water courses by 2015	Aims for 'good status' for all ground and surface waters (rivers, lakes, transitional waters, and coastal waters) in the EU	• Water	The Neighbourhood Plan should be compliant with all the relevant legislation and regulations.

This document is copyright of Herefordshire Council. Please contact the Neighbourhood Planning team if you wish to reuse it in whole or part. Page 1 of 24

Plans and Programmes	Type of document	Date	Overview	Key message, target/objective/indicator	SEA topic(s)	Implications for the NDP and SEA
The Wildlife and Countryside Act (1981)	Domestic Legislation	1981	The major legal instrument for wildlife protection in Britain, although other significant acts have been passed since. It has numerous parts and supplementary lists and schedules many of which have been amended since publication.	The principle mechanism for the legislative protection of wildlife in Great Britain.	<ul> <li>Biodiversity</li> <li>Cultural heritage and the landscape</li> <li>Flora and fauna</li> <li>Material assets</li> <li>Soil</li> </ul>	The Neighbourhood Plan should be compliant with all the relevant legislation and regulations.
The Countryside and Right of Way Act (2000)	Domestic Legislation	2000	Creates a statutory right of access on foot to certain types of open land, to modernise the public rights of way system, to strengthen nature conservation legislation, and to facilitate better management of AONBs.	The Act provides for a new right of access on foot to areas of open land comprising: Mountain (land over 600 metres); Moorland; Heath; Downland; Registered common land. There are provisions to consider extending the right in the future to coastal land, but not woodland despite some early publicity suggesting this.	<ul> <li>Biodiversity</li> <li>Cultural heritage and the landscape</li> <li>Flora and fauna</li> <li>Material assets</li> <li>Soil</li> </ul>	The Neighbourhood Plan should be compliant with all the relevant legislation and regulations.

This document is copyright of Herefordshire Council. Please contact the Neighbourhood Planning team if you wish to reuse it in whole or part.

Plans and Programmes	Type of document	Date	Overview	Key message, target/objective/indicator	SEA topic(s)	Implications for the NDP and SEA
The Natural Environment and Rural Communities Act (2006)	Domestic Legislation	2006	Designed to help achieve a rich and diverse natural environment and thriving rural communities through modernised and simplified arrangements for delivering Government policy.	Provides that any public body or statutory undertaker in England and Wales must have regard to the purpose of conservation of biological diversity in the exercise of their functions.	<ul> <li>Biodiversity</li> <li>Cultural heritage and the landscape</li> <li>Flora and fauna</li> <li>Material assets</li> <li>Soil</li> </ul>	The Neighbourhood Plan should be compliant with all the relevant legislation and regulations.
Revised EU Sustainable Development strategy	EU Strategy.	2009	Sets out a single strategy on how the EU will better meet its long- standing commitment to meet the challenges of sustainable development.	Recognises the need to gradually change current unsustainable consumption and production patterns and move towards a better integrated approach to policy making. The Strategy sets overall objectives, targets and concrete actions for seven key priority challenges, predominantly environmental.	<ul> <li>Air</li> <li>Biodiversity</li> <li>Climatic factors</li> <li>Cultural heritage</li> <li>Flora and fauna</li> <li>Material assets</li> <li>Population</li> <li>Soil</li> <li>Water</li> </ul>	The NDP should take account of the objectives of the strategy, making the aim of sustainable development an integral part of its proposals.

------

This document is copyright of Herefordshire Council. Please contact the Neighbourhood Planning team if you wish to reuse it in whole or part. Page **3** of **24** 

Plans and Programmes	Type of document	Date	Overview	Key message, target/objective/indicator	SEA topic(s)	Implications for the NDP and SEA
Biodiversity 2020: A strategy for England's wildlife and ecosystem services	National Strategy	2011	Forms part of the UK's Post-2010 Biodiversity Framework by setting out England's contribution towards the UK's commitments under the United Nations Convention of Biological Diversity.	Sets out to halt overall biodiversity loss, support healthy well-functioning ecosystems and establish coherent ecological networks, with more and better places for nature for the benefit of wildlife and people.	Biodiversity	The NDP should take account of the provisions of the strategy, making the most of opportunities to enhance wildlife habitats or restore degraded ecosystems in the process.
National Planning Policy Framework (NPPF)	National Planning Policy.	2012	Consolidates the suite of PPG/PPS into one succinct planning policy document.	Aims to make the planning system less complex, more accessible and able to promote growth within the ethos of sustainable development. The presumption is in favour of sustainable development.	<ul> <li>Air</li> <li>Biodiversity</li> <li>Climatic factors</li> <li>Cultural heritage</li> <li>Flora and fauna</li> <li>Material assets</li> <li>Population</li> <li>Soil</li> <li>Water</li> </ul>	The guidance contained within the section on Neighbourhood Planning should be borne in mind during the preparation of the NDP.

Plans and Programmes	Type of document	Date	Overview	Key message, target/objective/indicator	SEA topic(s)	Implications for the NDP and SEA
Planning Practice Guidance	Government Guidance	2014	Provides guidance to local planning authorities and others on the operation of the planning system.	Offers up-to-date, electronic guidance on every aspect of planning from air quality and design to land stability and rural housing.	<ul> <li>Air</li> <li>Biodiversity</li> <li>Climatic factors</li> <li>Cultural heritage</li> <li>Flora and fauna</li> <li>Material assets</li> <li>Population</li> <li>Soil</li> <li>Water</li> </ul>	The NPD must be pro- growth and facilitate the provision of sustainable development.
Herefordshire Pre Submission Core Strategy 2011-2031	Development Plan Document (DPD)	2013	Sets out the vision, objectives and policies for the Herefordshire Local Plan (Core Strategy), which will guide development across the county up to 2031.	Outlines the emerging suite of countywide planning policies relating to housing, economic development and the environment, which the NDP will need to be in conformity with where relevant.	<ul> <li>Air</li> <li>Biodiversity</li> <li>Climatic factors</li> <li>Cultural heritage</li> <li>Flora and fauna</li> <li>Material assets</li> <li>Population</li> <li>Soil</li> <li>Water</li> </ul>	The NDP should take account of relevant policies set within the Core Strategy. Where necessary, the NDP should provide services, facilities and employment opportunities that are

------

This document is copyright of Herefordshire Council. Please contact the Neighbourhood Planning team if you wish to reuse it in whole or part.

Page 5 of 24

Plans and Programmes	Type of document	Date	Overview	Key message, target/objective/indicator	SEA topic(s)	Implications for the NDP and SEA
				<ul> <li>The Pre Submission Core Strategy includes a range of objectives, five of which directly relate to rural areas:</li> <li>To meet the housing needs of all sections of the community</li> <li>To improve access to services in rural areas</li> <li>To strengthen the economic viability of the villages and their rural hinterlands</li> <li>To achieve sustainable communities and protect the environment</li> </ul>		accessible to both local and neighbouring communities. Potential corridors for the Western Relief Road will have to be borne in mind whilst drawing up proposals.
				<ul> <li>To conserve, promote, utilise and enjoy our natural, built, historic and cultural assets for the fullest benefit of the whole community</li> <li>To achieve a thriving rural Herefordshire, the Core Strategy seeks to enhance</li> </ul>		

This document is copyright of Herefordshire Council. Please contact the Neighbourhood Planning team if you wish to reuse it in whole or part.

Plans and Programmes	Type of document	Date	Overview	Key message, target/objective/indicator	SEA topic(s)	Implications for the NDP and SEA
Herefordebire	Corporato	2012	Sata out the	the role the villages have traditionally played in as accessible, sustainable centres for their rural catchments.		The LTD does not
Herefordshire Local Transport Plan (LTP) 2013-2015	Corporate	2013	Sets out the Council's strategy for supporting economic growth, social inclusion and reducing the environmental impacts of transport, as well as the program of investment for the period April 2013 to April 2015.	The document includes three key objectives, one of which seeks to maintain access for rural residents and people without access to a car. Intrinsic to this is the retention of a 'core network' of bus services which focus on journeys between Hereford and the market towns, along with main transport corridors close to larger rural settlements. To this end, the strategy aims to increase the number of bus users by 1.3% (4,700 journeys) by 2015.	<ul> <li>Air</li> <li>Climatic factors</li> <li>Population</li> </ul>	The LTP does not explore current transport issues in the Breinton neighbourhood area.

Plans and Programmes	Type of document	Date	Overview	Key message, target/objective/indicator	SEA topic(s)	Implications for the NDP and SEA
Herefordshire Economic Development Strategy 2011-2016	Corporate	2011	Aims to increase the economic wealth of Herefordshire by setting out proposals and to support business growth up to 2016.	<ul> <li>The document outlines the path and direction to foster economic vitality within Herefordshire. Key objectives therefore include:</li> <li>Sustaining business survival and growth</li> <li>Increasing wage levels, range and quality of jobs</li> <li>Having a skilled population to meet future work needs</li> <li>Developing the county's built infrastructure so enterprise can flourish.</li> </ul>	<ul> <li>Cultural heritage</li> <li>Material assets</li> <li>Population</li> </ul>	None of merit.

Plans and Programmes	Type of document	Date	Overview	Key message, target/objective/indicator	SEA topic(s)	Implications for the NDP and SEA
Herefordshire Employment Land Study	Evidence	2012	Includes employment land assessments for the plan period 2011-2031. The study includes Quantitative and Qualitative assessments of employment land, assessment of market demand and need, as well as providing forecasts and recommendations for future employment need over the plan period.	This study covers existing employment sites in Hereford, the five market towns and their rural hinterlands. There are no employment land allocations within Breinton at present and so the study does not identity sites which are worthy of continued protection from alternative uses. Nor does it make any recommendations in respect of employment need within the neighbourhood area.	<ul> <li>Material assets</li> <li>Population</li> </ul>	None of merit; however it would be appropriate for the NDP to examine employment need locally and determine whether there is any scope for providing employment land and premises.

Plans and Programmes	Type of document	Date	Overview	Key message, target/objective/indicator	SEA topic(s)	Implications for the NDP and SEA
Herefordshire Strategic Housing Land Availability Assessment (SHLAA)	Evidence	2009	<ul> <li>The SHLAA aims to justify site allocations in plans by:</li> <li>Identifying sites which are capable of delivering housing development</li> <li>Assessing sites for their housing potential; and</li> <li>Predicting when a site could be developed for housing.</li> </ul>	<ul> <li>The SHLAA identifies that:</li> <li>1,910 additional dwellings could be provided on 13 sites with frontage to Kings Acre Road. However, coupled with the fact that Breinton is not identified as a settlement for proportional growth within the Core Strategy, the significant constraints which exist on these sites are likely to preclude the possibility large scale house building.</li> <li>Of the 1,910 dwellings, 218 could be provided in 1-10 years, and 1,692 in 16-20 years.</li> </ul>	<ul> <li>Air</li> <li>Biodiversity</li> <li>Climatic factors</li> <li>Cultural heritage</li> <li>Flora and fauna</li> <li>Population</li> <li>Soil</li> <li>Water</li> </ul>	The SHLAA assesses the potential availability of land for housing in parts of Breinton. Although it is not an identified settlement for the purposes of the Core Strategy, there may be a need to allocate sites for housing within Breinton in line with its housing policies. If site allocations are pursued then the Breinton NDP should be informed by a housing land assessment, undertaken in line with Guidance Note 21: Site assessment and allocation sites.

Plans and Programmes	Type of document	Date	Overview	Key message, target/objective/indicator	SEA topic(s)	Implications for the NDP and SEA
Herefordshire Local Housing Market Assessment (LHMA)	Evidence	2013	Builds on an earlier Strategic Housing Market Assessment (SHMA) developed for Herefordshire and Shropshire. Its purpose is to inform the Local Plan's policies regarding housing need and demand (for market and affordable housing) within each of the 7 Housing Market Areas (HMAs) in Herefordshire between 2011 and 2031.	<ul> <li>The LHMA uses 7 HMAs as the geography for presenting data. Breinton falls within the Hereford HMA. Here, the study reveals that:</li> <li>Levels of owner occupation are higher on the western side of the city</li> <li>58% of households are unable to afford market housing.</li> <li>There is an annual requirement for 417 affordable dwellings between 2012 and 2017.</li> <li>Higher proportion of the HMA population is of working age (62%) compared to the county average of (61%).</li> <li>The proportion of the population above retirement age is slightly below average (19% compared to 22% across Herefordshire)</li> </ul>	<ul> <li>Air</li> <li>Biodiversity</li> <li>Climatic factors</li> <li>Cultural heritage</li> <li>Flora and fauna</li> <li>Population</li> <li>Soil</li> <li>Water</li> </ul>	The LHMA provides an indication of housing needs and affordability within the Hereford HMA. It provides evidence that could be used to inform policies or market and affordable housing requirements in the NDP.

This document is copyright of Herefordshire Council. Please contact the Neighbourhood Planning team if you wish to reuse it in whole or part.

Plans and Programmes	Type of document	Date	Overview	Key message, target/objective/indicator	SEA topic(s)	Implications for the NDP and SEA
Herefordshire Local Housing Requirements Study	Evidence	2012	Technical assessment of the housing market and potential future local housing requirements which supports planning policy regarding the amount of growth, housing tenure and housing type needed within Herefordshire up to 2031.	<ul> <li>The delivery of 5,300 homes in the rural areas would:</li> <li>Support growth in the rural population by 6%</li> <li>Increase the number of households by 14.5%</li> <li>Forecasts also predict that growth in the population of the rural areas is likely to be primarily through an increase in those aged over 75.</li> <li>Moderate growth is expected in the 30-44 and 60-74 age brackets.</li> <li>The Local Housing Requirements Study therefore anticipates continuing improvements in life expectancy; significant growth is expected of those in their 80s, with the existing population in their 40s and 50s moving into retirement.</li> </ul>	<ul> <li>Air</li> <li>Biodiversity</li> <li>Climatic factors</li> <li>Cultural heritage</li> <li>Flora and fauna</li> <li>Material assets</li> <li>Population</li> <li>Soil</li> <li>Water</li> </ul>	This study provides an indication of housing requirements in the rural areas and the Hereford HMA. This evidence can be used to inform the content of the Breinton NDP.

This document is copyright of Herefordshire Council. Please contact the Neighbourhood Planning team if you wish to reuse it in whole or part. Page 12 of 24

Plans and Programmes	Type of document	Date	Overview	Key message, target/objective/indicator	SEA topic(s)	Implications for the NDP and SEA
Herefordshire Rural Housing Background Report	Evidence	2013	Provides the justification for the proportional housing growth targets outlined in the Core Strategy	The settlement is not specifically mentioned in the main body of text.	<ul> <li>Air</li> <li>Biodiversity</li> <li>Climatic factors</li> <li>Cultural heritage</li> <li>Flora and fauna</li> <li>Material assets</li> <li>Population</li> <li>Soil</li> <li>Water</li> </ul>	The Breinton NDP will need to be in general conformity with the provisions of Local Plan policies concerning the rural areas.

Plans and Programmes	Type of document	Date	Overview	Key message, target/objective/indicator	SEA topic(s)	Implications for the NDP and SEA
Herefordshire Draft Gypsies and Travellers Assessment	Evidence	2013	Assesses the accommodation needs of Gypsies and Travellers across Herefordshire.	<ul> <li>Key findings from the survey of Gypsy and Traveller households in 2012 found that:</li> <li>31% of households surveyed have some sort of accommodation need</li> <li>Of the 17 households with an accommodation need, 7 had a requirement for at least one additional pitch</li> <li>10 households had a requirement for bricks and mortar housing</li> <li>There is an additional requirement for 7 pitches and 9 units of Registered Social Landlord accommodation within Herefordshire.</li> </ul>	<ul> <li>Air</li> <li>Biodiversity</li> <li>Climatic factors</li> <li>Cultural heritage</li> <li>Flora and fauna</li> <li>Material assets</li> <li>Population</li> <li>Soil</li> <li>Water</li> </ul>	The Breinton NDP should establish whether any of the need identified in this assessment falls within the neighbourhood area and seek appropriate pitches and provision.

Plans and Programmes	Type of document	Date	Overview	Key message, target/objective/indicator	SEA topic(s)	Implications for the NDP and SEA
Herefordshire Local Biodiversity Action Plan	Evidence	2007	Focuses conservation efforts on the areas within Herefordshire that will result in the greatest benefit for ecological networks, habitats and species.	Integrating biodiversity objectives with other environmental, social and economic needs can provide a sustainable living and working environment that benefits both people and nature.	Biodiversity	The NDP can help to achieve the LBAP priorities.

Plans and Programmes	Type of document	Date	Overview	Key message, target/objective/indicator	SEA topic(s)	Implications for the NDP and SEA
Building Biodiversity into the LDF	Evidence	2009	Provides the Council's Local Plan (Core Strategy) with evidence in respect of biodiversity and geodiversity, identifying both opportunities and constraints across Herefordshire.	Identifies a range of semi- natural habitats and sites which are subject to local designations for their importance to nature conservation. Orchards are a particular feature of Breinton, with rare invertebrate species recorded in some. Small-scale, unimproved and semi-improved grasslands (including those associated with orchards) are a particular feature of the areas to the north (Holmer) and west (Breinton) of Hereford. These grasslands should be retained and appropriate long-term management strategies secured.	<ul> <li>Air</li> <li>Biodiversity</li> <li>Climatic factors</li> <li>Cultural heritage</li> <li>Flora and fauna</li> <li>Material assets</li> <li>Population</li> <li>Soil</li> <li>Water</li> </ul>	There will be a need to conserve certain sites and explore opportunities to use the NDP as the catalyst for habitat enhancement and creation.

This document is copyright of Herefordshire Council. Please contact the Neighbourhood Planning team if you wish to reuse it in whole or part. Page 16 of 24

Plans and Programmes	Type of document	Date	Overview	Key message, target/objective/indicator	SEA topic(s)	Implications for the NDP and SEA
Urban Fringe Sensitivity Analysis	Evidence	2010	Technical Paper which supports the SHLAA by classifying the landscape sensitivity of the urban fringe on the edges of Hereford and the five market towns.	Provides documentary and photographic evidence of the condition of the neighbourhood's finest landscapes. Each of these landscapes are categorised into different groups, with some identified as being worthy of protection or enhancement.	<ul><li>Cultural heritage</li><li>Flora and fauna</li></ul>	The study provides evidence that could be taken into account when preparing policies for the Breinton NDP.
Herefordshire Green Infrastructure Strategy	Evidence	2010	Develops a framework of natural and culturally important features and functions so that planning for a sustainable future is at the heart of planning within Herefordshire.	Establishes policies and principles for the protection and enhancement of those features and functions that contributes to the environment of Herefordshire across a range of scales. The parish is part of District Strategic Corridors 7 (DSC7: Hereford to Hay on Wye), a well-connected network of habitats along the River Wye embankment. Also within HerLSC1, the Hereford Strategic Corridor which includes several	<ul> <li>Air</li> <li>Biodiversity</li> <li>Climatic factors</li> <li>Cultural heritage</li> <li>Flora and fauna</li> <li>Material assets</li> <li>Population</li> <li>Soil</li> <li>Water</li> </ul>	The study provides evidence that could be taken into account when preparing policies for the Breinton NDP.

------

This document is copyright of Herefordshire Council. Please contact the Neighbourhood Planning team if you wish to reuse it in whole or part.

Plans and Programmes	Type of document	Date	Overview	Key message, target/objective/indicator	SEA topic(s)	Implications for the NDP and SEA
				important ecological sites; and HerLEZ1, the Local Enhancement Zone extending from Hereford Cemetery along Breinton Track, having a high visual sensitivity, but fragmented natural and historical assets and features.		
				In addition, the parish is within Hereford Fringe Zone 4 (HerFZ4), focussing on the predominant features of the landscape: Woodland and Orchards.		

Plans and Programmes	Type of document	Date	Overview	Key message, target/objective/indicator	SEA topic(s)	Implications for the NDP and SEA
Renewable Energy Study	Evidence	2010	Assesses the energy demand within Herefordshire and the ability for the county to accommodate renewable and low carbon energy technologies.	<ul> <li>The total energy demand excluding transport for Herefordshire, at that point in time, was calculated as being:</li> <li>Electrical: 731 GWh/yr</li> <li>Heat: 1,810 GWh/yr</li> <li>Total: 2,541 GWh/yr</li> <li>There is scope for all types of renewable energy production.</li> </ul>	<ul> <li>Air</li> <li>Biodiversity</li> <li>Climatic factors</li> <li>Cultural heritage</li> <li>Flora and fauna</li> <li>Material assets</li> <li>Population</li> <li>Soil</li> <li>Water</li> </ul>	The study provides evidence that could be taken into account when preparing policies for the Breinton NDP.

Plans and Programmes	Type of document	Date	Overview	Key message, target/objective/indicator	SEA topic(s)	Implications for the NDP and SEA
Herefordshire Playing Pitch Assessment	Evidence	2012	Produces a strategic framework, audit and assessment and needs analysis of outdoor sports pitches and facilities for Herefordshire. The document arises as a result of a recommendation in the Herefordshire and Worcestershire Sports Facilities Framework to develop local standards for playing fields and sports pitches throughout Herefordshire.	The study updates components of the Herefordshire and Worcestershire Sports Facilities Framework 2010 such as updating population forecasts, setting local standards for synthetic turf pitches and grass playing fields within Herefordshire. It identifies any current gaps in provision, and looks forward to 2031 to assess what facilities are likely to be required by that date. There are no pitches identified in Breinton.	<ul> <li>Biodiversity</li> <li>Cultural heritage</li> <li>Flora and fauna</li> <li>Material assets</li> <li>Population</li> </ul>	None of merit, but there may be local evidence of need for playing pitch provision.

Plans and Programmes	Type of document	Date	Overview	Key message, target/objective/indicator	SEA topic(s)	Implications for the NDP and SEA
Open Spaces Study	Evidence	2006	The 2006 space audit and assessment of need is a snap shot of the quality, quantity and distribution of open space across Herefordshire.	<ul> <li>The study reveals that within Central Herefordshire, to which Credenhill Ward is a part, there is:</li> <li>Extensive over provision of parks and gardens</li> <li>Extensive over provision of natural and semi-natural green space</li> <li>Under provision of amenity green space and outdoor sport</li> <li>Average provision for children and young people.</li> <li>Extensive under provision of outdoor sports facilities.</li> <li>In terms of Breinton itself, no specific sites are identified.</li> </ul>	<ul> <li>Biodiversity</li> <li>Climatic factors</li> <li>Cultural heritage</li> <li>Flora and fauna</li> <li>Material assets</li> <li>Population</li> </ul>	The open space audit and assessment does not give a specific indication of open space shortfalls and surpluses in Breinton. However, there may be a need to include a policy which encourages and facilitates the provision of outdoor recreational facilities.

Plans and Programmes	Type of document	Date	Overview	Key message, target/objective/indicator	SEA topic(s)	Implications for the NDP and SEA
Play Facilities Study	Evidence	2012	The Play Facilities Study 2012 updates the previous play facilities analysis under the Open Spaces Study 2006 and provides guidance and a framework for the development, delivery and continued sustainability of providing new and improved play facilities for children and young people in Herefordshire to 2031.	In terms of Breinton itself, no specific sites are identified.	<ul> <li>Biodiversity</li> <li>Climatic factors</li> <li>Cultural heritage</li> <li>Flora and fauna</li> <li>Material assets</li> <li>Population</li> </ul>	None of merit.

-----

This document is copyright of Herefordshire Council. Please contact the Neighbourhood Planning team if you wish to reuse it in whole or part.

Plans and Programmes	Type of document	Date	Overview	Key message, target/objective/indicator	SEA topic(s)	Implications for the NDP and SEA
Strategic Flood Risk Assessment (SFRA) and Water Cycle Study	Evidence	2009	The Strategic Flood Risk Assessment (SFRA) provides a summary of flood risk in Herefordshire to inform the location of future development. The Water Cycle Study (WCS) examines how water resources and water supply infrastructure, wastewater treatment, water quality, sewerage and flood risk could constrain growth across Herefordshire.	There are two small tracts of land at risk from surface water flooding, both of which are located to the north of parish and in close proximity to Kings Acre Road. The neighbourhood area is situated in the River Wye catchment. Sub-catchments within this zone are one of the most rapid response flood warning systems in the SFRA area. Sub-catchments within this zone record a standard percentage run off of 35- 40%, which is potentially highly unsuitable for infiltration source control. The area has a very slow flood response (Tp-time to peak) time at around 11 hours.	<ul> <li>Biodiversity</li> <li>Climatic factors</li> <li>Material assets</li> <li>Population</li> <li>Water</li> </ul>	New development proposed through the Breinton NDP should be assessed against the capacity of local infrastructure. Up-to-date flood risk information should be gathered from the Environment Agency, in order to ensure that any flood risks are considered when preparing the Breinton NDP.

This document is copyright of Herefordshire Council. Please contact the Neighbourhood Planning team if you wish to reuse it in whole or part.

Plans and Programmes	Type of document	Date	Overview	Key message, target/objective/indicator	SEA topic(s)	Implications for the NDP and SEA
				The WCS identifies 30 sites in the River Wye catchment where current discharge consent licences cannot be shown to have no adverse effect.		

## **Appendix A2** – Baseline information for Breinton

N.B. This is based on countywide baseline information with some additions relevant to Breinton (in red). Where no locally specific data is available for current status, trends and targets, only countywide data is reported. Any gaps in data may be filled following additional research.

SA Objective <sup>1</sup>	SA Theme	Proposed indicator	Current status	Trends	Targets	Issues and constraints	Baseline (information) source				
SEA Topic covered by objective: Biodiversity, flora and fauna											
13. Value, maintain, restore or expand county biodiversity.	Natural environment	Net change in condition of SSSIs across Herefordshire.	Current status of local SSSIs: River Wye (Unfavourable recovering); Cage Brook Valley (mixed status); Little marsh Common (Unfavourable declining) (border)	Percentage of SSSI land in favourable condition. 2006: 22% 2007: 22% 2008: 22% 2010: 24% 2011: 27% Proportion of SSSI land that was in unfavourable condition but recovering increased between 2010 and 2012 going from 41% to 65%.	% of SSSI land in favourable condition (Increase) % of SSSI land in unfavourable condition but recovering (Increase) % of SSSI land in unfavourable condition and declining (Decrease)	Herefordshire's SSSIs are in extremely poor condition relative to England as whole, where 96.1% of all SSSI land was in favourable condition in April 2014. The proportion of SSSI in unfavourable condition but recovering is greater than England as a whole, where the figure currently stands at 58.6%.	NE & DEFRA Website (accessed July 2014)				

<sup>1</sup> Derived from the Pre Submission Core Strategy Sustainability Appraisal Assessment (May 2014)

This document is copyright of Herefordshire Council. Please contact the Neighbourhood Planning team if you wish to reuse it in whole or part.

SA Objective <sup>1</sup>	SA Theme	Proposed indicator	Current status	Trends	Targets	Issues and constraints	Baseline (information) source
				Proportion in unfavourable and declining condition had also decreased from 4% to 1%.			
13. Value, maintain, restore or expand county biodiversity.	Natural environment	After use of mineral sites especially wildlife habitat creation.	There is no countywide or locally specific data available at present.	-	Percentage of opportunities taken.	Should be monitored through AMR following the adoption of the Core Strategy, in line with SA recommendations.	-

SA Objective <sup>1</sup>	SA Theme	Proposed indicator	Current status	Trends	Targets	Issues and constraints	Baseline (information) source
13. Value, maintain, restore or expand county biodiversity.	Natural environment	Phosphate levels within the River Wye SAC and adjoining tributaries that receive increased phosphates from proportional growth.	The existing status of the Wye SAC between the Hay and Lugg confluence is currently meeting its phosphate and conservation targets.	The River Wye SAC was subject to a review of consents in 2010, as a number of sections of the river were found to have greater phosphate levels than those identified in Natural England's favourable condition tables.	The roll out of the Nutrient Management Plan will determine future targets.	New development within the area could lead to the water quality failing the phosphate levels and conservation objectives.	Nutrient Management Plan (2014)

SA Objective <sup>1</sup>	SA Theme	Proposed indicator	Current status	Trends	Targets	Issues and constraints	Baseline (information) source
13. Value, maintain, restore or expand county biodiversity.	Natural environment	Changes to protected habitats and impacts of species within the Herefordshire Local Biodiversity Action Plan.	The 2011-2013 AMR does not contain updated conservation data. Local sites (orchards) included in the UK Biodiversity Action Plan. Many of these are also under agri- environmental schemes.	2010/11: 17 Habitat Action Plans and 14 Species Action Plans are currently in operation across Herefordshire. There are no formal records of any unacceptable adverse impacts on habitats or protected species. Originally 156 Priority Species were identified for inclusion in Herefordshire's LBAP. Similarly Herefordshire's LBAP covered 23 habitats with Action Plans.	To protect or enhance the habitats of species identified. Zero net loss of habitats.	Herefordshire Biological Records Centre (HBRC) holds limited data on some individual sites.	
	hie document is co	wright of Horoford	 shire Council-Please c	ontact the Neighbr	urhaad Planning (	and if you wish to row	Le it in whole or part

\_\_\_\_\_

This document is copyright of Herefordshire Council. Please contact the Neighbourhood Planning team if you wish to reuse it in whole or part.

SA Objective <sup>1</sup>	SA Theme	Proposed indicator	Current status	Trends	Targets	Issues and constraints	Baseline (information) source
13. Value, maintain, restore or expand county biodiversity.	Natural environment	Changes in the areas of designated nature conservation sites as a consequence of planning permission.	Breinton has: SSSI: 3 (bordering parish) SWS: 21 <sup>2</sup> SINCs: 24 The River Wye SAC runs through the parish.	As of 2012, there had been no change in the areas of designated nature conservation sites as a consequence of the planning permissions granted.	To capitalise on opportunities to enhance the areas of value to nature conservation.	Should be monitored through AMR following the adoption of the Core Strategy, in line with SA recommendations.	NDP SEA/HRA Screening Notification Report (January 2014)

<sup>&</sup>lt;sup>2</sup> View SEA/HRA Screening Notification Report for further details.

This document is copyright of Herefordshire Council. Please contact the Neighbourhood Planning team if you wish to reuse it in whole or part. Page 5 of 17

SA Objective <sup>1</sup>	SA Theme	Proposed indicator	Current status	Trends	Targets	Issues and constraints	Baseline (information) source
13. Value, maintain, restore or expand county biodiversity.	Natural environment	Proportion of local sites where positive conservation management has or is being implemented.	The neighbourhood area comprises the following types of landscapes: Principal settled farmlands. Local sites known to be managed are: Breinton Wood (SWS) and; Wyevale Wood (SINC)		To increase the number of local sites under positive conservation management.	Should be monitored through AMR following the adoption of the Core Strategy, in line with SA recommendations.	Breinton Parish Council website (searched April 2014). Herefordshire Landscape Character Assessment (2004; updated 2009).

SA Objective <sup>1</sup>	SA Theme	Proposed indicator	Current status	Trends	Targets	Issues and constraints	Baseline (information) source
SEA Topic cover	ed by objectives: A	Aaterial assets					
14. Use natural resources and energy more efficiently.	Resource consumption and climate change	Maintaining Herefordshire Council's County Site and Monuments Register.	Countywide data would be too large to incorporate into this template. Whilst there is no locally specific data available at present, there are numerous archaeological and historic sites in Breinton according to the latest version of the register.	-	No specific targets identified, but need to ensure that the register is kept up to date.	Should be monitored through AMR following the adoption of the Core Strategy, in line with SA recommendations.	Herefordshire Environmental Records Register (search April 2014).

SA Objective <sup>1</sup>	SA Theme	Proposed indicator	Current status	Trends	Targets	Issues and constraints	Baseline (information) source
14. Use natural resources and energy more efficiently.	Resource consumption and climate change	Monitoring changes to historic landscapes.	Rapid townscape Assessments (2010) were only undertaken for Hereford, Ledbury and Ross There is photographic evidence that certain historic landscapes have not changed since they were painted by local artists many years ago. These landscapes are Riverside at Breinton Springs (J. Wathen c1891); Wye Bank at Warham and the Lawns at Warham (both Brian Hatton c.1908). Condition of highly sensitive local landscapes is also reported in the Urban Fringe Sensitivity Analysis.		To maintain or enhance current status.	Should be monitored locally.	Photographs by N. Geeson (member of Breinton NDP Steering Group) 2014. Urban Fringe Sensitivity Analysis (2010).

\_\_\_\_\_

This document is copyright of Herefordshire Council. Please contact the Neighbourhood Planning team if you wish to reuse it in whole or part.

SA Objective <sup>1</sup>	SA Theme	Proposed indicator	Current status	Trends	Targets	Issues and constraints	Baseline (information) source
15. Value, protect, enhance and restore the landscape quality of Herefordshire, including its rural areas and open spaces.	Natural environment	Number of developments meeting and surpassing national design standards.	sity, Flora and Fauna There is no countywide or locally specific data available at present.	-	No specific targets identified.	Should be monitored through AMR following the adoption of the Core Strategy, in line with SA recommendations.	-

SA Objective <sup>1</sup>	SA Theme	Proposed indicator	Current status	Trends	Targets	Issues and constraints	Baseline (information) source
15. Value, protect, enhance and restore the landscape quality of Herefordshire, including its rural areas and open spaces.	Natural environment	The need for, frequency and outcomes of planning enforcement investigations/ planning appeals concerning the aspects of local loss of locally important buildings within a conservation area.	Countywide data would be too large to incorporate into this template. There are no outstanding enforcement actions or appeals concerning locally important buildings within Huntingdon and Broomy Hill at present.	No historic records of any planning enforcement action or appeals concerning locally important buildings within the two conservation areas.	To maintain or enhance current status.	Current status must be verified by Dvt Mgt and Enforcement Officers.	Council Dvt Mgt records (searched April 2014)

This document is copyright of Herefordshire Council. Please contact the Neighbourhood Planning team if you wish to reuse it in whole or part. Page **10** of **17** 

SA Objective <sup>1</sup>	SA Theme	Proposed indicator	Current status	Trends	Targets	Issues and constraints	Baseline (information) source
SEA Topic cover	ed by objective: C	limatic Factors					
16. Reduce Herefordshire's vulnerability to the impacts of climate change as well as its contribution to the problem.	Resource consumption and climate change.	Transport patronage by mode.	% of Herefordshire residents who travel to work by: Car: 70.1% Foot: 14.7: Bicycle: 4.3% Bus: 2% Train: 0.8% Motorbike: 0.8% Taxi: 0.3% Other: 7% <i>There is no locally</i> <i>specific data</i> <i>available at present</i>	The number of people cycling or travelling by bus as the main form transport to get to work declined between 2001 and 2011 – across England and Wales there was little change in either. Walking or driving a car or van on the other hand increased.	To encourage the take up of less polluting forms of transport.	There are a lack of transport options for many rural communities and therefore high car ownership and dependency – the last decade has seen a 15 per cent increase in household car ownership, although this is not reflected in traffic flows of recent years with volumes in Hereford City and wider county having decreased. The proportion of people working from home increased over the decade from 15 per cent in 2001 to 17 per cent in 2011.	2011 Census

SA Objective <sup>1</sup>	SA Theme	Proposed indicator	Current status	Trends	Targets	Issues and constraints	Baseline (information) source
16. Reduce Herefordshire's vulnerability to the impacts of climate change as well as its contribution to the problem.	Resource consumption and climate change.	Number of decentralised energy schemes granted permission.	There is no countywide or locally specific data available at present.	-	To contribute towards the national target.	Should be monitored through AMR following the adoption of the Core Strategy, in line with SA recommendations.	-

SA Objective <sup>1</sup>	SA Theme	Proposed indicator	Current status	Trends	Targets	Issues and constraints	Baseline (information) source
16. Reduce Herefordshire's vulnerability to the impacts of climate change as well as its contribution to the problem.	Resource consumption and climate	Total CO2 emissions per capita	Latest figure dates back to 2010: 1.61 million tonnes (mtCO <sup>2</sup> ) There is no locally specific data available at present.	Between 2005 and 2010 Herefordshire's total and per capita carbon emission reduced by 7% and 8% respectively; while UK's total and per capita carbon emission reduced by 8% and 12% respectively within the same period. This trend hides an increase in emissions between 2009 and 2010 when total emissions in the county increased by 5% the same as across the UK (+5%).	To reduce the overall carbon emissions.	CO <sup>2</sup> emissions produced are decreasing.	Understanding Herefordshire: An integrated needs assessment (June 2013).

This document is copyright of Herefordshire Council. Please contact the Neighbourhood Planning team if you wish to reuse it in whole or part. Page 13 of 17

SA Objective <sup>1</sup>	SA Theme	Proposed indicator	Current status	Trends	Targets	Issues and constraints	Baseline (information) source
SEA Topic cover	ed by objective: Wa	ater					
17. Reduce the risk of flooding and the resulting detriment to public wellbeing, the economy and the environment.	Natural environment	Number of planning permissions granted contrary to the advice of the Environment Agency on flood defence grounds.	The 2011-2013 AMR does not contain updated conservation data. There is no locally specific data available at present.	2010/11: None There have been no approvals contrary to EA advice since reporting began in 2004.	To have no applications permitted contrary to EA advice.	Should be monitored through AMR following the adoption of the Core Strategy, in line with SA recommendations.	-
SEA Topic cover	ed by objective: Wa	ater, air, soil, mate	rial assets				
18. Minimise local and global pollution and protect or enhance environmental resources.	Natural environment	Agricultural land usage by quality	There is no countywide data available at present. 2011: Large tracts of land in and around Breinton were listed Grades 1 and 2 for their agricultural quality.	-	Measure the number of hectares of best and most versatile soil lost through development.	Should be monitored through AMR following the adoption of the Core Strategy, in line with SA recommendations.	West Midland ALC Map (Natural England 2011).

This document is copyright of Herefordshire Council. Please contact the Neighbourhood Planning team if you wish to reuse it in whole or part. Page 14 of 17

SA Objective <sup>1</sup>	SA Theme	Proposed indicator	Current status	Trends	Targets	Issues and constraints	Baseline (information) source
18. Minimise local and global pollution and protect or enhance environmental resources.	Natural environment	Percentage of river length assessed as good or very good chemical quality and ecological quality as required by the Water Framework Directive	Latest figure dates back to 2005: 84% There is no locally specific data available at present.	Figure steadily improved before going into decline: Herefordshire 1999 85.9%, 2000 89.5%, 2001 92.2%, 2002 91.8%	To ensure that rivers meet their conservation objectives and do not fall below the required standard of quality.	None identified.	The State of Herefordshire Report (2007) Water Framework Directive (2000).
SEA Topic cover	ed by objective: So	oil					
19. Ensure integrated, efficient and balanced land use.	Built environment	Percentage of all new development completed on previously developed land.	2011/13: 57% There is no locally specific data available at present.	2010/11: 67% Completions on PDL had risen to 71% by 2005.	To increase the number of homes built on PDL in line with the provisions of national planning policy.	The number of brownfield completions has fallen slightly in recent years, though this is probably the offshoot of tough market conditions.	Herefordshire Council AMR (2011/13)
19. Ensure integrated, efficient and balanced land use.	Built environment	Housing densities in urban and rural areas	There is no countywide or locally specific data available at present.	-	No specific targets identified.	Should be monitored through AMR following the adoption of the Core Strategy, in line with SA recommendations.	-

This document is copyright of Herefordshire Council. Please contact the Neighbourhood Planning team if you wish to reuse it in whole or part.

Page 15 of 17

SA Objective <sup>1</sup>	SA Theme	Proposed indicator	Current status	Trends	Targets	Issues and constraints	Baseline (information) source
19. Ensure integrated, efficient and balanced land use.	Built environment	Level of development in urban areas compared to rural.	There is no countywide or locally specific data available at present.	-	No specific targets identified.	Should be monitored through AMR following the adoption of the Core Strategy, in line with SA recommendations.	-
SEA Topic covere	ed by objective: Cι	Iltural heritage		I	L		
20. Value, protect or enhance the character and built quality of settlements and neighbourhoods and the county's heritage assets, historic environment and cultural heritage.	Built environment	Number and percentage of listed buildings and Scheduled Ancient Monuments on Buildings at Risk Register (English Heritage).	The 2011-2013 AMR does not contain updated conservation data. There are 8 listed buildings within the parish and 57 SMRs, none of which are currently recorded in the Buildings at Risk Register.	In 2011, there were 58 heritage assets in Herefordshire that were considered to be at high risk and included in the Heritage at Risk Register.	To maintain or enhance current status.	None of Breinton's listed buildings or SAMs are considered to be at risk at present.	Buildings at Risk Register (English Heritage; searched April 2014)

This document is copyright of Herefordshire Council. Please contact the Neighbourhood Planning team if you wish to reuse it in whole or part. Page 16 of 17

SA Objective <sup>1</sup>	SA Theme	Proposed indicator	Current status	Trends	Targets	Issues and constraints	Baseline (information) source
20. Value, protect or enhance the character and built quality of settlements and neighbourhoods and the county's heritage assets, historic environment and cultural heritage.	Built environment	The need for, frequency and outcomes of planning enforcement investigations/ planning appeals concerning the aspects of local loss of heritage assets, locally important buildings across the Parish and particularly within a conservation area.	Countywide data would be too large to incorporate into this template. There are no outstanding enforcement actions or appeals concerning locally important buildings within Huntingdon and Broomy Hill at present.	No historic records of any planning enforcement action or appeals concerning locally important buildings within the two conservation areas.	To maintain or enhance current status.	Current status must be verified by Dvt Mgt and Enforcement Officers.	Council Dvt Mgt records (searched April 2014)

#### Appendix A3 – Environmental issues identified from the Breinton baseline

These environmental issues are the same as most of those identified for the Herefordshire Core Strategy<sup>1</sup>

SEA Topic		Environmental issue	SA objectives
4	A :	High reliance upon the private car causing high levels of air pollution and in Hereford in particular	Objective 10
1	Air	Need to reduce carbon emissions by encouraging less polluting forms of transport.	Objective 16
2	Biodiversity	Habitats and species of national, regional and local importance are under pressure from the adaptation and diversification of farming and forestry employment.	Objectives 13 &15
		Minimise loss of biodiversity and expand opportunities for wildlife everywhere.	
3	Climatic factors	Reduce greenhouse gas emissions through planning, design and build.	Objective 16
4	Cultural heritage	Breinton has numerous Scheduled Ancient Monuments and listed buildings, all of which require ongoing protection and many in need of high levels of maintenance.	Objective 20
5	Flora and fauna	Conserve and enhance the character and quality of historic landscapes, including all types of natural flora and fauna.	Objective 15
6	Material assets	How the countryside can continue to be managed in an economically, socially and environmentally beneficial way in the face of continuing pressures on traditional farming.	Objectives 14 & 18
7	Population	Minimise energy waste through good designs, which help to reduce energy consumption and maximise efficiency.	Objective 15
		Need to avoid enforcement investigations/action concerning locally important buildings and those within conservation areas in particular.	
8	Soil	Promoting development of previously developed land and buildings as opposed to greenfield sites or agricultural land of the highest quality.	Objectives 18 & 19
9	Water	Issues relating to availability of resources, foul drainage, pollution, and abstraction in a county which supports water dependent biodiversity of international and national importance, given the predicted climate change consequences for water availability and demanding projections for new housing.	Objectives 17 & 18

<sup>&</sup>lt;sup>1</sup> Derived from the Pre Submission Core Strategy Sustainability Appraisal Assessment (May 2014) and LDF General Scoping Report (June 2007)

This document is copyright of Herefordshire Council. Please contact the Neighbourhood Planning team if you wish to reuse it in whole or part. Page 1 of 2

Steady decline in the chemical quality of rivers over the last 10 years.	
--	--

SEA Topic(s)	SEA Objective(s)	SA Objective(s)	Sub-objectives/Appraisal Questions	Indicators	Targets
Air	<ul> <li>To improve air quality.</li> <li>To reduce the effect of traffic on the environment</li> </ul>	<ul> <li>Minimise local and global pollution and protect or enhance environmental resources.</li> </ul>	<ul> <li>Minimise water, air, soil, groundwater, noise and light pollution from current activities and the potential for such pollution.</li> </ul>	Transport patronage by mode.	To increase the take up of less polluting forms of transport.
			<ul> <li>Protect or enhance the quality of watercourses.</li> </ul>		
			<ul> <li>Provide opportunities to improve soil quality or reduce contaminated land.</li> </ul>		
Biodiversity, Flora and fauna	To maintain or enhance nature conservation (biodiversity, flora and	<ul> <li>Value, maintain, restore and expand county biodiversity.</li> </ul>	• Protect or enhance habitats of international, national, regional or local importance.	Net change in condition of SSSIs across Herefordshire.	% of SSSI land in favourable condition (Increase)
	fauna)	• Value, protect, enhance and restore the landscape quality of Herefordshire, including its rural areas and open spaces.	<ul> <li>Protect international, national, regional or locally important terrestrial or aquatic species.</li> <li>Maintain wildlife corridors and minimise fragmentation of ecological areas and green</li> </ul>		% of SSSI land in unfavourable condition but recovering (Increase) % of SSSI land in unfavourable condition and
			<ul> <li>spaces.</li> <li>Manage access to sites in a sustainable way that protects or enhances their nature conservation value.</li> </ul>	After use of mineral	declining (Decrease)
				After use of mineral sites especially wildlife habitat creation.	Percentage of opportunities taken.

This document is copyright of Herefordshire Council. Please contact the Neighbourhood Planning team if you wish to reuse it in whole or part.

Page **1** of **8** 

SEA Topic(s)	SEA Objective(s)	SA Objective(s)	Sub-objectives/Appraisal Questions	Indicators	Targets
			<ul> <li>Create new appropriate habitats.</li> <li>Value, enhance and protect natural environmental assets including AONB's, historic landscapes, open spaces, parks and gardens and their settings</li> </ul>	Phosphate levels within the River Wye SAC and adjoining tributaries that receive increased phosphates from proportional growth.	The roll out of the Nutrient Management Plan will determine future targets
			<ul> <li>Encourage local stewardship of local environments, for example by promoting best practices in agricultural management.</li> <li>Ensure that environmental</li> </ul>	Changes to protected habitats and impacts of species within the Herefordshire Local Biodiversity Action Plan.	To protect or enhance the habitats of species identified. Zero net loss of habitats.
			<ul> <li>Ensure that environmental impacts caused by mineral operations and the transport of minerals are minimised.</li> <li>Promote the use of rural areas and open space by all, encourage easy non-car</li> </ul>	Changes in the areas of designated nature conservation sites as a consequence of planning permission.	To capitalise on opportunities to enhance the areas of value to nature conservation.
			based access, and accommodate the needs of disabled users.	Proportion of local sites where positive conservation management has or is being implemented.	The number of local sites under positive conservation management (Increase).

This document is copyright of Herefordshire Council. Please contact the Neighbourhood Planning team if you wish to reuse it in whole or part. Page 2 of 8

SEA Topic(s)	SEA Objective(s)	SA Objective(s)	Sub-objectives/Appraisal Questions	Indicators	Targets
	<ul> <li>To reduce contributions to climate change</li> <li>To reduce vulnerability to climate change</li> </ul>	Reduce Herefordshire's vulnerability to the impacts of climate change as well as its contribution to the problem.		Number of decentralised energy schemes granted permission. Total CO2 emissions per capita.	To contribute towards the national target. To reduce the overall carbon emissions.

SEA Topic(s)	SEA Objective(s)	SA Objective(s)	Sub-objectives/Appraisal Questions	Indicators	Targets
Cultural heritage	To conserve or enhance the historic environment, heritage assets and cultural heritage.	Value, protect or enhance the character and built quality of settlements and neighbourhoods and the county's heritage assets, historic environment and cultural heritage.	<ul> <li>Preserve, protect or enhance Conservation Areas, Listed Buildings, archaeological remains, and other features and areas of historical heritage and cultural value e.g. locally listed buildings.</li> <li>Prevent development which is inappropriate in scale, form or design to its setting or to its function or local area.</li> <li>Encourage development that creates and sustains well- designed, high quality built environments that incorporate green space, encourage biodiversity and promote local distinctiveness</li> </ul>	Number and percentage of listed buildings and Scheduled Ancient Monuments on Buildings at Risk Register (English Heritage). The need for, frequency and outcomes of planning enforcement investigations/ planning appeals concerning the aspects of local loss of heritage assets, locally important buildings across the Parish and particularly	To maintain or enhance current status in Breinton. To maintain or enhance current status in Breinton.
			<ul> <li>and sense of place.</li> <li>Encourage cleanliness and/or improve the general appearance of the area.</li> </ul>	within a conservation area.	

assetsand man-made resources.and energy more efficiently.and energy more efficiently.and energy more efficiently.and minimise the consumption of non- renewable energy i.e. from fossil fuels.Herefordshire Council's County Site and Monuments Register.identified, but ne ensure that the register is kept u date.• To maintain or enhance the quality of landscapes and townscapes• Minimise local and global pollution and protect or enhance environmental resources.• Minimise the consumption of water, land, soil, minerals, aggregates and other raw materials by all? E.g. through integrated transport, sustainable resource-efficient design, local sourcing of food, goods, materials.Herefordshire Council's County Site and Monuments Register.identified, but ne ensure that the register is kept u date.• To improve the quality of surroundings• On improve the quality of surroundings• On improve the quality of surroundings• Minimise the consumption of water, land, soil, minerals, aggregates and other raw materials by all? E.g. through integrated transport, sustainable resource-efficient design, local sourcing of food, goods, materials.Monitoring changes to historic landscapes.• Encourage the re- use/enhancement (to high standards of sustainable resource-efficient design) of existing buildings andMeasure the num of hectares of be and most versati lost through	SEA Topic(s)	SEA Objective(s)	SA Objective(s)	Sub-objectives/Appraisal Questions	Indicators	Targets
Encourage the use of clean technologies and water minimisation techniques.		<ul> <li>and man-made resources.</li> <li>To maintain or enhance the quality of landscapes and townscapes</li> <li>To improve the quality</li> </ul>	<ul><li>and energy more efficiently.</li><li>Minimise local and global pollution and protect or enhance environmental</li></ul>	<ul> <li>and minimise the consumption of non-renewable energy i.e. from fossil fuels.</li> <li>Minimise the consumption of water, land, soil, minerals, aggregates and other raw materials by all? E.g. through integrated transport, sustainable resource-efficient design, local sourcing of food, goods, materials.</li> <li>Encourage the re-use/enhancement (to high standards of sustainable resource-efficient design) of existing buildings and minimise the need for new build.</li> <li>Encourage the use of clean technologies and water</li> </ul>	Herefordshire Council's County Site and Monuments Register. Monitoring changes to historic landscapes.	register is kept up to date. No specific targets identified. Measure the number of hectares of best and most versatile soil

SEA Topic(s)	SEA Objective(s)	SA Objective(s)	Sub-objectives/Appraisal Questions	Indicators	Targets
Population	To improve the health and well-being of the population.	Value, protect, enhance or restore the landscape quality of Herefordshire, including its rural areas and open spaces.	<ul> <li>Value, enhance and protect natural environmental assets including AONB's, historic landscapes, open spaces, parks and gardens and their settings.</li> <li>Encourage local stewardship of local environments, for example by promoting best practices in agricultural management.</li> <li>Ensure that environmental impacts caused by mineral operations and the transport of minerals are minimised.</li> <li>Promote the use of rural areas and open space by all, encourage easy non-car based access, and accommodate the needs of disabled users.</li> </ul>	Number of developments meeting and surpassing national design standards. The need for, frequency and outcomes of planning enforcement investigations/ planning appeals concerning the aspects of local loss of locally important buildings within a conservation area.	No specific targets identified. To maintain or enhance current status in Breinton.

This document is copyright of Herefordshire Council. Please contact the Neighbourhood Planning team if you wish to reuse it in whole or part. Page 6 of 8

SEA Topic(s)	SEA Objective(s)	SA Objective(s)	Sub-objectives/Appraisal Questions	Indicators	Targets
Soil	To conserve soil resources and quality	Minimise local and global pollution and protect or enhance environmental resources.	Minimise water, air, soil, groundwater, noise and light pollution from current activities and the potential for such pollution.	Percentage of all new development completed on previously developed land.	To increase the number of homes built on PDL in line with the provisions of national planning policy.
		Ensure integrated,     efficient and belanced	Provide opportunities to		To increase the number of homes buil on PDL in line with the provisions of national planning policy.
		efficient and balanced land use.	improve soil quality or reduce contaminated land.	Housing densities in urban and rural areas.	
			• Ensure new developments are in appropriate locations, optimising the use of previously developed land and buildings, primarily focussed on the urban areas and are accessible by walking, cycling or sustainable transport and/or will increase the share of these transport modes, thereby reducing the need to travel.		

This document is copyright of Herefordshire Council. Please contact the Neighbourhood Planning team if you wish to reuse it in whole or part. Page 7 of 8

SEA Topic(s)	SEA Objective(s)	SA Objective(s)	Sub-objectives/Appraisal Questions	Indicators	Targets
Water	<ul> <li>To improve water quality</li> <li>To provide for sustainable sources of water supply</li> <li>To reduce, avoid and manage flood risk</li> </ul>	<ul> <li>Reduce the risk of flooding and the resulting detriment to public well-being, the economy and the environment.</li> <li>Minimise local and global pollution and protect or enhance environmental resources.</li> </ul>	<ul> <li>Reduce flood risk both presently and taking into account climate change.</li> <li>Prevent inappropriate development of the floodplain, and include flood protection systems.</li> <li>Include sustainable urban drainage systems where appropriate.</li> <li>Minimise water, air, soil, groundwater, noise and light pollution from current activities and the potential for such pollution.</li> <li>Protect or enhance the quality of watercourses.</li> </ul>	Number of planning permissions granted contrary to the advice of the Environment Agency on flood defence grounds. Percentage of river length assessed as good or very good chemical quality.	To have no applications permitted contrary to EA advice. To ensure that rivers meet their conservation objectives and do not fall below the required standard of quality.

# Appendix 3

Date: 22 July 2014 Our ref: 124261 Your ref: None

James Latham Technical Support Officer Neighbourhood Planning, Strategic Planning & Conservation teams Herefordshire Council

BY EMAIL ONLY neighbourhoodplanning@herefordshire.gov.uk



Customer Services Hornbeam House Crewe Business Park Electra Way Crewe Cheshire CW1 6GJ

T 0300 060 3900

Dear Mr Latham

## Breinton Strategic Environmental Assessment Scoping and Habitat Regulations Assessment Screening

Thank you for your consultation on the above dated 20 June 2014 which was received by Natural England on the same date.

Natural England is a non-departmental public body. Our statutory purpose is to ensure that the natural environment is conserved, enhanced, and managed for the benefit of present and future generations, thereby contributing to sustainable development.

Where Neighbourhood Plans could have significant environmental effects, they may require a Strategic Environmental Assessment (SEA) under the Environment Assessment of Plans and Programmes Regulations 2004.

Further guidance on deciding whether the proposals are likely to have significant environmental effects and the requirements for consulting Natural England on SEA are set out in the National Planning Practice Guidance at:

http://planningguidance.planningportal.gov.uk/blog/guidance/strategic-environmental-assessmentand-sustainability-appraisal/does-a-neighbourhood-plan-require-a-sustainability-appraisal/

We welcome the production of this SEA Scoping report. The following comments are intended to further improve the SEA and its usefulness in assessing the Neighbourhood Plan.

## Appendix A1 – Plans, policies and programmes

In addition to the plans, policies and programmes listed, we suggest that the following are relevant and should be added:

- The EC Conservation of Habitats and Species Regulations 2010
- The EC Water Framework Directive 2000
- The Wildlife and Countryside Act 1981
- The Countryside and Rights of Way Act 2000
- The Natural Environment and Rural Communities Act 2006
- Herefordshire Local Biodiversity Action Plan



Page 1 of 3

## Appendix A2 – Baseline information for Breinton

## Biodiversity, flora and fauna

Against the proposed indicator *"Net change in condition of SSSIs across Herefordshire"*, under *"current status"* the table states that there is no data available. Natural England is able to provide up to date information on the condition of SSSI's. Please contact us for this information as and when required.

Under the proposed indicator *"Changes to protected habitats and impacts of species within the Herefordshire Local Biodiversity Action Plan"*, no baseline information source has been identified. Maps of priority habitats and species are available on *Magic*, Defra's GIS package for environmental assets (<u>www.natureonthemap.naturalengland.org.uk</u>).

Baseline information on the landscape and open spaces needs to be included under SA objective 15: *"Value, protect, enhance and restore the landscape quality of Herefordshire, including its rural areas and open spaces"*. Reference could be made to the county Landscape Character Assessment and Landscape Characterisation studies including Historic Landscape Characterisation if this has been carried out.

## Water, air, soil and material assets

This section (or suitable alternative) should include information on geodiversity. The baseline and assessment should make reference to geological conservation and the need to conserve, interpret and manage geological sites and features, both in the wider environment and in relation to designated features. The Herefordshire & Worcestershire Earth Heritage Trust may be of assistance.

The proposed indicator *"Agricultural land usage by quality"* has no countywide data identified. Agricultural land classification maps are available via Magic (website above). We suggest as an indicator that the Local Planning Authority could monitor and report on the number of hectares of best and most versatile agricultural land (grades 3a and higher) lost to development.

## Appendix A3 – Environmental issues identified from the Breinton baseline

We note that landscape, soil and geodiversity are not covered. These issues should be added to the SEA baseline information, so that significant impacts on these aspects of the environment can be given appropriate consideration.

Under the SEA topic "Biodiversity", we suggest that development should be noted as an additional pressure.

## Appendix A4 – SEA framework (objectives, indicators and targets)

Not all of the sub-objective/appraisal questions listed under the SEA topic "air" are relevant; i.e. sub-objectives covering watercourses, soils and contaminated land.

Under the SEA topic *"biodiversity, flora and fauna"* and the SEA objective *"Value, protect, enhance and restore the landscape quality of Herefordshire, including its rural areas and open spaces"*, landscape quality and open spaces have not been covered in the sub-objectives/appraisal questions or indicators. Relevant indicators should be added, or else it will be impossible to monitor the impacts of the plan on the landscape and open space. Reference could be made to the county Landscape Character Assessment and Landscape Characterisation studies including Historic Landscape Characterisation if this has been carried out. Applications resulting in the loss of open space could be monitored.



Page 2 of 3

Under the indicator *"After use of mineral sites especially wildlife habitat creation"*, no targets have been identified. We suggest that perhaps the percentage of opportunities taken could be monitored.

Under SEA topic *"material assets"*, there are no targets identified against the indicator *"monitoring changes to the historic landscape"*. We suggest that the LPA could monitor the number of applications permitted despite a significant impact on the landscape having been identified.

No targets have been identified against the indicator *"Agricultural land use by quality"*. We suggest that the LPA could monitor the Ha of best and most versatile agricultural land lost to development.

The inclusion of the SEA objective "Value, protect, enhance and restore the landscape quality of Herefordshire, including its rural areas and open spaces" against the SEA topic "population" is not relevant; we recommend instead including it under material assets. Additional indicators or targets could be included around the number of permissions granted despite a significant impacts on the landscape, and hectares of open space lost to development.

Some of the sub-objectives/appraisal questions proposed in relation to the SEA topic "soil" are not about soils, i.e. the third bullet "Ensure new developments are in appropriate locations, optimising the use of previously developed land and buildings, primarily focussed on the urban areas and are accessible by walking, cycling or sustainable transport and/or will increase the share of these transport modes, thereby reducing the need to travel". Additional indicators or targets could be included around hectares of the best and most versatile agricultural land lost to development.

Under the SEA topic *"water"*, the indicator *"Percentage of river length assessed as good or very good chemical quality"* should also refer to ecological quality. Reference could be made to the Water Framework Directive.

## Habitats Regulations Assessment Screening

We note the recommendation that a full Habitat Regulations Assessment Screening is undertaken due to proximity to the River Wye Special Area of Conservation.

We would be happy to comment further should the need arise but if in the meantime you have any queries please do not hesitate to contact us.

For any queries relating to the specific advice in this letter <u>only</u> please contact Hayley Fleming on 0300 060 1594. For any new consultations, or to provide further information on this consultation please send your correspondences to <u>consultations@naturalengland.org.uk</u>.

We really value your feedback to help us improve the service we offer. We have attached a feedback form to this letter and welcome any comments you might have about our service.

Yours sincerely

Hayley Fleming South Mercia area team



Page 3 of 3



WEST MIDLANDS REGION

Neighbourhood Planning Team Herefordshire Council Planning Services PO Box 230 Blueschool House Blueschool Street Hereford HRI 2ZB. Our ref: Your ref:

Telephone0121 625 6887Fax0121 625 6820

15 August 2014

Dear Sir or Madam

## CONSULTATION ON SEA SCOPING REPORTS FOR NEIGHBOURHOOD PLANS IN:

## (Bartestree & Lugwardine; Breinton; Brimfield little Hereford; Callow & Haywood; Dorstone; Eardisley; Lyonshall; Peterchurch; Staunton on Wye; Stretton Sugwas; Sutton St. Nicholas; Wellington; Whitbourne; Withington).

Thank you for your e-mails and the invitation to comment on the SEA Scoping Reports for the Neighbourhood Plans listed above. We have no substantive objection to the contents of the documents but have the following comments and recommendations which we urge you to consider before finalizing the reports.

Firstly, as regards terminology there appears to be very little reference made to "heritage assets" generally which leaves a perhaps undue emphasis upon designated assets such as conservation areas, listed buildings and SAMs. This is at variance with the Government's objective, expressed as a core planning principle in the National Planning Policy Framework (NPPF) to "conserve heritage assets in a manner appropriate to their significance, so that they can be enjoyed for their contribution to the quality of life of this and future generations". No distinction is made here between designated and undesignated assets. The accompanying Planning Practice Guidance also states (inter alia) that local planning authorities should identify specific opportunities within their area for the conservation and enhancement of heritage assets and equally this applies to all such assets.

We strongly encourage you, therefore, to weave the term "heritage assets" into the SEA templates wherever reference is made to the cultural heritage. It is difficult to be more specific as there is a degree of variation in the template content across the range of

Neighbourhood Plans covered, presumably due to differing authorships. Nevertheless in English Heritage's view some templates are more successful at reflecting historic environment concerns than others. In this regard we would particularly endorse the approach taken in relation to Dorstone, Breinton, Stretton Sugwas, Peterchurch, Brimfield and Whitbourne and suggest similar wording is applied to the other NP templates. That said, however, we would also suggest slight rewording and additions to those preferred templates.

Taking the Dorstone "Task 4" template (page 3 of 7) and the Cultural heritage SA Objective as an example, we would suggest "Value protect and enhance the character and built quality of settlements and neighbourhoods and the county's *heritage assets*, historic environment and cultural heritage". Similarly under Sub-objectives consider "Preserve, protect and enhance *heritage assets*, including Conservation Areas......" Under Indicators please consider ".....aspects of local loss of *heritage assets and* locally important buildings across the Parish *and particularly* within a conservation area. Under Targets we would suggest "To wherever possible improve upon or otherwise maintain current status...". This reflects (inter alia) the repeated statement for each Parish under Environmental Issues that many listed buildings are in need of high levels of maintenance and there may eg be the potential for grant schemes. In the same vein, where applicable (eg Lyonshall) it should we believe be a target to "Promote opportunities to achieve the removal of heritage assets from the *At Risk Register*".

A further Indicator and Target that features in some templates (eg Staunton on Wye, Brimfield and Withington and we suggest should apply to all is *"Maintaining Herefordshire Council's Sites and Monuments Register"* with a target of *"Ensure that the Herefordshire Council Sites and Monuments Register is kept up to date"*. It should in fact be possible to use the Register as an effective monitoring tool in relation to the changing status of heritage assets and the effectiveness of planning tools in achieving their conservation and enhancement. We would strongly suggest that you hold detailed discussions in this respect with your own Council historic environment specialists in order to achieve an effective indicator for the wider historic environment beyond designated heritage assets.

A final minor comment is that there are apparently stray references to "Huntingdon and Broomy Hill" that appear in the templates for Breinton and Stretton Sugwas and presumably these need editing out.

I hope you find this advice helpful.

Yours faithfully

Pete Boland Historic Places Adviser E-mail: peter.boland@english-heritage.org.uk

# Appendix 3a

Date: 27 March 2015 Our ref: 145319 Your ref: Breinton

NATURAL ENGLAND

Customer Services Hornbeam House Crewe Business Park Electra Way Crewe Cheshire CW1 6GJ

T 0300 060 3900

Mr J Latham Herefordshire Council Planning Services, Blueschool House, Blueschool Street Hereford, HR1 2ZB

BY EMAIL ONLY

Dear Mr Latham

## Re: Breinton Neighbourhood Development Plan SEA and HRA

Thank you for your consultation on the above dated the 13 February and received by Natural England on 14 February 2015.

Natural England is a non-departmental public body. Our statutory purpose is to ensure that the natural environment is conserved, enhanced, and managed for the benefit of present and future generations, thereby contributing to sustainable development.

## THE CONSERVATION OF HABITATS AND SPECIES REGULATIONS 2010 (AS AMENDED) (HABITATS REGULATIONS)

## Habitats Regulations Assessment (HRA) Report

This HRA should reflect the most up to date version of the Herefordshire Core Strategy HRA which is to be submitted as part of the examination of the Core Strategy. Therefore we advise that if you wish to proceed with the Neighbourhood Plan, prior to the adoption of the Core Strategy, the HRA will need to be amended and updated.

In Section 8 of the HRA, it appears the basis for the conclusion of no likely significant effect from the Breinton Neighbourhood Development Plan (NDP), in combination with the draft Herefordshire Local Plan (Core Strategy), is that in combination effects have been ruled out as the NDP aligns with the draft Local Plan.

The draft Local Plan has not yet been adopted and both it, and its HRA, are therefore potentially subject to further changes. Given this, relying on the draft Local Plan and its HRA to avoid or mitigate for any potential impact are not considered sufficient to be certain of avoiding impact at this stage. The NDP's HRA may, of course, rely on the evidence supporting the Local Plan's HRA to draw conclusions as to whether the policies in the plan will have significant effects on the River Wye Special Area of Conservation (SAC) ), and incorporate mitigation measures as necessary.

We note that a number of policies in the NDP relate to new development (housing and commercial). Natural England is concerned that, given the NDP is progressing in advance of the Local Plan, and



Page 1 of 2

cannot therefore rely on the policies within the local plan or its associated HRA, there remains a risk of likely significant effect on the River Wye SAC, with respect to water quality impacts. We have therefore suggested the following to address this issue:

- Additional wording for policies B1, B4, B5 and B18 to ensure that development can only
  proceed where any adverse effects on the River Wye SAC can be avoided and mitigated,
  and
- an additional criterion within polices B1, B4, B5 and B18, which stipulates that development will only be permitted when it does not compromise the ability of the nutrient management plan to deliver the necessary overall nutrient reductions along those stretches of the River Wye SAC which are already exceeding water quality targets or are at risk of doing so.

Natural England would suggest that amendments to both the HRA and these policies are necessary to provide the necessary certainly that likely significant effects can be avoided, and therefore enable the NDP to progress in advance of the Core Strategy.

## **Draft Breinton Environment Report**

Natural England welcomes the production of an Environmental Report. Having reviewed the report Natural England confirms that it meets the requirements of the Strategic Environmental Assessment (SEA) European Directive and national regulations, and that we concur with its conclusions.

We would be happy to comment further should the need arise but if in the meantime you have any queries please do not hesitate to contact us.

For any queries relating to the specific advice in this letter <u>only</u> please contact Gillian Driver on 0300 060 4335. For any new consultations, or to provide further information on this consultation please send your correspondences to <u>consultations@naturalengland.org.uk</u>.

We really value your feedback to help us improve the service we offer. We have attached a feedback form to this letter and welcome any comments you might have about our service.

Yours sincerely

Gillian Driver

Miss Gillian Driver Planning Adviser South Mercia Team



Page 2 of 2

# Appendix 4

NDP Objectives vers	NDP Objectives versus SEA Objectives (SMART and Compatibility Test)						
SEA Stage B1	Key:	SMART criteria:					
+	Compatible	S – Specific:	NDP objectives should specify what is intended to be done in detail and should not be open to a wide range of misinterpretations	The following matrix appraises the emerging Breinton NDP Objectives in terms of their			
-	Possible conflict	M – Measurable:	It should be possible to monitor NDP objectives in a quantifiable way, by the use of indicators. Indicators should be measurable with limited resource implications.	SMART criteria and their compatibility with the SEA Objectives.			
0	Neutral	A – Attainable/achievable:	NDP objectives should be achievable and deliverable, related to the scale of growth proposed	These objectives have been developed from both Government guidance on SEA and			
x	No relationship between objectives	R – Realistic:	NDP objectives should relate to the overall vision of the plan. Likewise, chosen indicators should relate to objectives and their outcomes.	from the local evidence base gathered for identifying the NDP issues.			
?	Unclear, more information needed	T – Time-Bound:	Objectives should be specific to the NDP period or another specified time-frame. Objectives should be associated with a target and indicators should specify when the target should be achieved.				

### SEA Objectives

- 1. To maintain or enhance nature conservation (biodiversity, flora and fauna)
- 2. To maintain or enhance the quality of landscapes and townscapes
- 3. To improve quality of surroundings
- 4. To conserve or where appropriate enhance the historic environment and cultural heritage
- 5. To improve air quality
- 6. To reduce the effect of traffic on the environment
- 7. To reduce contributions to climate change
- 8. To reduce vulnerability to climate change
- 9. To improve water quality
- 10. To provide for sustainable sources of water supply
- 11. To avoid, reduce and manage flood risk
- 12. To conserve soil resources and quality
- 13. To minimise the production of waste
- 14. To improve the health of the population
- 15. To reduce crime and nuisance
- 16. To conserve natural and manmade resources

Review of NDP Object
----------------------

NDP objectives	SEA	objec	tives																	
	1	2	3	4	5	6	7	8	9	10	11	12	13	14	15	16	Conclusions	Recommendations	SMART Test of NDP objective	After SMART objective
<b>Objective 1</b> To promote a level of housing growth to help meet the indicative housing target for Herefordshire that is proportionate to the size of Breinton parish and its settlements so that the parish retains its essentially rural character.	+	+	+	+	+	+	+	?	?	+	0	?	?	X	X	?	This objective infers that development should take place in accordance with the Core Strategy policies. Therefore sufficient safeguards exist to ensure mitigation.	None.	This objective is specific and measurable via the Authority Monitoring Report (AMR). It will be attainable, achievable and realistic.	Deliver proportional growth in line with the Core Strategy.
<b>Objective 2</b> To ensure that new housing developed in Breinton over the plan period provides a suitable range of tenures, types and sizes of homes so that opportunities are provided for local people of all ages to continue to live in the parish.	+	+	+	+	+	+	+	?	?	?	?	?	?	x	X	x	This objective is compatible with the majority of the relevant SEA objectives. Policy safeguards existing within both the Core Strategy and NDP to mitigate any impacts.	None	This objective is specific and measurable via the Authority Monitoring Report (AMR). It will be attainable, achievable and realistic.	Deliver minimal housing growth for local needs in line with the Core Strategy policy with minimal impact on the rural surroundings.

Objective 3 To promote the highest possible environmental standards, by encouraging landowners and developers to exceed minimum standards required by existing regulations.	+	+	+	+	+	X	+	+	+	+	+	+	+	+	X	+	This objective is compatible with the relevant SEA objectives.	This objective meets all the SMART objectives	Deliver appropriately designed and sustainable developments.
<b>Objective 4</b> To protect the best quality agricultural land and soils as scarce national resources and support the growth of local agriculture and extensive fruit growing, by wherever possible using farming methods and practices that protect the environment and preserve the distinctive rural landscape of this part of Herefordshire. (see Figures 4, 5, 6 7 and 8).	+	+	+	+	+	X	+	+	?	X	+	+	+	x	X	+	This objective is compatible with the relevant SEA objectives.	This objective meets all the SMART objectives	Preserve the best quality agricultural land save for policies and proposals elsewhere in the NDP.

Objective 5 To protect Breinton parish's limited community assets and to encourage provision of additional, appropriate community assets.	?	?	?	?	-	-	-	-	0	0	?	?	x	+	X	?	To protect and retain existing facilities within the parish would not have any negative effect on the SEA objectives. However, the creation of new facilities may be to the detriment of natural and environmental assets and so the compatibility of this aspect of the objective is currently vague, as the exact location of the new facilities is not currently known.	Further details would be required on the location of any new community facilities, but policy safeguards existing within both the Core Strategy and the NDP to mitigate any impacts.	This objective relates well to the overall vision and has the ability to be monitored, and it is achievable. The timeframe is not indicated but will be for the lifetime of the plan.	Protecting existing local community facilities and exploring opportunities for the creation of a more sustainable community.
<b>Objective 6</b> To protect and improve a network of links to, from and within Breinton.	?	?	?	?	?	?	X	X	x	x	X	X	?	X	X	X	Whilst this objective is supported by Policies B10 and B11 within the NDP, further details would be required, in order to fully assess its compatibility with SEA objectives.	Further details and information would be required to understand the implications of this objective on the SEA objectives.	Although two policies have been included within the NDP to make this objective achievable and realistic during the timeframe of the neighbourhood plan, it is rather vague and should be more specific in its approach.	Improve sustainable transport or movement opportunities during the plan period.
Objective 7 To continue as an area free of chemical, airborne, noise or light pollution on the boundary of Hereford City: providing recreational opportunities including walking, running, cycling, riding and river based activities in exceptional countryside.	?	?	?	?	+	+	+	+	x	X	?	?	x	x	X	?	It is impossible to assess the impact of this objective on the natural and built environs, as the exact nature and location of the recreational opportunities to be facilitated by the NDP are currently unknown. Policy safeguards existing within both the Core Strategy and the NDP to mitigate any impacts.	Any recreational opportunities promoted through the NDP should take account of the SEA objectives.	This objective meets all the SMART objectives	Exploring opportunities to provide recreational opportunities by 2031.

<b>Objective 8</b> To protect and enhance the traditional heritage and landscapes such	+	+	+	+	+	+	+	+	0	0	0	+	x	+	x	+	Generally compatible with the relevant SEA objectives.	None.	This objective meets all the SMART objectives	Exploring opportunities to protect or enhance the traditional heritage and landscapes up to 2031.
as the parish's designated and non-designated heritage assets, traditional orchards, hedges, low density, dispersed settlement pattern, and fine rural views including along the Wye and to the Black Mountains.																				
<b>Objective 9</b> To support the growth of existing businesses.	?	?	?	?	-	-	-	-	0	0	?	?	x	+	X	?	This objective relates to Policy B18 of the NDP and which seeks to ensure the continued use of an existing employment site and resist inappropriate alternative uses. However, the scale and nature of the growth of existing premises on site is not currently known and consequently the impact of this on the SEA objectives is vague.	Further details would be required on the scale and nature of any new or expanded employment premises on the said employment site and mitigation measures put in place to ensure there would be no adverse impacts on traffic, air quality, climate change issues and flood risk.	This objective meets the requirements of the SMART analysis as it is relative to the vision and achievable on the ground. Although this objective does not specifically state a timeframe in which it will be delivered, the objective as a whole is for the plan period and will in fact influence the area beyond the Plan period.	Encouraging the growth of existing businesses so long as they pose no threat to the sustainability of the landscape and natural qualities of the parish.

NDP Objectives ve	ersus SEA Objectives (SMAR	T and Compatibility Test)	
SEA Stage B1	Key:	SMART criteria:	
+	Compatible/very compatible	S – Specific:	NDP objectives should specify what is intended to be done in detail and should not be open to a wide range of misinterpretations
-	Possible conflict	M – Measurable:	It should be possible to monitor NDP objectives in a quantifiable way, by the use of indicators. Indicators should be measurable with limited resource in
0	Neutral	A – Attainable/achievable	NDP objectives should be achievable and deliverable, related to the scale of growth proposed
Х	No relationship between objectives	R – Realistic:	NDP objectives should relate to the overall vision of the plan. Likewise, chosen indicators should relate to objectives and their outcomes.
?	Unclear, more information needed	T – Time-Bound:	Objectives should be specific to the NDP period or another specified time-frame. Objectives should be associated with a target and indicators should sp the target should be achieved.

SEA Objectives	Baseline carried over from Stage A
1. To maintain or enhance nature conservation (biodiversity, flora	1. Breinton has: 1 SAC; 1 SSSI; 12 SWS; 10 SINCs. There are no NNRs and LNRs.
<ul><li>and fauna)</li><li>2. To maintain or enhance the quality of landscapes and townscapes</li></ul>	2. There are no outstanding enforcement actions or appeals concerning locally important buildings within the par conservation areas.
3. To improve quality of surroundings	3. No baseline data available.
4. To conserve or where appropriate enhance the historic	4. There are numerous scheduled monuments across the parish according to the latest version of the County Sit
environment and cultural heritage 5. To improve air quality	5. Between 2005 and 2010 Herefordshire's total and per capita carbon emission reduced by 7% and 8% respectively within the same period.
6. To reduce the effect of traffic on the environment	6. % of Herefordshire residents who travel to work by: Car: 70.1%, Foot: 14.7; Bicycle: 4.3%, Bus: 2%, Train: 0.8%
7. To reduce contributions to climate change	7. Figures on Herefordshire's C0 <sup>2</sup> emissions date back to 2010: 1.62 million tonnes (mtC0 <sup>2</sup> ).
8. To reduce vulnerability to climate change	8. Reduce the risk of flooding; there have been no approvals contrary to EA advice since reporting began in 2004
9. To improve water quality	9. Percentage of river length assessed as good or very good chemical quality and ecological quality as required l
10. To provide for sustainable sources of water supply	figure dates back to 2005; 84%
11. To avoid, reduce and manage flood risk	10. The neighbourhood area is situated in the River Wye catchment. Sub-catchments within this zone are one of the systems in the SFRA area, recording standard percentage run off of 35-40%, which is potentially highly unsuited and the second standard percentage run off of 35-40%.
12. To conserve soil resources and quality	area has a very slow flood response (Tp-time to peak) time at around 11 hours. The WCS identifies 30 sites in discharge consent licences cannot be shown to have no adverse effect.
13. To minimise the production of waste	11. Number of planning permissions granted contrary to the advice of the Environment Agency on flood defence g
14. To improve the health of the population	contain updated conservation data.
15. To reduce crime and nuisance	12. In 2011 the majority of land within the neighbourhood area was listed Grades 1 (Excellent) and 2 (Very Good) completions on previously development land (brownfield) during the same year was 67%.
16. To conserve natural and manmade resources	13. No baseline data available
	14. No baseline data available.
	15. No baseline data available.
	16. There are numerous listed buildings within the parish and 6 SAMs, none of which are currently recorded in the

This document is copyright of Herefordshire Council. Please contact the Neighbourhood Planning team if you wish to reuse it in whole or part.

	The following matrix appraises the emerging Breinton NDP Policies in terms
implications.	of their SMART criteria and their compatibility with the SEA Objectives and Baseline data.
	These objectives have been developed from both Government guidance on SEA and from the local evidence base
specify when	gathered for identifying the NDP issues.

arish at present and there are no
ites and Monuments Register.
tes and monuments register.
tively; while the UK's total and per capita
3%,Motorbike: 0.8%,Taxi: 0.3%,Other: 7%.
04.
by the Water Framework Directive. Latest
the most rapid response flood warning
itable for infiltration source control. The in the River Wye catchment where current
grounds; the 2011-2013 AMR does not
) for its agricultural quality. The number of

he Buildings at Risk Register.

g team if you wish to reuse it in whole or part. Page **1** of **6** 

						Ba	seline	Data/S	EA Ob	ojectiv	/es								
NDP Policies	1	2	3	4	5	6	7	8	9	10	11	12	13	14	15	16	Summary of impact of NDP policy in relation to baseline data	Recommendations	Conformity with Core Strategy
<b>Option 1</b> Do nothing	x	x		x	x	x	x	x	x	x	x	x				x	Do nothing option is essential not to produce a NDP and would rely on the criteria policies within the Core Strategy to guide further development. Specific policies and proposals for the parishes would not exist.	All developments would need to be in conformity with the Core Strategy. The Core Strategy has been subject to a Sustainability Appraisal and policies met the SEA objectives.	N/A
<b>Option 2</b> Allocate sites for housing	++	++		++	++	+	++	++	++	+	++	+				++	Allocation of sites for housing or other uses would give certainty to future development. Specific environmental issues could be investigated during the site search and be positively addressed within the policy wording. This option could have a positive effect on the baseline.	Pursuing this option would give greater certainty over future development within the area particularly within Breinton Common, where proportional growth is expected. If required mitigation criteria can be added to site allocations policies to ensure all SEA objectives are achieved.	This option would meet the Core Strategy requirements in terms of the SEA.
<b>Option 3</b> Manage future housing using a settlement boundary	+	+		+	+	+	+	+	+	+	+	+				+	The designation of a settlement boundary will give additional certainty and help define those areas considered as the built form and open countryside. This can aid the direction of further growth to maintain the quality of the landscape and surroundings. There is less certainty over the positive effects on the baseline as any growth with be adjudged by criteria based policy.	Any settlement boundary would need to be designated to ensure that sufficient capacity was included to permit any proportional growth requirements. Criteria would need to be included within the policy to safeguard against effects on any SEA objectives.	This option would meet the Core Strategy requirements in terms of the SEA.
Option 4 Allocate sites and identify a settlement boundary.	++	++		++	++	+	++	++	++	+	++	+				++	Allocation of sites for housing or other uses would give certainty to future development. Specific environmental issues could be investigated during the site search and be positively addressed within the policy wording. The designation of a settlement boundary will give additional certainty and help define those areas considered as the built form and open countryside This option could have a positive effect on the baseline.	Pursuing this option would give greater certainty over future development within the area particularly within Breinton Common, where proportional growth is expected. If required mitigation criteria can be added to site allocations policies to ensure all SEA objectives are achieved.	This option would meet the Core Strategy requirements in terms of the SEA.

<b>Option 5</b> Manage future housing through a development management policy.	+	+	+	+	+	+	+	+	+	+	+		+	Criteria based policy does not give the same level of certainty as the other options as it will be more reactionary than proactive in terms of growth proposals. However, provided criteria is added to the policy to safeguard or mitigate against any harm, the option will have a positive effect on the baseline.	Criteria would need to included within the poli safeguard against effe any SEA objectives.
Policy B1 <sup>1</sup> Housing development in Breinton	+	+	+	+	+	+	+	?	+	+	?		+	Overall this policy has mainly a positive impact on the baseline data. There are some unknown locational issues at the stage, however other safeguarding policies exist within both the Core Strategy and NDP to provide adequate mitigation. This policy will enable the proportional growth as indicated within Policy RA2 of the Core Strategy.	None.
Policy B2 Re-use of empty buildings	+	+	+	+	+	+	+	+	+	+	+		+	Overall this policy meets the SEA baseline objectives as it will only lead to alternate uses within existing buildings and criteria have been attached to reduce any negative impacts on highways, landscape, biodiversity, heritage and resources.	None.
Policy B3 Ensuring and appropriate range of tenures, types and sizes of houses	+	+	+	x	x	x	x	x	×	x	×		x	This policy is compatible with the relevant SEA objective and will ensure an appropriate range and mix of housing in line with Policy H3 of the Core Strategy.	None.
Policy B4 Rural exception sites.	+	+	+	+	+	+	+	?	+	+	?		+	Overall this policy has mainly a positive impact on the baseline data. There are some unknown locational issues at the stage, however other safeguarding policies exist within both the Core Strategy and NDP to provide adequate mitigation. This policy will allow small scale growth in line with Policy H2 of the Core Strategy.	None.

<sup>1</sup> Refer to Draft Plan for Policy Criteria

This document is copyright of Herefordshire Council. Please contact the Neighbourhood Planning team if you wish to reuse it in whole or part.

o be olicy to fects on	This option would meet the Core Strategy requirements in terms of the SEA.
	This policy does not go beyond that within the Core Strategy in terms of the SEA.

This policy does not go beyond that within the Core Strategy in terms of the SEA.
This policy does not go beyond that within the Core Strategy in terms of the SEA.
This policy does not go beyond that within the Core Strategy in terms of the SEA.

Policy B5 King's Acre Road.	+	+	+	x	X	x	X	X	x	x	+		+	This policy is compatible with the relevant SEA objectives.	The inclusion of a settlement boundary would help to distinguish open countryside from	This policy does not go beyond that within the Core Strategy in terms of the SEA.
Policy B6 Sustainable design and energy efficiency	+	+	+	+	+	+	+	+	+	+	+		+	This policy is compatible with the baseline, as it would not lead to development itself but contains criteria to guide design aspects of proposals.	None.	This policy does not go beyond that within the Core Strategy in terms of the SEA.
Policy B7 Protecting the best and most versatile agricultural land, soils and promoting agricultural development that protects the environment and preserves the distinctive rural landscape.	++	++	++	+	X	+	+	X	x	X	++		+	Overall the policy is compatible and has a positive impact on the baseline data.	None.	Whilst it does meet the Core Strategy's requirements for the purposes of the SEA, the policy as currently worded could be used to resist all development proposals.
Policy B8 Protecting existing and development of new community assets.	×	++	++	+	++	++	X	X	x	x	+		++	Overall the policy is compatible and has a positive impact on the baseline data, as it will encourage the continuing use of existing facilities thus contributing to the village character and heritage environment. It will also reduce the need to travel to other areas for facilities, thus reducing the impact of climate change.	None.	This policy does meet the Core Strategy's requirements for the purposes of the SEA.
Policy B9 Protecting local greenspaces.	++	++	++	x	X	x	x	x	x	x	++		++	Overall the policy is compatible and has a positive impact on the relevant baseline data.	None.	This policy does meet the Core Strategy's requirements for the purposes of the SEA.
Policy B10 Moving around Breinton.	+	+	+	+	+	+	x	x	x	x	+		+	Overall the policy is compatible and has a positive impact on the relevant baseline data.	Criterion b of this policy should be clear that only public views can be protected; private views are not protected by legislation.	This policy does meet the Core Strategy's requirements for the purposes of the SEA.

Policy B11 Green infrastructure.	+	+	+	+	X	+	+	+	X	+	+		+	This policy is compatible with the baseline, as it aims to promote the inclusion and retention of green infrastructure.	The use of the word 'and' in phrases concerning the enhancement of landscape features must be changed to 'or' because a recent court decision held that an asset cannot be protected 'and' enhanced.	This policy does not go beyond that within the Core Strategy in terms of the SEA
Policy B12 Small scale renewable and low carbon energy schemes.	?	?	?	+	x	++	++	×	+	++	X		+	The policy is generally compatible with the relevant baseline data; the siting of renewable energy schemes will be key to determining the extent to which they would have a detrimental impact on nature conservation and landscape character, but safeguarding policies exist within both the Core Strategy and NDP to provide adequate mitigation.	None.	This policy does meet the Core Strategy's requirements for the purposes of the SEA.
Policy B13 Countryside recreation.	?	?	?	?	?	?	?	0	X	0	?		?	Overall the policy is potentially compatible with the baseline data; additional tourism visitors and facilities can have an effect on natural resources, air quality, highways etc, but additional policy safeguards within the NDP and Core Strategy would help mitigate these issues and thus ensure that the policy is compatible with the SEA objectives	None.	TBD
Policy B14 Protecting the landscape.	++	++	++	Х	x	x	x	x	×	x	+		+	This is not a policy which will directly result in development but a criteria policy designed to avoid inappropriate forms of development within sensitive landscapes.	The use of the word 'and' in any phrases concerning the enhancement of landscape features must be changed to 'or' because a recent court decision held that an asset cannot be protected 'and' enhanced.	This policy does meet the Core Strategy's requirements for the purposes of the SEA.
Policy B15 Landscape design principles.	++	++	++	Х	Х	x	+	+	X	+	+		+	Overall the policy is compatible and has a positive impact on the relevant baseline data, as it sets the criteria requirements for development proposals.	None.	This policy does meet the Core Strategy's requirements for the purposes of the SEA.
Policy B16 Protecting important views.	++	++	++	X	x	X	х	x	X	X	х		x	This is not a policy which will not directly result in development but a criteria policy designed to preserve the appearance of specific tracts of land from a number of public vantage points.	The criteria included in this policy are very similar to those of Policy B15, so would be worth checking that there is no duplication of effort here.	Whilst it does meet the Core Strategy's requirements for the purposes of the SEA, the policy as currently worded could be used to resist all development proposals.

Policy B17 Local heritage assets.	+	+	++	×	x	X	X	X	x	x	x		+	Overall the policy is compatible and has a positive impact on the relevant baseline data.	The use of the word 'and' in any phrases concerning the enhancement of landscape features must be changed to 'or' because recent court decision held that an asset cannot be protected 'and' enhanced.	This policy does meet the Core Strategy's requirements for the purposes of the SEA.
Policy B18 Veldifer	+	+	+	?	?	?	x	x	x	x	x		x	New or expanded business premises on site can have an adverse effect on natural resources, air quality, highways etc, depending on their nature and scale, but additional policy safeguards within the NDP and Core Strategy would help mitigate these issues and thus ensure that the policy is compatible with the SEA objectives.	None.	This policy does meet the Core Strategy's requirements for the purposes of the SEA.

	1					
++ Move towards significantly	+ Move towards Marginally	<ul> <li>Move away significantly</li> </ul>	- Move away marginally	0 Neutral	? Uncertain	X No relationship

	Assessment of eff	fect			
SEA Objective		s, significance of the e ffect in terms of the th		Summary Explanation	Enhancement a
	Short term	Medium term	Long term		
	(1 – 5 years)	(6 – 10 years)	(11 years +)		
To maintain and enhance nature conservation (biodiversity, flora and fauna)	+	+	+	This policy is not over and above the Core Strategy in terms of SEA objectives and would only lead to very small scale development in line with Policy RA2 of the Core Strategy.	
To maintain and enhance the quality of landscapes and townscapes	+	+	++	This policy is not over and above the Core Strategy in terms of SEA objectives and would only lead to very small scale development in line with Policy RA2 of the Core Strategy.	
To improve quality of surroundings	N/A	N/A	N/A		
To conserve and where appropriate enhance the historic environment and cultural heritage	+	+	++	This policy is not over and above the Core Strategy in terms of SEA objectives and would only lead to very small scale development in line with Policy RA2 of the Core Strategy.	
To improve air quality	+	+	+	This policy is not over and above the Core Strategy in terms of SEA objectives and would only lead to very small scale development in line with Policy RA2 of the Core Strategy.	
To reduce the effect of traffic on the environment	+	+	++	This policy is not over and above the Core Strategy in terms of SEA objectives and would only lead to very small scale development in line with Policy RA2 of the Core Strategy.	
To reduce contributions to climate change	+	+	++	This policy is not over and above the Core Strategy in terms of SEA objectives and would only lead to very small scale development in line with Policy RA2 of the Core Strategy.	
To reduce vulnerability to climate change	+	+	+	This policy is not over and above the Core Strategy in terms of SEA objectives and would only lead to very small scale development in line with Policy RA2 of the Core Strategy.	

This document is copyright of Herefordshire Council. Please contact the Neighbourhood Planning team if you wish to reuse it in whole or part. Page 1 of 25

and mitigation opportunities	

Overall commentary		This policy compliments Policy RA2 of the Core Strategy and would only lead to very small scale development. Policy safeguarding exists to are taken into account.						
To conserve natural and manmade resources	+	+	+	This policy is not over and above the Core Strategy in terms of SEA objectives and would only lead to very small scale development in line with Policy RA2 ofn the Core Strategy.				
To reduce crime and nuisance	N/A	N/A	N/A					
To improve the health of the population	N/A	N/A	N/A					
To minimise the production of waste	N/A	N/A	N/A					
To conserve soil resources and quality	?	+	+	Policy safeguards that exist elsewhere within the NDP, namely at Policy B7, should ensure that housing development would not compromise the quality of the best agricultural land in the medium term.				
To avoid, reduce and manage flood risk	+	+	+	This policy is not over and above the Core Strategy in terms of SEA objectives and would only lead to very small scale development in line with Policy RA2 of the Core Strategy.				
To provide for sustainable sources of water supply	+	+	+	This policy is not over and above the Core Strategy in terms of SEA objectives and would only lead to very small scale development in line with Policy RA2 of the Core Strategy.				
To improve water quality	?	+	+	House building in as yet unspecified locations could place acute pressure on sewerage systems, but this Policy is not over and above the Core Strategy in terms of SEA objectives and would only lead to very small scale development in line with Policy RA2 of the Core Strategy.				

Policy B2: Re-use of empty buildings					
SEA Objective		ect , significance of the e fect in terms of the th		Summary Explanation	Enhancement a
	Short term	Medium term	Long term		
	(1 – 5 years)	(6 – 10 years)	(11 years +)		
To maintain and enhance nature conservation (biodiversity, flora and fauna)	+	++	++	Overall this policy meets the SEA baseline objectives as it will only lead to alternate uses within existing buildings and criteria have been attached to reduce any negative impacts.	

This document is copyright of Herefordshire Council. Please contact the Neighbourhood Planning team if you wish to reuse it in whole or part.

to ensure that environmental considerations

t and mitigation opportunities

g team if you wish to reuse it in whole or part. Page **2** of **25** 

To maintain and enhance the quality of landscapes and townscapes	+	++	++	Overall this policy meets the SEA baseline objectives as it will only lead to alternate uses within existing buildings and criteria have been attached to reduce any negative impacts.	
To improve quality of surroundings	N/A	N/A	N/A		
To conserve and where appropriate enhance the historic environment and cultural heritage	+	++	++	Overall this policy meets the SEA baseline objectives as it will only lead to alternate uses within existing buildings and criteria have been attached to reduce any negative impacts.	
To improve air quality	+	+	+	Overall this policy meets the SEA baseline objectives as it will only lead to alternate uses within existing buildings and criteria have been attached to reduce any negative impacts.	
To reduce the effect of traffic on the environment	+	+	++	Overall this policy meets the SEA baseline objectives as it will only lead to alternate uses within existing buildings and criteria have been attached to reduce any negative impacts.	
To reduce contributions to climate change	+	+	++	Overall this policy meets the SEA baseline objectives as it will only lead to alternate uses within existing buildings and criteria have been attached to reduce any negative impacts.	
To reduce vulnerability to climate change	+	+	+	Overall this policy meets the SEA baseline objectives as it will only lead to alternate uses within existing buildings and criteria have been attached to reduce any negative impacts.	
To improve water quality	+	+	+	Overall this policy meets the SEA baseline objectives as it will only lead to alternate uses within existing buildings and criteria have been attached to reduce any negative impacts.	
To provide for sustainable sources of water supply	+	+	+	Overall this policy meets the SEA baseline objectives as it will only lead to alternate uses within existing buildings and criteria have been attached to reduce any negative impacts.	
To avoid, reduce and manage flood risk	+	+	+	Overall this policy meets the SEA baseline objectives as it will only lead to alternate uses within existing buildings and criteria have been attached to reduce any negative impacts.	
To conserve soil resources and quality	+	+	+	Overall this policy meets the SEA baseline objectives as it will only lead to alternate uses within existing buildings and criteria have been attached to reduce any negative impacts.	
To minimise the production of waste	N/A	N/A	N/A		

This document is copyright of Herefordshire Council. Please contact the Neighbourhood Planning team if you wish to reuse it in whole or part. Page 3 of 25

cies and sites within the NDP	(December 2014)
-------------------------------	-----------------

	-

To improve the health of the population	N/A	N/A	N/A		
To reduce crime and nuisance	N/A	N/A	N/A		
To conserve natural and manmade resources	+	+	+	Overall this policy meets the SEA baseline objectives as it will only lead to alternate uses within existing buildings and criteria have been attached to reduce any negative impacts.	
Overall commentary	This policy only lead resources etc.	d to alternate uses wi	thin existing buildin	ngs and criteria have been attached to reduce any negative imp	acts on highways,

	Assessment of eff	fect			
SEA Objective		s, significance of the e ffect in terms of the th		Summary Explanation	Enhancement a
	Short term	Medium term	Long term		
	(1 – 5 years)	(6 – 10 years)	(11 years +)		
To maintain and enhance nature conservation (biodiversity, flora and fauna)	+	+	+	This Policy is not over and above the Core Strategy in terms of SEA objectives and would facilitate the delivery of an appropriate range and mix of housing in line with Policy H3 of the Core Strategy.	
To maintain and enhance the quality of landscapes and townscapes	+	+	+	This Policy is not over and above the Core Strategy in terms of SEA objectives and would facilitate the delivery of an appropriate range and mix of housing in line with Policy H3 of the Core Strategy.	
To improve quality of surroundings	N/A	N/A	N/A		
To conserve and where appropriate enhance the historic environment and cultural heritage	+	+	+	This Policy is not over and above the Core Strategy in terms of SEA objectives and would facilitate the delivery of an appropriate range and mix of housing in line with Policy H3 of the Core Strategy.	
To improve air quality	x	x	х	No relationship.	
To reduce the effect of traffic on the environment	x	x	x	No relationship.	
To reduce contributions to climate change	x	X	x	No relationship.	
To reduce vulnerability to climate change	X	X	x	No relationship.	

This document is copyright of Herefordshire Council. Please contact the Neighbourhood Planning team if you wish to reuse it in whole or part.

cies	and	sites	within	the	NDP	(December	2014)
						<b>\</b>	- /

s, landscape, biodiversity, heritage and	

and mitigation opportunities

g team if you wish to reuse it in whole or part. Page **4** of **25** 

To improve water quality	х	X	X	No relationship.	
To provide for sustainable sources of water supply	х	x	X	No relationship.	
To avoid, reduce and manage flood risk	Х	x	х	No relationship.	
To conserve soil resources and quality	Х	X	х	No relationship.	
To minimise the production of waste	N/A	N/A	N/A		
To improve the health of the population	N/A	N/A	N/A		
To reduce crime and nuisance	N/A	N/A	N/A		
To conserve natural and manmade resources	Х	X	x	No relationship.	
Overall commentary		nents Policy H3 of th nmental consideratio		nd should ensure that residential developme account.	nts provide an appropriate range and

Policy B4: Rural exception sites					
SEA Objective		ect , significance of the e fect in terms of the th Medium term	ree time periods)	Summary Explanation	Enhancement a
	(1 – 5 years)	(6 – 10 years)	Long term (11 years +)		
To maintain and enhance nature conservation (biodiversity, flora and fauna)	?	+	+	It is impossible to predict the short-term effects of house building, albeit on a small scale; in as yet unspecified locations and which would not ordinarily be acceptable in development terms. However, this policy is not over and above the Core Strategy in terms of SEA objectives and would only lead to very small scale development in line with Policy H2 of the Core Strategy.	
To maintain and enhance the quality of landscapes and townscapes	?	+	+	It is impossible to predict the short-term effects of house building, albeit on a small scale; in as yet unspecified locations and which would not ordinarily be acceptable in development terms. However, this policy is not over and above the Core Strategy in terms of SEA objectives and would only lead to very small scale development in line with Policy H2 of the Core Strategy.	
To improve quality of surroundings	N/A	N/A	N/A		

This document is copyright of Herefordshire Council. Please contact the Neighbourhood Planning team if you wish to reuse it in whole or part.

Predict and evaluate the effects of the policies and sites within the NDP (December 2014)

nd mix of housing. Policy safeguarding exists to

t and mitigation opportunities

Page 5 of 25

To conserve and where appropriate enhance the historic environment and cultural heritage	?	+	+	It is impossible to predict the short-term effects of house building, albeit on a small scale; in as yet unspecified locations and which would not ordinarily be acceptable in development terms. However, this policy is not over and above the Core Strategy in terms of SEA objectives and would only lead to very small scale development in line with Policy H2 of the Core Strategy.	
To improve air quality	+	+	+	This policy is not over and above the Core Strategy in terms of SEA objectives and would only lead to very small scale development in line with Policy H2 of the Core Strategy.	
To reduce the effect of traffic on the environment	?	+	÷	It is impossible to predict the short-term effects of house building, albeit on a small scale; in as yet unspecified locations and which would not ordinarily be acceptable in development terms. However, this policy is not over and above the Core Strategy in terms of SEA objectives and would only lead to very small scale development in line with Policy H2 of the Core Strategy.	
To reduce contributions to climate change	?	+	+	It is impossible to predict the short-term effects of house building, albeit on a small scale; in as yet unspecified locations and which would not ordinarily be acceptable in development terms. However, this policy is not over and above the Core Strategy in terms of SEA objectives and would only lead to very small scale development in line with Policy H2 of the Core Strategy.	
To reduce vulnerability to climate change	+	+	+	This policy is not over and above the Core Strategy in terms of SEA objectives and would only lead to very small scale development in line with Policy H2 of the Core Strategy.	
To improve water quality	?	?	÷	It is impossible to predict the short-term effects of house building, albeit on a small scale; in as yet unspecified locations and which would not ordinarily be acceptable in development terms. However, this policy is not over and above the Core Strategy in terms of SEA objectives and would only lead to very small scale development in line with Policy H2 of the Core Strategy.	
To provide for sustainable sources of water supply	+	+	+	This policy is not over and above the Core Strategy in terms of SEA objectives and would only lead to very small scale development in line with Policy H2 of the Core Strategy.	
To avoid, reduce and manage flood risk	+	+	+	This policy is not over and above the Core Strategy in terms of SEA objectives and would only lead to very small scale development in line with Policy H2 of the Core Strategy.	
To conserve soil resources and quality	?	?	+	It is impossible to predict the short-term effects of house building, albeit on a small scale; in as yet unspecified locations and which would not ordinarily be acceptable in development terms. However, this policy is not over and	

g team if you wish to reuse it in whole or part. Page **6** of **25** 

				above the Core Strategy in terms of SEA objectives and would only lead to very small scale development in line with Policy H2 of the Core Strategy.	
To minimise the production of waste	N/A	N/A	N/A		
To improve the health of the population	N/A	N/A	N/A		
To reduce crime and nuisance	N/A	N/A	N/A		
To conserve natural and manmade resources	+	+	+	This policy is not over and above the Core Strategy in terms of SEA objectives and would only lead to very small scale development in line with Policy H2 of the Core Strategy.	
Overall commentary		ents Policy H2 of the dverse impacts mitiga		spite of some locational issues policy safeguarding exists to ensure the	hat environm

Policy B5: King's Acre Road					
SEA Objective		ect , significance of the e fect in terms of the th			Enhancement a
	Short term	Medium term	Long term		
	(1 – 5 years)	(6 – 10 years)	(11 years +)		
To maintain and enhance nature conservation (biodiversity, flora and fauna)	+	+	+	This policy is compatible with the relevant SEA objectives and will help to preserve nature conservation assets as its intention is to prevent further ribbon development and unacceptable encroachments into open countryside.	
To maintain and enhance the quality of landscapes and townscapes	+	+	+	This policy is compatible with the relevant SEA objectives and will help to conserve landscapes and the built environment by preventing further ribbon development and unacceptable encroachments into open countryside.	
To improve quality of surroundings	N/A	N/A	N/A		
To conserve and where appropriate enhance the historic environment and cultural heritage	+	+	+	This policy is compatible with the relevant SEA objectives and will help to conserve historic landscapes and cultural assets by preventing further ribbon development and unacceptable encroachments into open countryside.	
To improve air quality	Х	Х	х	No relationship.	
To reduce the effect of traffic on the environment	Х	x	x	No relationship.	

mental	considerations	are taken	into	account

t and mitigation opportunities

g team if you wish to reuse it in whole or part. Page **7** of **25** 

-					
To reduce vulnerability to climate change	Х	X	X	No relationship.	
To improve water quality	X	X	X	No relationship.	
To provide for sustainable sources of water supply	Х	x	X	No relationship.	
To avoid, reduce and manage flood risk	Х	X	X	No relationship.	
To conserve soil resources and quality	+	+	+	This policy is compatible with the relevant SEA objectives and the prevention of further ribbon development and unacceptable encroachments into open countryside will help to conserve the finest agricultural land.	
To minimise the production of waste	N/A	N/A	N/A		
To improve the health of the population	N/A	N/A	N/A		
To reduce crime and nuisance	N/A	N/A	N/A		
To conserve natural and manmade resources	+	+	+	This policy is compatible with the relevant SEA objectives and the prevention of further ribbon development and unacceptable encroachments into open countryside will help to conserve natural resources.	
Overall commentary	This policy does not	t go beyond that with	nin the Core Strate	egy in terms of the SEA.	

SEA Objective	Assessment of eff	fect			
		s, significance of the e ffect in terms of the th		Summary Explanation	Enhancement a
	Short term	Medium term	Long term		
	(1 – 5 years)	(6 – 10 years)	(11 years +)		
To maintain and enhance nature conservation (biodiversity, flora and fauna)	+	+	+	This policy would not lead to development itself but contains the design criteria for development proposals. The policy does not over and above the Core Strategy.	
To maintain and enhance the quality of landscapes and townscapes	+	+	+	This policy would not lead to development itself but contains the design criteria for development proposals. The policy does not over and above the Core Strategy.	
To improve quality of surroundings	N/A	N/A	N/A		

cies and	sites	within	the	NDP	(December	2014)
----------	-------	--------	-----	-----	-----------	-------

t and mitigation opportunities

g team if you wish to reuse it in whole or part. Page **8** of **25** 

Overall commentary				ins criteria to guide design aspects of proposals. The policy is not over and above the against significant harm.
To conserve natural and manmade resources	+	+	+	This policy would not lead to development itself but contains the design criteria for development proposals. The policy does not over and above the Core Strategy.
To reduce crime and nuisance	N/A	N/A	N/A	
To improve the health of the population	N/A	N/A	N/A	
To minimise the production of waste	N/A	N/A	N/A	
To conserve soil resources and quality	+	+	+	This policy would not lead to development itself but contains the design criteria for development proposals. The policy does not over and above the Core Strategy.
To avoid, reduce and manage flood risk	+	+	+	This policy would not lead to development itself but contains the design criteria for development proposals. The policy does not over and above the Core Strategy.
To provide for sustainable sources of water supply	+	+	+	This policy would not lead to development itself but contains the design criteria for development proposals. The policy does not over and above the Core Strategy.
To improve water quality	+	+	+	This policy would not lead to development itself but contains the design criteria for development proposals. The policy does not over and above the Core Strategy.
To reduce vulnerability to climate change	+	+	+	This policy would not lead to development itself but contains the design criteria for development proposals. The policy does not over and above the Core Strategy.
To reduce contributions to climate change	+	+	+	This policy would not lead to development itself but contains the design criteria for development proposals. The policy does not over and above the Core Strategy.
To reduce the effect of traffic on the environment	+	+	+	This policy would not lead to development itself but contains the design criteria for development proposals. The policy does not over and above the Core Strategy.
To improve air quality	+	+	+	This policy would not lead to development itself but contains the design criteria for development proposals. The policy does not over and above the Core Strategy.
To conserve and where appropriate enhance the historic environment and cultural heritage	+	+	+	This policy would not lead to development itself but contains the design criteria for development proposals. The policy does not over and above the Core Strategy.

ve the Core Strategy and policy safeguards exist

g team if you wish to reuse it in whole or part. Page **9** of **25** 

	Assessment of eff	fect			
SEA Objective		s, significance of the e ffect in terms of the th		Summary Explanation	Enhancement a
	Short term	Medium term	Long term		
	(1 – 5 years)	(6 – 10 years)	(11 years +)		
To maintain and enhance nature conservation (biodiversity, flora and fauna)	++	++	++	The intention of this policy is to protect the best agricultural land from development.	
To maintain and enhance the quality of landscapes and townscapes	++	++	++	The intention of this policy is to protect the best agricultural land from development.	
To improve quality of surroundings	N/A	N/A	N/A		
To conserve and where appropriate enhance the historic environment and cultural heritage	++	++	++	The intention of this policy is to protect the best agricultural land from development.	
To improve air quality	+	+	+	The intention of this policy is to protect the best agricultural land from development. This will help to reduce food miles by ensuring that produce is available locally, in turn improving air quality.	
To reduce the effect of traffic on the environment	x	x	x	No relationship.	
To reduce contributions to climate change	+	+	+	The intention of this policy is to protect the best agricultural land from development. This will help to reduce food miles by ensuring that produce is available locally, in turn reducing carbon emissions.	
To reduce vulnerability to climate change	+	+	+	The intention of this policy is to protect the best agricultural land from development. This will help to ensure that produce can be grown and sourced locally, making the area less dependent on imported products.	
To improve water quality	x	X	x	No relationship.	
To provide for sustainable sources of water supply	x	x	x	No relationship.	
To avoid, reduce and manage flood risk	X	X	x	No relationship.	
To conserve soil resources and quality	++	++	++	The intention of this policy is to protect the best agricultural land from development.	
To minimise the production of waste	N/A	N/A	N/A		

rural landscape				
and mitigation opportunities				

To improve the health of the population	N/A	N/A	N/A		
To reduce crime and nuisance	N/A	N/A	N/A		
To conserve natural and manmade resources	+	+	+	The intention of this policy is to protect the best agricultural land from development.	
Overall commentary	Whilst it does meet the Core Strategy's requirements for the purposes of the SEA, the policy as currently worded could be used to resist all				

Policy B8: Protecting existing and development of new community assets							
SEA Objective		fect s, significance of the e ffect in terms of the th		Summary Explanation	Enhancement a		
	Short term	Medium term	Long term				
	(1 – 5 years)	(6 – 10 years)	(11 years +)				
To maintain and enhance nature conservation (biodiversity, flora and fauna)	x	x	x	No relationship. This policy seeks to encourage the continuing and increase use of existing community facilities.			
To maintain and enhance the quality of landscapes and townscapes	+	++	++	The policy encourages the continuing use of community facilities. The use of the existing facilities will help maintain the quality of the 'townscape' and character of the area.			
To improve quality of surroundings	N/A	N/A	N/A				
To conserve and where appropriate enhance the historic environment and cultural heritage	+	++	++	The policy encourages the continuing use of community facilities. The use of the existing facilities will help maintain the quality the character of the area.			
To improve air quality	+	+	+	Encouraging the continuing use of existing facilities will help to reduce the need to travel to other facilities and services.			
To reduce the effect of traffic on the environment	+	++	++	Encouraging the continuing use of existing facilities will help to reduce the need to travel to other facilities and services.			
To reduce contributions to climate change	+	++	++	Encouraging the continuing use of existing facilities will help to reduce the need to travel to other facilities and services.			
To reduce vulnerability to climate change	x	X	x	No relationship.			
To improve water quality	X	Х	x	No relationship.			

cies and sites within the NDP (December 2014)	cies	and	sites	within	the	NDP	(December	2014)
---	------	-----	-------	--------	-----	-----	-----------	-------

all development proposals.

and mitigation opportunities	

g team if you wish to reuse it in whole or part. Page **11** of **25** 

To provide for sustainable sources of water supply	x	X	X	No relationship.	
To avoid, reduce and manage flood risk	x	X	X	No relationship.	
To conserve soil resources and quality	+	+	+	Encouraging the continuing use of existing facilities will help to reduce the need to develop additional land for recreations or community uses.	
To minimise the production of waste	N/A	N/A	N/A		
To improve the health of the population	N/A	N/A	N/A		
To reduce crime and nuisance	N/A	N/A	N/A		
To conserve natural and manmade resources	+	++	++	Encouraging the continuing use of existing facilities will help to reduce the need to develop additional land and use additional resources for recreations or community uses.	
Overall commentary				t on the baseline data, as it will encourage the continuing use of existing faci of to other areas for facilities, thus reducing the impact of climate change.	ilities t

	Assessment of eff	ect			
SEA Objective		s, significance of the e fect in terms of the th		Summary Explanation	Enhancement a
	Short term	Medium term	Long term	1	
	(1 – 5 years)	(6 – 10 years)	(11 years +)		
To maintain and enhance nature conservation (biodiversity, flora and fauna)	++	++	++	This policy should make a positive contribution to the protection or enhancement of the natural environment.	
To maintain and enhance the quality of landscapes and townscapes	++	++	++	The protection or enhancement of local greenspaces should help maintain the quality of the 'townscape' and character of the area.	
To improve quality of surroundings	N/A	N/A	N/A		
To conserve and where appropriate enhance the historic environment and cultural heritage	++	++	++	The protection or enhancement of local greenspaces should help maintain the quality the character of the area.	
To improve air quality	Х	Х	Х	No relationship.	
To reduce the effect of traffic on the environment	x	x	x	No relationship.	

Predict and evaluate the effects of the policies and sites within the NDP (December 2014)

s thus contributing to the village character and

t and mitigation opportunities

Page 12 of 25

To reduce contributions to climate change	Х	X	X	No relationship.	
To reduce vulnerability to climate change	Х	X	X	No relationship.	
To improve water quality	Х	X	X	No relationship.	
To provide for sustainable sources of water supply	Х	x	X	No relationship.	
To avoid, reduce and manage flood risk	Х	x	x	No relationship.	
To conserve soil resources and quality	++	++	++	This policy will provide added protection to the finest agricultural land.	
To minimise the production of waste	N/A	N/A	N/A		
To improve the health of the population	N/A	N/A	N/A		
To reduce crime and nuisance	N/A	N/A	N/A		
To conserve natural and manmade resources	++	++	++	To protect or enhance local greenspaces should negate the need to develop additional land and use additional resources for recreations or community uses.	
Overall commentary         This policy does meet the Core Strategy's requirements for the purposes of the SEA.					

Policy B10: Moving around Breinton					
SEA Objective		<b>ect</b> , significance of the e fect in terms of the th		Summary Explanation	Enhancement a
	Short term	Medium term	Long term		
	(1 – 5 years)	(6 – 10 years)	(11 years +)		
To maintain and enhance nature conservation (biodiversity, flora and fauna)	+	+	+	Overall the policy is compatible and has a positive impact on the relevant baseline data.	
To maintain and enhance the quality of landscapes and townscapes	+	+	+	Overall the policy is compatible and has a positive impact on the relevant baseline data.	
To improve quality of surroundings	N/A	N/A	N/A		
To conserve and where appropriate enhance the historic environment and cultural heritage	+	+	+	Overall the policy is compatible and has a positive impact on the relevant baseline data.	

cies and	sites	within	the	NDP	(December	2014)
----------	-------	--------	-----	-----	-----------	-------

### t and mitigation opportunities

g team if you wish to reuse it in whole or part. Page **13** of **25** 

Overall commentary	Overall the policy is compatible and has a positive impact on the relevant baseline data.				
To conserve natural and manmade resources	+	+	+	Overall the policy is compatible and has a positive impact on the relevant baseline data.	
To reduce crime and nuisance	N/A	N/A	N/A		
To improve the health of the population	N/A	N/A	N/A		
To minimise the production of waste	N/A	N/A	N/A		
To conserve soil resources and quality	+	+	+	Overall the policy is compatible and has a positive impact on the relevant baseline data.	
To avoid, reduce and manage flood risk	Х	X	X	No relationship.	
To provide for sustainable sources of water supply	х	x	x	No relationship.	
To improve water quality	X	X	x	No relationship.	
To reduce vulnerability to climate change	Х	X	X	No relationship.	
To reduce contributions to climate change	+	+	÷	Overall the policy is compatible and has a positive impact on the relevant baseline data.	
To reduce the effect of traffic on the environment	+	+	+	Overall the policy is compatible and has a positive impact on the relevant baseline data.	
To improve air quality	+	+	+	Overall the policy is compatible and has a positive impact on the relevant baseline data.	

Policy B11: Green infrastructure					
SEA Objective	Assessment of effect (Cumulative effects, significance of the effect and magnitude of the effect in terms of the three time periods)			Summary Explanation	Enhancement a
	Short term	Medium term	Long term		
	(1 – 5 years)	(6 – 10 years)	(11 years +)		
To maintain and enhance nature conservation (biodiversity, flora and fauna)	+	+	+	This policy aims to protect and improve green infrastructure in the area which could have a positive impact on nature conversation.	
To maintain and enhance the quality of landscapes and townscapes	+	+	+	This policy aims to protect and improve green infrastructure in the area which could have a positive impact the quality of the landscape and townscape.	

cies and sites within the NDP	(December 2014)
-------------------------------	-----------------

t and mitigation opportunities


g team if you wish to reuse it in whole or part. Page **14** of **25** 

To improve quality of surroundings	N/A	N/A	N/A	
To conserve and where appropriate enhance the historic environment and cultural heritage	+	+	+	This policy aims to protect and improve green infrastructure in the area which could have a positive impact the historic environment
To improve air quality	+	+	+	Improved green infrastructure could have a positive effect on air quality.
To reduce the effect of traffic on the environment	x	x	X	No relationship.
To reduce contributions to climate change	+	+	+	Improved green infrastructure could have a positive effect on air quality.
To reduce vulnerability to climate change	+	+	+	Improved green infrastructure could provide additional flood storage areas.
To improve water quality	+	+	+	Improved green infrastructure could provide additional flood storage areas.
To provide for sustainable sources of water supply	х	x	x	No relationship
To avoid, reduce and manage flood risk	+	+	+	Improved green infrastructure could provide additional flood storage areas
To conserve soil resources and quality	+	+	+	Additional and increased green areas will have a positive effect on conserving soil quality.
To minimise the production of waste	N/A	N/A	N/A	
To improve the health of the population	N/A	N/A	N/A	
To reduce crime and nuisance	N/A	N/A	N/A	
To conserve natural and manmade resources	+	+	+	Improvements and protection for green infrastructure will contribute to the conservation of natural resources.
Overall commentary	This policy is comp	batible with the SEA of	objectives.	

1

Predict and evaluate the effects of the policies and sites within the NDP (December 2014)

	Assessment of eff	inot			
SEA Objective	(Cumulative effects	ecτ , significance of the ε fect in terms of the th		Summary Explanation	Enhancement a
	Short term Medium term		Long term		
	(1 – 5 years)	(6 – 10 years)	(11 years +)		
To maintain and enhance nature conservation (biodiversity, flora and fauna)	?	+	+	This policy is seeking to reduce the reliance on fossil fuels and encourage more renewable forms of energy. This could have some impacts on the natural environment depending on siting but policy safeguards exist to avoid or mitigate against effects on the environment.	
To maintain and enhance the quality of landscapes and townscapes	?	+	+	This policy is seeking to reduce the reliance on fossil fuels and encourage more renewable forms of energy. This could have some impacts on the landscape or built environment depending on siting but policy safeguards exist to avoid or mitigate against effects on the environment.	
To improve quality of surroundings	N/A	N/A	N/A		
To conserve and where appropriate enhance the historic environment and cultural heritage	?	+	+	This policy is seeking to reduce the reliance on fossil fuels and encourage more renewable forms of energy. This could have some impacts on the landscape or built environment depending on siting but policy safeguards exist to avoid or mitigate against effects on the environment.	
To improve air quality	+	+	+	This policy is seeking to reduce the reliance on fossil fuels and encourage more renewable forms of energy. This could have a small positive impact on air quality towards the end of the plan period.	
To reduce the effect of traffic on the environment	x	x	x	No relationship.	
To reduce contributions to climate change	+	++	++	This policy is seeking to reduce the reliance on fossil fuels and encourage more renewable forms of energy. This could have a small positive impact on flooding towards the end of the plan period.	
To reduce vulnerability to climate change	+	++	++	This policy is seeking to reduce the reliance on fossil fuels and encourage more renewable forms of energy. This could have a small positive impact on air quality and flooding issues towards the end of the plan period.	
To improve water quality	X	Х	x	No relationship.	
To provide for sustainable sources of water	+	+	+	This will be dependent on the type and location of renewable energy source. Policy safeguards exist to avoid	



g team if you wish to reuse it in whole or part. Page **16** of **25** 

supply				and mitigate against any adverse effects.
To avoid, reduce and manage flood risk	+	++	++	This policy is seeking to reduce the reliance on fossil fuels and encourage more renewable forms of energy. This could have a small positive impact on flooding issues towards the end of the plan period.
To conserve soil resources and quality	Х	Х	x	No relationship.
To minimise the production of waste	N/A	N/A	N/A	
To improve the health of the population	N/A	N/A	N/A	
To reduce crime and nuisance	N/A	N/A	N/A	
To conserve natural and manmade resources	+	+	+	This policy is aiming to increase connectivity within the parish. Policy safeguards exist within the policy to avoid or mitigate effects on the natural environment.
Overall commentary		g to reduce the relian bid or mitigate any ac		and encourage the principles of renewable energy. A number of policy criterian the environment.

Policy B13: Countryside recreation					
SEA Objective	Assessment of effect (Cumulative effects, significance of the effect and magnitude of the effect in terms of the three time periods)			Summary Explanation	Enhancement a
	Short term	Medium term	Long term		
	(1 – 5 years)	(6 – 10 years)	(11 years +)		
To maintain and enhance nature conservation (biodiversity, flora and fauna)	?	+	+	Additional tourism visitors and facilities could have an effect on the natural environment. Policy safeguards within the Core Strategy and the NDP to avoid or mitigate against impacts on the environment.	
To maintain and enhance the quality of landscapes and townscapes	?	+	+	Additional tourism visitors and facilities could have an effect on the natural environment. Policy safeguards within the Core Strategy and the NDP to avoid or mitigate against impacts on the environment.	
To improve quality of surroundings	N/A	N/A	N/A		
To conserve and where appropriate enhance the historic environment and cultural heritage	?	+	+	Additional tourism visitors and facilities could have an effect on the natural environment. Policy safeguards within the Core Strategy and the NDP to avoid or mitigate against impacts on the environment.	

Predict and evaluate the effects of the policies and sites within the NDP (December 2014)

eguards exist both within the Core Strategy

t and mitigation opportunities

Page **17** of **25** 

Overall commentary	Additional tourism v the environment.	isitors and facilities	could have an effe	ect on the natural environment. Policy safeguards within the Core St	trategy and the
To conserve natural and manmade resources	?	+	+	Additional tourism visitors and facilities could have an effect on the natural environment. Policy safeguards within the Core Strategy and the NDP to avoid or mitigate against impacts on the environment.	
To reduce crime and nuisance	N/A	N/A	N/A		
To improve the health of the population	N/A	N/A	N/A		
To minimise the production of waste	N/A	N/A	N/A		
To conserve soil resources and quality	?	+	+	Additional visitor numbers could have an impact on the use and quality of surrounding land due to increasing in walking and recreation. However, sufficient policy criteria safeguards exist to ensure impact on the natural environment is mitigated against where possible.	
To avoid, reduce and manage flood risk	0	+	+	Additional policy safeguards are in place within the Core Strategy and the NDP to avoid and mitigate flood risk areas.	
To provide for sustainable sources of water supply	х	x	X	No relationship.	
To improve water quality	Ο	+	+	Additional tourism visitors and facilities could have an effect on the natural environment. Policy safeguards within the Core Strategy and the NDP to avoid or mitigate against impacts on the environment particularly the River Wye.	
To reduce vulnerability to climate change	?	+	+	Additional policy safeguards are in place within the Core Strategy and the NDP to avoid and mitigate flood risk areas.	
To reduce contributions to climate change	?	+	+	Additional policy safeguards are in place within the Core Strategy and the NDP to avoid and mitigate flood risk areas.	
To reduce the effect of traffic on the environment	?	+	+	Additional tourism facilities could increase visitor numbers; equally it could provide services for visitor who are already coming to the area by car.	
To improve air quality	?	+	+	Additional tourism facilities could increase visitor numbers; equally it could provide services for visitors who are already coming to the area by car.	

icies and sites within the NDP (December 2	014)

e NDP to avoid or mitigate against impacts on

Policy B14: Protecting the landscape					
	Assessment of ef	fect			
SEA Objective		s, significance of the e ffect in terms of the th		Summary Explanation	Enhancement a
	Short term	Medium term	Long term		
	(1 – 5 years)	(6 – 10 years)	(11 years +)		
To maintain and enhance nature conservation (biodiversity, flora and fauna)	++	++	++	This policy seeks to protect or enhance landscape character by requiring good design.	
To maintain and enhance the quality of landscapes and townscapes	++	++	++	This policy seeks to protect or enhance the landscape through requiring good design and should therefore ensure that the character of townscape is reflected in development proposals.	
To improve quality of surroundings	N/A	N/A	N/A		
To conserve and where appropriate enhance the historic environment and cultural heritage	+	+	+	This policy seeks to protect or enhance the landscape through requiring good design and should therefore have a positive impact the historic environment.	
To improve air quality	X	X	Х	No relationship.	
To reduce the effect of traffic on the environment	x	x	x	No relationship.	
To reduce contributions to climate change	x	x	x	No relationship.	
To reduce vulnerability to climate change	x	X	x	No relationship.	
To improve water quality	x	X	X	No relationship.	
To provide for sustainable sources of water supply	x	x	x	No relationship.	
To avoid, reduce and manage flood risk	x	x	x	No relationship.	
To conserve soil resources and quality	+	+	+	Affording a greater degree of protection to the landscape should feed into conservation of soil quality.	
To minimise the production of waste	N/A	N/A	N/A		
To improve the health of the population	N/A	N/A	N/A		
To reduce crime and nuisance	N/A	N/A	N/A		

t and mitigation opportunities

g team if you wish to reuse it in whole or part. Page **19** of **25** 

To conserve natural and manmade resources	+	+	+	Affording a greater degree of protection to the landscape will contribute to the conservation of natural resources.	
Overall commentary	This is not a policy v	which will not directly	result in developme	ent but a criteria policy designed to avoid inappropriate forms o	f development wit

	Assessment of eff	fect			
SEA Objective		s, significance of the e ffect in terms of the th		Summary Explanation	Enhancement a
	Short term Medium term		Long term		
	(1 – 5 years)	(6 – 10 years)	(11 years +)		
To maintain and enhance nature conservation (biodiversity, flora and fauna)	++	++	++	This policy would not lead to development itself but contains the design criteria which will help to preserve or enhance the landscape, environment and habitats.	
To maintain and enhance the quality of landscapes and townscapes	++	++	++	This policy would not lead to development itself but contains the design criteria which will help to preserve or enhance the landscape, environment and habitats.	
To improve quality of surroundings	N/A	N/A	N/A		
To conserve and where appropriate enhance the historic environment and cultural heritage	++	++	++	This policy would not lead to development itself but contains the design criteria which will help to preserve or enhance the landscape, environment and habitats.	
To improve air quality	х	Х	х	No relationship.	
To reduce the effect of traffic on the environment	x	x	x	No relationship.	
To reduce contributions to climate change	Х	Х	Х	No relationship.	
To reduce vulnerability to climate change	+	+	+	This policy would not lead to development itself but contains the design criteria which will help to preserve or enhance the landscape, environment and habitats.	
To improve water quality	Х	Х	Х	No relationship.	
To provide for sustainable sources of water supply	x	X	x	No relationship.	
To avoid, reduce and manage flood risk	+	+	+	This policy would not lead to development itself but contains the design criteria which will help to preserve or enhance the landscape, environment and habitats.	
To conserve soil resources and quality	+	+	+	This policy would not lead to development itself but contains the design criteria which will help to preserve or	

This document is copyright of Herefordshire Council. Please contact the Neighbourhood Planning

within sensitive landscapes.

and	mitigation	opportunities

g team if you wish to reuse it in whole or part.	
Page <b>20</b> of 2	25

				enhance the landscape, environment and habitats.
To minimise the production of waste	N/A	N/A	N/A	
To improve the health of the population	N/A	N/A	N/A	
To reduce crime and nuisance	N/A	N/A	N/A	
To conserve natural and manmade resources	+	+	+	This policy would not lead to development itself but contains the design criteria which will help to preserve or enhance the landscape, environment and habitats.
Overall commentary	This is a criteria bas	sed policy which see	ks to preserve or	enhance landscape character and the natural and built environments, as we

Policy B16: Protecting important views					
SEA Objective		ect , significance of the e fect in terms of the th		Summary Explanation	Enhancement a
	Short term Medium term		Long term	-	
	(1 – 5 years)	(6 – 10 years)	(11 years +)		
To maintain and enhance nature conservation (biodiversity, flora and fauna)	++	++	++	This is not a policy which will directly result in development but a criteria policy designed to preserve the appearance of specific tracts of land from a number of public vantage points.	
To maintain and enhance the quality of landscapes and townscapes	++	++	++	This is not a policy which will directly result in development but a criteria policy designed to preserve the appearance of specific tracts of land from a number of public vantage points.	
To improve quality of surroundings	N/A	N/A	N/A		
To conserve and where appropriate enhance the historic environment and cultural heritage	++	++	++	This is not a policy which will directly result in development but a criteria policy designed to preserve the appearance of specific tracts of land from a number of public vantage points.	
To improve air quality	X	X	х	No relationship.	
To reduce the effect of traffic on the environment	x	x	x	No relationship.	
To reduce contributions to climate change	X	X	x	No relationship.	

cies	and	sites	within	the	NDP	(December	2014)

	_
	_
habitats.	
and mitigation opportunities	
	_
	_
	_

g team if you wish to reuse it in whole or part. Page **21** of **25** 

To reduce vulnerability to climate change	Х	X	Х	No relationship.	
To improve water quality	Х	X	x	No relationship.	
To provide for sustainable sources of water supply	Х	x	X	No relationship.	
To avoid, reduce and manage flood risk	Х	Х	х	No relationship.	
To conserve soil resources and quality	Х	x	X	No relationship.	
To minimise the production of waste	N/A	N/A	N/A		
To improve the health of the population	N/A	N/A	N/A		
To reduce crime and nuisance	N/A	N/A	N/A		
To conserve natural and manmade resources	Х	X	X	No relationship.	
Overall commentary	This is not a policy	which will directly re	sult in developme	nt but a criteria policy designed to preserve	the appearance of specific tracts of la

	Assessment of eff	ect			
SEA Objective		, significance of the e fect in terms of the th		Summary Explanation	Enhancement ar
	Short term	Medium term	Long term		
	(1 – 5 years)	(6 – 10 years)	(11 years +)		
To maintain and enhance nature conservation (biodiversity, flora and fauna)	+	+	+	This policy seeks to protect or enhance specific heritage assets and should therefore have a positive impact the natural environment.	
To maintain and enhance the quality of landscapes and townscapes	+	+	+	This policy seeks to protect or enhance specific heritage assets and should therefore ensure that the historic character of townscape is preserved or enhanced.	
To improve quality of surroundings	N/A	N/A	N/A		
To conserve and where appropriate enhance the historic environment and cultural heritage	++	++	++	This policy seeks to protect or enhance specific heritage assets and should therefore have a highly positive impact the historic environment and cultural heritage.	
To improve air quality	x	Х	Х	No relationship.	

cies and	sites	within	the	NDP	(December	2014)
----------	-------	--------	-----	-----	-----------	-------

nd from a number of public vantage points.
and mitigation opportunities

g team if you wish to reuse it in whole or part. Page **22** of **25** 

To avoid, reduce and manage flood risk	X	X	x	No relationship.
-				
To conserve soil resources and quality	Х	X	X	No relationship.
To minimise the production of waste	N/A	N/A	N/A	
To improve the health of the population	N/A	N/A	N/A	
To reduce crime and nuisance	N/A	N/A	N/A	
To conserve natural and manmade resources	+	+	+	This policy seeks to protect or enhance specific heritage assets, several of which relate to manmade resources i.e brick kilns and farmsteads etc.
Overall commentary	This policy seeks to	protect or enhance	specific beritage	assets and would not have a generally positive impact.

Policy B18: Veldifer						
SEA Objective		ect , significance of the e fect in terms of the th Medium term		Summary Explanation	Enhancement a	
	(1 – 5 years)	(6 – 10 years)	(11 years +)			
To maintain and enhance nature conservation (biodiversity, flora and fauna)	+	+	+	The continued use of existing employment land and premises will reduce the likelihood of alternative sites being put forward for business purposes, to the detriment of the natural environment. Policy safeguards exist to ensure that any new or expanded business premises would not have an unacceptable adverse impact.		
To maintain and enhance the quality of landscapes and townscapes	+ +		+	The continued use of existing employment land and premises will reduce the likelihood of alternative sites being put forward for business purposes, to the detriment of landscape character and the historic character of		

t and mitigation opportunities

g team if you wish to reuse it in whole or part. Page **23** of **25** 

				townscape. Policy safeguards exist to ensure that any new or expanded business premises would not have an unacceptable adverse impact.	
To improve quality of surroundings	N/A	N/A	N/A		
To conserve and where appropriate enhance the historic environment and cultural heritage	+	+	+	The continued use of existing employment land and premises will reduce the likelihood of alternative sites being put forward for business purposes, to the detriment of the landscape character and the historic character of townscape. Policy safeguards exist to ensure that any new or expanded business premises would not have an unacceptable adverse impact.	
To improve air quality	?	+	+	Increase in opportunities over time will reduce the need to travel by car as more business and services can be undertaken from within the parish. Policy safeguards exist to ensure that any new or expanded business premises would not have an unacceptable adverse impact.	
To reduce the effect of traffic on the environment	?	+	+	Increase in opportunities over time will reduce the need to travel by car as more business and services can be undertaken from within the parish. Policy safeguards exist to ensure that any new or expanded business premises would not have an unacceptable adverse impact.	
To reduce contributions to climate change	?	+	+	Increase in opportunities over time will reduce the need to travel by car as more business and services can be undertaken from within the parish. Policy safeguards exist to ensure that any new or expanded business premises would not have an unacceptable adverse impact.	
To reduce vulnerability to climate change	Х	Х	x	No relationship.	
To improve water quality	X	X	x	No relationship.	
To provide for sustainable sources of water supply	x	x	X	No relationship.	
To avoid, reduce and manage flood risk	Х	Х	Х	No relationship.	
To conserve soil resources and quality	X	X	x	No relationship.	
To minimise the production of waste	N/A	N/A	N/A		
To improve the health of the population	N/A	N/A	N/A		
To reduce crime and nuisance	N/A	N/A	N/A		
To conserve natural and manmade resources	X	x	x	No relationship.	

cies and	sites	within	the	NDP	(December	2014)
----------	-------	--------	-----	-----	-----------	-------

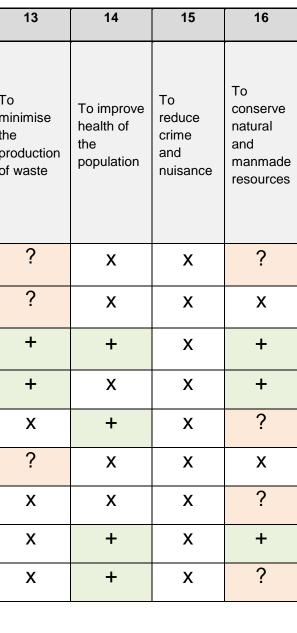
g team if you wish to reuse it in whole or part. Page **24** of **25** 

Overall commentary	Additional policy safeguards within the NDP would help mitigate any unacceptable adverse impacts resulting from this policy.

### Predict and evaluate the effects of the policies and sites within the NDP (December 2014)

++ Move towards significantly		Move towar Marginally	ds	- Move a signific			- Move away marginally		? (	Jncertain	X No Relationship		)
	1	2	3	4	5	6	7	8	9	10	11	12	
SEA Objective NDP Objective/ Policy	To maintain and enhance nature conservation (biodiversity, flora and fauna)	To maintain and enhance the quality of landscapes and townscapes	To improve quality of surroundings	To conserve and where appropriate enhance the historic environment and culture heritage	To improve air quality	To reduce the effect of traffic on the environment	To reduce contributions to climate change	To reduce vulnerability to climate change	To improve water quality	To provide for sustainable sources of water supply	To avoid, reduce and manage flood risk	To conserve soil resources and quality	To mi the pro of
Objective 1 <sup>1</sup>	+	+	+	+	+	+	+	?	?	+	0	?	
Objective 2	+	+	+	+	+	+	+	?	?	?	?	?	
Objective 3	+	+	+	+	+	Х	+	+	+	+	+	+	
Objective 4	+	+	+	+	+	X	+	+	?	X	+	+	
Objective 5	?	?	?	?	-	-	-	-	0	0	?	?	
Objective 6	?	?	?	?	?	?	x	X	х	X	X	x	
Objective 7	?	?	?	?	+	+	+	+	х	Х	?	?	
Objective 8	+	+	+	+	+	+	+	+	0	0	0	+	
Objective 9	?	?	?	?	-	-	-	-	0	0	?	?	

<sup>1</sup> Refer to Draft Plan for details of objectives



Policy B1 <sup>2</sup>	+	+	+	+	+	+	+	?	+	+	?		+
Policy B2	+	+	+	+	+	+	+	+	+	+	+		+
Policy B3	+	+	+	X	x	x	Х	X	X	X	X		X
Policy B4	+	+	+	+	+	+	+	?	+	+	?		+
Policy B5	+	+	+	x	X	x	X	X	Х	X	+		+
Policy B6	+	+	+	+	+	+	+	+	+	+	+		+
Policy B7	++	++	++	+	X	+	+	X	X	X	++		+
Policy B8	x	++	++	+	++	++	X	X	X	x	+		++
Policy B9	++	++	++	x	X	x	х	x	x	x	++		++
Policy B10	+	+	+	+	+	+	x	x	x	x	+		+
Policy B11	+	+	+	+	X	+	+	+	x	+	+		+
Policy B12	?	?	?	+	X	++	++	X	+	++	x		+
Policy B13	?	?	?	?	?	?	?	0	X	0	?		?
Policy B14	++	++	++	x	X	x	х	Х	x	X	+		+
Policy B15	++	++	++	X	X	x	+	+	X	+	+		+
Policy B16	++	++	++	x	X	X	X	X	X	X	x		X
Policy B17	+	+	+	X	X	X	X	X	Х	X	X		+
Policy B18	+	+	+	?	?	?	x	X	X	X	X		X

<sup>2</sup> Refer to Draft Plan for exact policy wording

Summary of effects of whole plan on each SEA Objective	++	++		++	+	+	+	+	+	+	+	+		+
Cumulative	Overall the Breinton NDP will contribute towards the achievement of the SEA objectives and consequently there is no reason why it should have a negative impact on the baseline.													
effects of whole plan	Policies have been drafted in general conformity with the Core Strategy objectives and contain many policy safeguards to ensure that the potential adverse effects on environmental assets can be avoided or mitigated													
(1 + 2 + 3)	against. None of the policies are in direct conflict with those already assessed for the Core Strategy.													
Commentary	No significant cumulative effects identified.													
for														
significant cumulative														
effects														

### Assessment of the cumulative impacts of the NDP (December 2014)

# Appendix 5

Ob	jectives and context	Wr	ere referenced in NDP/SEA
•	The Neighbourhood Development Plan's purpose and objectives are made clear.	•	Section 1 (paras 1.10 – 1.17).
•	The Neighbourhood Area's environmental issues and constraints, including acknowledgement of those in the Local Plan (Core Strategy) SA, where relevant, and local environmental protection objectives, are considered in developing objectives and targets.	•	Sections 2 and 3; and Tables A2 and A3
•	SEA objectives are clearly set out and linked to indicators and targets where appropriate.	•	Section 3 (para 3.7).
•	Links with other locally related plans, programmes and policies are identified, explained and acknowledgement for those set out in the SA of the Local Plan (Core Strategy) is given, where relevant.	•	Section 3 (para 3.1).
•	Conflicts that exist between SEA and Neighbourhood Development Plan objectives; and between SEA objectives and other local plan objectives are identified and described.	•	Section 4 (paras 4.4 – 4.6)
Sc	oping		
•	Statutory Consultees_are consulted in appropriate ways and at appropriate times on the content and scope of the Environmental Report.	•	Section 2 (paras 2.6 – 2.9) & Appendix 3 Sections 2 and 6
•	The assessment focuses on significant issues.	•	Sections 2 and 6
	difficulties encountered are discussed; assumptions and uncertainties are made explicit.		

Alt	ernatives		
•	Realistic alternatives are considered for key issues, and the reasons for choosing them are documented.	•	Section 5.
•	Alternatives include 'do minimum' and/or 'business as usual' scenarios wherever relevant.	•	Section 5 (paras 5.2 – 5.4).
•	The environmental effects (both adverse and beneficial) of each alternative are identified and compared.	•	Section 5 & Appendix 5
•	Inconsistencies between the alternatives and other relevant local plans, programmes or policies are identified and explained.	•	N/A
•	Reasons are given for selection or elimination of alternatives.	•	Section 5 (paras 5.2 – 5.4).
Ba	seline information		
•	Relevant aspects of the current state of the local, neighbourhood area environment and their likely evolution without the Neighbourhood Development Plan are described. Acknowledgement to the information in the SA of the Local Plan (Core Strategy) is given, where relevant.	•	Section 1 and 6.
•	Environmental characteristics of the local, neighbourhood area, likely to be significantly affected are described, including areas wider than the physical boundary of the designated neighbourhood area, where it is likely to be affected by the Neighbourhood Development Plan.	•	Initial screening report and Section 1.
•	Difficulties such as deficiencies in information or methods are explained.	•	Section 2.

Dro	diction and evaluation of likely significar	t on	vironmental effects
Pre	diction and evaluation of likely significat	nt en	Wronmental enects
•	Effects identified include the types listed in the Directive (biodiversity, population, human health, fauna, flora, soil, water, air, climate factors, material assets, cultural heritage and landscape), as relevant; and other local likely environmental effects are also covered, as appropriate.	•	Tables A2, A3 and A4 (Appendix 2)
•	Both positive and negative effects are considered, and the duration of effects (short, medium or long-term) is addressed.	•	Tables B2 and B3 (Appendix 4)
•	Likely secondary, cumulative (growing in quantity and strength) and synergistic (acting together) effects are identified, where practicable.	•	Table B4 (Appendix 4)
•	Inter-relationships between effects are considered, where practicable.	•	Section 6
•	The prediction and evaluation of effects makes use of relevant accepted standards, regulations, and thresholds (i.e. data gathered for the evidence base).	•	Section 6
•	Methods used to evaluate the effects are described.	•	Section 2
Mit	igation measures		
•	Measures envisaged to prevent, reduce and offset any significant adverse effects of implementing the Neighbourhood Development Plan are indicated.	•	Section 6 (paras 6.6. – 6.8)
•	Issues to be taken into account when determining planning applications or other projects, for example funding bids, are identified.	•	Section 6.

-	- Factor and a Descent		
Ih	e Environmental Report	1	
•	Is clear and concise in its layout and presentation.	•	N/A
•	Uses simple, clear language and avoids or explains technical terms.	•	N/A
•	Uses maps and other illustrations, where appropriate.	•	N/A
•	Explains the methodology used.	•	Section 2
•	Explains who was consulted and what methods of consultation were used.	•	Section 2
•	Identifies sources of information, including expert judgement and matters of opinion.	•	Section 2
•	Contains a non-technical summary covering the overall approach to the SEA, the objectives of the Neighbourhood Development Plan, the main options considered, and any changes to the Neighbourhood Development Plan resulting from the SEA.	•	Included at page 1
Со	nsultation		
•	The SEA is consulted on as an integral part of the plan-making process of the Neighbourhood Development Plan.	•	Section 2 (paras 2.4 – 2.5).
•	Consultation Bodies and the public likely to be affected by, or having an interest in, the Neighbourhood Development Plan are consulted in ways and at times, which give them an early and effective opportunity within appropriate time frames to express their opinions on the draft Neighbourhood Development Plan and Environmental Report.	•	Section 7.

Dec	Decision-making and information on the decision							
•	The environmental report and the opinions of those consulted are taken into account in finalising and adopting the Neighbourhood Development Plan.	•	Sections 2 and 8.					
•	An explanation is given of how they have been taken into account.	•	Following draft consultation					
•	Reasons are given for choosing the Neighbourhood Development Plan as adopted, in the light of other reasonable alternatives considered.	•	Following draft consultation					
Mo	nitoring measures							
•	Measures proposed for monitoring the Neighbourhood Development Plan are clear, practicable and linked to the indicators and objectives used in the SEA.	•	Section 7.					
•	Monitoring is used, where appropriate, during implementation of the Neighbourhood Development Plan to make good deficiencies in baseline information in the SEA.	•	Section 7.					
•	Acknowledgement that monitoring enables unforeseen adverse effects to be identified at an early stage. (These effects may include predictions which prove to be incorrect.)	•	Section 7.					
•	Proposals are made for action in response to significant adverse effects arising from the monitoring of the Neighbourhood Development Plan.	•	Section 7.					

# Appendix 6

Date: 27 March 2015 Our ref: 145319 Your ref: Breinton

NATURAL ENGLAND

Customer Services Hornbeam House Crewe Business Park Electra Way Crewe Cheshire CW1 6GJ

T 0300 060 3900

Mr J Latham Herefordshire Council Planning Services, Blueschool House, Blueschool Street Hereford, HR1 2ZB

BY EMAIL ONLY

Dear Mr Latham

# Re: Breinton Neighbourhood Development Plan SEA and HRA

Thank you for your consultation on the above dated the 13 February and received by Natural England on 14 February 2015.

Natural England is a non-departmental public body. Our statutory purpose is to ensure that the natural environment is conserved, enhanced, and managed for the benefit of present and future generations, thereby contributing to sustainable development.

# THE CONSERVATION OF HABITATS AND SPECIES REGULATIONS 2010 (AS AMENDED) (HABITATS REGULATIONS)

#### Habitats Regulations Assessment (HRA) Report

This HRA should reflect the most up to date version of the Herefordshire Core Strategy HRA which is to be submitted as part of the examination of the Core Strategy. Therefore we advise that if you wish to proceed with the Neighbourhood Plan, prior to the adoption of the Core Strategy, the HRA will need to be amended and updated.

In Section 8 of the HRA, it appears the basis for the conclusion of no likely significant effect from the Breinton Neighbourhood Development Plan (NDP), in combination with the draft Herefordshire Local Plan (Core Strategy), is that in combination effects have been ruled out as the NDP aligns with the draft Local Plan.

The draft Local Plan has not yet been adopted and both it, and its HRA, are therefore potentially subject to further changes. Given this, relying on the draft Local Plan and its HRA to avoid or mitigate for any potential impact are not considered sufficient to be certain of avoiding impact at this stage. The NDP's HRA may, of course, rely on the evidence supporting the Local Plan's HRA to draw conclusions as to whether the policies in the plan will have significant effects on the River Wye Special Area of Conservation (SAC) ), and incorporate mitigation measures as necessary.

We note that a number of policies in the NDP relate to new development (housing and commercial). Natural England is concerned that, given the NDP is progressing in advance of the Local Plan, and



Page 1 of 2

cannot therefore rely on the policies within the local plan or its associated HRA, there remains a risk of likely significant effect on the River Wye SAC, with respect to water quality impacts. We have therefore suggested the following to address this issue:

- Additional wording for policies B1, B4, B5 and B18 to ensure that development can only
  proceed where any adverse effects on the River Wye SAC can be avoided and mitigated,
  and
- an additional criterion within polices B1, B4, B5 and B18, which stipulates that development will only be permitted when it does not compromise the ability of the nutrient management plan to deliver the necessary overall nutrient reductions along those stretches of the River Wye SAC which are already exceeding water quality targets or are at risk of doing so.

Natural England would suggest that amendments to both the HRA and these policies are necessary to provide the necessary certainly that likely significant effects can be avoided, and therefore enable the NDP to progress in advance of the Core Strategy.

## **Draft Breinton Environment Report**

Natural England welcomes the production of an Environmental Report. Having reviewed the report Natural England confirms that it meets the requirements of the Strategic Environmental Assessment (SEA) European Directive and national regulations, and that we concur with its conclusions.

We would be happy to comment further should the need arise but if in the meantime you have any queries please do not hesitate to contact us.

For any queries relating to the specific advice in this letter <u>only</u> please contact Gillian Driver on 0300 060 4335. For any new consultations, or to provide further information on this consultation please send your correspondences to <u>consultations@naturalengland.org.uk</u>.

We really value your feedback to help us improve the service we offer. We have attached a feedback form to this letter and welcome any comments you might have about our service.

Yours sincerely

Gillian Driver

Miss Gillian Driver Planning Adviser South Mercia Team



Page 2 of 2