Brimfield and Little Hereford

Submission Draft Neighbourhood Development Plan

2011-2031

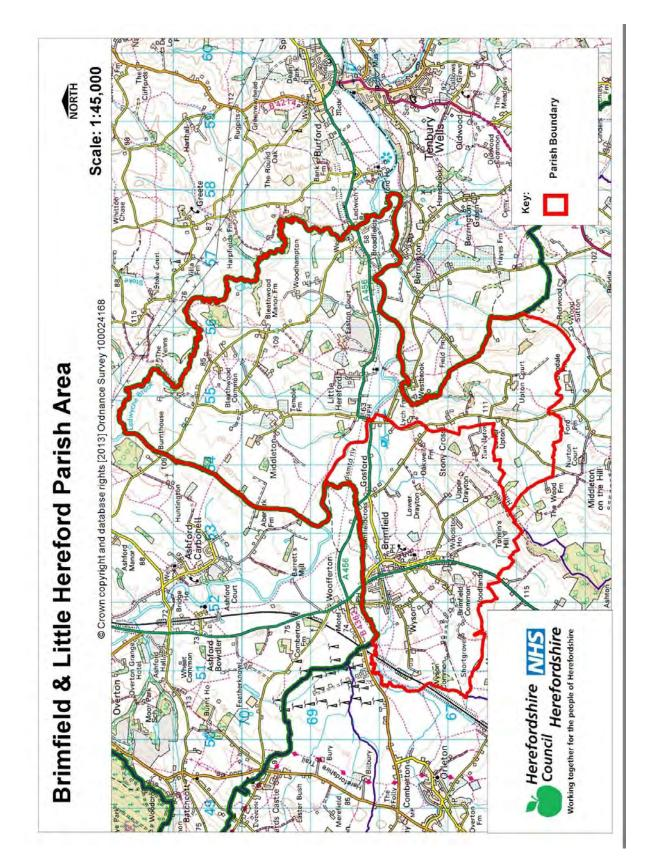
July 2015



Brimfield and Little Hereford Group Parish Council

Brimfield and Little Hereford Group Parish Council would like to thank all those who have contributed towards the Neighbourhood Plan, and in particular the members of the Development Group.

2



Map 1 Brimfield and Little Hereford Designated Neighbourhood Area Brimfield & Little Hereford Group Parish (Licensee) License Number: 100053412

Table of Contents

	Chapte	Page Number	
	Execut	ive Summary	5
	1.0	Introduction and Background	6
	2.0	A Neighbourhood Plan for Brimfield and Little Hereford	11
	3.0	National and Local Planning Policy Context	14
	4.0	Key Issues for Brimfield and Little Hereford	15
	5.0	Vision and Objectives	18
	6.0	Neighbourhood Plan Policies	20
	7.0	Next Steps	65
Maps a	and Plar	15	
Map 1	Brimfie	3	
Map 2	Brimfield and Little Hereford SEA Map 1		10
Map 3	Brimfie	ld Inset Map, UDP	21
Map 4	Settlem	nent Boundary	25
Map 5	Call for	Sites – Submitted Sites	27
Map 6	Site Alle	30	
Map 7a	Protect	45	
Map 7b	Protect	ed Views – Brimfield	45

Maps

•		
Map 4	Settlement Boundary	25
Map 5	Call for Sites – Submitted Sites	27
Map 6	Site Allocation – New Housing	30
Map 7a	Protected Views- Little Hereford	45
Map 7b	Protected Views – Brimfield	45
Map 8a	Protected Local Greenspace – Brimfield	49
Map 8b	Protected Local Greenspace – Little Hereford	50
Map 9	SEA Map 2 Showing Areas at Risk of Flooding	55

Appendices

Appendix I Jargon Guide	66
Appendix II Statutory Listed Buildings	68
Appendix III Comments from Informal Consultation, January 2014	70
Appendix IV Informal Consultation, May 2014	76
Appendix V Site Allocations Consultation	82
Appendix VI Emergency Flood Procedure	96
Appendix VII Severn Trent Water Company Response to Parish Council	97
in relation to sewage capacity issues and flooding, April 2014	
Appendix VIII Bibliography	98

Executive Summary



View towards Brimfield Church

The Submission Draft Neighbourhood Development Plan for Brimfield and Little Hereford Group Parish contains policies to guide decisions on planning applications and will be used by planning officers alongside the Herefordshire Local Plan Core Strategy and national planning policy (the NPPF).

The Plan builds on the key planning related issues in the published Parish Plan for the Parish which was prepared in 2012, and also addresses issues raised by the Neighbourhood Plan Development Group of Parish Councillors, residents and representatives of local businesses. The Plan has been prepared following informal consultation on the vision, objectives and key themes, and options for proposed new housing sites in the village of Brimfield, following a call for sites process in summer 2014. The Draft Neighbourhood Development Plan for Brimfield and Little Hereford Group Parish was published for 8 weeks formal public consultation from December 2014 to February 2015, and this Submission Draft Plan has been amended following careful consideration of the all responses received.

The Plan has a Vision, Aims and Objectives and includes Policies under the following key themes:

- Housing
- Community Assets
- High Quality Design
- Flooding and Wastewater Treatment
- Communication, Supporting Local Business and Accessibility.

Herefordshire Council will check the Plan, and publish it for further consultation. The Neighbourhood Development Plan will then be examined by an Independent Examiner and following further revisions will be subject to a Referendum.

1.0 Introduction and Background



Easton Court, Little Hereford and Grounds to the fore

- 1.1 Brimfield and Little Hereford is a small, rural group parish on the north east boundary of Herefordshire. The Parish is located approximately 5 ½ miles south east of the market town of Ludlow in neighbouring Shropshire and 8 miles north east of Leominster. Brimfield extends over 749 hectares and Little Hereford covers 1,432 hectares. The area is relatively sparsely populated with 0.28 persons per hectare in Little Hereford and 1 person per hectare in Brimfield, compared to 0.8 for Herefordshire and 4.1 for England.
- 1.2 The Parish has a population of 1,145 (2011 Census)¹ with the majority living in Brimfield (751), and 394 in Little Hereford. The resident population is concentrated in the villages of Brimfield and Little Hereford, with the remainder living in the wider rural area in smaller settlements and isolated homes and farmsteads. The population has a relatively older age profile, with a mean age of 43 years for Brimfield and 48.6 years in Little Hereford, compared to 39.3 years for England.
- 1.3 This is a farming community, and 6.8% of working age people in Brimfield and 10.6% in Little Hereford work in agriculture, farming and fishing compared with 0.8% nationally. The Group Parish has a similar proportion of residents with professional occupations and qualifications to Herefordshire and national figures; 15% of working age people in Brimfield and 18.7% in Little Hereford have professional occupations compared to 14.5% in Herefordshire and 17.5% in England. In Brimfield 15.1% have degree level qualifications and in Little Hereford 19.5% compared to 14.9% In Herefordshire and 17.4% in England. A slightly lower proportion of residents over 16 years have no qualifications; in Brimfield 18.6% of residents have no qualifications and 20.4% in Little Hereford, compared with 22.9% in Herefordshire and 22.5% in England.

¹ <u>http://www.ons.gov.uk/ons/guide-method/census/2011/index.html</u> <u>http://publications.naturalengland.org.uk/publication/4827527503675392?category=587130</u>

- 1.4 There is a limited amount of commercial activity in Brimfield and Little Hereford with a few small businesses including C Griffiths & Son, Westbrook Caravan Park, Woodstock Terracotta garden centre, Border Counties reclamation yard, a cider maker, Hyde Bros, Crafty Wood, Boyd Scaffolding, Oakleaf Joinery, Bespoke Kitchen Services, Mitre House Antiques, Leon and Graham Jones, pottery units, kennels, child minders, bed and breakfasts, seed merchants, livery / stabling, artists, a small solar farm and a cartoonist.
- 1.5 Brimfield and Little Hereford lies in the Natural England National Landscape Character Area 100 Herefordshire Lowlands²; the central 'bowl' of the county is made distinct by the wide river valleys of the Wye and Lugg, and intensive, but historic arable and pastoral land use, frequent orchards, the deep, rich, pink soils, scattered settlement pattern and 'manorial' dominance of ownership. This rural landscape setting provides an attractive backdrop of rolling hills, woodlands and pasture to the built environment of small villages, isolated cottages and larger houses and farmsteads. Brimfield has 12 statutory Listed Buildings of national architectural and historic interest, including the Church of St Michael and Nun Upton (both Grade II*). These are listed in Appendix III.



Old orchard, rear of Chapel, Little Hereford

1.6 The Church of St Mary Magdalene, Little Hereford was built in the Norman period, with later additions. It contains a Norman font dating from the late 11th century. In the wall of the nave is the 12th century tomb of Rainauld de la Mere, a blood relation of William the Conqueror, who fought in the Second Crusade. There are 11 Listed Buildings in Little Hereford including the Church and Upton Court which are both Grade II*. Between the church and the river are ancient (12th century) earthworks and the remains of a motte and bailey. There is also an unregistered park and garden at Easton Court.

² <u>http://www.naturalengland.org.uk/publications/nca/herefordshire_lowlands.aspx</u>



Remains of Motte and Bailey, next to St Mary Magdalene Church, Little Hereford

- 1.7 The River Teme flows south eastwards through the Parish. There are several other significant natural environment assets including an area of Ancient Woodland, several Special Wildlife Sites and a Site of Special Scientific Interest (SSSI) along a section of the River Teme. These are shown on Map 2 and Map 9 below.
- 1.8 Brimfield has several community facilities serving the wider area including a well-used Village Hall which provides a social hub and is the venue for Post Office services twice weekly. There is a Methodist Chapel in Wyson which is available to non-faith groups. The Roebuck Inn public house has recently re-opened with a shop.
- 1.9 Little Hereford also has a well-used parish hall and the Temeside public house. The Group Parish also has a sports club which provides sports pitches, bowling greens, tennis courts and social facilities for the use of its members.
- 1.10 There is no school in the Group Parish and children may attend schools in three different local authority areas. Public transport is poor; there is a bus service on Fridays to Leominster (Service 488) and a Ludlow Traveller book and ride service on Wednesday mornings. Local residents are therefore heavily reliant on private cars to access employment opportunities and services.
- 1.11 The emerging Herefordshire Local Plan Core Strategy³ identifies Brimfield as a settlement which will be the main focus of proportionate housing development (Figure 4.20) and Little Hereford is identified in Fig 4.21 as a settlement where proportionate housing is appropriate. There is a growth target of 14% across the Leominster Rural Housing Market Area.

³ <u>https://www.herefordshire.gov.uk/ldf</u>

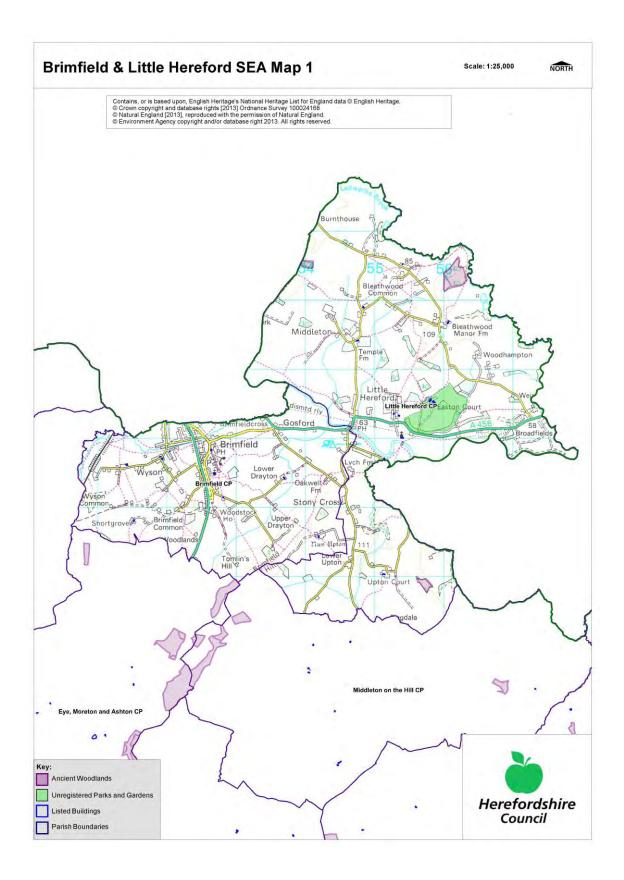
- 1.12 The Submission Draft Neighbourhood Development Plan (hereafter referred to as the Submission Draft Neighbourhood Plan or Submission Plan) has been prepared taking into consideration these environmental, economic and social issues.
- 1.13 The Neighbourhood Plan has been amended to take account of the proposed modifications to the Local Plan Core Strategy. These amendments to the Plan are considered to be fairly minor and have taken account of additional information provided by Herefordshire Council in terms of proposed housing targets, and the proposed modifications to the wording of relevant rural housing policies.

Strategic Environmental Assessment

- 1.14 The Strategic Environmental Assessment (SEA) of a plan is conducted in conformity with the 2001/42/EC Strategic Environmental Assessment (SEA) European Directive, which requires SEA of all government local plans and programmes likely to have significant environmental effects. Herefordshire Council undertook an initial Screening exercise and this concluded that the Neighbourhood Plan would require an SEA due to the breadth of nature conservation designations within the Neighbourhood Area. This SEA was carried out in a series of straightforward stages and tasks:
 - Stage A Preparation of Scoping Report: established the baseline and decided on the scope of the assessment. This report was subject to consultation with Natural England, Environment Agency and English Heritage for 5 weeks in accordance with the relevant regulations.
 - Stage B Assessed the effects of the emerging policies and proposals within the Neighbourhood Plan and alternative options.
 - State C Preparation of an Environmental Report: incorporated the results of Stage B of the SEA and concluded that the Neighbourhood Plan would not have any significant effects.
 - Stage D Consultation on Draft Neighbourhood Plan (Regulation 14 consultation) and Environmental Report.

9

Map 2 Brimfield and Little Hereford Strategic Environmental Assessment (SEA) Map 1 Brimfield & Little Hereford Group Parish (Licensee) License Number: 100053412





2.0 A Neighbourhood Plan for Brimfield and Little Hereford

The Roebuck Public House, Brimfield

- 2.1 The Localism Act 2011 gives Parish Councils and other relevant bodies new powers to prepare statutory Neighbourhood Plans to help guide development in their local areas. These powers give local people the opportunity to shape new development, as planning applications are determined in accordance with national planning policy and the local development plan, and neighbourhood plans form part of this framework. Other new powers include Community Right to Build Orders, whereby local communities have the ability to grant planning permission for new buildings.
- 2.2 In April 2013 the Parish Council made the decision to jointly prepare a Neighbourhood Plan for the Group Parish. The area was formally designated by Herefordshire Council on 3rd July 2013 and is shown in Map 1 above.
- 2.3 The Neighbourhood Plan builds on earlier work including the preparation of a Community Led Parish Plan from 2011 to 2013. The Community Led Plan identifies a number of key themes issues which are significant to local residents, and those which are relevant to spatial planning, have been used to inform the content of the Submission Draft Neighbourhood Plan.
- 2.4 A Local Affordable Housing Needs Survey was undertaken for the Parish in 2012. This provided information about local housing need and this evidence has been used to inform planning policies in the Neighbourhood Plan related to housing types, tenures and numbers.
- 2.5 A short Questionnaire Survey was circulated to local residents in December 2013 to test whether there was interest locally in preparing a Neighbourhood Plan, and if so, to suggest up to five areas the plan could consider. A number of informal meetings were held including a cheese and wine event in January 2014 to identify at an early stage a vision and objectives for

a Neighbourhood Plan and to build engagement with local residents. The comments submitted from the short questionnaire survey and launch event are provided in Appendix IV.

2.6 A Development Group of Parish Councillors and interested local residents was established in February 2014 and regular meetings have been held to discuss and agree the scope and content of the Submission Draft Neighbourhood Plan. All Neighbourhood Development Plan meetings are open to the public with public question times and comments invited from those attending in this capacity as part of discussions on the development of the Plan. Summaries have been produced following some meetings and these have been delivered to every household in the Parish. Minutes of all meetings have been placed on the website. In May 2014 the Parish Council undertook a call for sites. Call for sites flyers were delivered to every household in Brimfield and an invitation to supply suggestions for protected land were delivered to every household in both parishes as well as being advertised on the Parish Council's website and all Parish Council notice boards in the Parish.

Informal Community Consultation, May 2014

- 2.7 In May 2014 the Development Group arranged an initial, informal public consultation process with local residents and businesses. Approximately 600 flyers were hand delivered to households and businesses throughout the two Parishes and invited comments on the working Draft Neighbourhood Plan. A copy of the Flyer is provided in Appendix V.
- 2.8 A summary of the various comments received throughout this informal consultation process is provided below, and a complete list is provided in Appendix V. Where possible these have been used to help shape and inform the content of the Submission Draft Neighbourhood Plan; some suggestions lie outside the potential influence of a Neighbourhood Plan and many of these are already being addressed through other mechanisms such as the Community Led Plan or other Parish Council activities.

Protection of the Environment

- Concerns about the visual impacts of recent developments such as the solar farm on local landscape and important views
- The need for more play areas for older children, a village green, and suggestions for a cricket pitch
- Protection and improvement of existing playing fields and open spaces
- Protection of historic buildings and appropriate design of new development
- Suggestions for allotments
- The need to protect the historic setting of Little Hereford Church and remains of the motte and bailey
- Suggestions for protection of wildlife ponds

Housing – Generally and Affordable

• Suggestions that land behind the village hall would be unsuitable for housing due to poor access and more generally the need to consider impacts of additional traffic on existing road networks

- Concerns about the need to control the scale of housing extensions
- The need to protect residential amenity
- Re-using brownfield land is a priority
- Affordable and low cost housing is essential to retaining young people in the villages and developers should not build housing estate "mansions"
- There is a need for more housing for older people, but sheltered accommodation is better located close to facilities and transport etc
- More one bedroom properties are needed and housing for under 25s
- Support for local community-led housing
- Support for a mix of tenures
- Suggestions for possible sites

Protection of local community facilities

 Suggestions for community assets which should be protected included St Michael's Church, village hall and Roebuck public house and shop

Transport

- The need for cycle paths and more footpaths
- Concerns about traffic / pedestrian conflict on busy lanes and suggestions for more footpaths and pavements
- The need for a 20mph zone and other speed limits and traffic calming
- The need for improved public transport / bus services to Ludlow
- The need to avoid adding to congestion around the Wyson area

Design

- New housing should fit in and reflect the existing vernacular of the area in terms of design and materials eg stone, wood and brick
- There was support for renewable energy technologies and improved energy efficiency, but also concerns about visual impacts
- Housing designs should be distinctive and not generic
- Housing should be limited to 3 bedrooms
- Two or more smaller sites are preferred to one development.

Flooding

- Concerns that no development should take place which is likely to exacerbate river and surface water flooding
- 2.9 The Submission Draft Neighbourhood Development Plan has been screened by Herefordshire Council as part of the Strategic Environmental Assessment process as required by European Regulations and the Screening Report has informed the preparation of the Neighbourhood Plan.
- 2.10 This Submission Draft Neighbourhood Plan sets out a planning framework for future development in the Group Parish. It has two overall key objectives:

- To provide a local planning and design framework for new development in the Parish over the plan period (up to 2031) and
- To protect valued local buildings and community facilities for the benefit of local people today and in the future.
- 2.11 The Draft Neighbourhood Plan was published for 8 weeks public consultation from 15th December 2014 until 5pm on 9th February 2015. The Draft Plan was available for viewing and downloading from the Neighbourhood Plan website (<u>http://www.brimfield-and-little-hereford.co.uk/neighbourhood-plan/</u>) and hard copies were made available on request from Karen Yates, Parish Clerk, The Old Forge House, Burford, Tenbury Wells, Worcestershire WR15 8HF or by emailing: <u>Kd.Yates@Virgin.Net</u>. Copies were available for viewing at the following locations:
 - Brimfield and Little Hereford Village Halls,
 - The Roebuck,
 - The Roebuck Shop,
 - Brimfield Post Office,
 - Brimfield and Little Hereford Churches,
 - Wyson Chapel and
 - The Sports Club.

An open event was arranged for Saturday 17th January 2015 from 10am to 2pm at the Sports Club. Comments were invited by email or in writing, preferably using the Response Form provided. All comments were considered carefully by the Development Group and Parish Council and informed this revised version of the Submission Neighbourhood Development Plan which is Submitted to Herefordshire Council in Summer 2015.

3.0 National and Local Planning Policy Context

Neighbourhood Plans are required to sit within the framework of national, and local planning policies, and to be in general conformity with those policies. The Basic Conditions Statement summarises the principal national and local planning policies which provide the planning framework for Brimfield and Little Hereford Submission Draft Neighbourhood Plan.



4.0 Key Issues for Brimfield and Little Hereford

Former Chapel, Little Hereford, converted to a house

The key planning issues which have been identified for Brimfield and Little Hereford are:

1) The need to provide a robust neighbourhood level planning policy framework to guide an appropriate and realistic level of new housing development over the plan period – up to 2031.

There is an opportunity for the Neighbourhood Plan to provide for a figure of around 58 new market houses overall in Brimfield up to 2031, and a small number of homes or affordable housing in Little Hereford to meet the needs of people with local connections, in line with Local Plan Core Strategy Policies RA1 and RA2.

2) The need for appropriate new housing to meet local needs over the plan period

The results of the Parish Housing Needs Survey 2012⁴ demonstrated that 9 households were in need of affordable accommodation in the Parish of Brimfield and Little Hereford over the next three years. The need is for 8 one-bed and 1 two-bed dwellings.

⁴ Local Affordable Housing Needs Survey for Brimfield Parish, Herefordshire Council, 2012 <u>http://www.brimfield-and-little-hereford.co.uk/</u>

In addition there is a need to ensure that new housing provision meets the tenure and accommodation needs of the changing population, and in particular provides for an increasing aging population who have particular social care, mobility and income requirements.

The Plan proposes that any new residential development should focus on properties for smaller and / or elderly households.

3) The need to protect land and buildings from inappropriate and insensitive changes.

Brimfield and Little Hereford Group Parish has an attractive rural character, with a number of significant built and natural environment heritage assets. The Neighbourhood Plan has an important role to play in identifying these assets and ensuring the planning policies are in place to provide protection and promote enhancement over the longer term.

In addition there are a number of community facilities and open spaces which are highly valued by local people. The Neighbourhood Plan has a role in identifying potential community assets for inclusion on a community asset register to be submitted to Herefordshire Council under Community Right to Bid legislation.

A village meeting and open event took place in June 2014 concerning Community Right to Bid and informing residents of future possibilities. Leaflets were provided. This centred on ensuring The Roebuck public house remained open in the village.

4) A desire for high quality design in new development which is sensitive to the traditional rural landscape and built heritage of the Group Parish.

Brimfield and Little Hereford have a distinctive local character. It is important that this rural character is maintained and enhanced and that the design of new development is appropriate in terms of materials, detailing, scale, massing and landscaping.

The Parish Council is also supportive of landscaping schemes which benefit local wildlife. Landscaping should be designed to incorporate planting schemes which support local biodiversity enhancement and green spaces should be designed to incorporate a "Green Infrastructure" approach to ensure multiple benefits are secured.

5) Problems with water management, flooding and managing waste water

The existing water treatment facility at Brimfield is operating at maximum capacity and the properties in the village have experienced flooding from Wyson Brook watercourse at peak times in 2002, 2007 and 2010/11 when up to 40 properties were flooded or were put at risk of flooding.

A local Flood Group was established in the Parish in 2011, working closely with Herefordshire Council, Environment Agency and the Parish Council to alleviate flooding in the Parishes. The

Flood Group consider that the main problem areas are the Brook flooding, the treatment plant, run off from the fields and surface water from poor highway drainage maintenance.

The syphon near to The Parks has been identified as a source of protection from flooding the village, and should be preserved. Attenuation areas can be created and are encouraged. Further investigations are being carried out.

There is a need to ensure that any new development is designed to be floor resilient and flood resistant and that appropriate investment is secured in waste water treatment in the village to provide additional capacity as required.

6) Poor accessibility and transport and an isolated location

There is one local bus service serving the Parish on a weekly basis (Number 488) and levels of car ownership are high. A mobile grocery shop serves the villages on Thursdays.

There is also a need to ensure that communication links such as pavements, pathways, cycleways, bridleways and footpaths are incorporated into the plan for both villages.

7) Lack of communication technologies, high speed broadband etc and the need to support appropriate rural enterprises

In an increasing electronic communication based age, rural businesses are heavily reliant on up to date and efficient communication technologies. "Fastershire" is being rolled out over Herefordshire jointly with Gloucestershire to provide faster Broadband up to 2016. There is a need to improve local provision of high speed broadband and other services for the benefit of local employers and residents alike.

There is also a recognition that although Brimfield is primarily a residential and agricultural area there is a need to support small businesses and appropriate diversification of agricultural uses to provide local employment and training opportunities. Working from home is becoming an increasingly attractive option for many people, making use of local skills and knowledge, but this is often reliant on accessibility to high quality communication technologies.

5.0 Vision and Objectives



5.1 Vision

In 2031, Brimfield and Little Hereford Group Parish will be a thriving rural area with an active and strong local community. The natural and built environment is protected for the benefit of everyone and there is a range of housing types, sizes and tenures to meet the local needs.

5.2 Objectives

In order to meet the needs of the joint parish in the next 16 years the Parish needs:

- Objective 1 To identify a site (or sites) for small scale housing developments, providing for 58 new homes overall. These homes will be in keeping in both scale and demands of two rural parishes up to 2031, while ensuring that new housing is appropriate in terms of suitability, quantity, phasing, siting and design and having due regard to flooding and water management.
- Objective 2 To identify an up to date and appropriate settlement boundary around Brimfield village to ensure that any proposed new development is properly integrated into the existing village envelope and has good access to local services and facilities.
- Objective 3: To ensure that transport and communication links such as public transport, pavements, pathways, cycle ways, bridle ways and footpaths are incorporated as part of the plan for both villages.
- Objective 4: To support local businesses that contribute to the quality of life for residents including support for suitable diversification and use of new technology.
- Objective 5: To protect areas of open space, historic value, and environmental significance throughout both villages.

Objective 6: To work together to protect local community facilities and support the local community to identify assets for possible Community Right to Buy initiatives.

The Submission Draft Neighbourhood Plan policies have been prepared to ensure that the Plan addresses the above Vision and Objectives.

6.0 Neighbourhood Plan Policies

This section sets out the planning policies of the Brimfield and Little Hereford Submission Draft Neighbourhood Plan. These will be used to help determine planning applications in the Parish and to help shape the future of the Parish as a place to live, work and visit.

6.1 Housing



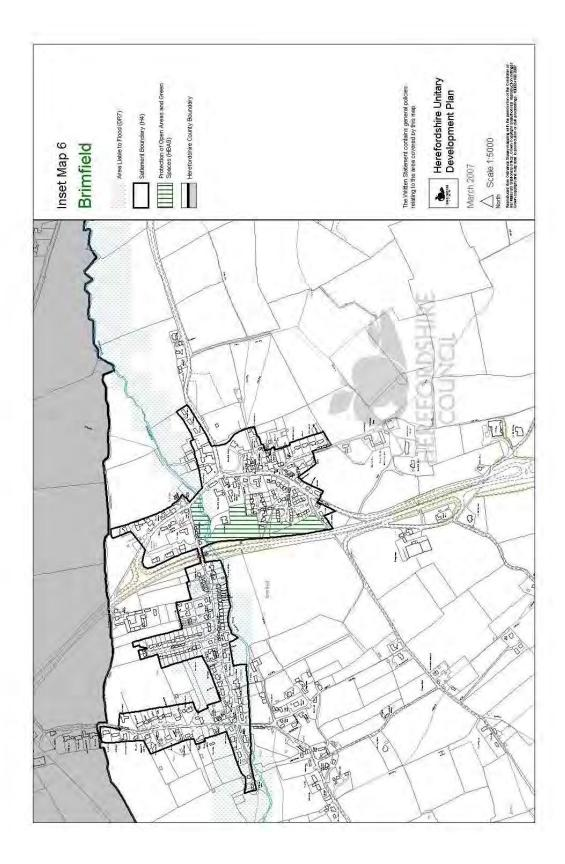
Temple Meadow, Little Hereford

6.1.1 The 2007 Herefordshire Unitary Development Plan (UDP)⁵ identified a settlement boundary for Brimfield, Map 3 below, Brimfield Inset Map. This boundary was used in conjunction with Policy H4 of the UDP to guide housing development to within this settlement boundary. The only exception to this would be sites that adjoin the settlement boundary that provide affordable housing for a genuine and quantifiable local housing need.

⁵ <u>https://www.herefordshire.gov.uk/planning-and-building-control/planning-policy/unitary-development-plan</u>

Map 3 Brimfield Inset Map, Herefordshire UDP

Brimfield & Little Hereford Group Parish (Licensee) License Number: 100053412



- 6.1.2 The emerging Herefordshire Local Plan Core Strategy 2011 2031 will replace the UDP and will set the strategic planning policy for the Brimfield and Little Hereford Neighbourhood Plan.
- 6.1.3 As a strategic planning policy document the Core Strategy does not identify a settlement boundary for Brimfield. Defining a settlement boundary for the village, is an issue for this Neighbourhood Plan. However the Core Strategy does set out a development strategy for Herefordshire and Brimfield's place within that strategy.
- 6.1.4 Within the emerging Local Plan Core Strategy Brimfield is identified as a settlement which will be the main focus of proportionate housing development. Across Herefordshire's rural areas the parishes will have to provide for approximately 5,300 new dwellings over the plan period of 2011-2031. Within the Leominster Rural Housing Market Area, 730 new dwellings will have to be provided over this period. All settlements identified in Figures 4.20 and 4.21 will have the opportunity for sensitive and appropriate housing growth. The primary focus for new housing will be in those settlements highlighted in Figure 4.20; Brimfield is one of 21 such settlements within Leominster area that will have to contribute to achieving this figure of 730 new dwellings. Little Hereford is recognised as a smaller settlement and here particular attention will be given to ensuring housing developments should respect the scale, form, layout character and setting of the settlement.
- 6.1.5 The emerging Herefordshire Core Strategy sets a growth target for Leominster Rural Housing Market Area of 14%. The Parish Council accepts that the growth figure of 14% over the Plan period up to 2031 would be appropriate. Information provided by Herefordshire Council in April 2015 following publication of proposed modifications to the Local Plan Core Strategy, summarises the justification for the proposed housing growth figure for the Parish:

Rural housing figures

Modification MM036 clarifies that housing development in rural areas will be delivered through neighbourhood development plans and a Rural Areas Sites Allocation DPD (where neighbourhood plans do not exist). This delivery will be through a combination of existing commitments, allocations and windfall development (para 4.8.9). Modification MM037 proposes that neighbourhood plans will allocate land for new housing or otherwise demonstrate delivery to provide levels of housing to meet the various targets (Policy RA2). As such neighbourhood development plans are not necessarily required to allocate all their indicative proportional growth. The principal task will be to demonstrate that those levels of growth are achievable subject to local and environmental constraints. This can be achieved by providing local evidence of suitable land availability, historic windfall rates and specific allocations.

The table below indicates the potential indicative proportional growth for your parish in accordance with the proposed Modification MM036.

BRIMFIELD AND LITTLE HEREFORD SUBMISSION DRAFT NEIGHBOURHOOD DEVELOPMENT PLAN

Parish/Group	Settlements in fig 4.20 and 4.21	Number of households in parish	% growth in Local Plan Core Strategy	Number of new houses required to 2031	Housing Completions 2011 – 2014	Housing commitments as at 1 April 2014	Total housing remaining
Brimfield & Little Hereford Group	Brimfield; Little Hereford	537	14	75	1	7	67

- The baseline year of the Core Strategy is April 2011 and this is the date which has been used to calculate proportional growth figures. These statistics are based on the Local Property Gazetteer (April 2011). This calculation accurately reflects parish boundaries.
- For Group parish council areas/neighbourhood areas, it is only the parish totals in which the RA2 settlement sits which have been used.
- Commitments (planning permissions granted) and houses which have been built between April 2011 and March 2014 have also been provided in the table above. This amount has been discounted from the revised indicative target.
- 6.1.6 In addition, Brimfield and Little Hereford has seen a number of planning approvals for new housing during the period April 2014 April 2015. These are:
 - 140273 4 houses granted on 4/6/14
 - 140742 Conversion of single storey building to provide 2 bedroom self-contained dwelling granted on 16/5/14
 - 142466 2 retirement bungalows granted 15/10/14
 - 143388 pair of semi-detached houses granted 23/2/15

Giving a total of a further 9 units.

- 6.1.7 This would give a housing target growth figure of at least 58 units over the Plan period.
- 6.1.8 A key issue for the Brimfield and Little Hereford Neighbourhood Plan is to identify how Brimfield and Little Hereford will meet this requirement for modest growth.
- 6.1.9 In doing this, the Brimfield and Little Hereford Neighbourhood Plan is guided by the key principles identified in Policy RA2 of the emerging Herefordshire Core Strategy:

Housing proposals will be permitted where the following criteria are met:

1. Their design and layout should reflect the size, role and function of each settlement and be located within or adjacent to the main built up area. In relation to smaller settlements identified in fig 4.21 proposals will be expected to demonstrate particular attention to the form, layout, character and setting of the site and its location in that settlement and/or they result in development that contributes to or is essential to the social well-being of the settlement concerned;

- 2. Their locations make best and full use of suitable brownfield sites wherever possible;
- 3. They result in the development of high quality, sustainable schemes which are appropriate to their context and make a positive contribution to the surrounding environment and its landscape setting; and
- 4. They result in the delivery of schemes that generate the size, type, tenure and range of housing that is required in particular settlements, reflecting local demand.

Specific proposals for the delivery of local need housing will be particularly supported where they meet an identified need and their long-term retention as local needs housing is secured as such.



New Housing at St Michael's Gate

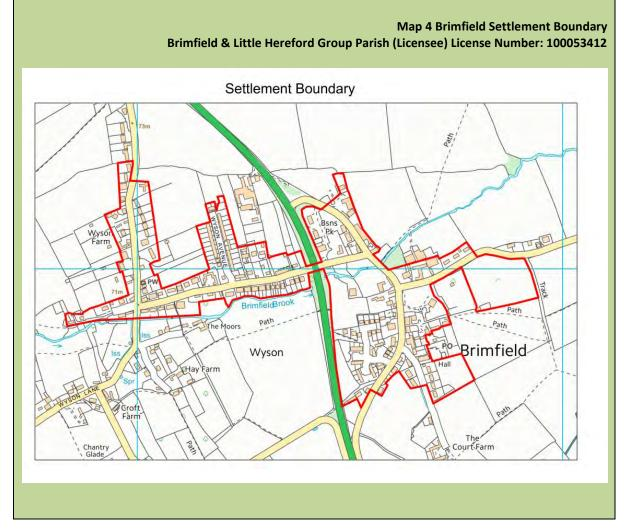
6.1.10 Assuming a target growth of around 14%, there is a need to provide for at least 58 new units overall of market housing in the Parish. The Parish Council considers that it is important that any new development relates well to the existing settlements and that growth is managed to ensure that the strong sense of a rural village community is maintained. Therefore a Settlement Boundary and accompanying policy are provided in the Plan in order to provide certainty and to guide decisions on planning applications for new housing in the settlement. The Settlement Boundary is based on the previous Settlement Boundary identified in the UDP Policy H4, updated and amended take into account the proposed site allocation for new housing under Policy BLH2 and other existing commitments. It is important to note that the proposed Settlement Boundary may be amended further during the plan preparation process to take account of development proposals which come forward and are granted consent during this period.

POLICY BLH1 – NEW HOUSING WITHIN THE BRIMFIELD SETTLEMENT BOUNDARY

WITHIN THE DEFINED SETTLEMENT BOUNDARY FOR BRIMFIELD (SEE MAP 4 BELOW) NEW HOUSING DEVELOPMENT PROPOSALS WILL BE PERMITTED WHEN THEY MEET ALL OF THE FOLLOWING CRITERIA.

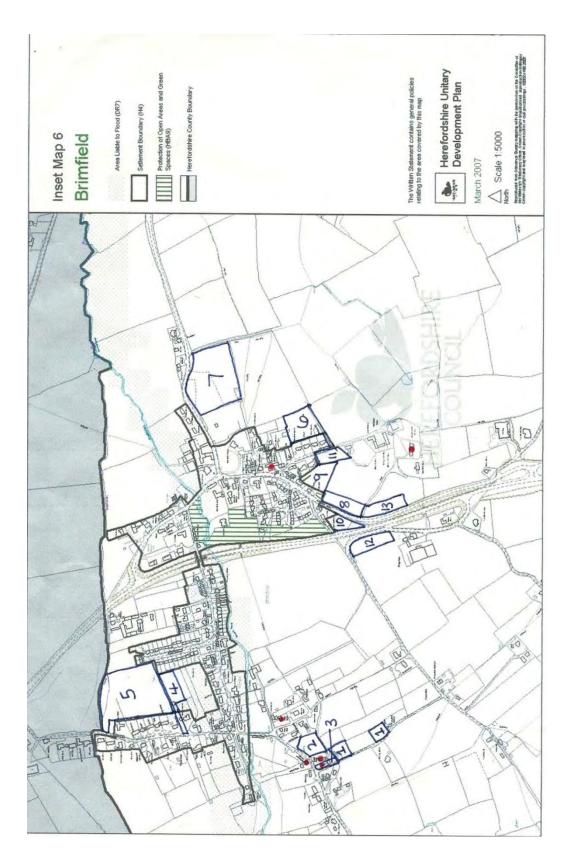
- A. THEY ARE WELL RELATED TO THE EXISTING VILLAGE IN TERMS OF ACCESSIBILITY AND LOCATION, ADJOINING THE BUILT UP AREA AND HAVING CONSIDERATION FOR RELEVANT FOOTPATHS, PAVEMENTS AND CYCLEWAYS;
- B. THEY DO NOT LEAD TO THE LOSS OF EXISTING COMMUNITY FACILITIES, OR DESIGNATED LOCAL GREEN SPACE AND ACCESS TO RECREATION;
- C. THEY DO NOT LEAD TO THE LOSS OF LOCAL EMPLOYMENT OPPORTUNITIES, INCLUDING TOURISM;
- D. THEY ARE NOT AT SIGNIFICANT RISK OF FLOODING AND THEY CAN DEMONSTRATE THEY WILL NOT INCREASE THE RISK OF FLOODING ELSEWHERE;
- E. THEY HAVE SUITABLE PROVISION FOR ACCESS AND DO NOT IMPACT ADVERSELY ON EXISTING HIGHWAY NETWORKS AND PARTICULARLY COUNTRY LANES;
- F. THEY DO NOT LEAD TO A LOSS OF RESIDENTIAL AMENITY.

PROPOSALS WHICH RE-USE EMPTY AND UNUSED BUILDINGS WILL BE ENCOURAGED.



6.1.11 A Call for Sites was undertaken by the Parish Council in May 2014. In total 13 sites were submitted for consideration and these were all assessed by Kirkwells Planning Consultants using Herefordshire Council SHLAA methodology. The full Site Assessments are provided in the accompanying background document Brimfield Call for Sites Viability Assessment Report, June 2014 which is provided on the Neighbourhood Plan website (<u>http://www.brimfield-and-little-hereford.co.uk/neighbourhood-plan/</u>). Sites put forward during this process are shown on Map 5 below:

Map 5 Call for Sites – Submitted Sites Brimfield & Little Hereford Group Parish (Licensee) License Number: 100053412



- 6.1.12 The recommended sites in the Viability Assessment Report were Sites 8, 9, 10 and 11. However, following this assessment and during an extensive debate at a meeting with Development Group members and local residents on 26 June 2014, it became obvious that the sites recommended in the report were not considered to be the choice of the majority of the Development Group, or the residents attending the meeting. Comments concerning the protection of areas, which were submitted during the consultation process in May 2014, had clearly shown that the area surrounding, and upon approach to Brimfield Church should be preserved and protected from future development.
- 6.1.13 These comments were re-iterated at the Development Group meeting on 26 June 2014. Concerns regarding the large solar panel construction were voiced and it was suggested that no further buildings should be built around Brimfield Church to protect its historic setting. Although the original recommendation proposed fewer, smaller sites for new development, the number of comments submitted in favour of preserving the area around the Church and on the approach to the village outweighed this recommendation. Comments also reflected concerns about flooding in the area to the south of the village of Brimfield, and associated concerns about the potential for new building in this location to exacerbate flooding problems for new housing, as well as existing properties in this area and further down within the village.
- 6.1.14 The original and additional sites were reviewed by the Development Group in the light of these comments made by residents. The decision was then made by the Development Group to further consult with residents on revised housing options, therefore giving local residents the chance of voting on their preferred options within a timescale of 1 month. The results of the options consultation were analysed by the Parish Council's internal auditor. They were subsequently shared with the Development Group members and residents, as well as being placed on the website and noticeboards.
- 6.1.15 The housing sites options consultation form is provided in Appendix VI. Copies of the form were delivered to all households in Brimfield in July 2014 and residents were invited to submit their preferences and comments. Options presented for consultation were:

OPTION 1 - Site 7 Paddocks Orchard, Tenbury Road (Suggested development of 15 properties by landowner) potential up to 40 houses.

Description

Open countryside. Greenfield. Agricultural land. Evidence of a past orchard. Flat land with road frontage. Access to Tenbury Road or lane to east. Boundary Hedges.

OPTION 2 - Sites 8, 9, 10, 11,

(Suggested development of 14 properties in total by landowner) potential 15 houses Description

Site 8 Land between church and village

Open Countryside. Greenfield. Accessed from main road. Generally flat. Hedgerows located to front of site.

Site 9 Land between main road and Church Road

Adjacent to settlement boundary. Greenfield. Backland site to rear of main road and Church Road. No access identified. Indicated for Affordable Housing. Open aspect flat site.

Site 10 Adjacent Yew Tree Cottage to Church Drive. Adjacent to A49

Adjacent to settlement boundary. Greenfield. Site at junction of A49 and main road. Significant noise issues from A49. Mature trees on site. Significant constraints.

Site 11 Land adjacent to Church Road

Adjacent to settlement boundary. Greenfield. Site adjacent to settlement boundary. Ribbon development.

OPTION 3 – Sites 4 and 5

(No indication of numbers of properties given by either landowner) potential 10 houses Description

Site 4 Land to rear of Oldfield House, Wyson

Open Countryside. Greenfield. Land to the rear of existing dwellings between Wyson Lane and Wyson Avenue. Agricultural use - paddock. Backland development. Boundary Hedges. Site 5 Land to rear of Frome Bungalow

Open Countryside. Greenfield. Land currently in agricultural use. Trees and hedgerows to the boundary. Open aspect.

6.1.16 The list of comments received during the Options Consultation is provided in Appendix VI. Overall 102 comments forms were returned and the results were:

Option 1 – 221 points (49.44%) Option 2 – 121 points (27.07%) Option 3 – 105 points (23.49%).

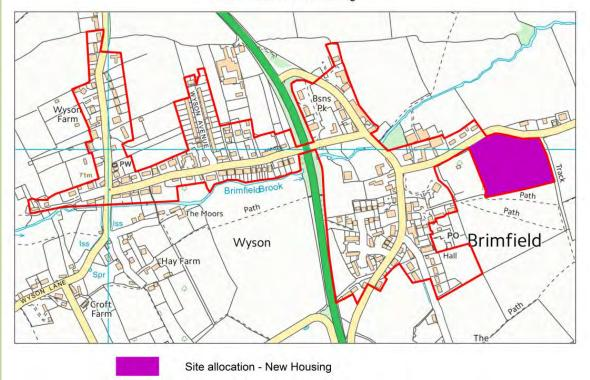
- 6.1.17 The results clearly showed that Option 1 was the preferred location for new housing development ie Site 7 Paddocks Orchard, Tenbury Road. It appeared from comments submitted during the options consultation process in July 2014 that Site 7 was preferred due to ease of access via the road into and out of the village, and on to surrounding main roads, the A456 and A49. It was also considered likely to cause least disruption / congestion for the village. This area is not prone to flooding and is considered to be still within walking distance to local facilities. A footpath exists from behind The Roebuck public house towards the site which could be extended. New development in this location would help to improve connectivity.
- 6.1.18 The Development Group's recommendation was to take this site forward in the Neighbourhood Development Plan, and to include a criteria based policy for any further housing proposals which may come forward over the plan period and this is provided in Policy BLH1 above. Therefore the proposed site for new housing reflects the majority view of the local community.

POLICY BLH2 - NEW HOUSING DEVELOPMENT

SITE ALLOCATION - NEW HOUSING DEVELOPMENT SITE AT PADDOCKS ORCHARD, TENBURY ROAD

THE SITE IDENTIFIED ON MAP 6 BELOW IS ALLOCATED FOR NEW HOUSING DEVELOPMENT. THE TOTAL AREA OF THE SITE IS 1.6 HECTARES. DEVELOPMENT WILL BE ACCEPTABLE UP TO A MAXIMUM OF 20 PROPERTIES ON AN APPROPRIATE PART OF THE SITE, PROVIDED AT A MAXIMUM DENSITY OF 25 DWELLINGS PER HECTARE.





Site allocation New Housing

OTHER NEW HOUSING DEVELOPMENT IN THE GROUP PARISH

PLANNING APPLICATIONS FOR ADDITIONAL NEW HOUSING DEVELOPMENT OF AT LEAST 38 NEW DWELLINGS IN BRIMFIELD AND LITTLE HEREFORD OVERALL WILL BE SUPPORTED, SUBJECT TO OTHER POLICIES IN THE BRIMFIELD AND LITTLE HEREFORD NEIGHBOURHOOD PLAN, AND POLICIES IN THE HEREFORDSHIRE UDP AND EMERGING LOCAL PLAN CORE STRATEGY. THE PRIMARY FOCUS FOR NEW HOUSING IN THE PARISH WILL BE BRIMFIELD.

PHASING

NEW HOUSING WILL BE PROVIDED IN A PHASED MANNER ACROSS THE GROUP PARISH OVER THE PLAN PERIOD (UP TO 2031) TO AVOID OVER PROVISION AT THE BEGINNING OF THE PLAN PERIOD AND TO MEET FUTURE DEMAND. FROM 2011 TO 2025 AT LEAST 30 NEW DWELLINGS SHOULD BE PROVIDED, AND FROM 2026 TO 2031 AT LEAST 28 UNITS SHOULD BE PROVIDED, TAKING INTO ACCOUNT EXISTING COMMITMENTS.

- 6.1.19 Little Hereford is listed in Fig 4.21 of the emerging Local Plan Core Strategy as a settlement where proportionate housing is appropriate. For the purposes of the Neighbourhood Plan Little Hereford is considered to extend from the Ledwych Brook in the north to Upton in the south and from the Ledwych Brook/River Teme at its border with Burford in Shropshire in the east to the River Teme at its border with Woofferton in the west.
- 6.1.20 In relation to these smaller settlements proposals will be expected to demonstrate particular attention to the form, layout, character and setting of the site and its location in that settlement and/or they result in development that contributes to or is essential to the social well-being of the settlement concerned.
- 6.1.21 The Local Affordable Housing Needs Survey for Brimfield and Little Hereford Group Parish⁶ was undertaken in 2012. Questionnaires were mailed out to a total of 352 households all households in the Parish of Brimfield and Little Hereford who were requested to return them if they foresaw a need for affordable housing in the next three years. A total of 12 questionnaires were returned containing information about households that wished to move into affordable accommodation within the next three years.
- The survey found **9 households** that would need affordable accommodation within Brimfield Parish in the next 3 years 8 one-bed and 1 two-bed dwellings.
- There is one further household that may have an affordable need, but there is insufficient evidence to place them into this category with confidence
- 1 household was excluded from the reported total, as they were not considered to be eligible for affordable accommodation.
- 1 household *did not* state that they wish to move to another home within the Parish.
- 6.1.22 To date, none of the housing need identified above has been met through new developments.
- 6.1.23 The Parish Plan identified that a quarter of the population of Brimfield is of pensionable age and that there is a need or demand for some households to downsize to a smaller property within the local area.
- 6.1.24 A Study of the Housing and Support Needs of Older People in Herefordshire, 2012, Peter Fletcher Assocs and Arc4⁷ identified that there is a need to re-balance the general needs housing market across Herefordshire to ensure an adequate supply and wider housing choice for the ageing population. This should be undertaken by developing non-specialist general needs two and three bedroom houses, flats and bungalows for rent and sale that meet lifetime homes standards, across all areas of the county in line with the LHMA and the Local Housing Requirements Study (these will be of equal benefit to older people, people or families with

⁶ The Local Affordable Housing Needs Survey for Brimfield Parish, Herefordshire Council Research Team, Nov 2012

⁷ https://www.herefordshire.gov.uk/media/1740855/Housing older people study final report.pdf

disabilities and young families) and encouraging mixed developments to balance the market, meet the needs of older people and create genuine lifetime communities.

6.1.25 The Parish Council would like to ensure that new developments incorporate a mix of properties in terms of size and tenure in order to meet the changing needs of residents, and particularly the needs of younger and older people.

POLICY BLH3 - HOUSING TO MEET LOCAL NEEDS

RESIDENTIAL DEVELOPMENT OF AT LEAST 58 UNITS WILL BE SUPPORTED ON ONE OR MORE SITES OVER THE PLAN PERIOD, SUBJECT TO POLICIES BLH 1 AND BLH2 ABOVE, AND POLICY RA2 IN HEREFORDSHIRE'S CORE STRATEGY, WHERE IT COMPRISES ONE OR A COMBINATION OF THE FOLLOWING TYPES:

- 1. AFFORDABLE HOUSING FOR RENTAL OR SHARED OWNERSHIP BY THOSE WITH A LOCAL CONNECTION (AS DEFINED IN HEREFORDSHIRE COUNCIL'S LOCAL CONNECTION POLICY SEE NOTE BELOW)⁸;
- 2. PROPERTIES PREFERABLY SHOULD BE ONE OR TWO BEDROOMED TO MEET THE NEEDS OF FIRST TIME BUYERS AND SMALL FAMILIES, BUT HAVE NO MORE THAN A MAXIMUM OF THREE BEDROOMS;
- **3.** PROPERTIES DESIGNED TO BE SUITABLE FOR THE ELDERLY (LIFETIME HOMES STANDARD)⁹, WHICH ARE LOCATED CLOSE TO KEY FACILITIES.

ALL PROPOSALS FOR NEW HOUSING WILL BE REQUIRED TO BE SUPPORTED BY AN UP TO DATE LOCAL NEEDS SURVEY TO BE PROVIDED BY THE DEVELOPER.

Note - **Local connection** means a person within the household has a connection to a locality or parish. Generally speaking, this can be someone who has lived in an area for a period of time, or is working, usually 16 hours or more, in the area where the properties are located. It is also possible to have a local connection if a family member has a proven need to give or receive support from family members. This can be personal or physical care to enable the person to live independently within the community (Herefordshire Council <u>https://www.herefordshire.gov.uk/housing/advice/definition-of-affordable-housing</u>).

POLICY BLH4 - ENSURING AN APPROPRIATE RANGE OF TENURES, TYPES AND SIZES OF HOUSES

ALL PROPOSALS FOR NEW HOUSING DEVELOPMENT WILL HAVE TO DEMONSTRATE HOW THEY CONTRIBUTE TO MAINTAINING A MIX OF TENURES, TYPES AND SIZE OF DWELLING IN THE PARISH.

⁸ <u>https://www.herefordshire.gov.uk/housing/advice/definition-of-affordable-housing</u>

⁹ <u>http://www.lifetimehomes.org.uk/</u>

ON SITES OF ONE AND TWO DWELLINGS THE CONTRIBUTION SUCH SITES MAKE TO HOUSING VARIETY AND MIX WILL BE MONITORED OVER TIME. PROPOSALS THAT COULD CUMULATIVELY LEAD OVER TIME TO AN OVER PROVISION OF ONE TENURE, TYPE OR SIZE OF DWELLING WILL NOT BE PERMITTED.

ON SITES OF THREE OR MORE DWELLINGS A MIX OF TENURES, TYPES AND SIZES MUST BE PROVIDED.

WHERE A DEVELOPMENT COMPRISES 11 OR MORE DWELLINGS AND WHERE THE COMBINED FLOOR SPACE EXCEEDS 1,000 SQ M ON ONE SITE, AN ELEMENT OF AFFORDABLE HOUSING WILL BE REQUIRED, AND THIS WILL BE NEGOTIATED ON A SITE BY SITE BASIS.

AFFORDABLE HOUSING MUST BE PROVIDED ON SITE AND INTEGRATED WITH MARKET HOUSING ACROSS THE SITE. DEVELOPMENT THAT LEADS TO CONCENTRATIONS OF SINGLE TYPES AND TENURES OF HOMES IN SEPARATE GROUPS ON A SITE WILL NOT BE PERMITTED.

6.1.26 Little Hereford is characterised by a dispersed settlement pattern of farmsteads, small hamlets and individual rural cottages and properties. New development proposals will be required to demonstrate particular attention to the form, layout, character and setting of the site and its location within the wider settlement. Small scale development will be appropriate to the rural setting of Little Hereford.

POLICY BLH5 - CRITERIA FOR NEW HOUSING SITES IN LITTLE HEREFORD

ALL PROPOSED SITES FOR NEW HOUSING DEVELOPMENT IN LITTLE HEREFORD WILL BE REQUIRED TO MEET THE FOLLOWING CRITERIA :

- 1. THE PROPOSED SITE MUST BE APPROPRIATE TO THE SIZE AND CHARACTER OF THE SETTLEMENT WITHIN WHICH IT IS LOCATED.
- 2. THE PROPOSED SITE MUST BE WITHIN OR ADJACENT TO AN EXISTING SETTLEMENT, AND NOT AN ISOLATED SITE.
- 3. THE SCALE OF ANY PROPOSED DEVELOPMENT MUST NOT:
 - A. ADVERSELY AFFECT THE NEIGHBOURS' ENJOYMENT OF THEIR HOMES AND GARDENS;
 - B. HAVE A DETRIMENTAL IMPACT ON THE OPENNESS OF THE COUNTRYSIDE;

C. INCREASE SIGNIFICANTLY THE SCALE OR SIZE OF POPULATION OF THE SURROUNDING AREA OR ADJACENT SETTLEMENT AND ITS IMPACT ON LOCAL SERVICES.

The above Neighbourhood Plan Policies support the following Neighbourhood Plan Objectives:

Neighbourhood Plan Objectives

Objective 1 To identify a site (or sites) for small scale housing developments, providing for 58 new homes overall. These homes will be in keeping in both scale and demands of two rural parishes up to 2031, while ensuring that new housing is appropriate in terms of suitability, quantity, phasing, siting and design and having due regard to flooding and water management.

Objective 2 To identify an up to date and appropriate settlement boundary around Brimfield village to ensure that any proposed new development is properly integrated into the existing village envelope and has good access to local services and facilities.

The above Neighbourhood Plan Policies are supported by the following Herefordshire local planning policies:

Adopted Herefordshire Unitary Development Plan 2007 Saved Policies

S1 – Sustainable development
S7 – Built and natural heritage
DR1 – Design
H4 - Main villages: settlement boundaries
H7 – Housing in the countryside outside settlements
H9 – Affordable housing
H10 – Rural exception housing
H13 – Sustainable residential design
Herefordshire Local Plan – Core Strategy 2011-2031 Submission Publication Version Spring 2014
SS1 Presumption in favour of sustainable development
RA1 Rural Housing Strategy
RA2 Housing in settlements outside Hereford and the market towns
RA3 Herefordshire's countryside
H2 Rural exception sites

6.2 Community Assets



Brimfield Village Shop at the Roebuck

- 6.2.1 Brimfield and Little Hereford Group Parish has a limited number of community facilities which are highly valued by local residents. These include:
 - The Churches of St Mary Magdalene and St Michael
 - Wyson Methodist Chapel
 - The Village Halls in Brimfield and Little Hereford
 - Brimfield and Little Hereford Sports Club
 - The Roebuck Inn
 - The Roebuck Shop
 - Temeside Inn
 - Brimfield Post Office

Right to Bid

- 6.2.2 The Community Right to Bid came into force on 21st September 2011, through the Localism Act 2011 (Part 5 Chapter 3).
- 6.2.3 The purpose of the Community Right to Bid is to give local communities a right to identify a building or land that is considered to be of value to their social wellbeing (an asset of

community value) and gives them an equal opportunity to make a bid to buy the property on the open market if the owner decides to sell.

- 6.2.4 Only eligible community groups, local town and parish councils, local neighbourhood planning forums, voluntary organisations and charities can nominate a building or land to be placed on the list. Buildings and land nominated by the community are considered by the local authority, before a decision is made on whether or not the asset meets the eligibility criteria and should be placed on the list of assets of community value. For a building/land to be eligible its current main use must further the social interests or social wellbeing of the local community and it must be realistic to think that such a use can continue, or a use in the recent past must have furthered the social interests or social wellbeing of the local community and it must be realistic to think it could be brought back into such use within the next five years. Examples of assets that would be eligible include:
- Community centres
- Libraries
- Leisure centres
- The last pub or shop in an area
- Post offices
- Theatres
- Museums.
- 6.2.5 It should be noted that the Right to Bid only becomes effective should the owner wish to sell the property in the future. Registering a Right to Bid means that the owner will have to give the Parish Council, or community group, a six month period in which to consider the purchase of the site and prepare a bid. The owner is not obliged to accept the community's bid. A village meeting and open event took place in June 2014 concerning Community Right to Bid and informing residents of future possibilities. Leaflets were provided. This centred on ensuring The Roebuck public house remained open in the village.
- 6.2.6 The Parish Council will prepare a list of properties and areas of land to be identified as assets of community value for possible Right to Bid activity (under the Localism Act 2011). This is considered to be a useful tool and the Parish Council will work to register as Right to Bid on suitable properties and facilities. The assets which have been suggested through public consultation and which are under consideration include the following:
 - Brimfield and Little Hereford Sports Club
 - The Roebuck Inn
 - The Roebuck Shop
 - Temeside Inn
 - Brimfield Post Office.

POLICY BLH6 - PROTECTION OF COMMUNITY FACILITIES

LOCAL COMMUNITY FACILITIES SUCH AS VILLAGE HALLS, SPORTS FACILITIES AND RELIGIOUS BUILDINGS WILL BE PROTECTED AS COMMUNITY ASSETS. THERE WILL BE A PRESUMPTION IN FAVOUR OF THE RE-USE OF SUCH FACILITIES FOR COMMUNITY AND RECREATION TYPE USES.

THE PARISH COUNCIL WILL NOT PERMIT THE CHANGE OF USE OF EXISTING FACILITIES TO OTHER USES UNLESS THE FOLLOWING CAN BE DEMONSTRATED:

- A. THE PROPOSAL INCLUDES ALTERNATIVE PROVISION, ON A SITE WITHIN THE LOCALITY, OF EQUIVALENT OR ENHANCED FACILITIES. SUCH SITES MUST BE ACCESSIBLE BY PUBLIC TRANSPORT, WALKING AND CYCLING AND HAVE ADEQUATE CAR PARKING; OR
- B. THERE IS NO LONGER A NEED FOR THE FACILITY, AND THIS CAN BE DEMONSTRATED TO THE SATISFACTION OF THE PARISH COUNCIL.

The above Neighbourhood Plan Policies support the following Neighbourhood Plan Objectives:

Neighbourhood Plan Objectives

Objective 5: To protect areas of open space, historic value, and environmental significance throughout both villages.

Objective 6: To work together and support the local community to protect local community facilities and identify assets for possible Community Right to Buy initiatives.

The above Neighbourhood Plan Policies are supported by the following Herefordshire local planning policies:

Adopted Herefordshire Unitary Development Plan 2007 Saved Policies

S11 Community facilities and services

Herefordshire Local Plan – Core Strategy 2011-2031 Submission Publication Version Spring 2014

SS1 Presumption in favour of sustainable development SC1 Social and community facilities OS3 Loss of open space, sports and recreation facilities

6.3 High Quality Design



Foundry Cottages, Brimfield

Built Heritage and New Buildings

- 6.3.1 Brimfield and Little Hereford have a distinctive rural character with many built and natural environment heritage assets. The Group Parish has 12 Listed Buildings in Brimfield and 11 Listed Buildings in Little Hereford, including Grade II* buildings Nun Upton, Bleathwood Manor, Upton Court and the 2 Churches of St Michael and St Mary Magdalene. There are also the remains of a fortified castle on land to the south and east of Little Hereford Church (11th century) incorporating a motte and bailey from the 12th century.
- 6.3.2 A 'locally listed building' is a building, structure or feature which, whilst not listed by the Secretary of State for its national importance, is felt by the local authority to be of local importance due to its architectural, historical or environmental significance. Buildings are added to the local list in recognition of their value as irreplaceable historic assets which contribute to the quality of the local environment by enhancing the street scene and sustaining a sense of distinctiveness. Groups of buildings that contribute significantly to the appearance of a street are also eligible for inclusion on the local list. The purpose of the local list is to ensure that care is taken over decisions affecting the future of these buildings, and that their special status is taken fully into account. Alterations should respect the particular character and interest of the building, and any works carried out should use appropriate materials and retain any features of architectural or historic interest.
- 6.3.3 Currently, local listing is supported by the National Planning Policy Framework (NPPF) in particular, paragraphs 126 to 131. The NPPF defines heritage assets as including designated

heritage assets and assets identified by local planning authority (including local listing). Locally-listing a building or structure does not change or bring additional consent requirements over and above those required for planning permission and would not result in any additional legal requirements for property owners. It is intended however, to play an important role in helping to influence planning decisions. English Heritage produced a best practice guide in May 2012¹⁰ which includes a suggested criterion for assessing the suitability of buildings being added to a list and suggests methods of consultation.

- 6.3.4 The Parish Council is working to compile a list of local built heritage assets in partnership with local residents and Herefordshire Council for protection. Potential non-designated heritage assets which have been identified so far include the following:
 - Station House, Little Hereford Former railway station and platform
 - School House and Former School, Bryhampton Lane, and land to west of School House, Little Hereford
 - Millennium Stone at the edge of the road in front of Little Hereford Village Hall (stone quarried from Clee Hill)
 - Huck's Barn, an old hop kiln by Mistletoe Bow, Little Hereford
 - The aqueduct on the old canal site on the way to Ashford Bowdler
 - Pritchett Almshouses in Brimfield
 - Site of an old village on land surrounding St Mary Magdalene Church at Little Hereford
 - Manor Farm.

POLICY BLH7- LOCAL HERITAGE LIST

ONCE THE LOCAL HERITAGE LIST FOR BRIMFIELD AND LITTLE HEREFORD HAS BEEN ADOPTED BY HEREFORDSHIRE COUNTY COUNCIL, PROPOSALS REQUIRING CONSENT WHICH AFFECT A BUILDING OR STRUCTURE ON THE LOCAL HERITAGE LIST MUST DEMONSTRATE HOW THEY PROTECT OR ENHANCE THE HERITAGE ASSET.

THE RENOVATION OR ALTERATION OF BUILDINGS OR STRUCTURES IDENTIFIED ON THE LOCAL HERITAGE LIST MUST BE DESIGNED SENSITIVELY, AND WITH CAREFUL REGARD TO THE HERITAGE ASSET'S HISTORICAL AND ARCHITECTURAL INTEREST AND SETTING.

LOSS OF NON-DESIGNATED HERITAGE ASSETS (LOCALLY LISTED BUILDINGS) WILL BE RESISTED.

6.3.5 The Parish Council is concerned that materials used in developments should be in keeping with the existing village buildings. Where possible materials should include traditional brick colours such as dark red or brown brick for elevations, welsh slate or clay tiles for roofs, wooden doors and window frames and timber frames. Reclaimed materials should be used

¹⁰ <u>http://www.english-heritage.org.uk/publications/good-practice-local-heritage-listing/local-listing-guide.pdf</u>

where possible. Extensions should be small in scale and subordinate in scale to the original building.

- 6.3.6 Secured by Design is a flagship initiative of the Association of Chief Police Officers (ACPO). Its objective is the designing out of crime and anti-social behaviour during the planning process. The implementation of Secured by Design principles in the design and build process has led to significant and sustainable reductions in crime in areas across the UK. Through better planning the wellbeing of residents, occupiers and visitors to development is improved.
- 6.3.7 There is a need to ensure that new development in the Parish is of a high quality design which enhances and is in keeping with the existing traditional rural character.

POLICY BLH8 - BUILDING DESIGN PRINCIPLES

ALL NEW DEVELOPMENT PROPOSALS WILL BE REQUIRED TO DEMONSTRATE HOW THEY HAVE TAKEN ACCOUNT OF THE FOLLOWING:

- 1. NEW DEVELOPMENT MUST ENHANCE AND REINFORCE THE LOCAL DISTINCTIVENESS OF THE AREA AND PROPOSALS MUST SHOW CLEARLY HOW THE GENERAL CHARACTER, SCALE, MASS, AND LAYOUT OF THE SITE, BUILDING OR EXTENSION FITS IN WITH THE "GRAIN" OF THE SURROUNDING AREA WITHIN DESIGN AND ACCESS STATEMENTS.
- 2. NEW DEVELOPMENT MUST BE OF A SCALE, MASS AND BUILT FORM WHICH RESPONDS TO THE CHARACTERISTICS OF THE SITE AND ITS SURROUNDINGS. CARE MUST BE TAKEN TO ENSURE THAT BUILDING(S) HEIGHT, SCALE, AND FORM, INCLUDING THE ROOFLINE, DO NOT DISRUPT THE VISUAL AMENITIES OF THE STREET SCENE AND IMPACT ON ANY SIGNIFICANT WIDER LANDSCAPE VIEWS. PROPOSALS MUST NOT FEATURE DESIGNS SPECIFIC TO A GENERIC SCHEME AND MUST DISPLAY HOW THEY TAKE ACCOUNT OF THE LOCALLY DISTINCTIVE CHARACTER OF THE AREA IN WHICH THEY ARE TO BE SITED WITHIN DESIGN AND ACCESS STATEMENTS.
- 3. EXTENSIONS MUST BE SMALL IN SCALE AND SUBORDINATE IN SCALE TO THE ORIGINAL BUILDING.
- 4. NEW BUILDINGS MUST FOLLOW A CONSISTENT DESIGN APPROACH IN THE USE OF MATERIALS, FENESTRATION AND THE ROOFLINE TO THE BUILDING. MATERIALS MUST BE CHOSEN TO COMPLEMENT THE DESIGN OF A DEVELOPMENT AND ADD TO THE QUALITY OR CHARACTER OF THE SURROUNDING ENVIRONMENT. WHERE POSSIBLE MATERIALS MUST INCLUDE TRADITIONAL BRICK COLOURS SUCH AS DARK RED OR BROWN BRICK FOR ELEVATIONS, WELSH SLATE OR CLAY TILES FOR ROOFS, WOODEN DOORS AND WINDOW FRAMES AND TIMBER FRAMES. RECLAIMED MATERIALS MUST BE USED WHERE POSSIBLE.
- 5. REDEVELOPMENT, ALTERATION OR EXTENSION OF HISTORIC FARMSTEADS AND AGRICULTURAL BUILDINGS WITHIN THE PARISH MUST BE SENSITIVE TO THEIR DISTINCTIVE CHARACTER, MATERIALS AND FORM. DUE REFERENCE AND CONSIDERATION MUST BE MADE TO THE HEREFORDSHIRE FARMSTEAD ASSESSMENT FRAMEWORK¹¹.

¹¹ <u>http://www.english-heritage.org.uk/publications/wm-county-summaries/569611/</u>

- 6. PROPOSALS MUST MINIMISE THE IMPACT ON GENERAL AMENITY AND GIVE CAREFUL CONSIDERATION TO NOISE, ODOUR AND LIGHT. WHERE PROPOSALS REQUIRE PLANNING CONSENT LIGHT POLLUTION MUST BE MINIMISED, AND SECURITY LIGHTING MUST BE APPROPRIATE, UNOBTRUSIVE AND ENERGY EFFICIENT.
- 7. DEVELOPERS WILL BE REQUIRED TO DEMONSTRATE INCLUSION OF DESIGN PRINCIPLES SET OUT IN SECURED BY DESIGN¹²

Landscape Character



View towards the old station house, and across the old railway track, Little Hereford

6.3.8 The Group Parish is set within a high quality rural landscape defined as National Character Area 100 Herefordshire Lowlands¹³. Key characteristics of the Herefordshire Lowlands include:

¹² <u>http://www.securedbydesign.com/</u>

¹³ <u>http://publications.naturalengland.org.uk/publication/4827527503675392?category=587130</u>

- Gently undulating landscape with localised steep-sided hills in the centre and wide agricultural flood plains.
- Much of the area is underlain by Old Red Sandstone, with localised deposits of alluvium and glacial drift. There is also a small area of Silurian limestone and siltstone at Shucknall Hill.
 Fertile soils support intensive mixed agriculture, especially on the better drained glacial river terraces.
- Wide, meandering river valleys drain the area, including the Wye, a major ecological and recreational asset, and the Lugg, and the valleys of the rivers Frome and Arrow also offer rich habitats.
- Pasture with occasional wet meadows and permanent grassland along the rivers. Low hedgerows with sparse tree cover. Arable cultivation on lower-lying land.
- Localised traditional and bush orchards and occasional hop fields planted with windbreaks.
- Several historic parklands include Humphry Repton's landscape improvements at Garnons and Hampton Court, Capability Brown's landscape at Berrington Hall, Uvedale Price's Foxley and numerous medieval parks, many with important ancient and veteran trees.
- Timber-framed (black-and-white) buildings are characteristic with stone and red brick also used frequently as building materials.
- Dispersed rural settlement pattern throughout with scattered villages, hamlets, farmsteads and clustered settlements around commons.
- Historic market towns of Hereford and Leominster are the principal settlements.
- Tranquil and relatively undisturbed by major infrastructure aside from a few crossing A roads between Hereford, Hay-on-Wye and Leominster.



Brimfield Common

Statements of Environmental Opportunity for the Herefordshire Lowlands include:

SEO 2: Protect and enhance the natural and historic environment, integrating new development through the use of green infrastructure principles informed by existing heritage, geodiversity and biodiversity assets. Protect the agrarian character of the area by making the most of versatile and

fertile soils to produce food while integrating semi-natural features and protecting above- and below-ground heritage assets and geological assets and reinforcing the strong sense of character.

For example, by:

■ Planning and delivering high-quality green infrastructure, informed by the Herefordshire Green Infrastructure Strategy, linking settlements and creating ecological and recreational networks; and maximising opportunities for people to have a high-quality experience of nature and heritage in both the urban areas and wider countryside.

• Conserving and protecting the integrity and fabric of historic buildings and their surrounding landscapes, particularly where new uses are being considered, and encouraging the use of appropriate styles and sustainable locally distinctive materials throughout the NCA.

■ Protecting the area's historical and contemporary rural nature, lack of intrusion and sense of tranquillity while supporting a working landscape that provides essential food, homes and recreational opportunities; and planning for reduced-carbon affordable housing that enhances landscape character and biodiversity, using local materials and built to high ecological standards.

■ Conserving, managing and creating new orchards, conserving old fruit varieties, and developing the market for locally grown fruit and awareness of this as a local quality produce.

■ Conserving, enhancing and making accessible the network of geological sites, where appropriate, to help to improve the understanding of the role that geodiversity plays, in particular its connection with biodiversity, landscape character, and industrial and cultural heritage.

6.3.9 Natural heritage assets in the Group Parish identified in the Strategic Environmental Assessment Initial Screening for Nature Conservation Landscape and Heritage Features undertaken by Herefordshire Council include 7 areas of ancient woodland (Ingham Coppice (border); Bleathwood Coppice; Deadnal Coppice; Gravel Croft Coppice (border); Upton Court Wood; Park Wood (border); Bathurst Coppice (border)) and 11 Special Wildlife Sites (SWS), including Woodlands adjoining Ledwych; Land at Temple Farm; Land at Temple Meadow; River Teme; Land at The Grove; Woodland near Upton Hill; Land adjacent to Upton Brook; Land at Blakes Bridge; Pulpits Fingers; Brimfield Common; and The Brooches and adjoining Woodlands (border). These are shown on Map 2 above and Map 9 below. In addition Wyson Common is wild and remote and of significant ecological value. The Common includes an alder carr which is a locally rare habitat.



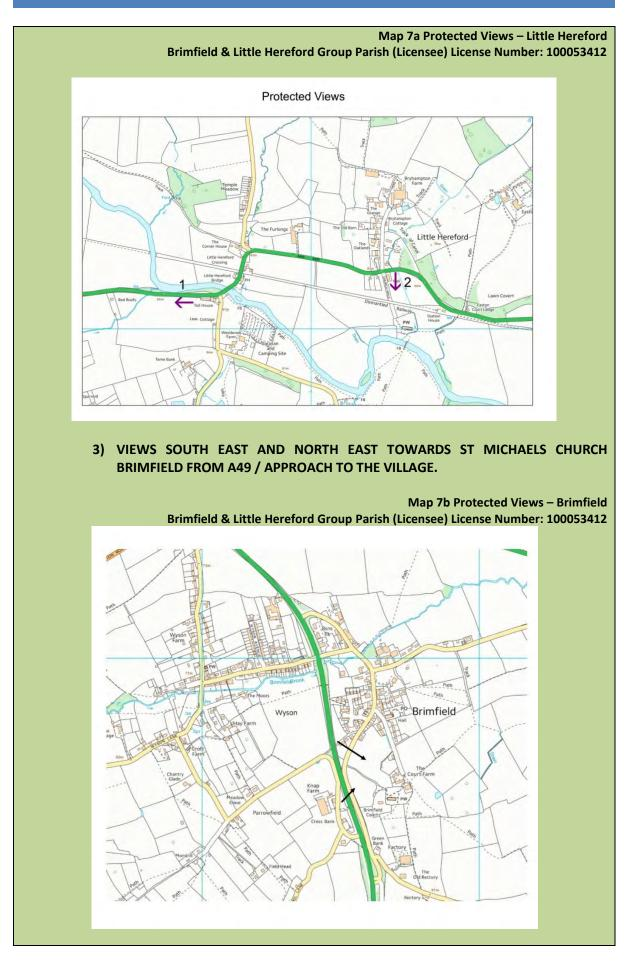
Church drive up to Brimfield Church

- 6.3.10 In addition to the natural heritage assets identified in the Strategic Environmental Assessment work undertaken by Herefordshire Council, the Parish Council has identified several natural environmental heritage assets in the Parish which should be protected. These include:
 - Little Hereford Jubilee Oak, rear of Little Hereford Village Hall
 - Brimfield Jubilee Oak, opposite the Church on A49 roadside verge
 - Pulpit Oak, off Field Lane opposite Field farm, Little Hereford
 - Land surrounding Little Hereford Church
 - The bridleway at Bleathwood between Little Hereford and Greete and tall oaks adjacent to and above the bridleway
 - The old canal walk and nature area past Easton Court, Little Hereford towards Newnham Bridge
 - The large oak tree on the edge of the field adjacent to properties on Church Lane.
- 6.3.11 The trees identified above are not currently protected by Tree Preservation Orders (TPOs) but the Parish Council will work with Herefordshire Council to encourage protection of these locally significant natural heritage assets. Overall the Parish Council would like to see features of local landscape interest protected and enhanced and for new development to be designed to incorporate features of local landscape significance and interest.

POLICY BLH9 - LANDSCAPE DESIGN PRINCIPLES

ALL NEW DEVELOPMENT PROPOSALS WILL BE REQUIRED TO DEMONSTRATE CONSIDERATION OF THE FOLLOWING LANDSCAPE DESIGN PRINCIPLES:

- 1. THE FOLLOWING VIEWS ARE PROTECTED. DEVELOPMENT WHICH OBSCURES THESE VIEWS WILL NOT BE ACCEPTABLE. THE PROTECTED VIEWS ARE SHOWN ON MAPS 7a and 7b PROTECTED VIEWS BELOW. THEY ARE:
 - 1) VIEW WEST FROM A456 BETWEEN LITTLE HEREFORD AND BRIMFIELD
 - 2) VIEW SOUTH TOWARDS LITTLE HEREFORD CHURCH AND SURROUNDING LAND FROM A456



- 2. DEVELOPMENT PROPOSALS MUST SEEK TO PRESERVE OR ENHANCE THE CHARACTER OF THE VILLAGE AND RURAL SETTLEMENTS. THE DEMOLITION OF BUILDINGS AND STRUCTURES THAT CONTRIBUTE TO THE CHARACTER AND APPEARANCE OF THESE AREAS INCLUDING THOSE IDENTIFIED IN THE PROPOSED LOCAL HERITAGE LIST WILL BE RESISTED.
- 3. LOCAL HABITATS AND WILDLIFE MUST BE PRESERVED AND ENHANCED.
- 4. MATURE AND ESTABLISHED TREES MUST BE PROTECTED AND INCORPORATED INTO LANDSCAPING SCHEMES WHEREVER POSSIBLE. THE PLANTING OF LOCAL SPECIES WILL BE ENCOURAGED. SPECIES MUST BE APPROPRIATE TO THE LOCATION AND SETTING IN TERMS OF TYPE, HEIGHT, DENSITY AND THE NEED FOR ON-GOING MANAGEMENT. WHEN CONSTRUCTING BOUNDARIES NATIVE TREE SPECIES MUST BE USED. EXISTING HEDGEROWS MUST BE RETAINED AND THE ESTABLISHMENT OF NEW NATIVE HEDGES IS ENCOURAGED.
- 5. NEW DEVELOPMENT MUST TAKE ACCOUNT OF KNOWN SURFACE AND SUB-SURFACE ARCHAEOLOGY, AND ENSURE UNKNOWN AND POTENTIALLY SIGNIFICANT DEPOSITS ARE IDENTIFIED AND APPROPRIATELY CONSIDERED DURING DEVELOPMENT. LACK OF CURRENT EVIDENCE OF SUB-SURFACE ARCHAEOLOGY MUST NOT BE TAKEN AS PROOF OF ABSENCE.
- 6. ALL NEW DEVELOPMENT MUST INCORPORATE SUSTAINABLE URBAN DRAINAGE SYSTEMS (SUDS) WHICH ARE FULLY COMPLIANT WITH THE MOST RECENTLY ADOPTED NATIONAL AND LOCAL STANDARDS.

Photographs of Protected Views





2 View towards Little Hereford Church and Surrounding Land from A456.



3. View towards Brimfield Church



6.3.12 The NPPF allows communities to protect significant local green space:

76. Local communities through local and neighbourhood plans should be able to identify for special protection green areas of particular importance to them. By designating land as Local Green Space local communities will be able to rule out new development other than in very special circumstances. Identifying land as Local Green Space should therefore be consistent

with the local planning of sustainable development and complement investment in sufficient homes, jobs and other essential services. Local Green Spaces should only be designated when a plan is prepared or reviewed, and be capable of enduring beyond the end of the plan period.

77. The Local Green Space designation will not be appropriate for most green areas or open space. The designation should only be used:

• where the green space is in reasonably close proximity to the community it serves;

• where the green area is demonstrably special to a local community and holds a particular local significance, for example because of its beauty, historic significance, recreational value (including as a playing field), tranquillity or richness of its wildlife; and

•where the green area concerned is local in character and is not an extensive tract of land.

78. Local policy for managing development within a Local Green Space should be consistent with policy for Green Belts.

6.3.13 The Parish Council supports the identification of several green spaces within Brimfield and Little Hereford for protection as Local Green Spaces. All landowners were written to and invited to comment on the proposals for local greenspace protection of their land and any comments received were taken into consideration. The justification for including these spaces is provided in Tables 1 and 2 below:

Name of Site	Distance from local community	Special Qualities / Local Significance
 Area of land at top of Wyson Avenue, Brimfield 	Located within an affordable housing development	Particular local significance due to its recreational value for residents and the local community for events.
 St Michael's Gate amenity area, Brimfield 	Located within a housing development, in centre of village	Use of area for recreation by residents of St Michaels Gate

Table 1 Local Greenspace – NPPF Criteria - Brimfield

Table 2 Local Greenspace – NPPF Criteria – Little Hereford

Name of Site	Distance from local community	Special Qualities / Local Significance
1. Land at Middleton	Grid ref 354790/269920 In the heart of Little	Particular local significance due to a newly planted area of trees for future preservation Both beautiful and tranguil.
	Hereford.	



THE FOLLOWING SITES ARE ALLOCATED AS LOCAL GREENSPACE UNDER PARAGRAPHS 76 AND 77 OF THE NATIONAL PLANNING POLICY FRAMEWORK:

BRIMFIELD

- 1. AREA OF LAND AT TOP OF WYSON AVENUE, BRIMFIELD
- 2. ST MICHAEL'S GATE AMENITY AREA, BRIMFIELD

LITTLE HEREFORD

1. LAND AT MIDDLETON

Map 8b Local Greenspace in Little Hereford Brimfield & Little Hereford Group Parish (Licensee) License Number: 100053412 Protected Greenspace - Little Hereford York Cottage The Larches Drain Bleathwoo Camp Site Willow Cottage 1 Upper House Farm The Hall House 0 Sp Middleton Farm Willow Middleton Farm **Protected Greenspace** NEW DEVELOPMENT WHICH IMPACTS ADVERSELY ON THE OPENNESS OF THESE SITES WILL NOT **BE ACCEPTABLE.**

Allotments and Open Space

6.3.14 The Parish Council was approached by more than 6 local residents to provide allotments as part of the Parish Plan process. Herefordshire Council were approached regarding land availability but they confirmed that no Council owned land was available. Residents were then invited to form a group to carry this forward.

POLICY BLH11 - ALLOTMENTS AND OPEN SPACE

DEVELOPMENT WHICH CONTRIBUTES TOWARDS THE IMPROVEMENT OF EXISTING, OR PROVISION OF NEW ALLOTMENT FACILITIES WILL BE ENCOURAGED.

A GREEN INFRASTRUCTURE (GI) APPROACH WILL BE PROMOTED FOR ALL NEW PUBLIC OPEN SPACE PROPOSALS IN ORDER TO SUPPORT COMMUNITY ACCESS AND PROTECT AND ENHANCE THE NATURAL AND HISTORIC ENVIRONMENT. PROPOSALS MUST BE DESIGNED TO PROVIDE OPEN SPACE, SPORT AND RECREATION USES WHICH:

- ARE ACCESSIBLE TO ALL;
- SAFEGUARD AND ENHANCE THE NATURAL AND HISTORIC ENVIRONMENT; AND
- PROTECT PRIORITY SPECIES AND ENHANCE HABITATS AND SITES OF SPECIAL BIODIVERSITY INTEREST.

The above Neighbourhood Plan Policies support the following Neighbourhood Plan Objectives:

Neighbourhood Plan Objectives

Objective 3: To ensure that transport and communication links such as public transport, pavements, pathways, cycle ways, bridle ways and footpaths are incorporated as part of the plan for both villages.

Objective 5: To protect areas of open space, historic value, and environmental significance throughout both villages.

Objective 6: To work together and support the local community to protect local community facilities and identify assets for possible Community Right to Buy initiatives.

The above Neighbourhood Plan Policies are supported by the following Herefordshire local planning policies:

Adopted Herefordshire Unitary Development Plan 2007 Saved Policies S1 – Sustainable development S7 – Built and natural heritage DR1 – Design H13 – Sustainable residential design S7 – Natural and historic heritage LA2 Landscape character and areas least resilient to change LA3 – Setting of settlements **NC1** - Biodiversity and development HBA8 - Locally important buildings Herefordshire Local Plan – Core Strategy 2011-2031 Submission Publication Version Spring 2014 SS1 Presumption in favour of sustainable development SS4 Movement and Transportation SS6 Environmental guality and local distinctiveness RA2 Housing in settlements outside Hereford and the market towns **RA3 Herefordshire's countryside**

H2 Rural exception sites LD1 Landscape and townscape LD2 Biodiversity and geodiversity LD3 Green infrastructure LD4 Historical environment and heritage assets

SD1 Sustainable design and environmental efficiency

6.4 Flooding and Waste Water Treatment




Wyson Brook, Brimfield

6.4.1 Parts of Brimfield and Little Hereford are vulnerable to flooding. The main source of flooding in Brimfield and Little Hereford comes from the overrunning of the River Teme and ordinary watercourses in the area, in conjunction with surface water run-off from the roads and agricultural land, and limited capacity of the highways drainage network. There is potential for flooding of roads (including the A456) and a few properties during heavy rainfall. The siphon, located some 500 metres upstream from the developed area of Brimfield at The Parks, currently provides an informal attenuation reservoir which, at times of potential flooding, causes a bottleneck by virtue of its raised earth dam, but which in a worst case scenario poses a potential inundation risk for downstream properties should it fail during flood conditions.

There are several known flooding problems in the Group Parish. These are:

- Brimfield (also known as Wyson) Brook where excess water affects land and property
- Brimfield Common excess water affects land and property
- River Teme around Temeside Bridge and Little Hereford Village Hall affecting land and property
- Ledwych Brook at County border with Shropshire affecting land and property.
- 6.4.2 The area covered by the Neighbourhood Development Plan drains via the Brimfield (Wyson) Brook into the Teme Water Framework Directive (WFD) water catchment. The WFD objective for the Teme catchment, including Brimfield Brook, is good ecological status by 2027. Current ecological status is poor. The general physic-chemical status is good. Overall WFD status is

poor. Surface water issues have been addressed at locations in Brimfield when they occur, for instance drainage work, and this will continue.

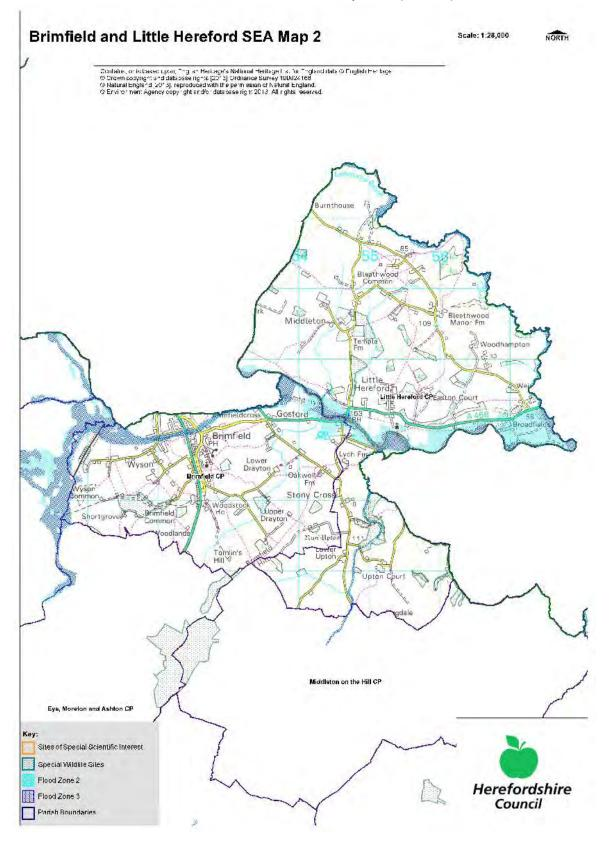


River Teme

6.4.3 Map 9 below shows areas at risk of flooding from rivers and water courses in the Parish. Flood Zone 1 is defined¹⁴ as low probability and this zone comprises land assessed as having a less than 1 in 1,000 annual probability of river or sea flooding (<0.1%). Zone 2 is medium probability and this zone comprises land assessed as having between a 1 in 100 and 1 in 1,000 annual probability of river flooding (1% – 0.1%), or between a 1 in 200 and 1 in 1,000 annual probability of sea flooding (0.5% – 0.1%) in any year. Zone 3a is high probability. This zone comprises land assessed as having a 1 in 100 or greater annual probability of river flooding (>1%), or a 1 in 200 or greater annual probability of flooding from the sea (>0.5%) in any year. Zone 3b is the functional floodplain and this zone comprises land where water has to flow or be stored in times of flood.

¹⁴ Technical Guidance to the National Planning Policy Framework <u>https://www.gov.uk/government/uploads/system/uploads/attachment_data/file/6000/2115548.pdf</u>

Map 9 SEA Map 2 Showing areas at risk of Flooding Brimfield & Little Hereford Group Parish (Licensee) License Number: 100053412



Risk of Flooding from Surface Water

6.4.4 Areas known locally to be at risk of flooding from surface water include the following:

Brimfield:

- Brimfield Brook
- Brimfield Common (as in 6.4.1 above)

Little Hereford:

- Old Rectory to the river
- Old Forge to the river
- Easton Court Lodge to the river
- Lynch Lane from Stoney Cross to the river
- 6.4.5 Planning policy advice at the national level is provided in the National Planning Policy Framework (March 2012)¹⁵. Paragraph 100 advises: *Inappropriate development in areas at risk of flooding should be avoided by directing development away from areas of highest risk, but where development is necessary, making it safe without increasing flood risk elsewhere.*
- 6.4.6 In March 2012 the Government published "Technical Guidance to the National Planning Policy Framework"¹⁶. This document provides technical advice about planning in areas of flood risk and types of development that may be appropriate or otherwise in areas of flood risk. Paragraph 5 advises:

The overall aim should be to steer new development to Flood Zone 1. Where there are no reasonably available sites in Flood Zone 1, local planning authorities allocating land in local plans or determining planning applications for development at any particular location should take into account the flood risk vulnerability of land uses (see Table 2) and consider reasonably available sites in Flood Zone 2, applying the Exception Test if required (see table 3). Only where there are no reasonably available sites in Flood Zones 1 or 2 should the suitability of sites in Flood Zone 3 be considered, taking into account the flood risk vulnerability of land uses and applying the Exception Test if required.

6.4.7 New housing development is classified as a "more vulnerable" use and is therefore considered appropriate in Zones 1 and 2. Proposals in Zone 3 would have to submit a Flood Risk Assessment with any planning application which also includes a Sequential Test of alternative sites in lesser Flood Zones to identify a more suitable site in Flood Zone 1 or 2. If following the sequential test, it is not possible to locate the development within a lower probability of flooding ie Flood Zone 1 or 2 then the Exception Test should be applied. For the Exception Test to be passed:

• it must be demonstrated that the development provides wider sustainability benefits to the community that outweigh flood risk, informed by a Strategic Flood Risk Assessment where one has been prepared; and

¹⁵ <u>https://www.gov.uk/government/publications/national-planning-policy-framework--2</u>

¹⁶ <u>https://www.gov.uk/government/uploads/system/uploads/attachment_data/file/6000/2115548.pdf</u>

• a site-specific flood risk assessment must demonstrate that the development will be safe for its lifetime taking account of the vulnerability of its users, without increasing flood risk elsewhere, and, where possible, will reduce flood risk overall.

Both elements of the test will have to be passed for development to be allocated or permitted.¹⁷

- 6.4.8 As part of work preparing the Draft Neighbourhood Plan, the Parish Council requested further information from Severn Trent Water Company, specifically in relation to sewage capacity issues and flooding. The response is provided in Appendix VIII.
- 6.4.9 Therefore the Parish Council has significant concerns in relation to the need for new development to be sited and designed to reduce risk of flooding to both existing and new properties in the Brimfield and Little Hereford. New housing should be sited in areas at low risk of flooding and should not contribute to existing problems associated with run-off and flooding of local water courses and surface water flooding.

POLICY BLH12 - WATER MANAGEMENT

THE HEREFORDSHIRE STRATEGIC FLOOD RISK ASSESSMENT (SFRA)¹⁸ WILL BE USED TO INFORM THE LOCATION OF FUTURE DEVELOPMENT WITHIN THE PARISH. NEW DEVELOPMENTS WILL BE REQUIRED TO INCORPORATE APPROPRIATE SUSTAINABLE DRAINAGE MEASURES (SUDS). FOR DEVELOPMENTS IN AREAS WITH KNOWN SURFACE WATER FLOODING ISSUES, APPROPRIATE MITIGATION AND CONSTRUCTION METHODS WILL BE REQUIRED.

POLICY BLH13 - CRITERIA FOR ASSESSING THE SUITABILITY OF FUTURE POTENTIAL DEVELOPMENT SITES

ALL PROPOSED SITES FOR NEW DEVELOPMENT IN THE BRIMFIELD AND LITTLE HEREFORD PARISH WILL BE REQUIRED TO MEET THE FOLLOWING CRITERIA:

- 1. ANY PROPOSED SITE MUST DEMONSTRATE THAT THEY HAVE SATISFIED ALL REGULATORY REQUIREMENTS TO MINIMISE POTENTIAL IMPACTS ON WATER QUALITY AND TO REDUCE FLOOD RISK.
- 2. DEVELOPMENT SITES MUST BE SITED WITHIN FLOOD ZONE 1 ("LOW PROBABILITY") AND MUST NOT INCREASE FLOODING ISSUES DOWNSTREAM.

¹⁷ Para 102, NPPF <u>https://www.gov.uk/government/uploads/system/uploads/attachment_data/file/6077/2116950.pdf</u>

¹⁸ https://www.herefordshire.gov.uk/media/5298440/Herefordshire_Strategic_Flood_Risk_Assessment.pdf

POLICY BLH14 - DEVELOPMENT IN AREAS OF FLOOD RISK

UNTIL ADEQUATE SURFACE WATER DRAINAGE MEASURES / WASTE WATER TREATMENT FACILITIES HAVE BEEN INSTALLED TO PROTECT BOTH EXISTING PROPERTIES AND ANY NEW DEVELOPMENT, PROPOSALS FOR NEW RESIDENTIAL DEVELOPMENT IN BRIMFIELD AND LITTLE HEREFORD WILL ONLY BE CONSIDERED ACCEPTABLE IN FLOOD ZONE 1 LOW PROBABILITY AS IDENTIFIED IN MAP 9 (SEA MAP 2 SHOWING AREAS AT RISK OF FLOODING) ABOVE.

DEVELOPMENT PROPOSALS IN FLOOD ZONE 2 WILL BE REQUIRED TO PROVIDE EFFECTIVE SURFACE WATER DRAINAGE MEASURES TO PROTECT EXISTING AND FUTURE RESIDENTIAL AREAS FROM FLOODING. ALL DEVELOPMENT PROPOSALS IN FLOOD ZONE 2 MUST BE ACCOMPANIED BY A FLOOD RISK ASSESSMENT. OPPORTUNITIES WILL BE SOUGHT TO REDUCE THE OVERALL LEVEL OF FLOOD RISK IN THE AREA THROUGH THE LAYOUT AND FORM OF THE DEVELOPMENT, AND THE APPROPRIATE APPLICATION OF SUSTAINABLE DRAINAGE SYSTEMS.

PROPOSALS FOR NEW RESIDENTIAL DEVELOPMENT IN FLOOD ZONE 3 WILL BE RESISTED BY THE PARISH COUNCIL.

ALL DEVELOPMENT PROPOSALS FOR 2 OR MORE NEW RESIDENTIAL PROPERTIES WILL BE REQUIRED TO INSTALL THEIR OWN BIO-DISC SYSTEM TO HELP ALLEVIATE FLOODING ISSUES.

POLICY BLH15 - DESIGN FOR FLOOD RESILIENCE AND RESISTANCE

ALL NEW DEVELOPMENT IN BRIMFIELD AND LITTLE HEREFORD (IE THOSE PROPOSALS IN FLOOD ZONES 1 AND 2) ARE REQUIRED TO BE FLOOD RESILIENT. DEVELOPMENT MUST BE DESIGNED TO REDUCE THE CONSEQUENCES OF FLOODING AND TO FACILITATE RECOVERY FROM THE EFFECTS OF FLOODING.

SUCH MEASURES MUST INCLUDE THE FOLLOWING:

- THE USE OF WATER-RESISTANT MATERIALS FOR FLOORS, WALLS AND FIXTURES
- THE SITING OF ELECTRICAL CONTROLS, CABLES AND APPLIANCES AT A HIGHER THAN NORMAL LEVEL
- SETTING THE GROUND FLOOR LEVEL WHERE PRACTICAL / FEASIBLE SUFFICIENTLY HIGH NOT TO BE AFFECTED BY THE FLOOD
- RAISING LAND TO CREATE HIGH GROUND WHERE THIS WOULD NOT RESULT IN INCREASED FLOOD RISK ELSEWHERE

THE LOWEST FLOOR LEVEL MUST BE RAISED ABOVE THE PREDICTED FLOOD LEVEL, AND CONSIDERATION MUST BE GIVEN TO PROVIDING ACCESS FOR THOSE WITH RESTRICTED MOBILITY.

NEW DEVELOPMENT MUST ALSO INCORPORATE FLOOD-RESISTANT CONSTRUCTION TO PREVENT ENTRY OF WATER OR TO MINIMISE THE AMOUNT OF WATER THAT MAY ENTER A BUILDING, WHERE THERE IS FLOODING OUTSIDE. THIS COULD INCLUDE BOUNDARY WALLS AND FENCING SUCH AS SOLID GATES WITH WATERPROOF SEALS, AND WHERE POSSIBLE INTEGRAL DRAINS OR FENCING WHERE THE LOWER LEVELS ARE CONSTRUCTED TO BE MORE RESISTANT TO FLOODING.

POLICY BLH16 - DESIGN TO REDUCE SURFACE WATER RUN OFF

NEW DEVELOPMENT MUST BE DESIGNED TO MAXIMISE THE RETENTION OF SURFACE WATER ON THE DEVELOPMENT SITE AND TO MINIMISE RUNOFF. SUSTAINABLE DRAINAGE SYSTEMS (SUDS) MUST BE IMPLEMENTED WHEREVER POSSIBLE.

THE DESIGN OF NEW BUILDINGS AND INFRASTRUCTURE MUST TAKE ACCOUNT OF EXISTING TOPOGRAPHY TO MANAGE THE FLOW OF WATER ALONG SPECIFIC FLOW ROUTES AWAY FROM PROPERTY AND INTO APPROPRIATE STORAGE FACILITIES.

WATER ATTENUATION FACILITIES SUCH AS LAGOONS, PONDS AND SWALES MUST BE PROVIDED WITHIN DEVELOPMENT SITES.

SUSTAINABLE DESIGN OF BUILDINGS SUCH AS USE OF "GREEN" OR "LIVING" ROOFS AND "BLUE ROOFS" WHICH SUPPORT RAIN WATER HARVESTING ARE SUPPORTED. STORAGE OF RAIN WATER FOR NON-DRINKING WATER PURPOSES SUCH AS WATERING GARDENS AND FLUSHING TOILETS IS ENCOURAGED.

The above Neighbourhood Plan Policies support the following Neighbourhood Plan Objectives:

Neighbourhood Plan Objectives

Objective 1 To identify a site (or sites) for small scale housing developments, providing for 58 new homes overall. These homes will be in keeping in both scale and demands of two rural parishes up to 2031, while ensuring that new housing is appropriate in terms of suitability, quantity, phasing, siting and design and having due regard to flooding and water management.

Objective 5: To protect areas of open space, historic value, and environmental significance throughout both villages.

The above Neighbourhood Plan Policies are supported by the following Herefordshire local planning policies:

Adopted Herefordshire Unitary Development Plan 2007 Saved Policies

S1 – Sustainable development DR1 – Design DR7 - Flood risk H13 – Sustainable residential design

Herefordshire Local Plan – Core Strategy 2011-2031 Submission Publication Version Spring 2014

SS1 Presumption in favour of sustainable development

LD2 Biodiversity and geodiversity

LD3 Green infrastructure

SD1 Sustainable design and environmental efficiency

SD3 Sustainable water management and water resources

SD4 Wastewater treatment and river water quality



6.5 Communication, Supporting Local Business and Accessibility

Industrial units, Brimfield

- 6.5.1 The Parish Council recognises that there is a need to improve accessibility to new information technologies across the area to support local businesses and employment in rural areas. Poor internet coverage and the need to improve Broadband were identified in the Parish Plan in 2013.
- 6.5.2 The upgrading of broadband infrastructure in The Parish Plan (p11)¹⁹ advises that "Herefordshire is due to be completed by 2015 funded by central government and is dependent on the rollout schedule of BT. There is no action that the community could take that would be economically viable, such as wireless broadband, that would deliver any comparable benefits sooner or at an affordable cost that would not be superseded by 4G services or cable and exchange upgrading over the same time period. Local campaigning for prioritised upgrading may be successful in the short term but long term benefits are dependent on national policies and improvement programmes".
- 6.5.3 "Fastershire" is being rolled out over Herefordshire jointly with Gloucestershire to provide faster Broadband up to 2016. Currently Brimfield and Little Hereford are outside the current 12 month rolling build programme (as at September 2014). Work is due to start in the Parish in March 2016, due for completion in December 2016. The rural nature of the community means that local residents and businesses are heavily reliant on broadband, particularly those working from home.

¹⁹ <u>http://www.brimfield-and-little-hereford.co.uk/wp-content/uploads/2014/04/BWLH-Community-Plan-Full-Version-2709131.pdf</u>

POLICY BLH17 - NEW COMMUNICATION TECHNOLOGIES

THE DEVELOPMENT OF NEW HIGH SPEED BROADBAND INFRASTRUCTURE TO SERVE THE PARISH WILL BE SUPPORTED WHERE IT IS SYMPATHETICALLY DESIGNED AND WHEN APPROPRIATE SUITABLY CAMOUFLAGED. ALL NEW DEVELOPMENT WILL BE REQUIRED TO MAKE PROVISION FOR HIGH SPEED BROADBAND AND OTHER COMMUNICATION NETWORKS.

6.5.4 The Parish Council is keen to support small scale, rural enterprises to help ensure opportunities for local employment and training are provided and to help prevent the villages from becoming dormitory settlements for surrounding towns.

POLICY BLH18 – DEVELOPMENTS SUPPORTING RURAL ENTERPRISE

DEVELOPMENT THAT SUPPORTS SMALL SCALE LOCAL RURAL ENTERPRISE WILL BE ENCOURAGED PROVIDING IT:

- 1. DOES NOT HAVE A DETRIMENTAL EFFECT ON THE DISTINCT CHARACTER OF THE RURAL LANDSCAPE AND SETTLEMENTS;
- 2. DOES NOT ADVERSELY AFFECT THE SURROUNDING INFRASTRUCTURE, PARTICULARLY LOCAL ROAD NETWORKS, OR EXACERBATE LOCAL FLOODING PROBLEMS;
- 3. BENEFITS THE LOCAL COMMUNITY, THROUGH FOR INSTANCE, PROVISION OF LOCAL EMPLOYMENT OPPORTUNITIES AND IMPROVEMENTS TO LOCAL SERVICE PROVISION, AND IS PROPORTIONATE TO THE SIZE OF SETTLEMENT IN WHICH IT LOCATED; AND

WHERE FEASIBLE, THE DEVELOPMENT INVOLVES THE RE-USE OF EXISTING BUILDINGS OR IS PART OF FARM DIVERSIFICATION.

Developer Contributions



Footbridge over River Teme

- 6.5.5 The Parish Council supports the retention and improvement of local transport links. The one remaining local bus service is vital for our community, together with a book and ride service Ludlow Traveller they provide a lifeline for our residents. The Parish Council would look to developers to provide improved local transport links and other community facilities via the Community Infrastructure Levy or other developer contributions where appropriate.
- 6.5.6 The Parish Council also would like to see improvements to amenity areas and pavements in response to suggestions from local residents to informal public consultation undertaken on the Neighbourhood Plan. Wherever possible, the Parish Council will work with Herefordshire Council to encourage developer contributions to support these identified local facilities and services.

POLICY BLH19 – SUPPORTING PUBLIC TRANSPORT, WALKING AND CYCLING

DEVELOPER CONTRIBUTIONS FROM NEW DEVELOPMENT WILL BE SOUGHT WHEREVER POSSIBLE TO SUPPORT AND IMPROVE EXISTING PUBLIC TRANSPORT LINKS TO LOCAL TOWNS AND FACILITIES, AND TO IMPROVE ROUTES AND NETWORKS FOR WALKING AND CYCLING.

PRIORITIES FOR IMROVEMENTS INCLUDE THE FOLLOWING:

- IMPROVED BUS SERVICES TO LOCAL TOWNS AND FACILITIES
- CYCLE PATHS THROUGH THE VILLAGES
- TRAFFIC CALMING MEASURES AND SPEED LIMITS
- FOOTPATHS AND PAVEMENTS LINKING RESIDENTIAL AREAS TO LOCAL FACILITIES SUCH AS THE VILLAGE HALL
- RE-USE OF THE FORMER DISUSED RAILWAY TRACK AS A PEDESTRIAN / CYCLE ROUTE.

BRIMFIELD AND LITTLE HEREFORD SUBMISSION DRAFT NEIGHBOURHOOD DEVELOPMENT PLAN

The above Neighbourhood Plan Policies support the following Neighbourhood Plan Objectives:

Neighbourhood Plan Objectives

Objective 3: To ensure that transport and communication links such as public transport, pavements, pathways, cycle ways, bridle ways and footpaths are incorporated as part of the plan for both villages.

Objective 4: To support local businesses that contribute to the quality of life for residents including support for suitable diversification and use of new technology.

Objective 5: To protect areas of open space, historic value, and environmental significance throughout both villages.

The above Neighbourhood Plan Policies are supported by the following Herefordshire local planning policies:

Adopted Herefordshire Unitary Development Plan 2007 Saved Policies

S1 - Sustainable development

E9 - Home based businesses

E10 - Employment proposals within or adjacent to main villages

- E11 Employment in the smaller settlements and open countryside
- E12 Farm diversification

Herefordshire Local Plan – Core Strategy 2011-2031 Submission Publication Version Spring 2014

SS1 Presumption in favour of sustainable development

- SS6 Environmental quality and local distinctiveness
- RA5 Re-use of rural buildings
- RA6 Rural economy
- E1 Employment provision
- E2 Redevelopment of existing employment land and buildings
- E3 Homeworking

7.0 Next Steps

- 7.1 The Brimfield and Little Hereford Draft Neighbourhood Plan was published for 8 weeks consultation until 5pm 9th February 2015.
- 7.2 The Draft Plan was informed by the results of various informal public consultations including questionnaires, a drop in and the research and hard work of the Development Group.
- 7.3 The results of the consultation on the Draft Plan have been considered very carefully and used to finalise and amend the Submission Draft Neighbourhood Plan. A Consultation Statement is published alongside the amended version of the Plan setting out how the representations received have been considered and used to influence and inform the content of the Plan.
- 7.4 The Submission Neighbourhood Plan, together with all supporting documentation is submitted to Herefordshire Council in Spring 2015. The Plan will be checked by Herefordshire Council and then published for further public consultation. Following this, the Plan will be subjected to an Independent Examination by a jointly appointed Examiner, to consider whether the Plan meets the basic conditions, and also any outstanding objections.
- 7.5 It is likely that the Examiner will recommend further (hopefully minor) changes, before the Plan is subjected to a local Referendum. A straight majority vote (50% of turnout +1) of those on the Electoral Register will be required, before the District Council may "make" the Plan. The Neighbourhood Plan will then be used to help determine planning decisions in the Parish alongside County and National Planning Policies.

APPENDICES

Appendix I Jargon Guide

Affordable Housing is defined in the NPPF Annex 2 Glossary:

Affordable housing: Social rented, affordable rented and intermediate housing, provided to eligible households whose needs are not met by the market. Eligibility is determined with regard to local incomes and local house prices. Affordable housing should include provisions to remain at an affordable price for future eligible households or for the subsidy to be recycled for alternative affordable housing provision.

Social rented housing is owned by local authorities and private registered providers (as defined in section 80 of the Housing and Regeneration Act 2008), for which guideline target rents are determined through the national rent regime. It may also be owned by other persons and provided under equivalent rental arrangements to the above, as agreed with the local authority or with the Homes and Communities Agency.

Affordable rented housing is let by local authorities or private registered providers of social housing to households who are eligible for social rented housing.

Affordable Rent is subject to rent controls that require a rent of no more than 80% of the local market rent (including service charges, where applicable).

Intermediate housing is homes for sale and rent provided at a cost above social rent, but below market levels subject to the criteria in the Affordable Housing definition above. These can include shared equity (shared ownership and equity loans), other low cost homes for sale and intermediate rent, but not affordable rented housing.

<u>Note - Homes that do not meet the above definition of affordable housing, such as "low cost</u> <u>market" housing, may not be considered as affordable housing for planning purposes.</u>

Flood Risk Assessment - an assessment of the likelihood of flooding in a particular area so that development needs and mitigation measures can be carefully considered.

Strategic Flood Risk Assessment (SFRA) - collates information on all known sources of flooding that may affect existing or future development within the District. Such sources include river, surface water (local drainage), sewers and groundwater. In collecting this information, the SFRA identifies and maps areas that have a 'low', 'medium' and 'high' probability of flooding within Herefordshire, in accordance with National Policy. This information is used in the site selection process and also informs the Sustainability Appraisal.

Sustainable Drainage Systems (SUDS) - an environmentally friendly way of dealing with surface water run-off which increases the time taken for surface water to reach watercourses, thereby reducing flash flooding

BRIMFIELD AND LITTLE HEREFORD SUBMISSION DRAFT NEIGHBOURHOOD DEVELOPMENT PLAN

Water Cycle Strategy - this assesses the constraints and requirements that may arise from the scale of the proposed development on the water infrastructure in the District. The report focuses on potential development sites and assesses flood risk, water supply, sewerage infrastructure, wastewater treatment, and river quality and demand management measures. These are discussed in more general terms.

Waterways - navigable watercourses encompassing canals, navigable rivers and reservoirs.

Appendix II Statutory Listed Buildings

Listed Buildings, English Heritage²⁰

There are 12 Listed Buildings in Brimfield and 11 Listed Buildings in Little Hereford:

Brimfield

Nun Upton - Grade II* List entry no. 1081859

Shortgrove Farmhouse - Grade II List entry no. 1081860

Outbuilding about 15m west of Croft Farmhouse - Grade II List entry no. 1081861

The Roebuck - Grade II List entry no. 1166611

Woofferton Grange - Grade II List entry no. 1166674

Goodrest - Grade II List entry no. 1301252

Croft Farmhouse - Grade II List entry no. 1301285

Rectory Cottage - Grade II List entry no. 1301301

Church of St Michael - Grade II* List entry no. 1349854

Lower Drayton Old Farmhouse - Grade II List entry no. 1349855

Little Croft - Grade II List entry no. 1349856

Gosford Bridge (that part in Richards Castle CP) - Grade II List entry no. 1383795

Little Hereford

Church of St Mary Magdalen – Grade II* List entry no. 1082535

Easton Court – Grade II List entry no. 1082536

- Oaklands Grade II List entry no. 1082537
- The Old Rectory Grade II List entry no. 1082538
- Upper House Farmhouse Grade II List entry no. 1082539
- Woodyetts Grade II List entry no. 1082540
- Temple Farmhouse Grade II list entry no. 1166996

²⁰ <u>http://list.english-heritage.org.uk/mapsearch.aspx</u>

Upton Court – Grade II* List entry no.1167003

Westbrook Cottage – Grade II list entry no. 1247968

Bleathwood Manor – Grade II* List entry no. 1301094

Range of Stables approx. 50m north west of Easton Court – Grade II List entry no. 1301099

Appendix III –Informal Consultation, January 2014

Summary of Comments from Short Questionnaire Survey

Neighbourhood Planning – summary of returns 580 delivered, 240 returned. 41% Yes – 205 No – 35

Summary of comments

Yes, people need somewhere to live. We will certainly need more sheltered accommodation etc. in the future. Having said that - do we have suitable location(s) in Brimfield for more housing? Various ideas have been turned down in the past, I understand, because of poor access and inability for emergency vehicles to get through. Obviously flood plains should not be built upon. Where does this leave us? There are problems, at times, with volume of traffic and speed through the village which could be magnified by further development.

Links through village. Sites for new homes. Traffic calming, tractors should be restricted from coming through the village and in Wyson. Allotments.

Speeding – A456

Planning for the housing and infrastructure of the neighbourhood should be left within the parish.

No building on flood plains

Sewer blocks regularly in Wyson Lane at entrance to pumping station 17.12.13 was last time. There should be no more building in Wyson. The whole area is classified as a high risk flood plain with insurance premiums of £800-£1000 being quoted with £20,000 excess. Any building in Brimfield should be inkeeping with all existing buildings. Building anywhere automatically pushes the water onto someone else's property. None of the new properties south of Wyson Lane, adjacent to the brook should have been allowed. It would be very uncaring to bring on benefit or low income, where there is no employment, no transport system, no school(whose going to pay for school transport is already an issue), no doctors, people need to be able to walk, cycle or catch a local bus to do these things. Elderly people no longer take up the bungalows in Wyson Close, they do not want to live out here. Transport takes the biggest percentage of most peoples income who already live here. There will always be people who can afford to come and go, thus the existing properties will continue to exchange hands. A number of people have located from Wyson to local market towns in last 12 months for convenience to stations etc. Brownfield sites are the places to build.

Because of our location as a village we will always be at the distant end from the centre of power. Hopefully there will be dynamic proposals to ensure that we preserve the good we have and improve the rest. We have not moved into the village for it to become any form of development zone and would strongly resist this. There is an urgent need to improve road surfaces (not patching) through Wyson and Brimfield and for perhaps a better understanding between the farming businesses and residential community. It would be helpful to know the population statistics for Wyson and Brimfield? Perhaps also a GP surgey outpost in the village if felt numbers and demand necessitated such. Increase in the availability of Post Office facilities if possible – existing service very good but more might be appreciated. Communications from Parish Council should be improved – reliance on noticeboards is outdated and perhaps contributes to the lack of attendance or interest. Plan against realistic expectations and then ensure more is achieved.

We need to be able to control our local development, not to have it imposed on us from Hereford or the idiots in central Government.

I wish to thank all the members, volunteers and parish councillors who have diligently prepared & consulted on our neighbourhood and districts integrated plan. Well done.

Now we have social media, will there be an opportunity to be updated on the progress of the draft plan, and be able to comment before finalisation?

Is it possible to have signs indicating Bleathwood-drive safely?

It would be nice to be involved in a constructive development of the village.

Agree with all of the policies and issues as stated in particular local need for businesses, young entrepreneurs in our area need to be supported with housing development/applications. Design of new buildings/houses to be suitable for a village and not such as those in Wyson area which are out of keeping with a village more suitable to surburbia.

It will be important not to use land from just one landowner if more house are built and make sure they are not built on a flood plain. Wyson Lane already saturated so no development in that direction. It was just a country lane.

Highway and improvement plans to include considerable improvement in the maintenance of the Bryhampton Lane ie a mud collecting system installed at the top of the lane. This would not only alleviate drainage problems in the lane but also make it safe to walk in severe wet weather.

Summary of Comments from Launch Event, January 2014

Comments from launch event - 30th January 2014

Please make sure footpaths are kept clear and not blocked by landowners. Brimfield has more need for retirement bungalows than social housing, this would also mean that transport (ie public) needs to be vastly improved. Make sure that empty properties are renovated before more housing is built. A new settlement boundary needs to be put in place, and should include the field in front of Brimfield Church, as this is completely unsuitable for housing due to the risk of flooding. The use of solar panels for business/industrial gain should be discouraged.

Restrictions to prevent large heavy commercial vehicles regularly using residential parts of Wyson Lane Brimfield; access being via B4362 Station Rd Woofferton instead. The road and verges are being damaged and there is no pavement, walking is hazardous.

Buy cheap, pay twice in the end! The repair of potholes does not give value for money as the lifetime is limited to the next few bouts of rain. The lane is in a very poor state – clean out drains, tarspray surface.

Rural houses in a rural area.

Work/life. Broadband is essential. We need to upgrade the reception in out local area so small businesses can operate. Saves miles, keeps spending local.

I thought it was very well chaired. Well done

There is no transport. The sewerage is struggling to cope. The electricity is unreliable in bad weather. The water often goes brown. The roads are full of potholes. The brook floods.

Sheltered housing/care home please. We are an ageing village.

We must keep in mind when developing the plan the amount of traffic that goes through the village, high volumes of speeding vehicles through Wyson Lane. Further development within the core of Brimfield will only cause further disruption and danger to residents who live down these narrow lanes. We must also consider the areas within the village that are liable to flooding. Local housing development should be for local people and secured with covenants.

All should be built in keeping with local buildings. Not anything like Grand Designs!

Infrastructure – eg Wyson Lane cannot cope with existing traffic volumes. Protect – the syphon. It helps control flow through the village in flood conditions. Protect it! Eliminate flooding – Let small watercourses be totally controlled by local councils, not Environment Agency where priorities are fish and birds, not people eg Somerset!

Can someone please clear the culverts opposite the village hall.

New houses are being built (in-fill) in Brimfield, lets not plan for 14% more, it will change the identity of our nice community. Please say no to housing.

The only road improvements realistically are to fill in the numerous, and sometimes dangerous potholes in a correct fashion ie sealing the edges of the new tarmac otherwise it just lifts again!

No need of pavements – just try re-opening railway track to facilitate access between Church, hall and pub.

For a community/village to sustain itself, it needs a wide demographic of age etc of its residencies and I feel tonight demonstrated a retired population and therefore they are more likely to have finances to live in the area than people with a local connection who are of working age.

Also please do not take the opinion of the loudest people as representation of the group. Is there a criteria for the housing plan – will there be a cap on social housing, the number of bedroom properties built – are they going to be re-sellable at the full market value? And preference given to those with a local connection.

The plan to include not just new developments – but extensions on houses already built. As numerous houses have been extended and outpriced, local people to be able to live in the village. This includes young people – families and those already living in the village wanting to downsize.

Cycle route connecting the two areas of Little Hereford & Brimfield, which was safe to travel without traffic would help to integrate the villages and community as a whole.

I didn't feel the random pink line should have been placed at that situation, or that the boundary should be extended in that area as it floods badly.

I fell that consideration should be given to developing the land between Brimfield / Brimfield Cross (beside the Tenbury Rd)

Could we have a planter – stone and cemented in place to deter thefts – placed in front of the Brimfield sign as you enter the village from the south off the A49? Planted with heathers (winter), small daffodils (spring), bedding plants(summer/autumn). I realise there is insufficient space by other Brimfield signs to do something similar, but at least one entrance to the village would look welcoming.

The importance of protecting settled environments for wildlife/walking pathways/and designated special interest areas. Conservation of species, of trees and plants threatened by humans.

Protection of wildlife/known habitats. Owls, bats, willow tits, insects, bees (for honey)and bumblebees,

Consent for the settlement boundary.

Affordable housing – top priority given to local people and families working in locality/joining older folk.

Wyson Lane was built in horse and cart days and cannot cope with traffic as it is. Sewerage system cannot cope with existing properties. No doctor. Play area in St Michaels Gate has not been developed as promised.

Brimfield is not a particularly picturesque village – but St Michaels & Marcle Orchard could be in Bloxwich or Bolton. Something vernacular? Needs 2 car accommodation. Cannot think of anywhere you could build. Soggy flood prone ground abounds.

Allotments on the field behind Church Road houses and south of the village hall.

Protection given to the ancient cider apple orchard in Middleton (between the Old Chapel and Middleton Farm barn conversions) believed to be an ancient settlement and also flood plain

Sewerage system needs main attention. Transport 2 mornings only a week. Doctors nil, dentists nil, schools nil. Transport links to Hereford, Worcester needed. Best part of Brimfield is a flood area.

More homes create more flooding - please take notice.

Divide no. of new houses by number of years. Put a quote (per year) of houses that can be built to be agreed at an annual meeting.

Doing it slowly will/must coincide with roads, traffic calming, roundabouts. School catchment areas, sewage.

Produce maps with flood plains and drainage paths.

With regard to planning application for retirement bungalows and extension of car park & children's play area?

This smacks of the undesirable – gifting to get planning consent?

Strong need for single storey 1-bedroom retirement properties for downsizing in old age.

Communications-Little Hereford. Every newsletter is delivered – why not stop or put a note asking for their emails? Communication email is free, quick and guaranteed – saving everybody time and effort. It is also a lot greener than driving round delivering newsletters (& church letters). It will reach 99% of the parish.

Brimfield & Wyson Commons – clear bridleways to both. Get residents to take down their fences and give ground back to the Common.

Take 2 maps in 2 rooms. 70 spots in each room. Landowners in 1, general public in the other. Then see if any spots match.

Broadband working.

According to our community plan 25.5% of the population of Brimfield is of pensionable age. Brimfield therefore has a significantly higher than average need for retirement properties. Some villagers wishing to downsize and who would like to remain in Brimfield have had to move out of Brimfield due to shortage of retirement type homes available to buy (for those who do not qualify for social housing) or to rent.

By 2031 the need for suitable properties for this age group will be even more pressing. Brimfield has limited public servces – very limited public transport, one very small shop, inadequate pavements, no GP or school and therefore the growth of housing should be gradual and needs driven over the 20 year period.

Current unused, uninhabited properties eg the house belonging to Manor Farm (?Brimfield Manor) and the cottage next door to Brimfield Village Hall – should be converted or developed before green field sites are considered.

No further permission should be granted for industrial sized "for profit" solar panel or similar installations. Brimfield is primarily a residential village.

The field in front of Brimfield Church floods and any development in this area would cause flooding problems not only for the newly built properties but also for the properties below the field including The Roebuck pub.

Appendix IV Informal Consultation May 2014

Informal Consultation May 2014 - Copy of Flyer



NEIGHBOURHOOD

DEVELOPMENT PLAN

Brimfield and Little Hereford

Your previous contributions are already being used to compile the plan. However, to make sure all aspects are covered and everyone has had an opportunity to contribute, would you consider the aspects listed and give your views and name areas within the villages. Continue overleaf if needed and attach further sheets if required. Please return your flyers to the shop or pub in Brimfield or the post box, Leas Cottage, Lynch Lane, Little Hereford byplease use any three collection points. (*references in italics can be seen on HC website*)

This flyer applies to all residents of Little Hereford and Brimfield -

- Protection of:- Recreational areas/open spaces/ buildings. Once developed will possibly be lost forever. Allocation of sites for sports (eg. cricket pitch), allotments, play areas. Ref:Neighbourhood planning guidance note 24
- Transport infrastructure: roads, footways, pavements, cycle ways. Improvement with regards to communication through and between villages with attention given to the local transport plan objectives: Passenger transport / Walking and cycling. Ref: Neighbourhood planning guidance note 26
- Design, materials used in new build. Conservation. Renewable energy: Ref: Neighbourhood planning guidance 23,25.
- Affordable housing for all ages-to include sheltered accommodation. Ref: Neighbourhood planning guidance 22.

Complete List of Comments from May 2014 Informal Consultation

Summary of Neighbourhood Development flyers – May 2014

Point 1 - protection

The pastoral area around and approach to the Church should be designated a conservation area if possible, especially in view of the football stadium size solar panel development which was allowed and dwarfs St Michael's tower, obstructs views of Clee Hill & Mortimer Forest and has blighted The Court and Old Rectory properties, all this on Glebe land between Rectory & village church;

Play areas needed for older children;

The pastoral view around St Michaels Church, Brimfield;

Land at top of Wyson Avenue;

Save playing fields;

Build village green with seats and a shelter;

No housing estate type development. Keep historic buildings - Brimfield Lodge;

Ground/field behind Fairview, Bleathwood - no building!

Keep open spaces for walking and play areas. Protect mature trees;

Build play area on St Michaels Gate and Marcle Orchard;

Protect land at top of Wyson Ave;

Land to rear of Brimfield village hall car park behind properties along Church Rd. Protection of The Roebuck Inn building as an asset of community value to be protected;

At the bottom of Wyson Avenue is an area of community land and owned by Marches Housing. This needs urgent attention as no maintenance has been done for some time. It is the only area in Brimfield where children can play and community events have taken place here over the past couple of years. This land should be retained as a green space at all costs, housing may be the top priority but green space for play needs to be regarded as just as important;

The land to the left of this plot would be suitable for allotments if there is felt a need. This land would not be suitable for housing as access and egress would congest the lane and cause problems. The access on to the A49 from the lane parallel to the Salwey Arms could also prove to be a problem;

The land behind the village hall is also unsuitable for housing. The access and egress from the existing houses is very narrow and not suitable for any increase in traffic. The car park at the village hall can be extended by removing the grass and replacing this with tarmac which would then provide extra parking for the times when it is required. Ball games are not allowed in this area so it would not be taking away any facilities for the children. The enclosed play area would not be affected so small children would still have a safe place to use the equipment already in place;

As and when planning applications are submitted and granted great care should be taken to ensure that plans are not then enlarged beyond what has been agreed so that small retirement bungalows do not turn into big 4/5 bedroom houses;

Make sure that developers/builders fulfil all their contractual requirements when undertaking any building work. We don't want another St Michaels gate scenario where no play area was incorporated and should have been;

Protect existing residents privacy, ambience and aesthetics by not building on neighbouring residents garden/land spaces ie those persons who would be putting their potential financial gain ahead of local aesthetics etc. Consider access and existing congestions. Use brownfield and previously designated land space as primary source. Protect against any future dwellings access onto Wyson Lane (previously Salwey Lane?) to reduce future risks from traffic flow. Protect St Michaels Church, village hall, The Roebuck and shop;

Protection of land east/north/south of Little Hereford Church. Field to side of Little Hereford Village Hall – cricket pitch? East of Little Hereford Church – old LH village / south bailey and moat mounting block – LH Church

Point 2 – transport etc

Cycle paths needed in both villages to avoid cyclists using the A456. Footpath in Little Hereford to make village hall and church accessible;

The lane from the Salwey Arms through Wyson and out to the farms is very narrow in places and poorly maintained. It already takes heavy traffic for which it is not designed and is completely unsuited to any increase. There are no pavements, not room for any. It is often necessary for pedestrians to move into gateways or hedges to allow heavy traffic to pass. Also, there are no street lights and it is pitch black at night, not that I have heard anybody say they want them. It is not a road that is suitable for any additional traffic or pedestrians;

Village roads are becoming quite dangerous where no footpaths, heavy vehicle restriction needed. Public transport is very limited, need at least a daily service to Ludlow or Leominster;

20 mph speed limit would make a huge difference to pedestrians, many more speed limit signs and to be more obvious;

Need for footpath in Little Hereford to link pub and village hall. Cycle paths needed to avoid A456 and associated dangers;

Provide pavement to connect Little Hereford bridge to village hall and church. Reduce speed limit through Little Hereford from 50mph to 30mph;

Roundabout at Salwey;

Area needs bus to Ludlow. 9.30am in, return 1.30pm return, suggest Tuesday & Friday. Wyson also needs a one-way system;

Speed calming in Brimfield - flashing 30mph;

Traffic calming measures, ie speed bumps to slow traffic through Brimfield;

Local public transport requires improvement;

Maintain footpaths. Make roads between villages safer for pedestrians and cyclists. Pavement from Brimfield to Brimfield Cross;

Clear bridleways to Commons;

Roundabout at Salwey and Brimfield Cross

Local infrastructure levy to install footpath from Brimfield to Brimfield Cross and to Little Hereford with cycleway or leisure trail on former railway track now disused;

Given that our population is getting older and not all young people have access to sufficient funds to learn to drive a more regular public transport service may be of some help, together with more readily available information about Community Wheels or similar;

Access roads from A49 via Wyson to Brimfield are an example of the poor conditions to support existing traffic volumes – motor, pedestrian, commercial etc;

Improve communication opportunities. Connect footpath (pavement) along A456 between pub and village hall. Lower lane speed limit to 30mph. Safe areas for cycleways, improve opportunities for walking & cycle safety in Little Hereford.

Point 3 - design

Any housing should pay regard to the existing vernacular in terms of materials;

Design and materials used for new homes should be similar to existing properties in the area where they are being built;

New buildings need to fit in, not too much density and smaller homes, renewable energy a good idea;

An extension such has happened at Timberdyne should never have been allowed. Desecrating the original dwelling and intruding into Bridge Cottage. Solar panels, much stricter rules needed on height and size. Wind turbines a waste of time;

Renewable energy important;

Housing design should fit in with the area eg not like new houses at Brimfield Cross, which could come from any housing estate in the whole country;

Renewable energy - the biggest con since the south sea bubble;

Stone, wood, brick;

New buildings to look similar to existing building around it;

Solar panels a benefit on new housing, but solar farms not a benefit especially when erected on north facing slopes-as per present structure in the village;

New buildings to be in-keeping with original properties. Discreet solar panels;

Wildlife ponds on Brimfield Common and by church;

Don't demolish Brimfield Lodge;

New build to incorporate insulation and renewable energy measures such as solar/thermal pv and ground source heating to minimise carbon emissions with biomass offset by measures;

Please use renewables and green design technology where you can. This may put the cost up but it has to be the way forward;

As appropriate to support existing character of village with future visions etc taken into account.

Materials appropriate to environment - size and materials. Solar energy - not intrusive on buildings

Point 4 – affordable housing

Affordable housing essential to keep young people in the villages;

Yes;

Sheltered accommodation is difficult to let now. Elderly people do not want to come and live out here, they need to be close to amenities, buses, doctors etc;

Good idea. Also could do with some bungalows for when older people want to downsize but stay in the village;

Sheltered accommodation a good idea;

Yes - needed to keep villages active settlements;

No development, whether property, car parking or other, to take place in Brimfield that will exacerbate the existing flooding risks on both the flood plain and surface water flooding areas without full and proper remedial drainage works taking place. Soakaways are not suitable merely moving the water further downhill through existing properties and raising Brimfield brook levels;

Pepperpot houses around the village;

One-bed properties;

No building down Tenbury Rd because of the dairy cows;

Affordable housing very important for the village, developers should adhere to the needs of the community – ie not housing estate "mansions";

Affordable housing for young and elderly to be kept for that purpose;

Housing for under 25's please;

Support local community-led housing;

Mixture of social and affordable shared ownership, housing limited to 3 bedroom accommodation and accessible eg bungalows or adapted homes for disabled people;

There is a strip of land belonging to Manor Developments which runs parallel with Wyson Avenue and is behind Mortimer House and the four terraced houses. This remaining site could prove a possible addition to the plan with either perhaps 3 medium houses or another set of terrace houses as already in place. Manor Developments own the drive to this area of land so access would not be a problem. However, the supply of gas, electricity, water and particularly sewage would need to be carefully looked into so as not to add to the problems with the system already in place which at times struggles to cope with the volume at the moment;

This need not be in one development but could be split over two or more smaller sites;

To be appropriate and complement the local/surrounding character. Would need to be close to Brimfield centre;

Other comments:

The main points listed in the minutes from 2nd April 2014 should be adhered to as stated to ensure the best possible solution to this difficult problem;

Please keep us informed and if possible put regular updates in Grapevine which Orleton have been doing – an easy way to engage the wider community, particularly those with young families who find it difficult to attend evening meetings. These are the kinds of issues which directly affect them but they are not always aware of what is going on.

Appendix V Site Allocations Consultation

Copy of Housing Sites Options Consultation Form

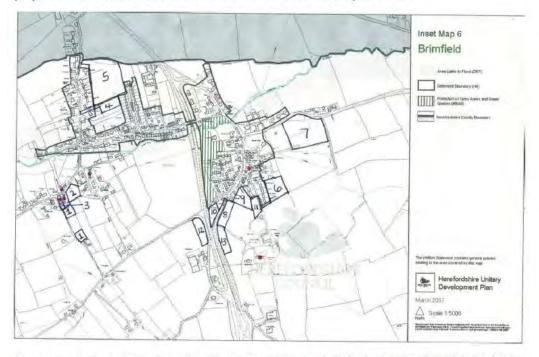
PLEASE COMPLETE AND RETURN TO THE SHOP BY MONDAY 28th JULY. YOUR OPINION IS IMPORTANT TO US!

Brimfield and Little Hereford Draft Neighbourhood Plan Consultation on Options for Housing Sites.

Background

The Neighbourhood Plan should support the provision of around 31 new houses in Brimfield up to 2031, to be in general conformity with the emerging Herefordshire Local Plan Core Strategy.

In May 2014 Brimfield and Little Hereford Group Parish Council carried out a Call for Sites exercise to help inform planning policies and site allocations in the Draft Neighbourhood Plan. Landowners and agents were given 4 weeks to put forward possible housing sites for consideration. In total proposals for 13 Sites were submitted and these are shown on the plan below.



Planning consultants Kirkwells undertook Site Assessments of all 13 sites based on the Herefordshire Council recommended methodology as set out in Neighbourhood Planning Guidance Note 21¹. The Site Assessment Report is published on the Neighbourhood Plan website (<u>www.brimfield-and-littlehereford.co uk</u>). The Neighbourhood Plan Development Group considered the recommendations in the Report at an Open Meeting held on 26 June 2014 and agreed that further public consultation on the potential sites should be undertaken in order to guide the content of the Draft Plan. The THREE Options provided below, were discussed and agreed at the meeting.

¹ <u>https://www.herefordshire.gov.uk/planning-and-building-control/neighbourhood-planning/neighbourhood-</u> <u>development-plan-guidance</u>

Options Consultation – July 2014

Please record your preferences at the end.

The Parish Council would like to invite all residents and businesses in the Group Parish to consider the following Options for possible housing sites. Please tick the relevant box below to indicate which Option you support.

OPTION 1 - Site 7 Paddocks Orchard, Tenbury Road (suggested development of 15 properties by landowner) potential up to 40 houses.

Description

Open countryside. Greenfield. Agricultural land. Evidence of a past orchard. Flat land with road frontage. Access to Tenbury Road or lane to east. Boundary Hedges.

Comments

OPTION 2 - Sites 8, 9, 10, 11,

(suggested development of 14 properties in total by landowner) potential 16 houses in total

Description

Site 8 Land between church and village

Open Countryside. Greenfield. Accessed from main road. Generally flat. Hedgerows located to front of site.

Site 9 Land between main road and Church Road

Adjacent to settlement boundary. Greenfield. Backland site to rear of main road and Church Road. No access identified. Indicated for Affordable Housing. Open aspect flat site.

Site 10 Adjacent Yew Tree Cottage to Church Drive. Adjacent to A49

Adjacent to settlement boundary. Greenfield. Site at junction of A49 and main road. Significant noise issues from A49. Mature trees on site. Significant constraints.

Site 11 Land adjacent to Church Road

Adjacent to settlement boundary. Greenfield. Site adjacent to settlement boundary. Ribbon development.

Comments

Option 3 – Sites 4 and 5

(no indication of numbers of properties given by either landowner) potential 55 houses in total

Description

Site 4 Land to rear of Oldfield House, Wyson

Open Countryside. Greenfield. Land to the rear of existing dwellings between Wyson Lane and Wyson Avenue. Agricultural use - paddock. Backland development. Boundary Hedges.

Site 5 Land to rear of Frome Bungalow

Open Countryside. Greenfield. Land currently in agricultural use. Trees and hedgerows to the boundary. Open aspect.

Comments

Please write your option preferences next to the options below, by giving 3 points to your first choice, 2 points to your second and 1 to your third choice. If there is a site you do not want, leave it blank.

OPTION 1	
OPTION 2	
OPTION 3	

Please return completed forms to Brimfield village shop.

Thank you for your time and interest. The results of this consultation will help to inform the content of the Draft Neighbourhood Plan.

Comments Received on Housing Sites Options Consultation

Summary of comments arising from the consultation on options for housing - July 2014

Option 1 comments:

Would appear to have potential capacity for total housing requirements with suitable road access into village and its facilities and it seems to offer the least risk of intrusion to other residents and avoids adding to congestion. Possibly supplemented by development within sites 9-11 of option 2.

I think 15 is the maximum on this site.

Better access

This site will cause the least disruption for the whole village.

This site unlikely to increase flooding risk

15 properties maximum

Would hopefully not increase much traffic through Brimfield. Would be a link between Brimfield & Little Hereford

This is the only site worth considering – already houses along the other side and a main road which can accept the extra traffic, flat, doesn't flood, near to pub/shop and not pretty, unlike the church end of the village. Maximum of 15 houses though – no more!

Most suitable site overall

Large development beyond existing village boundary. Could lead to large increase in village size well beyond that required by core strategy

No objection

Minimal impact on existing residences. Good access to 2-lane road.

In my view the best option (by far). I have always felt this was the most obvious site for development.

Would be better at this site to get onto a main road without going through village and not to add more than the 15 properties

Yes potential, maximum 15 properties site 7. No to potential of up to 40.

Limit to 15 - not 5 bedroomed

Good site, but less than 15 houses

Easy access. No congestion, easy access for works vehicles will not affect residents

Best option I feel – a local shop could be included to service new houses and Little Hereford residents.

No - making village bigger, road to village dangerous, not infill.

Not a good idea, the Tenbury Rd is too busy for people to walk into the village with no footpath and car access onto the very busy road

More space, better accessibility, won't clog up village during construction and after.

Access to houses via Tenbury Rd would be acceptable. Again houses should reflect current village houses and should not be built as if they are in town on small plots.

No access

Much preferred site

Best option. Construction contained in one area. Good road access. Less disruption than others.

Ideal site with minimal disruption to the village

Would be an ideal site, open access to main road and using a piece of land that is only suitable for grazing and livestock and not really much bigger than a paddock. Would not have a great impact on the village congestion wise where other sites proposed already congested with property, homes and trees, narrow lanes, poor access, congested too by cars. Ideal in every way.

Good flat site. No risk of flooding.

15-20 properties preferable

Good access to Tenbury Rd, could expand to provide enough houses to fulfil the plan over time.

The access would be very dangerous if on to the Tenbury Rd

Most suitable site

The only logical site

This site is too large and too far from village

Should all be affordable homes and look lie village houses and not an urban estate

Not suitable as road access on narrow mucky stretch of road & walking to village dangerous

No - stretching the village boundary too much

This site has the least traffic impact on the village centre. It also is more compatible with the secret new town development plans

Chance to set up a new development with its own infrastructure, instead of further overlooking the present hardly coping sewerage and water systems

Neither access roads are suitable/visibility/bends/proximity to junction/farm and bend on Tenbury Rd. Landowner should be made to restore orchard which should belong to house currently for sale. Drainage of this area on road and lane is already very poor. It is not flat land, 4' above Tenbury Rd and no ditches.

Crazy. No mains gas, access poor and unlevel to Tenbury Rd. No ditches. Lane is unadopted and too narrow.

This is the best site. It will cause the least disruption to the village. Access is good to A49 and Tenbury and pavement could be put along the road which would be a benefit to everyone who walks this road.

Think this is the most suitable site because it has access to the Tenbury Road and would not further congest Wyson Lane or any other lane.

The concept of several small sites for development around the village appears to have been set aside so this option offers many development advantages – access, and common provision of site services

The best site in the village

Easy access, main road = less congestion not encroaching on other dwellings

I think site 7 is the best as traffic would not be that bad due to the location & Tenbury Rd

We would favour a small development on this site

Certainly no more than 15 houses, preferably less

Easy place, easy access, and not built up with houses less congestion with vehicles. Not so may children and people walking and playing.

Despite its low score, it seems to be the best choice, it has the opportunity for easy access and seems to inconvenience nobody.

This site does not comply with the original scope of the NH Plan. It is entirely outside the settlement boundary and does not support a scattered development. Building 40 new houses here would create an estimate which would not be integrated and would create access problems.

Should this site be chosen, there will be a clash of addresses as our house is called Paddocks Orchard. It would be best to change the name of the site now in order to avoid confusion

Access to main road, minimal disruption to residents

Easy access to main road, not on an already congested road. Plenty of space for outlook with minimal disruption to existing residents

Preferable location

Preferably not a ribbon design long the roadway – access like St Michaels Gate which would be less intrusive

Option 2 comments:

Perhaps limited building eg assisted housing within certain of the sites eg 9 -11 to supplement numbers within option 1 (site 7).

Again, 14 rather than 16

Opposed to this option -flooding!

Have English Heritage received a copy of this draft plan! As guardians of St Michaels Church and adjoining neighbours any building around Church Drive access will add to what is already a tricky exit, with large vehicles of traffic at funerals, baptisms weddings etc. Hereford Diocesan office also need a plan, and should be kept informed what is being considered in Church area.

Building here could affect private water supply which feeds some residents. Could also contaminate the water supply. Poor access – narrow already busy lanes.

As 12 & 13 do not appear on options does this mean they have already been discounted.

Better option for village

These sites have flooding issues, plus noise and ribbon development

Although not on the flood plain this site causes flooding to properties on route to Brimfield Brook. Views to church lost.

Unsuitable. Would create more flooding problems

The church already has been blighted by solar panels surely this ancient building does not want houses spoiling the approach. I think not enough thought has been put into this proposed area. This is a heritage building, have English Heritage been consulted.

This area is wet and boggy

No, never! No building at all at Church end of the village – would certainly spoil the southern entrance to village, totally unsuitable!

Not at all suitable

No objection to sites 8,10 & 11. But would suggest site 9 is not suitable as this plot is subject to flooding and the ditches etc are inadequate.

More impact on existing residences. Less easy access to road network due to fragmented nature of proposed development.

Disadvantages outweigh the advantages

Houses put up to blend into the area. Not to add more than 16 properties.

It would be disruption to move villagers

Yes to max of 16 houses – sites 8,9,10,11.

Flooding of fields causing flooding in the adjacent houses & The Roebuck

Site 8 seems ok but not 9 & 11, spoils approach to church

This lovely church is gradually becoming lost in development. Car parking already a major problem for churchgoers

These sites have already been discounted. The access from the A49 to village must be preserved with open vista. The land floods and access is bad. It would cause major disruption and spoil the look of the village. It is bad enough having a monstrous solar panel in full view and blanking off the views across the village.

All these sites would obscure the view of the church surrounding countryside eg Clee Hill

Agreed by many that this area should be left as a green undeveloped area at the south entrance to the village

Sites 8,9 & 11 would enable small clumps of new development adjacent to settlement boundary

Site 10 would be ok but not sure about the others

Site 10 would be acceptable but have reservation about the others

Too close to bypass, too close to flood area.

Scores well and seems to inconvenience few people. Also seems to have good opportunity for access. Second choice only because it is a pretty part of the village.

A definite no to this option

Allows a scattered development and only adds to the village boundary incrementally – does not create a separate housing estate.

Quick access to main road. Good infill. Close to A49 so should not impact too much on traffic through village

Good infill

Good access to road

No - spoils view of church, this area floods

Housing should be built to reflect current village houses present. Houses should not be built in small plots as if they are in town

Field floods

Sites 8,9,11 – field historically exceedingly wet, crop failures as a result. The owner has this year grassed over this field which conceals this fact and unusually hot weather has dried up the underlying water and Kirkwells have been fooled. If developed, where will the water end up – in the

shop and pub and adjoining properties as before. Although given as three sites, this would in effect take up the whole field. It would better benefit the community as a playing field/amenity area foe the whole village especially with another 31 houses being built. It is central to the village and could be used for village activities, fete etc. The pond which was filled in by the landowner could be dug out and re-used as a feature for children to learn about pond wildlife as it used to have coots, moorhens and dragonflies on it. Site 10 – far to close to A49 with noise pollution and potential crash vehicles exiting from A49. It has been said that the backland off St Michaels Gate was not built on for this reason.

8 might be a possibility but difficulties with drainage and village disruption as per others.

Quite suitable for development as a lot of these sites I would class as infill as there are quite a few properties already in the area and access in most cases are already in place. And for those there already living in such areas are used to confinement-therefore it wouldn't be much more of a problem to the residents in these areas.

Good flat site, near to centre of village

Not keen, appauling map difficult to decipher

Not viable, proven drainage issues would be made much worse, would spoil view to church when approaching village, better to have new development in one place.

Sites 8,9,11 land too wet, should not be considered as building land. Site 10 most unsuitable.

Not suitable

My daughter would like to move back to Brimfield and would like affordable housing

These sites would be most acceptable as they cater for the smaller scale development required for the village

All houses should be affordable and should be cottages and not urban estate

Try living the other side of the A49 - even noisier

Ok if run off water problems can be dealt with

More sensible - located more in the heart of the village

This is a gross impact on the historic church and loathsome

Very poor photocopying. These options take some working out and we were not sure where they are

Option 3 comments:

Wyson is already congested and Wyson Lane especially that from Salwey Arms to the Methodist Chapel suffers from a volume and mix of traffic which is disproportionate to the lane's capacity and structure. To knowingly (& significantly) add to this problem with its associated risks would be irresponsible and likely to result in some form of serious incident. This option would further require the inclusion of junctions for separate access and egress thus compounding the problems and risks. We strongly object to this proposal. It should further be noted that we object to the development of site 4 either as an independent option or as part of option 3 as included by the development group (ref insert by landowner)

I understand Oldfield House would be happy for 3 bungalows which is acceptable, road issues for further development.

Maybe this would help motivate some action for the Salwey junction and its danger.

Ref planning application 97/0885/N (which was attached) – see dismissal of appeal. The road infrastructure has not changed since 1997 but the volume of traffic has increased dramatically and could not support a further increase.

Completely opposed to site 5. Would increase traffic to A49 to dangerous level. Would also fundamentally change aspect and approach to village. Too large a development.

This would be too dangerous joining A49 without road improvements

Site 4 obvious access problems for adjoining properties. More traffic on very busy narrow lane and more noise. (photos supplied). Flooding occurs following light rainfall on roadway, more tarmac will make problem worse. Site 5 was refused planning in 1997 on grounds of access and traffic has significantly increased, especially tractors and delivery vehicles. The new digester at Wooferton will increase traffic problems. Very dangerous for parents with pushchairs.

Poor road network and considerable distance from village amenities

Too much traffic already exists on this small village road. People disregard speed limit and one day there will be an accident.

Would not support site 4

Do not want any more traffic, already busy road, has lots of wildlife, is children's school bus route. Houses will be overlooked devaluing property, more traffic means roads unsafe for children to play.

No access

We need some bungalows in Brimfield (site 4). I understand this would be a very small development of 3-4 bungalows.

Possibly site 4 but real traffic problems tipping all those cars on Wyson Lane near Salwey Arms – road wholly inadequate and top junction dangerous

No objection

Dangerous access from A49 to proposed development 5 in particular. Would affect surrounding residences considerably. Access for at least 100 vehicles on to single carriageway lane highly disruptive potentially. Current heavy usage by large vehicles. Would place significant pressure o services and infrastructure of the village.

This is my second choice. Development could be split between site 7 and sites 4 & 5 if wished.

We would not want this amount of houses in this area for traffic getting out of area to main road Also not to add onto 55 houses

Yes to 3 bungalows, access via Oldfield House, Site 5 proposed by owner. No to site 4-keep open countryside.

Good site but not too many

No easy access, increased traffic to narrow roads, drainage and sewerage problems, overcrowdi area. 55 houses ridiculous in such a small area.

Quieter area for development. No major road or commuter traffic.

This is the best option. Mains gas, no problem traffic. Safe for children/families.

These sites have already been discounted due to access and problems with sewerage and servic The disruption to the whole village is unacceptable.

This would increase traffic on Wyson Lane which is already busy at times with much traffic incluc commercial vehicles. It is mostly single track with passing places and dangerous at times.

That just sounds horrible and way out of proportion to the look of the village, the facilities, traffi capacity and size of village currently. Terrible idea.

Similar comments to option 1 - major infill site in village with access and services advantages. However, no reason to view this as one site. Site 4 should be developed even if the larger site 5 i considered unacceptable because of its significant size.

Will encroach on the limited open views of existing residents – bungalows already overlooked, narrow access roads in poor condition leading to excess congestion.

Flooding when we have rain. School bus travels this way, traffic would be dangerous.

This would be our second choice but not for an enormous development

Suitable for a small number of houses but not a big development

This is too much for the village and will ruin the feel of what we have become (too much traffic)

We would like site 4 at rear of Oldfield House to go ahead whatever the outcome.

Too much traffic now, dangerous with all the tractors, cannot keep up road maintenance now, enough houses now, danger with children's bus stop.

Worst choice by some way. Wyson is already congested and adding extra traffic to such a narrow lane that already has traffic issues seems daft. Paul Ross's suggestion that his site 4 be considered separately with an access between two bottlenecks is even dafter.

The lane between the junction with Wyson Lane and the Salwey Arms is too narrow now, with all the traffic and the enormous farm vehicles that thunder along it every day, to accommodate two more entrances which would be needed for sites 4 & 5. It is even more dangerous for pedestrians. Site 4 – When Oldfield House was built, no backland building was allowed. Also the proposed entrance will be a great nuisance to the close neighbours properties.

Poor access. Disruptive to many residents, too much traffic. Already strained sewerage systems. Poor choice.

Strongly opposed. Narrow lane already congested, children's bus stop already on narrow lane, do not need further traffic. Causes significant disruption to a large number of existing residents

Poor option

Would greatly impact the traffic on a very narrow lane, also would be difficult for drainage as it is not near a water course.

Yes – infill not making the village bigger, hidden behind other houses, has playing field at top of avenue, no flooding issues.

How will these be accessed. Do not want additional traffic through Wyson Avenue.

The village sewerage system seems to be overloaded already and also roads through the village are narrow and in poor repair, more housing will cause more congestion to both problems.

Best option

These sites have merit.

Wyson Lane would suffer to considerable increase in traffic and disruption

There is enough area of infill with options 1 and 2, this area is not good for access, very poor and dangerous at The Salwey Arms junction, two way traffic into the village causes congestion, any more development here is totally unsuitable.

High risk of flooding, would overlook existing drains.

Site 4 - owners suggest 4 bungalows - 55 houses between sites 4&5 far too high.

We think that both these sites are very unsuitable ie access puts a lot of pressure on to Wyson Lane to the village and Salwey Arms junction is already a death trap without adding more pressure to it. With all these new houses, where will people work-limited employment, no village school.

This is a very good option if access is good enough

This would appear to have least impact on infrastructure.

Not convinced about sites 4 & 5, land should be kept for agricultural use.

Not suitable

Sufficient number of houses and within one village

I would prefer more smaller development throughout, support option 3 site 4 in any development

These sites have been unfairly represented as impression given is single owner. As individual sites they may be more acceptable.

Should not be so many houses and should blend into village not suburbia. Affordable

Why pay for and obtain professional advice re: Wyson too congested and go against it anyway!

Brilliant as in area already populated by families not in flood area

Keep development within Brimfield boundary and allows for development beyond 2031

No forcing more traffic onto Wyson side

Nonsensical to load Wyson Lane with more traffic

No indication of Wyson Lane to assist in working out where these options are. Poor mapping. Such important decisions need much better clarification

General comments

We do not wish to see any more houses built in the village, you would be better off focusing on repairing the roads and lanes in and around the village.

Brimfield small village, no amenities ie small village shop, no bus route where all children that come to live in village go to school as schools are already crowded. Disruption we would have while property being built bad for the environment, trees already been chopped down in readiness for this application. Brimfield already has access issues, potholes everywhere and people use them as short routes to go to Tenbury without the increase of another 55 houses. 55 houses seem a lot for the site.

All this to go on and we do not have no public transport to get about from these areas

Option 1 & 2 and 4 covers maximum number of properties for Brimfield and Wyson neighbourhood of 31 to 34. Any further properties Little Hereford area & shops & post office

Is there no option for opinion on sites 1,2,3,6,12&13?????

Herefordshire Council have stated in the past that all multiple building should be to the West of Brimfield especially as gas services are in that area.

I suggest that you build in Little Hereford rather than Brimfield, since its supposed to be Brimfield & Little Hereford! Why Brimfield?

Where's options for 1,2,3,6,7 ?

Site 1,2,3 I feel are a bad option as access roads are so narrow and wouldn't cope with increase in traffic.

I am a separate home owner to the person who has filled out this form. I have never received a form therefore my comments are: I do not feel Brimfield is a suitable building area. There has been a recent problem with the sewerage and the roads are in poor maintenance comprising of many small lanes. I feel option 1 is the only suitable site if I were to have no choice in whether building was to go ahead. The other options are either too congested or too near to the very dangerous access to the A49 by the Salwey Arms.

Appauling plan

Bottom line is, it would be better for all if none of the above or any other proposed site were considered. We do not want any more developments in Brimfield or Wyson.

Map was very poor and difficult to work out where plots were. We need a better quality map in future.

Why is there no development in Little Hereford

Further information regarding this whole process would be beneficial. Surely it is possible to get something in Grapevine-this might even help to create more interest. The map should have been of better quality given the technological age we live in. the site submissions were probably available for viewing after the majority of forms were returned.

Appendix VI Emergency Flood Procedure

Brimfield and Little Hereford Flood Group

Your Emergency Guide

Help on the Web

Worcestershire County Council	www.worcestershire.gov.uk
Herefordshire County Council	www.herefordshire.gov.uk
Shropshire County Council	www.shropshire.gov.uk
Environment Agency	www.environment-agency.gov.uk
Government UK Resilience	www.cabinetoffice.gov.uk
Other useful web links	www.evaq8.co.uk
	www.floodforum.org.uk

Emergency Contact Phone Numbers

Police Fire Ambulance Eme	rgency	999
Environment Emergency Flo	ood Line	0345 9881188
Electricity Supply Emergence	y	0800 404090
Gas Supply Emergency		0800 111999
Water Supply Emergency	Severn Trent	0800 7834444
	Welsh Water	0800 0520130
Tenbury Community Hospit	al	01584 810643

Brimfield & Little Hereford Flood Group General Enquiries

Chairman	Peter Clements	01584 711817
Vice Chairman	Andy Reynolds	01584 711630

Brimfield Local Emergency Supply of Sandbags		
From Mr D Swain,	Mobile	01584 711484
Little Hereford	wobile	07976 587347

Local Emergency Supply of Sandbags Little Hereford	Parish Hall
Contact Parish Council Clerk	01584 810817

Local Radio Frequencies

BBC Hereford & Worcester 94.7, 104.0, FM BBC Shropshire 90, 95, 96, 104.1, FM

Appendix VII

Severn Trent Water Company response to Parish Council in relation to sewage capacity issues and flooding. April 2014.

"When consulted either by Planning Authorities or developers we undertake a hydraulic assessment of the performance of our sewerage systems and determine whether any improvements are required. We wouldn't commit to investment however until Planning permission was granted, so as to avoid abortive expenditure in areas with speculative development proposals potentially at the expense of other areas with fully committed sites ready to go.

However, in the specific case of Brimfield, I understand your concerns and would firstly like to assure you that foul sewage flows from 25 houses would actually be far less than you might think and are unlikely to necessitate improvements to the system. In terms of additional flow you would be looking at something around 1 litre per second at what we call Design flow - that is 6 times the amount we would expect to see during dry weather. We ask developers to design to 6 times the dry weather flow to allow for peaks in flow and to provide some storage within their system. In reality therefore it would be the equivalent of less than a can of cola entering the sewers each second.

I understand that there have been issues that Severn Trent have dealt with you previously on, mostly regarding serviceability of the system (i.e. blockages causing flooding and surcharge) and also more recently there was a suggestion that flows from the local brook have been known to enter the sewerage system and cause issues at the local pumping station in times of heavy storm. Although not funded to financially contribute to any scheme to prevent this, we have indicated to the local Flood Group that we are fully supportive of any such initiative and are happy to work with them in an advisory capacity going forwards.

If any developments attempted to connect surface water to a drainage system we would strongly resist in the first instance unless it could be demonstrated that there was absolutely no alternative for them. Adding surface water into sewers designed to cater for foul flows only increases the risk as you can imagine of foul sewers flooding under storm conditions. We would seek to attach planning conditions relating to the discharge of surface water flows to give us the opportunity to enforce this through the planning process - although as above that would rely to some extent on the Local Planning Authority keeping us informed of upcoming sites.

If the worst did happen, and any upcoming development was to cause or exacerbate any issue in the area, Severn Trent would have a duty to carry out investigations and programme in investment or some form of mitigation to alleviate the issues, so either way the responsibility sits with Severn Trent.

In answer to your specific questions firstly, there are no plans to carry out any significant improvements in Brimfield at this time. As upcoming development proposals firm up we will investigate further and work with developers and the Local Planning Authority to make sure that the impact of new development is managed and Severn Trent provide any necessary capacity improvements, although it's unlikely given the number of properties proposed that any would be required."

Appendix VIII

Bibliography

Brimfield and Little Hereford Parish Plan, Brimfield and Little Hereford Group Parish Council, 2012 <u>http://www.brimfield-and-little-hereford.co.uk/wp-content/uploads/2014/04/BWLH-Community-</u> <u>Plan-Full-Version-2709131.pdf</u>

Census 2011, Neighbourhood Statistics http://www.neighbourhood.statistics.gov.uk/dissemination/

Green Infrastructure Strategy for Herefordshire, Herefordshire Council, 2010 <u>https://www.herefordshire.gov.uk/planning-and-building-control/planning-policy/local-plan-</u> <u>evidence-base/green-infrastructure-strategy-2010-and-study-2008</u>

Herefordshire Farmstead Assessment Framework <u>http://www.english-heritage.org.uk/publications/wm-county-summaries/569611/</u>

Herefordshire Local Plan Core Strategy 2011 - 2031 Submission Publication, 2014 <u>https://www.herefordshire.gov.uk/corestrategy</u>

Herefordshire Unitary Development Plan (UDP), Herefordshire Council, 2007 <u>https://www.herefordshire.gov.uk/planning-and-building-control/planning-policy/unitary-</u> <u>development-plan</u>

Local Affordable Housing Needs Survey for Brimfield Parish, Herefordshire Council, 2012 <u>http://www.brimfield-and-little-hereford.co.uk/</u>

National Planning Policy Framework (NPPF) <u>https://www.gov.uk/government/uploads/system/uploads/attachment_data/file/6077/2116950.pd</u> <u>f</u>

Natural England, National Character Area NCA 100 Herefordshire Lowlands http://publications.naturalengland.org.uk/publication/4827527503675392?category=587130

Rural Settlement Hierarchy Background Paper, 2010 https://beta.herefordshire.gov.uk/media/5358051/Rural_Settlement_Hierarchy_Paper_November_ 2010(3).pdf Study of the Housing and Support Needs of Older People in Herefordshire, 2012, Peter Fletcher Assocs and Arc4

https://www.herefordshire.gov.uk/media/1740855/Housing_older_people_study_final_report.pdf



Brimfield and Little Hereford Group Parish Council



July 2015