Herefordshire Council









herefordshire.gov.uk

# Herefordshire Council

# Part 2 – Testing Programme Final Outputs

**Documentation index** 

Herefordshire Council Guidance Notes

What is a Design Code Guidance Note


() Count






This guidance note explains what a design code is, an explanation of the 10 characteristics of well-designed places and the coding process

#### Context – Cultural Heritage Guidance Note




This guidance note explains how to access historic environment and cultural heritage data hold by Herefordshire Council Archaeology team.

# **Context Mapping Guidance Note**




This guidance note explains the mapping information available via Herefordshire Council and Hoople GIS.

# Context Landscape and settlement setting Guidance Note



This guidance note signposts users to available information to help define the historic character of their area, This includes Landscape Character areas and settings, historic landscape characterisation and different types of settlement patterns in Herefordshire.

### Community Engagement techniques Guidance Note



This guidance note sets out different types of methods to engage the community in the design coding process.

#### Herefordshire Council Information and Worksheets

#### Built form and Identity Part A information guide



This information guide explains the design characteristics that helps to explain character, identity and built form of a place.


## Built form and identity Part B worksheet

Council




This worksheet sets out a template for parishes to use when assessing the village character, identity and built form of their area.

# **Movement Information Guide**



The Movement information guide explains the characteristics to help to explain movement and transport in your area and gives examples, this accompanies the Movement worksheet.

# Movement Worksheet example



This worksheet example accompanies the movement information guide; this shows an example of how to assess transport movement in your area.

## Nature and Open Space Information Guide



This information guide explains the characteristics to help to explain nature and open space in your area and gives examples; this accompanies the nature and open space worksheet.


#### Nature and Open Space worksheet



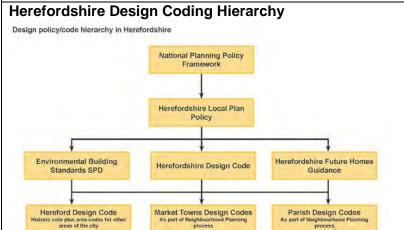
This worksheet example accompanies Nature and Open Space information guide, this shows an example of how to review and assess open space and natural spaces in your area.

Herefordshire Council Design Pilot Support Documentation

#### **Pilot Case Study Consultation Statement-**




This report summarises the consultation and engagement undertaken as part of that pilot and lessons learnt.




This sets out the hierarchy for design coding in Herefordshire and lists the different documents that will focus on the various grain and scales of the Herefordshire code.

#### Characteristics hierarchy table



This table sets out the different documents being developed to implement model design codes in Herefordshire and how the 10 characteristics of well-designed places could be included at different grains in different places



Sets out the level of service Herefordshire Council will provide to assist town and parish council in the local design coding process.





This sets out extracts from the EBS SPD, this document focuses on sustainable and low carbon building design, surrounding environment and use. This document will be used to inform the Herefordshire Countywide Design Code.


# Herefordshire Future Homes extracts

는 Handsteiner HEREFORDSHIRE FUTURE HOMES

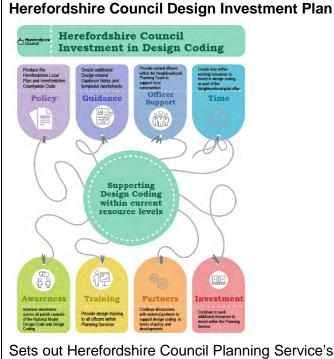


Extract from Herefordshire Future Homes, a guidance document produced to guide low carbon council built homes in Herefordshire. This document will be used to inform the Herefordshire Countywide Design Code.


#### **Draft Hereford Design Code extracts**



Hereford Design Guide sets out design guidance in Hereford City and its historic core. This is currently being reviews to in with the National Model Design Code.



Sets out Herefordshire Council Planning Service's investment plan for design coding in the future. This details how we will support design coding in Herefordshire during the next plan period 2021-2041.



List of potential future guidance notes to be developed to assist in the design coding process for parish and town councils. These will be beyond the pilot submission period.