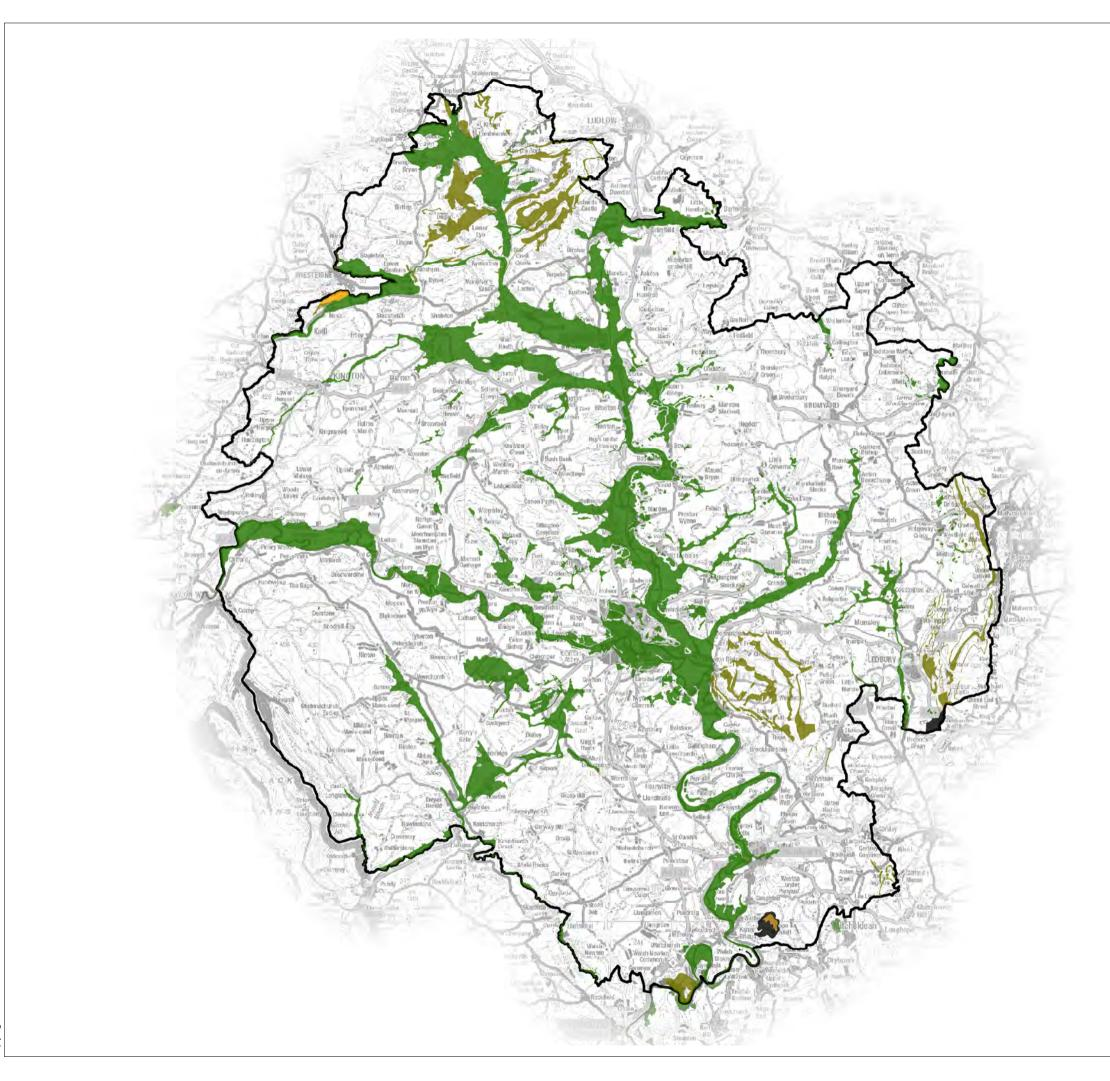
hendeca

Spatial Context and Sites Report

Annex C

HEREFORDSHIRE MINERALS AND WASTE LOCAL PLAN DRAFT PLAN

Hendeca NOVEMBER 2018



Herefordshire Minerals and Waste Local Plan

Figure C.1 Mineral resources in Herefordshire


Mineral Reserves

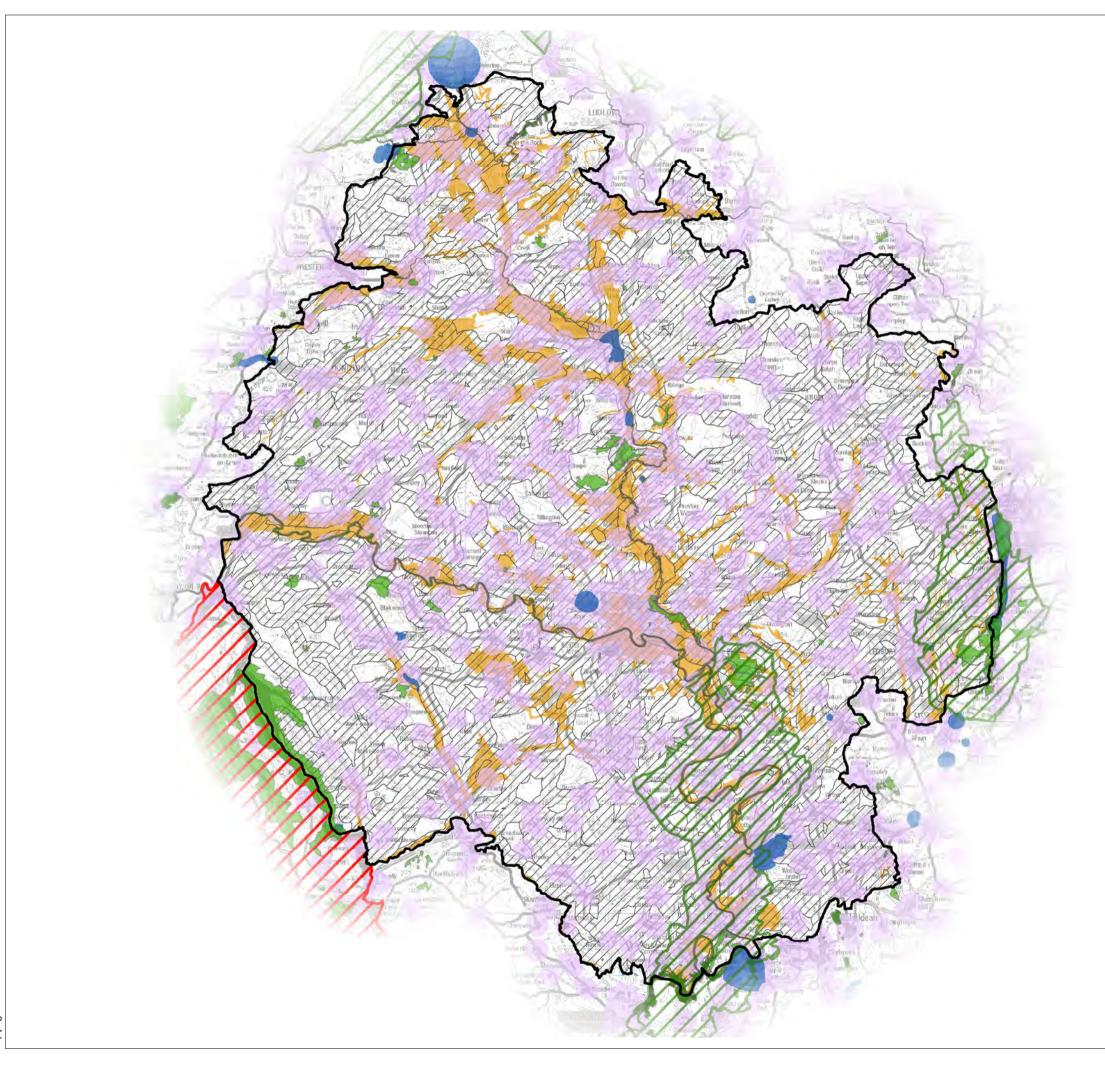


Limestone (including dolomite)

Sandstone: Pre-Cambrian, Ordovician, Silurian Greywacke

Superficial sand/gravel





Herefordshire Minerals and Waste Local Plan

Figure C.2 Constraints data applied to mineral resource

Mineral Reserves (BGS Geology) Brecon Beacons National Park AONB Natura2000 Sites UK Ecological Designations Source Protection Zones

Built Up Areas 500m Buffer

Road Access

