

# Sustainable Modes of Travel to School Strategy



February 2018

# **Executive summary**

This Sustainable Modes of Travel to School strategy (SMOTS) outlines how we propose to promote and facilitate sustainable travel to and from schools through road safety education, school engagement and infrastructure delivery. This SMOTS strategy applies to all pupils of a compulsory school age attending educational facilities within Herefordshire.

This document sets out the policy and strategic context, and the vision and objectives that we aim to deliver with the SMOTS strategy. In the development of the strategy we collected and analysed travel, health and accident data and undertook an audit of existing walking and cycling infrastructure near schools.

#### The vision for the SMOTS strategy is:

"To have a fully integrated transport system where every pupil within Herefordshire, where appropriate, has the option to travel to and from school through active travel choices, improving health, safety and reducing reliance on short distance car journeys"

The SMOTS strategy objectives we propose are to:

- Improve the safety of pupils and parents;
- Improve the health and well-being of pupils; and to,
- Reduce congestion during peak times.

To understand the travel habits of pupils in Herefordshire we have used school census data from 2011 as to how pupils normally travel to and from school. Earlier this year we collected accident and health data and established the extent and type of walking and cycling infrastructure near schools and why pupils used the various travel modes. Our findings included:

- In 2011 31% of pupils travelled to school by car whilst 39% walked and 1% cycled. A further 21% used the bus, comprising both public bus services and those provided by the council;
- 16 schools have 20mph limits in the immediate vicinity;
- 75 schools have cycle racks and 17 schools have parent waiting shelters;
- The council provides bus transport for 3,318 pupils with 284 paying for vacant seats;
- 23% of pupils in reception year and 34% of pupils in year 6 are overweight.

We highlight the extensive program of schemes and projects that we deliver:

- Bikeability specialist cycle training from the basics of balance and control to independent journey planning;
- Road safety education and school crossing patrols undertaken by our road safety unit, delivering education talks and practical sessions to schools;
- Access fund projects funded by the Department for Transport to encourage behaviour change; and
- Hereford transport packages major infrastructure projects taking place in Hereford, likely to include walking and cycling measures.

We set out how we propose to deliver both capital and revenue schemes through an action plan. We describe an appraisal framework used to prioritise capital schemes to ensure we make the best use of limited resources to target schools with the greatest need and where we can achieve significant behaviour change.

Key performance indicators and targets are set to measure how we perform and deliver against our objectives. A monitoring program to measure against these key performance indicators has been set. The monitoring includes:

- Hands-up surveys in schools;
- Number of casualties from collisions near schools;
- Number of schools with up-to-date travel plans; and,
- Peak period traffic flows.

# **Contents**

1.	Introduction	5
	Herefordshire	5
2.	Vision and objectives	7
3.	Legal, policy and strategic context	7
	Education Act 1996	7
	National and local strategies and policies	7
	Local Transport Plan 2016-2031	8
	Hereford transport strategy	9
	Travel to school policy	9
4.	Current trends	9
	Current travel habits	9
	Transport infrastructure	10
	School travel plans	10
	Travel to school provision	10
	Accidents near schools	11
	Health data	12
	Summary and conclusion	12
5.	Current intervention programs	12
	Bikeability	12
	Road safety education and school crossing patrols	13
	Access fund	13
	Annual plan	13
	Developer contributions (Section 106)	14
	Highways management	14
	Public Health	14
6.	Funding and Action Plan	14
	Funding	14
	Action plan	15
7.	Risk Management Plan	17
8.	Targets	18
9.	Monitoring and evaluation	19
10.	Consultation	20
	Appendix 1- Home to school transport policy	21
	Appendix 2- School infrastructure audit results	27

# 1. Introduction

This Sustainable Modes of Travel to Schools (SMOTS) strategy describes how we propose to promote and facilitate sustainable travel to and from schools, through road safety education, school engagement and infrastructure delivery.

The SMOTS strategy applies to travel by pupils of compulsory school age to and from any school within the county. By promoting and facilitating sustainable travel we can contribute to:

- Reducing traffic congestion and accidents;
- Improving health and well-being and air quality.

#### This document sets out:

- The legal, policy and strategic context which has helped shape our SMOTS strategy;
- Our vision and objectives for school travel;
- Pupil travel patterns;
- Barriers to sustainable school travel;
- How we propose to improve transport in the future; and,
- Proposed key performance indicators and targets.

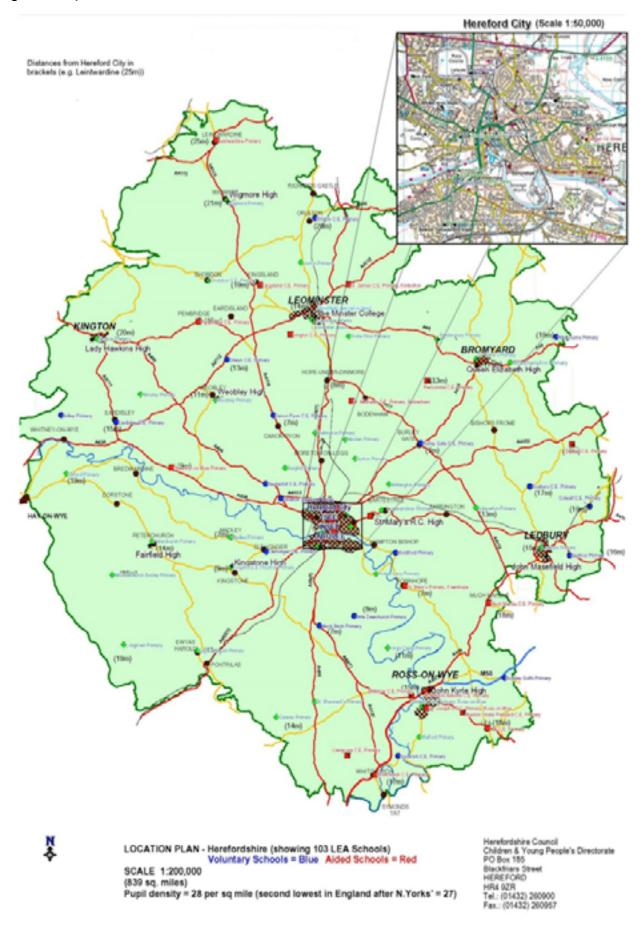
Consideration will need to be given to those pupils that travel from outside the county to schools within the county. These pupils still need to be catered for to ensure they have appropriate access to our schools.

#### Herefordshire

Herefordshire is a predominantly rural county and has a population density of 86 people per square kilometre, which is the fourth least densely populated area in England. This means that the journey to school is often long and can only reasonably be made using busy rural roads which are often unsuitable for walking and cycling.

There are 79 primary schools, 15 secondary schools and 3 special education schools in Herefordshire. Currently, there are 23,013 pupils (school census 2015) in all local authority and academy schools. The school years' with the biggest population are years 1, 2 and 3 (school census 2015). 17% of the population within Herefordshire is under 16. In January 2016 there was a net positive import of 248 pupils coming from neighbouring authorities to schools within Herefordshire (Department for Education 2016).

Figure 1 - Map of Herefordshire and school locations



# 2. Vision and objectives

The vision and objectives set out below has been drawn from national and local policies and strategies. The SMOTS strategy objectives reflect objectives contained in the Local Transport Plan (LTP) and the Local Plan Core Strategy. The vision is:

"To have a fully integrated transport system where every pupil within Herefordshire, where appropriate, has the option to travel to and from school through active travel choices, improving health, safety and reducing reliance on short distance car journeys"

To help deliver this vision we have set the following strategy objectives:

- To improve the safety of pupils and parents through targeted road safety initiatives to educate pupils and by delivering walking and cycling schemes near schools.
- 2. To improve the health and well-being of pupils promote the benefits of sustainable travel through delivery with our partners in public health.
- 3. To reduce congestion by encouraging and facilitating sustainable travel we will reduce private car use.

# 3. Legal, policy and strategic context

## **Education Act 1996**

The Education Act 1996 placed a statutory duty on local authorities to produce a strategy to promote and facilitate sustainable modes of travel to schools. To comply with the Act a local authority must undertake the following activities:

- Assess the travel and transport needs of children and young people;
- Audit the infrastructure to support sustainable school travel;
- Have a strategy to develop infrastructure to support travel needs of pupils;
- Promote sustainable travel and transport to and from school; and,
- Publish a SMOTS strategy on their website by 31 August each year.

The School Standards and Framework Act (1998) introduced the concept of parental choice for school attendance which significantly changed pupil travel habits away from walking and cycling to more car based forms of transport.

# National and local strategies and policies

In addition to the Education Act 1996, the SMOTS strategy has also been developed to deliver a number of national and local policies. Some of the national policies, guidance and strategies relevant to SMOTS include:

- 'Cycling and walking investment strategy', Department for Transport (April 2017);
- 'Everybody active every day: a framework to embed physical activity into daily life', Public Health England (October 2014); and,
- 'Walking and cycling: local measures to promote walking and cycling as forms of travel or recreation', NICE (November 2012).

Of particular relevance is the Home-to-school travel and transport statutory guidance published by the Department for Education in 2014. The guidance states that:

'Local authorities should, in large part, base their assessment of children and young people's travel and transport needs on the data provided by schools or colleges, often contained within school travel plans. Effective school travel plans, updated as necessary, put forward a package of measures to improve safety and reduce car use, backed by a partnership involving the school, education, health and transport officers from the local authority, and the police. These seek to secure benefits for both the school and the children by improving their health through active travel and reducing congestion caused by school runs, which in turn helps improve local air quality'.

In the light of this guidance we used school travel plans to form our understanding of schools' needs for sustainable travel infrastructure and activities for inclusion in this strategy.

In addition to the national policies, the strategy will deliver against a number of local policies and contribute to the delivery of local objectives. The local policies and plans adopted by Herefordshire Council, that will be supported by the strategy include:

#### • Corporate Plan 2016-2020:

• "Keep children and young people safe" is a priority for the Corporate Plan.

#### Local Plan Core Strategy:

• Supporting access to schools in more sustainable locations and by ensuring that new developments acknowledge the transport needs of pupils.

#### • Local Transport Plan 2016-2031:

• Establish the existing and potential demand for sustainable school transport and what schemes and other initiatives should be delivered to facilitate that demand.

#### Health and Wellbeing Strategy:

• Ensure that children and young people are fit and well, including keeping all children safe.

## **Local Transport Plan 2016-2031**

The Local Transport Plan (LTP) was formally adopted by the council in March 2016. The LTP objectives comprise:

- Enabling economic growth;
- Providing a good quality transport network for all users;
- Promoting healthy lifestyles;
- Making journeys easier and safer; and,
- Ensuring access to services for those living in rural areas.

The SMOTS strategy will help deliver these objectives by:

- Promoting the use of and facilitating sustainable travel;
- Improving the network for journeys to and from school;
- Improving safety;
- Reducing congestion; and,
- Helping those in rural areas to access education.

# Hereford transport strategy

A priority for our LTP is to reduce congestion in Hereford, particularly during term time when traffic conditions are noticeably worse than during the school holidays. Short distance car journeys, including those to and from school, are a significant contributor to congestion in Hereford. Our transport strategy for Hereford includes improvements to network operation, which will be delivered through infrastructure schemes, in combination with behavioural change projects which include school travel plans.

# Travel to school policy

The travel to school policy in its current form is contained at Appendix 1. Currently we provide 15% of the Herefordshire pupil population with transport to and from school.

We also provide arranged transport for post 16 college and sixth form students; this is an addition to our statutory duty. We do this through financial support for students aged 16-19 travelling to and from schools and colleges within the county.

Herefordshire also runs a Vacant Seat Payment Scheme (VSPS). This scheme means that a pupil who does not meet the free 'travel to school' criteria can pay to have a seat on a bus that is not being taken by another pupil who is eligible for free transport. This service could be withdrawn at any time, if the seat is required by a pupil that is entitled to free transport.

Further details on pupil numbers travelling on transport services arranged by the council can be viewed in Section 4.

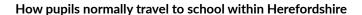
# 4. Current trends

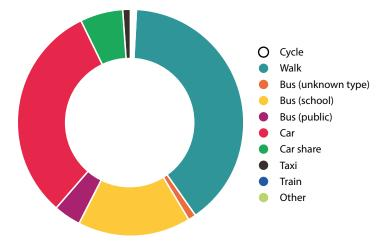
To understand the needs of the pupils within Herefordshire we undertook data collection to establish current travel habits and the reasons for them, the location and types of infrastructure in the vicinity of schools, the number of accidents and statistics on pupil health.

#### **Current travel habits**

To understand the demand for travel on the network we have used the school census data that was collected on a term by term basis. The school census data collection process was a requirement of the Department of Education. Schools with an adopted travel plan were required to provide how their pupils access the schools; however, this data has not been required for collection since 2011. Figure 2 outlines how pupils normally travelled to school within Herefordshire in 2011.

Figure 2- percentages of how pupils normally travel to school from school census 2011





Across Herefordshire, in 2011, walking was the dominant mode choice with 39%, 31% used the private car, 1% cycled and 6% car-shared to schools. 20% used the bus, 16% via local authority provided buses and 4% on public services.

This data has not been updated since 2011 as the question was removed from the school census. The data also does not give information on the distances that pupils travel or why pupils use this mode to access schools.

## **Transport infrastructure**

We have undertaken 'desktop' infrastructure audits to establish the availability of walking and cycling infrastructure in the vicinity of schools. We did this using Google Earth and Street View. The full results from this audit can be viewed in Appendix 2. Findings from the audit included:

- 16 schools have 20mph limits in the immediate vicinity;
- 65 schools have zig-zag "School keep-clear" markings
- 14 zebra crossings, 15 pelican crossings and 8 toucan crossings;
- Cycle racks available at 75 schools;
- 17 schools have parent waiting shelters; and
- 14 schools have traffic calming measures.

## School travel plans

Currently 60% schools have a travel plan. Appendix 2 contains a list of schools that have travel plans and the date when they were drafted.

As the majority (64%) of travel plans are outdated (>3 years old) we will continue to promote school travel plan production and work with our delivery partners to update school travel plans.

# Travel to school provision

We transport 3,318 pupils to schools within Herefordshire. Of these 284 are through our VSPS and 504 receive transport on grounds of hazardous routes. 3,013 pupils receive free transport to school. Approximately 15% of all pupils within Herefordshire are on local authority arranged transport, either through free transport or through the VSPS.

504 pupils receiving transport as their routes to school have been deemed hazardous is a significant number of pupils, at a time when budgets are stretched this adds significant additional pressure. We will investigate and address these issues where appropriate and feasible.

Table 1 below shows pupil population densities in English counties. Herefordshire has the lowest secondary school pupil density with 0.045 pupils per hectare. This low density, and the implied long distances between schools and homes, is a significant challenge in the provision of adequate transport for pupils

Table 1 - Secondary pupil population density

Authority	Area (ha)	Secondary schools	Secondary pupils	Av pupils/ sec school	Av area (ha)/ sec school	Secondary pupils per ha	SEN schools	SEN pupils	Av pupils / SEN sch	Av area (ha) / SEN school	SEN pupils per ha
Herefordshire	217,973	15	9,805	654	14532	0.045	4	296	74	54493	0.0014
Bath & NE Somerset	34,574	14	12257	876	2470	0.355	3	407	136	11525	0.0118
Central Bedfordshire	71,566	32	20573	643	2236	0.287	4	492	123	17892	0.0069
Cheshire W & Chester	91,666	19	16659	877	4825	0.182	10	828	83	9167	0.0090
Cornwall	354,619	32	30,935	967	11082	0.087	5	380	76	70924	0.0011
East Riding	240,768	18	21,310	1,184	13376	0.089	3	296	99	80256	0.0012
Isle of Wight	38,016	8	7391	924	4752	0.194	3	262	87	12672	0.0069
Lincolnshire	592,062	54	48,055	890	10964	0.081	20	1679	84	29603	0.0028
Norfolk	537,056	51	47,745	936	10531	0.089	11	1199	109	48823	0.0022
N Lincolnshire	84,631	13	9,355	720	6510	0.111	2	262	131	42316	0.0031
N Somerset	37,379	11	12393	1,127	3398	0.332	3	263	88	12460	0.0070
NE Lincolnshire	19,184	10	8779	878	1918	0.458	2	296	148	9592	0.0154
North Yorkshire	803,761	44	38,405	873	18267	0.048	12	765	64	66980	0.0010
Rutland	38,152	3	2,625	875	12717	0.069	1	9	9	38152	0.0002
Shropshire	319,730	22	16,600	755	14533	0.052	2	435	218	159865	0.0014
Somerset	345,055	39	31,000	795	8848	0.090	8	525	66	43132	0.0015
S Gloucestershire	49,695	17	16429	966	2923	0.331	4	388	97	12424	0.0078
Suffolk	380,018	60	46,285	771	6334	0.122	9	977	109	42224	0.0026
Wiltshire	325,534	29	29,590	1,020	11225	0.091	6	554	92	54256	0.0017

## Accidents near schools

We have gathered accident data to establish the number of accidents in the vicinity of schools using the following criteria:

- Casualty aged between 0-19;
- Accidents in the AM (7am-10am) and PM (3pm-7pm) peak hours;
- Locations of the incidents; and,
- Within the last five years.

In total, 210 casualties were recorded of which 34 casualties were involved in an accident which was classified as serious.

Below is a table highlighting the number of accidents over the last 5 years:

Table 2- number of accidents per year in Herefordshire.

Year	Total accidents	Serious	Slight
2011	54	6	48
2012	46	7	39
2013	43	7	36
2014	29	3	26
2015	38	11	27
Total	210	34	176

As a part of our ongoing commitment to reduce all accidents within the county, there is a review into accident causation and how we mitigate accidents to reduce the number and severity of casualties.

## Health data

Public Health England collects a large amount of data on the health and activity levels of the population. In 2015/16, 22.8% of Herefordshire pupils in reception year were considered overweight (9.8% were considered obese) rising to 33.8% for the pupils in year six (19.8% were considered obese). Nationally, the obesity figure is 9.3% for pupils in reception and 19.8% for pupils in year six. This is a significant number of pupils and is likely to lead to additional pressure on the health system. The levels seen in Herefordshire are considered to be similar to the national average.

## **Summary and conclusion**

The data described above provides a useful insight into school travel behaviour, health, accidents and the availability of walking and cycling infrastructure near schools.

The data shows that walking is the most common mode of transport to and from schools, with car use making up a smaller proportion of mode share. Distance is likely to be the dominant reason why pupils are transported to school by car although safety concerns are also relevant.

The school infrastructure audits provided information on existing conditions and the extent to which there are gaps in walking and cycling infrastructure for home to school journeys.

# 5. Current intervention programs

We run various engagements with schools to encourage pupils to walk and cycle whilst educating them in road safety awareness. The programs include Bikeability, road safety education and the delivery of behavioural change projects funded by the Access Fund. We also anticipate delivering infrastructure through the Annual Plan, Hereford transport packages, developer contributions (Section 106) and other capital funds which we bid for as and when the opportunities arise.

# Bikeability

Bikeability is a national initiative that is funded by the Department for Transport and administered by local authorities. Bikeability provides three levels of cycle training. Each level varies in what it covers and ranges from the basics of balance and control to journey planning and independent travel.

We are currently delivering Bikeability to a number of schools. In 2015/16 we delivered Bikeability to 1,199 pupils (1,084 for Bikeability level 1 and 115 for level 2). We will continue this initiative as long as funding is available from central government.

## Road safety education and school crossing patrols

Road safety education to schools is delivered by our Road Safety Officers. These officers deliver education to schools within the county. Talks are delivered to pupils in key stage one, year 6, year 7 and year 8 covering road safety education. Pedestrian training is also delivered to primary school pupils. We offer both practical and theory pedestrian training to primary school pupils.

We provide support for the initiative Crucial Crew, which is a multi-agency event aimed at year 6 pupils. The initiative delivers different messages on personal safety including road, water and fire safety to key stage two pupils over a two week period. In 2015/16 this was attended by 63 schools from the county and is organised by West Mercia Police.

We deliver a pre-driver and passenger event to year 11 pupils called Dying to Drive. This is aimed at improving pupils' awareness of the dangers of unsafe driving.

We currently arrange and support the use of school crossing patrols within the county. There are a total of 12 school crossing patrols. Of these 6 are funded directly through the council with a further 6 funded by the schools.

### Access fund

In 2016 Herefordshire was awarded £1.5m from the Department for Transport (DfT) Access Fund. The grant provides us with three years of funding for behavioural change projects. Under the banner of Destination Hereford behavioural change projects will be delivered directly to schools through a delivery partner on our behalf. At the current time this partner is Sustrans. The program is a mixture of both practical and theory activities that aim to encourage and enable long term behaviour change.

Some of the activities include bike and scooter skills, maintenance, bike clubs, walking initiatives, assemblies, class talks, integrating active travel within the curriculum and travel plan writing. Sustrans work with our road safety unit on the junior road safety initiative and provide holiday clubs as part of their delivery program.

They also undertake some minor monitoring with the schools, including hands up surveys and bike counts. A report is submitted at the end of every school year on the achievements and travel choices.

# Annual plan

The annual plan is the process by which we in partnership with our delivery partner (Balfour Beatty Living Places) set out our programme for work on the transport network for each year. Schemes that need to be included in the annual plan must meet a number of criteria to ensure the schemes fit against the objectives set out in the LTP. Some of these considerations include:

- Safety;
- Environmental;
- Socio-economic;
- Risk;
- Stakeholder engagement; and
- Whole-life costs.

The schemes are fed through community consultation with county councillors and parish councils. This is normally undertaken by the locality stewards. Schemes highlighted in the Neighbourhood Development Plans also feed into the annual plan. During the development of the annual plan key stakeholders are consulted to ensure the appropriate schemes are taken forward.

## **Developer contributions (Section 106)**

Infrastructure improvements can be delivered in the vicinity of schools through developer contributions. We use school travel plans to establish the needs of schools to ensure that when developments come forward we have the information available to use developer contributions to improve walking and cycling infrastructure on routes to and from schools.

The design and implementation of sustainable transport measures is in line with the policies and objectives set out in the Core Strategy, LTP and the SMOTS strategy. We also ensure that the transport requirements of schools are contained in Neighbourhood Development Plans.

## Highways management

Herefordshire Council's Transport Asset Management Plan (TAMP) and asset management policy set within the Local Transport Plan 2016-2031, outlines how highways maintenance is delivered within the county. The document is available to view on the Herefordshire Council's website.

Whilst the TAMP does not refer to schools as having a direct influence on how the network is prioritised for maintenance, the location of the school would be part of the wider considerations used in programme development and delivery.

## **Public Health**

Public Health England has an extensive list of initiatives aimed at children and young people to improve their health and wellbeing. The 'Change4Life' initiative covers many areas from eating habits to physical activity. 'Change4Life' encourages people to make small changes in their daily lives including walking and cycling to schools. There are a number of materials available to schools to encourage this behaviour change.

# 6. Funding and Action Plan

# **Funding**

We will continue to work with our delivery partner Balfour Beatty Living Places (BBLP) to ensure that any opportunity to improve the sustainable travel network is delivered through the annual plan.

We engage with internal colleagues and delivery partners to maximise any opportunity to make improvements to sustainable travel schemes when funding becomes available.

For revenue projects we will continue to bid for government funding. We will build on our previous successful delivery from our Local Sustainable Transport Fund, Transition Fund and the recently awarded Access Fund. For capital projects we will continue to engage with planning colleagues to ensure that any Section 106 funding which becomes available is used to improve routes to schools. To ensure that Section 106 funding is available for walking and cycling schemes, there needs to be a clear and demonstrable link between the policies and priorities set within the Local Plan Core Strategy and the LTP, and the need for specific walking and cycling schemes.

The South Wye Transport package and Hereford Transport Package could provide funding to improve walking and cycling infrastructure for schools in Hereford.

# **Action plan**

To deliver our objectives and vision we have set out below actions that will improve the provision of sustainable transport in Herefordshire:

Ref	Action	Status	Timescale	Responsibility	Stakeholders	Objective
1	Encourage and promote use of park and share/park and cycle sites to access educational facilities	To commence	Short/Medium term	Herefordshire Council sustainable transport officer	Schools, teachers, parents, students	1,3
2	Install bike racks and parent waiting shelters through travel grants	Ongoing	Short/Medium	HC sustainable transport officer	Schools	2,3
3	Improve the number of up to date school travel plans – by engaging with schools through our delivery partner	Ongoing	Short/ Medium	Sustrans schools officer*	Schools, Sustrans, Pupils	1,2,3
4	Engage with our highways asset management teams to ensure maintenance around schools is captured appropriately- including relining or anti-skid surfacing (included in annual plan)	Ongoing	Short to long term	HC Highways and BBLP	Schools, HC, BBLP, parents, pupils	1
5	Continue to deliver Bikeability to schools	Ongoing	Short	Sustainable transport officers	Schools	1,2,3
6	Road safety education-continue our program of engaging with schools to deliver talks and practical sessions	Ongoing	Short	Road safety officers	Schools	1
7	Continue the delivery of our long- term behavioural change projects with schools	Ongoing	Short	Sustrans schools officers*	Schools, Sustrans	1,2,3
8	Forward 'long list' of capital schemes to colleagues in BBLP for consideration in the annual plan process and consider for Section 106 funding and major transport scheme funding. BBLP to also consider 20mph zones in development of the annual plan.	Ongoing	Short	HC Transportation and BBLP	Schools	1,3
9	Provide walking and cycling promotions to secondary schools and colleges of higher education	Ongoing	Short	Sustainable transport officer	School, pupils and college students.	1,2,3
10	Engage bus companies when tendering for services to ensure routes take in schools where feasible, taking into account the needs of pupils accessing schools within the county	To commence	Medium/long	Passenger transport	Schools, bus companies, parents	3
11	Encourage the use and start-up of walking buses or park and stride initiatives	To commence	Medium	Sustainable schools officer, road safety officers	Schools, parents, pupils	2,3

<sup>\*</sup>At the current time these are being delivered by Sustrans, however, future engagement may be undertaken by another company depending on contracts

# Action plan (continued)

Ref	Action	Status	Timescale	Responsibility	Stakeholders	Objective
12	Promote the use of car sharing as a viable way to access schools- by working with schools encourage parents to car share	To commence	Medium	HC sustainable transport officers, road safety officers	Schools, parents, pupils	3
13	When developing the active travel measures for the major transport packages ensure that infrastructure to and from schools are taken into consideration	Ongoing	Long-term	HC transportation and infrastructure delivery	Schools, BBLP, HC	1,2,3
14	Neighbourhood Development Plans- ensure that the needs for schools are accurately captured in the Neighbourhood Development Plans	Ongoing	Short to long-term	Parish councils	Schools, Parish councils, HC, local members	1,3
15	Feed the needs of pupils into the Local Cycling and Walking Infrastructure Plan (LCWIP)	To commence	Short-term	HC	Schools, parents, HC, local members	1,3
16	Request local members support to promote school travel plans and collect data	To commence	Short-term	HC, schools, Local members	Schools, parents	1,2,3
17	Develop a SMOTS implementation plan to test on pilot school.	To commence	Short-term	HC, Schools, local members, parish council	Schools, parents, local members	1,2,3
18	Set-up cross-sector internal working group to develop targets, liaison with schools and data collection	To commence	Short-term	HC, Education, Public Health	HC, schools	1,2,3
19	Review contracts with delivery partner (Sustrans) to ensure their targets are aligned with those in the SMOTS	Ongoing	Short-term	HC, Sustrans	HC, Schools, Sustrans	2,3
20	Annual review- to ensure the action plan keeps up with latest developments and remains fit for purpose we will review the annual plan on an annual basis	To commence	Short to long-term	HC transportation	HC, schools, local members	1,2,3

<sup>\*</sup>At the current time these are being delivered by Sustrans, however, future engagement may be undertaken by another company depending on contracts

Term	Length
Short	<2 years
Medium	2-5 years
Long	>5 years

# 7. Risk management plan

When developing the action plan we have identified a number of risks, below is a table highlighting these risks and their mitigations. The risks, and their mitigation, will be reviewed at each project progress meeting.

1	Risk	Mitigation
2	Pupil travel data is not made available by schools, particularly pupil mode and postcode data. It will not be possible to monitor the effectiveness of the strategy without this data.	Ongoing liaison with schools through the Eco schools officer, Road safety officers, public health and Sustrans school officer to request and assist schools with data collection. Councillors who are school governors have also been requested to highlight the need for schools to provide travel data. Cabinet members have also written to the local MPs to raise the issue with DfE officials.
3	Funding availability.	Funding for the activities and projects set out in the Action Plan will need to come from a range of sources, such as the Local Transport Plan and S106 contributions. For schools in Hereford there is also the potential for funding through the major scheme packages, particularly the Hereford and South Wye Transport Packages. SMOTS projects will also be delivered through the BBLP Annual Plan
4	Poor quality or absent cross directorate working in the Council	The SMOTS strategy is led by the Cabinet members for transport and roads for young people and children's wellbeing. The cross directorate working group will also ensure that transport, education and health issues are included in the development and delivery of the Action Plan.
5	Lack of support from schools for SMOTS projects	Use the communication channels set out in risk 1 above. Identify and attend cross-school meetings to make the case for the SMOTS strategy and the benefits it can bring.

# 8. Targets

To ensure we are achieving our objectives and vision we have set out below a number of Key Performance Indicators (KPI) and associated targets:

Performance	Indicator	Target	Objective
Sustainable transport	The percentage share of pupils using sustainable	Hereford	2,3
	modes of travel to and from school (includes walking, cycling and bus)	Targets to be set*	
	, ,	Market towns	
		5% active mode increase	
		Rural	
		Mode shares to remain the same	
Health	The percentage of pupils considered overweight (including obese)	5% below national average	2
Travel plans	The number of schools with up to date travel plans	80%	1,2,3
Personal injuries	The number of casualties aged 0-19 involved inroad traffic collisions during peak AM and PM periods	Outcome of ongoing safety review	1
Road safety education	Number of pupils engaged in road safety education programmes and training in schools	10% increase on current by 2021	2
Traffic volumes	The number of cars or vans present on the roads near schools at peak AM and PM hours.	Reduction of 5% on 2017 volumes	3

These targets will be periodically reviewed every five years to ensure they are still fit for purpose and realistic.

<sup>\*</sup>Mode share targets and traffic volumes targets for Hereford will be set in line with our Local Transport Plan, South Wye Transport Package and Hereford Transport Package target setting processes.

# 9. Monitoring and evaluation

To ensure we can accurately measure how we are preforming against our KPIs we have set up a number of monitoring and evaluation projects. These will draw heavily on our well established monitoring programmes. We will undertake the following monitoring:

KPI	Monitoring	Frequency
Modal share to and from school	School hands-up surveys- we will work with schools to undertake these surveys on a typical day in a neutral month. We will undertake twice a year (June and October).	Annual
	School travel questionnaire- we will undertake an online survey that will be comparable with the baseline survey to show a like-for-like comparison.	Every 5 years
Health	The data is retrieved from Public Health England. We will work our health colleagues to ensure we are kept up to date.	Annual
Travel Plans	The number of new and updated travel plans completed during the year and copies submitted to us or Sustrans school officers.	Annual
Accidents	Numbers of children (0-19) casualties (slight and serious) are collected by us and will be reported on	Annual
Road safety education	The numbers of children partaking in activities is already collected and reported by us.	Annual
Peak hour traffic flows	We will use our already established traffic counters and will report on the peak period flow for locations near schools for neutral months (May, June, October and November)	Annual

To ensure we are in line with the Education and Inspections Act 2006 we will release an annual update to the SMOTS strategy to outline how we are preforming, what we have delivered and any changes that have been made to the SMOTS strategy (If applicable).

## Review Publish date

Annual review to ensure the SMOTS is fit for purpose Annually by the 31st August

A complete review with data and actions plan updates Every 5 years

# 10. Consultation

In the process of developing the SMOTS strategy parents and schools were approached to establish their needs. Details from the questionnaire have been highlighted in Section 4.

To ensure the SMOTS is fit for purpose and deliverable, we will consult with key stakeholders. These stakeholders will include local members, schools, governors, our delivery partners and other interested parties.

We held a consultation over the period July to September this year when we actively sought responses from the public, schools, local members and Council officers. We promoted the SMOTS consultation through Herefordshire Council's webpages, social media, schools newsletters and member's newsletters. Over the period we received:

- 21 e-mails from members of the public;
- 111 responses to our online social media posts; and,
- Four responses from Council Officers and delivery partners.

The majority of the responses focused on the current transport policies and costs of transport to schools. Some other responses included;

- Concerns over lack of modal shift targets for Hereford;
- Roads too dangerous to cycle on;
- Buses overcrowded;
- Footpaths not adequate;
- Difficult to get schools to co-operate with developing travel plans with incentives;
- Closer working with Public Health; and,
- The need to add some additional text under the highways management section.

In response to the issues raised above we will continue to work with public transport and our delivery partners to raise the profile of the issues raised and ensure they are taken into consideration when planning school transport, maintenance and project planning to ensure that the concerns raised are met.

# Appendix 1 - Home to school transport policy

# Home to school transport policy

- 1. Roles and responsibilities of parents
- 1.1 Parents and carers have a legal responsibility to ensure that their children attend school regularly.
  This includes arranging travel to and from school, meeting the costs of this and accompanying their child as necessary.
- 1.2 It is the responsibility of the parent or carer to accompany a child (or arrange suitable supervision) as necessary when walking to and from school, including to and from a provided transport pick-up and set-down point, unless such arrangements form part of the provision arranged by the local authority. Passenger assistants will only be supplied on provided transport arrangements where they are necessary to meet a child's individual needs.
- 1.3 In some cases, the Council has a legal obligation to provide suitable free school transport. This will be provided in the most cost-effective and appropriate way for children's needs. This policy sets out the categories of eligible children, the provision offered, circumstances when assistance is not provided and how to appeal against a decision.
- 2. Statutory provision of transport by the local authority
- 2.1 Travel assistance from home to school will be provided for pupils who meet all the following criteria:
  - Live in Herefordshire
  - Are of compulsory school age (i.e. 5 to 16 years), and extended in Herefordshire to include 4 year olds
  - Attend their nearest suitable primary or secondary school, located in England, or their nearest suitable primary or secondary school, if located in Wales
  - Live over 2 miles from school if below the age of 8, and over 3 miles from school if aged between 8 and 16
- 2.2 In addition, there are some additional entitlements for pupils from families with low incomes (see Section 5).
- 2.3 The Department for Education (DfE) defines the 'nearest school' as the nearest qualifying school with places available that provides education appropriate to the age, ability and aptitude of the child, and any special educational needs that the child may have.
- 2.4 Where a pupil attends a school that is not the nearest available school, as a result of parental preference, transport will not normally be provided.
- 2.5 For distances below those described above, transport will not be provided, as the route is considered to be within the statutory walking distance. These distances are measured by the shortest available walking route (from home address to nearest school gate) using our geographical information system, taking account of public footpaths, along which a child, accompanied as necessary, can walk reasonably safely.
- 3. Pupils unable to attend their nearest school due to over-subscription
- 3.1 Where a pupil is unable to obtain a place at their qualifying school because it is over-subscribed, travel assistance will be provided to the next nearest school that has an available place, provided that it is more than the statutory walking distance from the home address.

### 4. Children living at more than one address

4.1 Transport entitlement is assessed using the usual home address for each child; that is where they live for the majority of time. If time is split equally between two addresses, then the address of the parent in receipt of child benefit will be used.

#### 5. Families on low incomes

- 5.1 Children from low income groups (defined as being entitled to free school meals or a family in receipt of the maximum level of Working Tax Credit) have the following additional entitlements to transport free of charge:
- For secondary-aged children aged 11-16, the entitlement to free transport is increased to any one of three nearest schools, where these are between 2 and 6 miles from home.
- Primary aged children of 8 and above (years 4 to 6) attending their nearest suitable school that is more than 2 miles from home are entitled to free transport.
- Where a parent or carer expresses a preference for a school based on religion or belief, then a child aged 11-16 is eligible for free transport to the nearest suitable school if they live between 2 and 15 miles of the school.
- 5.2 Eligibility for transport support provided under the low income criteria above will be reviewed on an annual basis
- 6. Children unable to walk to school by reason of their special educational needs (SEN), disability, or mobility problem (including temporary medical conditions)
- 6.1 Where a child attends their nearest suitable school, which is within statutory walking distance, but is unable to walk there (accompanied as necessary), they will be eligible for transport assistance.
- 6.2 Applications in this category will be considered on a case-by-case basis and will require evidence from a medical professional and assessment of need. Evidence of factors such as receipt of certain disability benefits may also be requested to assess the level of need.
- 7. Children unable to walk to school in safety because the route is classed as hazardous
- 7.1 Where a child is attending their nearest school, which is within statutory walking distance, but the nature of the route is such that a child cannot be expected to walk (accompanied as necessary) in reasonable safety because it contains exceptional hazards, they will be eligible for transport assistance.
- 7.2 In order for a route to qualify in this category, it must have been assessed and classified as an unsafe walking route by Herefordshire Council. Assessments take into consideration factors such as the age of the child, vision for pedestrians and motorists, the volume and speed of traffic, street lighting, potential risks on the route, width of the road and the existence of footways.
- 7.3 Assessments do not take account of issues of personal security, as it is the responsibility of a parent or carer to accompany their child as necessary when walking to and from school.
- 7.4 Such routes will be reassessed by the local authority periodically.
- 8. Discretionary provision of transport assistance
- 8.1 In addition to the statutory duty to provide transport assistance to the eligible pupils outlined above, the local authority will exercise its discretion to provide transport to pupils as follows.

#### Permanent exclusions or managed moves

8.2 Where a child changes school as a result of a permanent exclusion or managed move, then transport assistance will be provided if the school is beyond the statutory walking distance and the local authority agrees with the preference.

#### House moves

8.3 Where a pupil in receipt of free transport moves house and continues to attend the same school, but that school is no longer the nearest, then transport assistance will no longer be provided.

#### **Exceptional Circumstances**

- 8.4 Transport assistance may be provided in exceptional circumstances to pupils not otherwise eligible, where such provision is in the best interests of the pupil. Such circumstances may include temporary absences from the home address due to circumstances beyond the control of parents, or other exceptional family circumstances where the pupil might be at risk of educational disruption.
- 8.5 Evidence to support such applications will be required from relevant professionals. Each application will be considered on its own merits.
- 9. Use of vacant seats on school buses for pupils not eligible for transport assistance (paid-for places)
- 9.1 Where spare seats are available on vehicles contracted by the local authority to provide transport to school, these may be allocated to children not entitled to free transport. A flat rate charge is made for these seats and they are allocated according to the following priority order:
  - Year 11 pupils
  - Siblings of pupils currently receiving assisted transport on that service
  - Looked after children
  - Pupils nearest to the school
- 9.2 The situation will be reviewed each term. Places could be withdrawn at any time if they are required by pupils with an entitlement for transport assistance.

## 10. Transport provision

- 10.1 Where the authority provides transport assistance, this will usually be in the form of a bus pass to use a local bus service or travel on a dedicated contract bus, coach or minibus. For certain journeys, a train pass may be provided. In some circumstances, parents may be offered a mileage allowance or personal travel budget to convey their own child to school. In some instances, where no other transport is available, a taxi may be provided.
- 10.2 Transport arrangements will be made that are considered reasonable and appropriate by the local authority. Equally, such arrangements will be made in the most cost-effective way for the authority.
- 10.3 There are no set limits for what is a reasonable journey time. This will depend on the age and needs of pupils. However, we aim to ensure that no pupil will have a journey of more than 75 minutes (secondary) or 45 minutes (primary).
- 10.4 The Council provides transport for one return journey from home to the school at the official beginning and end of the school day. Transport is not provided to meet a pupil's individual timetable, including breakfast or after-school clubs or extra-curricular activities. Transport is not provided for work experience placements, work-based learning or travel between establishments (school to school).

- 10.5 Transport is not usually provided from door-to-door. Children may be required to walk (accompanied by an appropriate adult as necessary) to and from designated pick-up or set-down points. The distance to such a point will not normally exceed 1 mile for a primary-aged pupil and 1.5 miles for a secondary-aged pupil.
- 10.6 Generally, the driver of school transport vehicles will be the only adult present during journeys. Parents must ensure their children are instructed about good behaviour when travelling and to use seat belts at all | times where fitted. A passenger assistant will only be provided where a risk assessment specifically for a particular service suggests that this is necessary.
- 11. Poor behaviour and withdrawal of transport
- 11.1 In the interests of safety for everyone using school transport, it is important that pupils behave well while travelling.
- 11.2 Head teachers are empowered to take action to address unacceptable behaviour even when this takes place outside of the school premises, when it is reasonable to do so. This includes addressing any behavioural issues on school transport.
- 11.3 The Council has a duty of care to ensure all children travel in reasonable safety and comfort. Any behaviour affecting other passengers, the public or the driver that endangers (whether intentionally or unintentionally) themselves or others may lead to the entitlement to travel being withdrawn, either temporarily or permanently. In such circumstances, the parent will need to arrange and pay for their own transport in order to meet their duty to ensure that their child continues to attend school.
- 12. Provision of transport for pupils with Special Education Needs
- 12.1 Each individual pupil's special educational needs, as detailed in a formal Statement or Education or Health & Care Plan, will be taken into account at the time of assessment for transport.
- 12.2 Where the distance to the appropriate school is less than the statutory walking distances and/or when a child has no statement of SEN or EHCP, travel assistance will be considered, taking into account the individual circumstances and the travel needs of children with significant sensory, physical, medical or behavioural difficulties that prevent them from getting to school even when accompanied by a parent or carer. In such instances, travel assistance will be considered using supporting written evidence, within the preceding 12 months, from a range of sources that describes the child as having:
  - Long term severely restricted independent mobility, due to a physical disability.
  - Long term severely restricted mobility due to a medical condition resulting in persistent pain or extreme fatigue.
  - A sensory impairment resulting in severely restricted mobility.
  - Severe behavioural emotional and / or social difficulties in comparison with other children of their age. This may be linked with cognitive ability or be as a result of a specific development disorder.
- 12.3 Once a pupil is assessed as being eligible for transport assistance, a risk assessment will be undertaken to determine the most appropriate requirements for that individual pupil on the journey to and from school. This assessment will take account of measures to ensure the safety and comfort of that pupil and any other pupils or staff travelling on the vehicle. Following the assessment, appropriate safety equipment may be required on the vehicle. If a harness or restraint is likely to be necessary, this requirement will be discussed with parents or carers, who will be asked to agree to this.
- 12.4 If a parent or carer does not agree with any aspect of transport assistance provided by the authority, then this should be taken up with the Integrated Transport Team. If a parent or carer chooses to withdraw a pupil from transport because they do not agree with any aspect, then they will become responsible for getting the pupil to school themselves and at their own expense, until the matter has been investigated.

12.5 Transport will be arranged in the most cost-effective way and may involve travel by local bus, contract bus or taxi. Door to door transport will only be provided where this is necessary to meet the assessed needs of the child. Therefore, pupils (accompanied by parent or carer) may be required to get to a designated pick-up point.

#### 13. Independent Travel Training

- 13.1 Independent Travel Training can help support independence by developing personal, social and life skills by looking at the needs and capabilities of a young person. Where a young person is considered sufficiently capable, we will offer independent travel training for them to develop the skills to be able to travel more independently. Where they attain the necessary confidence and ability, we will expect them to them travel independently to and from school.
- 13.2 The training will be given by an approved trainer in partnership with schools and parents or carers.

#### 14. Use of passenger assistants

- 14.1 Passenger assistants are provided on transport only where a child has a severe physical condition, a medical condition requiring immediate treatment, or severe behavioural difficulties meaning that the health and safety of the child, driver or anyone else travelling in the vehicle would be at risk. The use of an assistant will be reviewed regularly, since the need may change as the child grows older.
- 14.2 A passenger assistant's duty is to supervise students on a vehicle and to help with boarding and leaving the vehicle where the pupil has physical, sensory or medical difficulties. They are not able to collect pupils from home or take them into school if that would mean leaving other vulnerable children unattended.

#### 15. Residential schools

- 15.1 Where a child attends a residential school and is entitled to transport assistance, this is provided at the start and end of each half-term or, at the start and end of each week depending on the boarding arrangements. Transport is also provided for official school closures. Transport will not be provided at other times or for parental visits for meetings.
- 15.2 Where a pupil attends a qualifying residential school, transport assistance will be arranged by the local authority in accordance with the placement terms agreed.
- 16. Review of transport provision for pupils with special educational needs
- 16.1 Travel assistance will be reviewed with parents and education and care professionals who know the child and are part of the statement or EHC Plan review. The Council may also review eligibility by a scheduled meeting or by telephone contact. Parents will be told of all decisions in writing. We need to ensure that the service provided continues to be appropriate for the pupil's assessed needs.
- 16.2 In the event that there is a risk to health and safety of staff or pupils and others using the transport from the misbehaviour of a pupil, access to school transport may be suspended and in serious cases permanently withdrawn as set out in the main school transport policy. When considering suspension or withdrawal of provision regard will be given to the extent to which the child's disability has impacted on their behaviour and what steps can be taken to eliminate the effect of that disability on their behaviour.

# How to apply for school transport

If you believe you qualify for transport assistance, or you would like to apply for a seat under the Vacant Seat Payment Scheme, please complete the application form for school travel assistance and return it to:

School and College Transport, PO Box 236, Plough Lane, Hereford HR4 OLE

If your child has any medical conditions that need to be taken account of when assessing transport (Type One Diabetes for example) please supply any supporting information along with the completed application form.

Appealing against a decision made by the local authority regarding school transport assistance?

An appeal against a decision made by our team regarding eligibility for school transport assistance should be made in writing, by completing the school travel assistance – request for review form, and sending to:

Admissions and Transport Policy Manager, Herefordshire Council, PO Box 236, Plough Lane, Hereford HR4 OLE

Any appeal will be considered and a decision made within fifteen working days. If your appeal is not successful you will still have the right to pursue matters through the local authority's formal complaints procedure.

# Appendix 2 - School infrastructure audit results

	Other		Road narrowing with vertical measures on Church Road							One-way system along Springfield Avenue		
	Zig-zags Enforceable	z	Z	z	z	z	z	z	z	> \	z	z
	Zig-zags Unenforceable E	z	>	>-	>	z	>	>	>	>-	z	>
ent	Raised (Y/N)	z	z	z	z	>-	z	z	>	z	>	>
Traffic management	20mph speed limit (Y/N)	z	>	z		>-	z	>	>	z	>	>
Trafficı	Traffic humps sp (Y/N)	z	>	z	z	z	z	>	>	z	>	z
	Cycling lane (Y/N)	z	z	>	>-	z	z	z	z	z	z	z
	Parent waiting shelter (Y/N)	>	z	z	>-	z	z	z	z	z	z	>
	Cycle racks (Y/N)	>	>	>	>	>	>	>	>	>-	>	>
	Available Cy for cyclists (Y/N)	z	z	>	>-	>-	z	z	z	>	z	z
chool	Off road Av paths for (Y/N)	>	z	<b>&gt;</b>	>	>	>	>	>	<b>&gt;</b> -	z	>
Access to school	Missing C pavement link (Y/N)	z	z	>	z	z	z	>	z	z	z	z
	Pavements Ne leading to pa school (Y/N)	>	>	>	>	>	>	>	>	>-	>	>
	Other les	0	0	0	0	0	0	0	0	0	0	0
	Toucan crossing	0	0	0	8	1 raised	0	0	0	0	0	0
SS	Pelican T	0	0	0	0	2 1	₩.	0	H	Ħ	0	4
Crossings	Zebra P	0	0	H	0	0	0	0	0	0	4	4
	Pedestrian Z refuge cr	0	0	0	0	0	0	0	0	0	0	0
	Tactiles Ped and drop re kerb	0	m	0	0	6	0	7	7	Ħ	H	4
trol	Detail Ta	Monitors Aylestone Hill, HC funded	Monitors Church Road School funded		Monitors Church Road School funded	Monitors Station Road HC funded						
School crossing patrol	School D crossing patrol (Y/N)	> ×	> >	z	Z S D D S D S D S D S D S D S D S D S D	M St.	z	z	z	z	z	z
ō	School Sc travel plan crc date of p: latest draft (	Oct 11	Sept 11	2010			June 14			Oct 11	Oct 11	
	Pupil Sc numbers trav da lates	166 00	246 Se	2	299	621	178 Jur	444	194	362 Oc	50	211
School info	Post code nun	HR11RT 1	HR11RT 2	HR12NG	HR4 9GX	HR40AS 6	HR14DH 1	HR27NT 4	HR27RN 1	HR2 7JF 3	HR4 9HS	HR11DT 2
Scho	School Post	Prospect Walk, HR: Hereford		The Old Deanery, Castle HR1 Street, Hereford	Holmer Road, HR4 Hereford	Friar Street, HR4 Hereford	naby enue, HR1	Greencroft, Redhill, HR2 Hereford	Boycott Road, HR2 Hereford	Belmont Avenue, HR2 Hereford	Blackfriars Street, HR- Hereford	
	School Sch	City schools Broad- Pros Lands Wa	Hampton Church Dene Road Primary Hereford	The Hereford Dean Cathedral Cas School Stre	Holmer Hol C.E. Ro Primary Here	Lord Fri Scudamore Stra Primary Here School	Lugwardine Barnaby Primary Avenue, Hereford	Marlbrook Greer Primary Here	Our Lady's Boy R.C. Ro Primary Here	Belm Riverside Aver Primary Here	Robert Black Owen Str Academy Her	St Francis Venns Xavier's R. Lane, C. Primary Hereford School
	S	Brc lar	Ham De Prin	Hera Cath Sch	Ā Ā Jir	Scudi Prin Sch	Lugw	Marll	Our l Prir	Rive	Ro Acar	St Fr C. Pr

	Other					ffic nds road wing					
						Traffic islands and road narrowing					
	Zig-zags de Enforceable	z	z		z	z	z	z	z	z	z
	Zig-zags Unenforceable	z	z		>	>	z	>	>	>	>
nent	Raised plateau (Y/N)	z	z		z	>-	z	z	z	z	z
Traffic management	20mph speed limit (Y/N)	>	z		>-	>	>	>-	z	z	z
Traffi	Traffic humps (Y/N)	z	>		>-	>	z	z	z	z	z
	Cycling lane (Y/N)	z	z		z	z	>	z	z	z	z
	Parent waiting shelter (Y/N)	>	z		z	z	z	>	z	>	>
	Cycle racks (Y/N)	>	>		<b>&gt;</b>	>	>	>	>	>	>
	Available of for cyclists (Y/N)	z	>-		z	z	>	>	z	z	z
school	Off road paths (Y/N)	>	>-		z	>	>	>	z	>-	>
Access to school	Missing pavement link (Y/N)	z	z		z	z	>	z	>	z	z
	Pavements leading to school (Y/N)	>	>-		>-	>	>	>	z	>	>
	Other	0	0		0	0	0	0		0	0
	Toucan	0	0		0	0	0	8	0	0	0
ings	Pelican crossing	0	0		0	0	0	0	0	0	0
Crossings	Zebra	0	0		₽	4	0	0	0	0	0
	Pedestrian refuge	0	0		0	0	7	0	0	0	0
	Tactiles and drop kerb	0	₩.		8	₩.	4	0	8	0	0
ool g patrol	Detail	Harold Street and Green Street HC	funded			Monitors Barrs Court Road and Burcott Road HC funded				Monitors Archenfield Road, HC funded	
School crossing patrol	School crossing patrol (Y/N)	>	z		>	>-	z	z	z	>	z
	School travel plan date of latest draft	Oct 11	May 07	Oct 11	July 14	Oct 11	July 13	July 14	May 14	Sept 14	June 13
	Pupil numbers	200	333		429	174	106	565	61	306	167
School info	Post code	HR1 2NQ	HR26AF		4R11UX	HR12DY	HR47AE	4R4 ONU	4К36LН	HR9 5AU	4R8 2SA
S	School P Address	Vicarage Road, Hereford	Hollybush Walk, H		St Paul's Hampton C.E. Dene Road, HR11UX Primary Hereford	oningsby Street, F Hereford	Stretton Sugwas, F Hereford	Barricombe Drive, HR40NU Hereford	Is Almeley HR36LH	Redhill Road, H Ross-on- Wye	shperton thereford thereford thereford thereford thereford the therefore the there there there there there there there there the there the there the there the there the there there the there there there there the there there the
	School	City schools St James' C. E. Primary	St Martin's Hollybush Primary Hereford	St Mary's C. E. Primary School, Credenhill	St Paul's H C.E. D Primary H	St Thomas Coningsby Cantilupe Street, C.E. Hereford	Stretton S Sugwas C.E. H	Trinity Ba	Almeley Primary A School	Ashfield Park Primary F School	Ashperton Ashperton HR82SA Primary Hereford School

						υ,	l		I	l		
	Other					No traffic manage- ment						Remote school. No zig zags or pavements in vidinity
	Zig-zags Enforceable		z	z	z	z	z	z	z	z	z	z
	Zig-zags Unenforceable		>	>	>	z	>	>-	>-	>	>	z
nent	Raised plateau (Y/N)		z	z	z	z	z	z	z	z	z	z
Traffic management	20mph speed limit (Y/N)		z	z	z	z	z	z	z	z	z	z
Traffic	Traffic humps (Y/N)		z	z	z	z	z	z	z	z	z	z
	Cycling lane (Y/N)		z	z	z		z	z	z	z	z	z
	Parent waiting shelter (Y/N)		z	z	>	>	z	z	>	z	z	z
	ycle racks (Y/N)		>	z	z	z	>	>-	z	z	z	z
	Available Cycle racks for cyclists (Y/N)		z	z	z	z	z	z	z	z	z	z
school	72		z	>	z	>	z	z	>	z	z	z
Access to school	Missing pavement link (Y/N)		z	z	z	z	>-	z	z	>	>	z
	Pavements leading to p school (Y/N)		<b>&gt;</b>	>	>	>	>-	>-	>	>	>	z
	Other			0			0	0	0	0	0	0
	Toucan		0	0	0	0	0	0	0	0	0	0
SBL	Pelican crossing o			0		0	0	0	0	0	0	0
Crossings	Zebra crossing o		0	0	0	0		0	0		0	
	Pedestrian refuge o		0	0	0	4	0	0	0	0	0	0
	Tactiles Pe and drop kerb			0	0	22	4	₩.	0	0	0	0
atrol	Detail a	-	Monitors School Drive. School funded	Monitors Brampton Road HC funded								
School crossing patrol	School crossing patrol (Y/N)		>	> 2º H	z	z	z	z	z	z	z	z
	School travel plan cridate of latest draft		June 14	July 14	March 12	June 14	Dec 14	June 14				Jan 14
	Pupil tra		123	106	ν (	88	121	, see 1	94	72	118	71
olinfo	•											
School info	ol Postcode		iry, ard- HR8 1PX	n Brampton Road, Ross- HR9 7FX on-Wye	ard, HR74TF xrd- e	Ross-on- Wye, Here HR9 6PZ fordshire	ard s. WR65TD	Burghill Burghill, Community Hereford HR47RP Primary School	ey e, HR13QR ord	on n, HR48PF ord	Clehonger, Hereford	Clifford, HR35HA Hereford
	School Address	hools	y Ledbury, Hereford- shire	S Bramp Road, Re	Bredenbury Bromyard, Primary Hereford- School shire	/ Ross-c Wye, H fordshi	Bromyard Worcs.	Burgh ty Herefo	Burley Gate, Hereford	Canon Pyon, / Hereford	clehon, Herefo	
	School	Rural schools	Bosbury C. E. Primary School	Brampton Abbotts C. E. P Primary School	Bredenbu Primary School	Bridstow C.E. Primary School	Brock- hampton Primary School	Burghill Communii Primary School	Burley Gate	Canon Pyon C.E. Primary School	Clehonger C. E. Primary School	Clifford Primary School

	Other										
	Zig-zags Enforceable	z	z	z	z	z	z	z	z	z	z
	Zig-zags Unenforceable	<b>&gt;</b>	z	z	>-	z	z	z	>-	>	>-
nent	Raised plateau (Y/N)	z	z	z	z	z	z	z	z	z	z
Traffic management	20mph speed limit (Y/N)	z	z	z	z	z	z	z	z	z	z
Traffi	Traffic humps (Y/N)	z	z	z	z	z	z	z	z	z	z
	Cycling lane (Y/N)	z	z	z	z	z	z	z	z	>	z
	Parent waiting shelter (Y/N)	>-	z	z	>	z	z	z	z	>	z
	Cycle racks (Y/N)	>	>-	z	>-	z	>-	z	>	>	>
	Available of for cyclists (Y/N)	z	z	z	z	z	z	z	z	z	z
o school	Off road paths (Y/N)	>	z	>	z	z	z	z	>	z	z
Access to school	Missing pavement link (Y/N)	z	z	>	>-	<b>&gt;</b>	<b>&gt;</b>	z	>	z	z
	Pavements leading to school (Y/N)	>	>	z	>-	<b>&gt;</b>	<b>&gt;</b>	>-	>	>	>-
	Other	0	0	0	0	0	0	0	0	0	0
	Toucan	0	0	0	0	0	0	0	0	0	0
Crossings	Pelican crossing	0	0	0	0	0	0	0	0	0	0
Cros	Zebra	0	0	0	4	0	0	0	0	0	0
	Pedestrian refuge	0	0	0	0	0	0	0	0	0	0
	Tactiles and drop kerb	0	2	0	4	0	0	0	4	м	0
School crossing patrol	Detail									Monitors B4221 road. HC funded	
School crossing pa	School crossing patrol (Y/N)	z	z	z	z	z	z	z	z	>	z
	School travel plan date of latest draft	Oct 11	June 14		June 14	0	June 14	Nov 11	Sept 11	March 14	2014
	Pupil numbers	185	66	53	87	08	122	84	114	174	28
School info	Postcode	Colwall, Malvern, WR13 6DU Worcs.	Cradley, Malvem, WR135LL Worcs.	HR48HR	HR3 6NS	HR8 1RA	HR2 0EY	HR28RQ	Goodrich, Ross-on- HR9 6HY Wye	HR97SE	нк60ЛН
31	ddress	Colwall, Malvern, '	Cradley, Malvern, Worcs.	Dilwyn, Herefordshire	Eardisley, Herefordshire	Eastnor, Ledbury	Ewyas Harold, Herefordshire	Garway, Herefordshire HR28RQ	Goodrich, Ross-on- Wye	Gorsley, Ross-on- Wye	lvington Herefordshire
	School A A Rural schools	Colwall C. E. Primary School	Cradley C.E. Primary School	Dilwyn C. E. Dilwyn, Primary Herefordshire HR4 8HR School	Eardisley C.E. Eardisley, HR3 6NS Primary Herefordshire School	Eastnor Parochial Primary School	Ewyas Harold Primary School	Garway Primary School	Goodrich C.E. Primary School	Gosley Goffs Endowed Primary School	Vington C.E. Herefordshire HR60JH Primary Herefordshire HR60JH School

	Jer				way mon ds nding ols		way m for off ck up		way off em ing		
	Other				One way system on roads surrounding schools		One way system for drop off and pick up		One way drop off system fronting school		
	Zig-zags e Enforceable	z	z	z	z	z	z	z	>	z	z
	Zig-zags Unerforceable	z	>	>	>	>	>	>	z	>	z
ment	Raised plateau (Y/N)	z	z	z	z	z	z	z	z	z	z
Traffic management	20mph speed limit (Y/N)	z	z	>	z	z	z	z	z	z	z
Traffi	Traffic humps (Y/N)	z	z	>	z	z	z	z	z	z	z
	Cycling lane (Y/N)	z	z	z	z	z	z	z	z	z	z
	Parent waiting shelter (Y/N)	z	z	>	z	z	>	<b>&gt;</b>	z	z	>-
	Cycle racks (Y/N)	>-	>-	>	z	>	>-	<b>&gt;</b>	>	>	>
	Available of for cyclists (Y/N)	z	z	z	z	z	>-	z	z	z	z
school	Off road paths (Y/N)	z	z	>	>	z	>	z	>	z	z
Access to school	Missing pavement link (Y/N)	>	z	>	z	z	z	z	z	>	z
	Pavements leading to p school (Y/N)	z	>-	>	>	>	>	>	>	>	z
	Other	0	0	0	0	0	0	0	0	0	0
	Toucan	0	0	0	0	0	0	0	0	0	0
Sgu	Pelican	0	0	0	0	0	0	0	#	0	0
Crossings	Zebra	0	0	0	0	0	0	0	0	0	0
	Pedestrian refuge c	0	0	0	0	0	0	0	0	0	0
School crossing patrol	Tactiles Pe and drop kerb	0	0	H	0	11	8	0	0	0	0
	Detail a			Monitors B4349 road. School funded		Monitors outside school. School funded	Monitors Orchard lane. School funded		Monitors Hereford Road. HC funded		
	School crossing patrol (Y/N)	z	z	> >	z	> >	> ΣΟ 0,4	z	> %¥&±	z	z
	School showl plan chate of est draft	June 14		Nov 13	Oct 14	Feb 13	Dec 14	Sept 13	July 12	June 14	Nov 11
	Pupil School numbers travel plan date of latest draft	9	151	_	208	101 F	503	s 26	635 J	ıl 17	7 A
School info	Post code nu	14TZ		2 9HJ		HR97JY 1	HR82BE	SY7 OLL	HR68JU 6		HR9 6EZ
Scho		Kings Caple Ross-on- HR14TZ Wye	land, HRed	Kingstone & Thruxton Kingstone, Primary Herefordshire School	Kington Primary Mill Street, HR53AL School Kington	oss- HR!		ardine, /en SY; ns		Litte Litte Dewchurch Dewchurch HR2 6PN Herefordstire	
	School Address	Kings ( Ross-	Kingsl / Hereford	ne on Kingst y Herefon	, Mill Str Kingt	Lea, Ross- y on-Wye	y Lonacre, Ledbury	ine ed Leintwardine ed Craven y Arms	er Hereford Road, Leominster	ch Dewchi Hereforc	e Llangrove, Ross-on- Wye
	School	Kings Caple Primary School	Kingsland C. E. Kingsland, HR6 9QN Primary Herefordshire School	Kingstor & Thruxta Primary School	Kingtor Primary School	Lea C.E. Primary School	Ledbury Primary School	Leintwardine Endowed Leintwardine, Primary Craven S School Arms	Leominster Junior School	Little Dewchurc	Llangrove C.E. Primary School

	School info	School info	-	-			2 m _				S		,			Access to school	school	:		_	_	Traffic	<b>—</b>	-	i	,	ē
>       Z       >       >       >       Z       >       >       Z	School School Post code Pupil School School Detail Tactiles Per and crossing Address numbers travelplan crossing and crossing and crossing feeth and crossing latest draft (Y/N) Rerb Rerb Rerb Rerb Rerb Rerb Rerb Rerb	Postcode Pupil School School Detail Tactiles and drop date of latest draft (Y/N)	Pupil School School Detail Tactiles numbers travel plan crossing date of patrol latest draft (Y/N)	School School Detail Tactiles Trave plan crossing and drop date of patrol (VN) atest draft (VN)	School Detail Tactiles crossing and drop patrol (Y/N)	Detail Tactiles and drop kerb	Tactiles and drop kerb	Factiles Per nd drop r kerb	g _	Pedestrian refuge	Zebra crossing	Pelican	Toucan crossing	Other	Pavements leading to school (Y/N)	Missing pavement link (Y/N)	Offroad paths (Y/N)	Available C for cyclists (Y/N)	Ycle racks (Y/N)	Parent waiting shelter (Y/N)	Cycling lane (Y/N)	Traffic Sp. (Y/N)		Raised plateau (Y/N)	Zig-zags Unenforceable E	Zig-zags Enforceable	Other
2         >         >         >         >         >         >         >         >         Z	Longtown Primary Longtown, HR2 OLE 45 2008 N 0 0 School Herefordshire	45 2008 N 0	45 2008 N 0	2008 N 0	o	0			0		0	0	0	0	>		z	z	>	z	z	z	z	z	>	z	
>       >       >       >       >       >       z         z       z       z       z       z       z       z       z         z       z       z       z       z       z       z       z         z       z       z       z       z       z       z       z       z         z       z       >	Lucton, Herdrochire HR6 9PN N O O	o Z	o Z	0	0	0			0		0	0	0	0	z	z	z	z	z	z	z	z	z	z	z	z	
>         >         >         >         >         Z           Z	Luston, Leominster HR60EA 94 July14 N 0 0	94 July 14 N 0	94 July 14 N 0	July 14 N 0	o	0			0		0	0	0	0	>-	z	z	z	z	z	z	z	z	z	>-	z	
>       z       >       >       z         z       z       z       z       z         z       z       z       z       z         z       z       z       z       z         z       z       z       z       z         >       >       >       >       >         z       z       z       z       z         z       z       >       x       >         z       z       >       x       >         z       x       x       x       >         x       x       x       x       x         x       x       x       x       x         x       x       x       x       x         x       x       x       x       x         x       x       x       x       x         x       x       x       x       x         x       x       x       x       x         x       x       x       x       x         x       x       x       x       x         x       x       x <td>Madley, Hereford HR29PH 185 March14 N Y 0 0</td> <td>185 March 14 N Y O</td> <td>185 March 14 N Y O</td> <td>March 14 N Y O</td> <td>o &gt; z</td> <td>°</td> <td>0</td> <td></td> <td>0</td> <td></td> <td>0</td> <td>0</td> <td>0</td> <td>0</td> <td>&gt;</td> <td>&gt;</td> <td>z</td> <td>z</td> <td>z</td> <td>z</td> <td>z</td> <td>z</td> <td>z</td> <td>z</td> <td>&gt;</td> <td>z</td> <td></td>	Madley, Hereford HR29PH 185 March14 N Y 0 0	185 March 14 N Y O	185 March 14 N Y O	March 14 N Y O	o > z	°	0		0		0	0	0	0	>	>	z	z	z	z	z	z	z	z	>	z	
z       >       >       z         z       z       z       z         z       z       z       z         z       z       z       z         z       z       z       z         >       z       z       z         z       z       z       z         z       z       z       z         z       >       >       >         z       >       >       >         z       >       >       >         z       >       >       >         z       >       >       >         z       >       >       >         z       >       >       >         z       >       >       >         z       >       >       >         z       >       >       >         z       >       >       >         z       >       >       >         z       >       >       >         z       >       >       >         z       >       >       >         z       <	Marden, Herefortshire HR1 3EW 83 Sept 13 N 11 O	83 Sept 13 N 11	83 Sept 13 N 11	Sept 13 N 11	Z #	11			0	1	0	0	0	0	>	z	z	z	>-	>	z	z	z	z	>-	z	
>       >       >       Z         Z       Z       Z       Z         Z       Z       Z       Z         Z       Z       Z       Z         Z       Z       Z       Z         X       X       X       X         X       X       X       X         X       X       X       X         X       X       X       X         X       X       X       X         X       X       X       X         X       X       X       X         X       X       X       X         X       X       X       X         X       X       X       X         X       X       X       X         X       X       X       X         X       X       X       X         X       X       X       X         X       X       X       X         X       X       X       X         X       X       X       X         X       X       X       X         X       <	Michael church HR2 OPT 55 N 0 0 Escley HR2 OPT 55 N 0 0	HR2 OPT 55 N 0	O Z 55	o z	0	0			0		0	0	0	0	z	>	z	z	>	>	z	z	z	z	z	z	
>       >       Z         z       z       z         z       z       z         z       z       z         z       z       z         >       >       >         z       z       >         z       >       >         >       >       >         0       0       0         0       0       0         0       0       0	Mordiford C.E. Mordiford HR14LW 151 Nov11 Y monitored. 0 0 Primary Herefordshire HR14LW 151 Nov11 Y monitored. 0 School School funded	Unkrown road road 151 Nov11 Y monitored. 0 School funded	Unkrown road road 151 Nov11 Y monitored. 0 School funded	Unknown road Nov 11 Y monitored 0 School funded	Unknown road Y monitored. 0 School funded	Unknown road monitored. 0 School funded	0		0		0	0	0	0	>	>	>	z	z	>	z	z	z	z	>	z	
	Much Birch C.E. Much Birch Primary Herefortshire HR28HL 192 2010 N 8 1 School	192 2010 N 8	192 2010 N 8	2010 N 8	ω Z	∞			₽		0	0	0	0	>	z	>	z	>	z	z	z	z	z	>-	z	
z z z z z	Much Marcle Much C.E. Marcle HR82LY 101 2010 N 0 0 Primary Herefordshire School	-R82LY 101 2010 N 0	101 2010 N 0	2010 N 0	o Z	0			0		0	0	0	0	>-	>	z	z	>	z	z	z	z	z	>	z	
	Orleton, Ludlow, SY8.4HQ 200 Oct.11 N 0 0 Shropshire	200 Oct 11 N 0	200 Oct 11 N 0	Oct 11 N 0	o z	0			0		0	0	0	0	>	>	>	z	<b>&gt;</b>	z	z	z	z	z	z	z	

Charle   C		Other											
1													
10   10   10   10   10   10   10   10		S Zig-Zi		Z	Z	z	z	z		z	Z	z	z
19   19   19   19   19   19   19   19		Zig-zag Unenforcea		z	>	>	>	>-		z	>	z	<b>&gt;</b>
10   10   10   10   10   10   10   10	nent			z	z	z	z	z		z	z	z	z
10   10   10   10   10   10   10   10	: manager	20mph speed limit (Y/N)		z	z	z	z	z		z	z	z	z
19   19   19   19   19   19   19   19	Traffic			z	z	z	z	z		z	z	z	z
Sept. 14   N		Cycling lane (Y/N)		z	z	z	z	z		z	z	z	z
Sept. 14   N		Parent waiting shelter (Y/N)		>	z		z	z		z	>	>	>
Sept.   School   Crossings   Patrol   Crossings   Crossings   Crossings   Crossings   Crossing patrol   Crossing patro		ycle racks (Y/N)		z	>		>-	>-		>	>	z	>-
Sept.   School   Crossings   Patrol   Crossings   Crossings   Crossings   Crossings   Crossing patrol   Crossing patro		vailable C vr cyclists (Y/N)		z	z	z	z	z		z	z	z	z
10   10   10   10   10   10   10   10	school	Off road // paths fo (Y/N)		>	z	>-	z	>-		z	>	z	>-
25   May 12   N   Consider the leaferth   Charles   Consider the leaferth	Access to			<b>&gt;</b>	>	z	z	z		>	z	>	>
School   S		vements bading to paschool (Y/N)		>	>	>-	>	>-		z	>	>	>
School   S				0	0	0	0	0		0		0	0
Sept 14   N   Nortices   N   N   Nortices   N   N   N   N   N   N   N   N   N						0							
School   S						Ü		0		0			
School   S	ossings			0	0	0	0	0		0		0	0
School   S	ò	crossin		0	0	₩	0	0		0		0	0
School   S		Pedestrial refuge		0	0	0	0	0		0		0	0
School   S		Tactiles and drop kerb		0	0	8	0	₩		0		0	4
School   S	ool g patrol	Detail					Monitors Harold Street/ Green Street. HC funded						
96 97 98 98 98 98 98 98 98 98 98 98 98 98 98	Sch	School crossing patrol (Y/N)		z	z	z		z		z	z	z	z
96 96 96 98 98 98 98 98 98 98 98 98 98 98 98 98		School ravel plan date of atest draft			May 12	Jul 05		Jul 14	Sept 11	Sept 14		July 12	June 13
School info  School info  West Street, HR6 9DU Percombe, Bromyard HR7 4SH Bromyard HR7 4SH Bromyard HR7 4SH Kimbolton, Ferefordshire HR6 0HQ Winslow Way, St Mount Mount Way, St Manufact Mount May, St Manufact Mount May, St Manufact Mount May, St Manufact Manufa		Pupil umbers t		96	52	73	48	86	142		191	35	
School Parket, Herefordshire H	nool info			IR6 9DU	IR7 4SH	IR6 9LX	R6 OHQ	R95AW	IR14PG	R1 3JU	IR7 4UY	IR2 8NN	1R4 7LT
	Scl	chool		West Street, H embridge	encombe,	hobdon, ominster H	mbolton, refordshire H	The wenue, HI oss-on- Wye	wnhope refordshire H	denham refordshire H	Vinslow Road, H omyard	Mount Way, St H 'eonards	aunton- n-Wye, F refordshire
School  Pentralischool  Pentralischool  Pentralischool  Pentrany  School  Sthosph's  C.E.  Sthool  Sthory  School  Sthory  School  Kimbohoop  Permany  School  Sthory  School  School  Sthory  School  Sthory  School  Sthory  School  Sthory  School  Sthory  Sthory  School  Sthory  Sthory  Sthory  School  Sthory  Sthory  Sthory  School  Sthory		School	Rural schools	mbridge C. E. rimary P€ School	incombe Pe C. E. Bi rimary School	hobdon S. rimary Le school	t James' C.E. Ki rimary He school mbolton	St Joseph's R.C. A Primary R	: Mary's C.E. rimary Fc School He. wnhope	St ichael's C. E. Bo rimary Her school denham	St Peter's w Primary School, Br Bromyard	~ ~ ~	aunton- n-Wye St ndowed o rimary Hei

Sch	ŏ	School info			School crossing patrol	ol patrol			Crossings	sings				Access to school						Traffic	Traffic management	nent			
School Post code Pupil Address		upil mber	s a tr	School travel plan date of latest draft	School crossing patrol (Y/N)	Detail	Tactiles F and drop kerb	Pedestrian refuge	Zebra	Pelican crossing	Toucan	Other	Pavements leading to school (Y/N)	Missing pavement link (Y/N)	Off road paths (Y/N)	Available Cycle racks for cyclists (Y/N)	ycle racks (Y/N)	Parent waiting shelter (Y/N)	Cycling lane (Y/N)	Traffic humps si (Y/N)	20mph speed limit (Y/N)	Raised plateau (Y/N)	Zig-zags Unenforceable	Zig-zags Enforceable	Other
Stoke Prior, Leominster		- Φ	98	March 14	z		0	0	0	0	0	0	z	>-	z	z	>-	>-	z	z	z	z	>	z	
Bayley Way, Sutton St. HR1 35Z ( Nicholas		~	99	July 13	z		0	н	0	0	0	0	>	z	>	z	>	z	z	z	z	z	>	z	Part time 20mph
Walford, Ross-on- HR95SA 1 Wye			175 1	Nov 13	z		0	0	0	0	0	0	>-	z	z	z	z	z	z	z	z	z	z	z	Part time 20mph
Wellington Wellington, Primary Wellington, School Herefordshire	8AZ		88	Oct 13	z		0	0	0	0	0	0	>	z	z	z	>-	z	z	z	z	z	>-	z	
Weobly Weobley, Primary Weobley, School Herefordshire HR48QL :			306	Oct 14	z		4	0	0	0	0	0	>	z	>	z	>-	z	z	z	z	z	>	z	
Weston -under- Penyard, HR97PA Ross-on- Wye	7PA	1	06	July 14	z		0	0	0	0	0	0	>	>	z	z	z	z	z	z	z	z	z	z	
Whitchurch C. E. Whitchurch HR9 6DA Primary Herefordshire School	6DA		105 Oc	October 14	z		н	0	0	0	0	0	>	z	z	z	>	>	z	z	z	z	>	z	
Wigmore Herdordshire		17	134		z		t.	0	0	0	0	0	>-	>	>	z	z	>	z	z	z	z	>	z	White no parking markings
Secondary schools Alvestone High School Broadlands Business Lane, HR11HY and Hereford College	1HY	•	809		z		0	0	4	0	0	0	>	>	>	z	>	z	Y (Aylestone hill)	z	z	z	z	z	
Earl South Mortimer street, HR68JJ College Leominster	(18)	41	577		z		0	0	0	н	0	0	>	z	z	z	z	z	z	z	z	z	<b>&gt;</b>	z	

	School info School crossing patrol crossing patrol school	School crossing patrol crossing patrol school school chool crossing patrol school crossing cr	School crossing patrol school School betail Tactiles	School crossing patrol school school school control school	School crossing patrol School Detail Tactiles	Tactiles	Tactiles		edestrian	Cross	g		Other	Pavements	Access to		Available C	cle racks			Traffic m		eq	g-zags Zig		Other
Z       Z	ruphers travel plan crossing date of patrol latest draff (Y/N)	Pupin School Defail alattes Pedestrian Zebra numbers travel plan crossing and drop refluge crossing date of patrol latest draft (Y/N) kerb latest draft (Y/N)	School Detail rattes Pedestrian Zebra rattes Pedestrian Zebra rattes Pedestrian Zebra rattes Pedestrian Zebra date of patrol patrol kerb retuge crossing latestdraff (Y/N)	School Detail rattes Pedestrian Zebra rattes Pedestrian Zebra rattes Pedestrian Zebra rattes Pedestrian Zebra date of patrol patrol kerb retuge crossing latestdraff (Y/N)	Somool Detail itaties Pedestrian Lebra Crossing and drop refuge crossing patrol (Y/N)   Rerb	lacties Pedestrian Zebra and drop refuge crossing kerb	refuge crossing	zebra crossing	zebra crossing	crossir		crossing		ravements leading to l school (Y/N)	Missing pavement link (Y/N)	paths (Y/N)	or cyclists (Y/N)	(Y/N)	waiting shelter (Y/N)	(YXN)	humps spee (Y/N) (Y/N)			Unenforceable Enf	Z.Ig-zags Enforceable	Cuer
z     z     z     z     z     z     z       z     >     >     >     z     z     z       z     z     z     z     z     z     z       z     >     z     >     z     z     z       z     >     z     >     z     z     z       z     z     z     z     z     z     z       z     z     z     z     z     z     z       z     z     z     z     z     z     z       z     x     x     x     x     x     x     x       z     x     x     x     x     x     x     x       z     x     x     x     x     x     x     x       z     x     x     x     x     x     x     x     x       z     x     x     x     x     x     x     x     x       z     x     x     x     x     x     x     x     x     x       z     x     x     x     x     x     x     x     x     x     x     x     x     x <td>Park View, HR5 3AR 481 N O O O O Kington</td> <td>481 N O O O</td> <td>o o</td> <td>0</td> <td>0</td> <td>0</td> <td>0</td> <td>0</td> <td></td> <td>0</td> <td></td> <td>0</td> <td>0</td> <td>&gt;</td> <td>z</td> <td>&gt;-</td> <td>z</td> <td>&gt;</td> <td>z</td> <td>z</td> <td>z</td> <td>z</td> <td>z</td> <td>&gt;-</td> <td>z</td> <td></td>	Park View, HR5 3AR 481 N O O O O Kington	481 N O O O	o o	0	0	0	0	0		0		0	0	>	z	>-	z	>	z	z	z	z	z	>-	z	
Z       Z	Peterchurch HR20SG 448 N 0 0 0 0	N 0 0 0	o o	0	0	0	0	0		0		0	0	z	>	z	z	>	z	z	z	z	z	z	z	
>       >       >       z       z       z       z         z       z       z       z       z       z         z       >       z       z       z       z         z       >       z       z       z       z         z       z       z       z       z       z       z         z       z       z       z       z       z       z       z         z       <	Kingstone Kingstone HR2 9HW 616 N 5 0 0 0 School Herefondshire HR2 9HW 616	616 N 5 0 0	o o u	0	0	0	0	0		0		0	0	>	>	>-	z	>	z	z	>	>-	z	>-		riority re way B4349
>       >       z       z       z       z         z       z       >       z       z       z         >       z       >       z       z       z         >       z       >       z       z       z         z       z       z       z       z       z         z       z       >       >       >       >         z       z       >       >       >       >         >       >       >       >       >       >         z       z       >       >       >       >         z       z       >       >       >       >         z       z       >       >       >       >         z       z       >       >       >       >         z       z       >       >       >       >         z       z       >       >       >       >         z       z       >       >       >       >         z       z       z       z       >       >         z       z       z       z       z	QE Bromyard HR74QS 298 N 0 0 0 1	0 0 0 0 O	o o z	0	0	0	0	0		Ħ		0	0	<b>&gt;</b>	>-	z	z	z	z	z	z	z	z	>-	z	
>       z       z       z       z         z       >       z       z       z         z       >       z       z       z         z       >       z       z       z         z       >       z       z       z         z       >       >       >       >         z       >       >       >       >         >       >       >       >       z         >       >       >       >       z         0       0       0       0       0	Bishop of Hampton Hereford's Hampton Bluecoat Dene Road, HR11UU 1180 N 3 0 1 1 School Hereford	1180 N 3 0 1	1180 N 3 0 1	0	0	0	0	Ħ		4		0	0	>	>	>	z	>	z	z	>	<b>&gt;</b>	z	>	z	
z         z         z         z           >         z         z         z           >         z         z         z           z         z         z         z           z         z         z         z           >         z         z         z           >         z         z         z           >         z         z         z           >         z         z         z           >         z         z         z           >         x         x         z           0         0         0         0	St Mary's Lugwardine R.C. High Herdordshire HR14DR 691 N 2 0 0 0 School	691 N 2 0 0	o o z	0	0	0	0	0		0		0	0	>	>	z	z	>-	z	z	z	z	z	>-	z	
z       z       z         z       z       z         z       z       z         x       z       z         z       z       z         x       z       z         z       z       z         x       z       z         x       z       z         x       z       z         x       z       z         x       z       z         x       z       z         x       x       z         x       x       z         x       x       x         x       x       x         x       x       x         x       x       x         x       x       x         x       x       x         x       x       x         x       x       x         x       x       x         x       x       x         x       x       x         x       x       x         x       x       x         x       x       x	The Malbrook Hereford Road, HR27NG 652 N 3 0 2 0 Academy Hereford	652 N 3 0 2	ο σ	0	0	0	0	7		0	_	₽	0	<b>&gt;</b>	>-	>	>-	>-		z	>-	>	>-	z	z	
z z z z z z z z z z z z z z z z z z z	Ledbury Road, Rosson, HR97ET 1277 2012 N 0 0 0 1 Wye	1277 2012 N 0 0 0	2012 N 0 0 0	o o	0	0	0	0		H		0	0	>-	z	>-	z	>-	z	>-	z	z	z	z	z	
z z z z z	Mabel's Furlong, HR82HF 882 N 2 0 1 0 Ledbury	882 N 2 0 1	2 0	2 0	2 0	0 1	0 1	1		0		0	0	>	z	>	z	>	z	z	z	z	z	z	z	
	Steiner Much Academy Herdotskire HR28DL 311 April 12 N	311 April 12	April 12		z									z	<b>-</b>	>	z	>	z	z	z	z	z	z	z	

	Other	White no parking markings	One way system in place		Road narrowing		Traffic islands and road narrowing			
		N Whi mar	One Syst	z	N narr		Tra isla N and narr	z	z	z
	Zig-zags Zig-zags Unerforceable Enforceable	2	2	2	2		2	2	2	2
		>	>	z	>		>	z	z	z
ement	Raised plateau (Y/N)	z	z	>	z		>	z	z	z
Traffic management	20mph speed limit (Y/N)	z	z	>	z		>	z	z	z
Traff	Traffic humps (Y/N)	z	z	>	>		>	z	z	z
	Cycling lane (Y/N)	z	z	z	z	z	z	z	z	z
	Parent waiting shelter (Y/N)	z	z	z	z	>-	z	z	z	z
	Cycle racks (Y/N)	>	>	>	z	>-	>	>	z	>
	Available Cycle racks for cyclists (Y/N)	z	z	>	z	z	z	z	z	z
school	Off road paths (Y/N)	>	>	>	>	>	>	z	z	z
Access to school	Missing pavement link (Y/N)	z	>	z	z	z	z	z	z	>
	Pavements Missing leading to pavement school (Y/N) (Y/N)	>	>	>	>	>-	>	>	>-	>
	Other	0		0	0	0	0	Cycle shared use crossing with refuge	0	0
	Toucan	0		7	0	0	0	0	0	0
Crossings	Pelican crossing	0		0	0	0	0	0	0	4
Cros	Zebra crossing	0		₩	0	0	-	0	0	0
	Pedestrian refuge	0		0	4	0	0	4	₩	0
	Tactiles and drop kerb	H		4	10	7	-	4	2	0
ool g patrol	Detail									
School crossing patrol	School crossing patrol (Y/N)	z	z	z	z	z	z	z	z	z
	School travel plan date of latest draft							Feb 13		
	Pupil	480	459	902	80	57	20	%	46	24 (max)
School info	Postcode	HR48ST	HR6 9UW	HR40RN	HR1 1EQ	HR2 7NX	HR1 2DY	HR4 9NG	HR68HD	HR2 7RL
Ň	- %	yschools Weobley, HR48ST Herefordshire	Wigmore, Herefordshire HR6 9UW	Three Elms Road, Hereford	arrs Court Road, Hereford	Honddu Close, Hereford	Coningsby Road, Hereford	randstand Road, Hereford	Westfield Walk, eominister	Ross Road,
	School	Secondary schools Weobley Weoble High Herefords School	Wigmore V High H	Whitecross High School and Elms Road, HR40RN Sports College	Special Schools  Barrs Court Barrs Court School Road, Hereford	Blackmarston Honddu School, Close, Hereford Hereford	St David's Coningsby HR12DY Centre, Road, HR12DY Hereford Hereford	The Brookfeld Grandstand School & Road, Specialist Hereford College	Westfield Westfield School, Walk, Leominister Leominister	The Aconbury Ross Road, HR2 7RL 24 (max) Centre Hereford



Sustainable Modes of Transport to School Strategy