

Environmental Report

Report for:

Ocle Pychard Group Neighbourhood Area

March 2018



Ocle Pychard Group Parish Environmental Report

Contents

Non-technical summary

- 1.0 Introduction
- 2.0 Methodology
- 3.0 The SEA Framework
- 4.0 Appraisal of Objectives
- 5.0 Appraisal of Options
- 6.0 Appraisal of Policies
- 7.0 Implementation and monitoring
- 8.0 Next steps
- Appendix 1: Initial SEA Screening Report
- Appendix 2: SEA Scoping Report incorporating Tasks A1, A2, A3 and A4
- Appendix 3: Consultation responses from Natural England and English Heritage
- Appendix 4: SEA Stage B incorporating Tasks B1, B2, B3 and B4
- Appendix 5: Options Considered
- Appendix 6: Environmental Report checklist
- Appendix 7: Feedback of Draft Environmental Report consultation (D1)
- Appendix 8: Screening of amended polices (D3)

Non-technical summary

Strategic Environmental Assessment (SEA) is an important part of the evidence base which underpins Neighbourhood Development Plans (NDP), as it is a systematic decision support process, aiming to ensure that environmental assets, including those whose importance transcends local, regional and national interests, are considered effectively in plan making.

Ocle Pychard Group Parish has undertaken to prepare an NDP and this process has been subject to environmental appraisal pursuant to the SEA Directive. Ocle Pychard Group, the three parishes lie in the east of Herefordshire. The market town of Bromyard is six miles to the east. The Area is crossed by two 'A' class roads – the A465 linking Hereford and Bromyard, and the A417 running north-south. These two main roads intersect at a roundabout junction to the west of Burley Gate.

The draft Ocle Pychard Group Parish NDP includes 3 main objectives and it is intended that these objectives will be delivered by 13 criteria based planning policies. There is one site allocation proposed, as well as several small development sites identified within settlement boundaries and a number of rural area opportunities, principally for the re-use of redundant and disused buildings.

The environmental appraisal of the Ocle Pychard Group Parish NDP has been undertaken in line with the Environmental Assessment of Plan and Programmes Regulations 2004. Stage A of the SEA process involved Scoping and Stage B provided a review and analysis of the NDP. Stage C involved preparing an Environmental Report and Stage D comprises a formal consultation on both this and the draft plan itself.

Habitat Regulations Assessment (HRA) screening has been carried out as the Parish falls within the catchment for the River Wye (including River Lugg), and is within the River Lugg catchment. The HRA assesses the potential effects of the NDP on the River Wye SAC.

On the whole, it is considered that the Ocle Pychard Group Parish NDP is in general conformity with both national planning policy contained in the National Planning Policy Framework and strategic policies set within the Herefordshire Local Plan (Core Strategy). Parish Councillors will welcome the conclusion as to general conformity. It also does it propose any growth that would be over and above that prescribed by strategic policies.

Taking into consideration the cumulative effects of policies, options and sites, the plan will have an overall positive impact on environmental assets. The plan is in general conformity with the Core Strategy overall an all of the policies and objectives meet the Core Strategy requirements for the purposes of the SEA. Other issues with a current uncertain outcome have the opportunity to be mitigated by further detail in polices or at planning stage.

Overall the plan is positive and would have a positive impact upon the SEA baseline data. Key recommendations would be to ensure that the environmental mitigation impacts are clear and robust, this may require some enhancement of existing policies in regard to air quality and water resources. However the plan as a whole is robust and meets key targets, the unknown areas require further detail such as location, scale and size of development, therefore are likely to be determined at planning application/ proposal stage. No significant cumulative effects have been identified.

Once made (adopted) by Herefordshire Council, the effects of the policies within the Ocle Pychard Group Parish NPD will be monitored annually via the Council's Annual Monitoring Report (AMR).

1.0 Introduction

1.1 This report forms the draft Strategic Environmental Assessment (SEA) of the Ocle Pychard Group Parish Neighbourhood Development Plan (NDP).

1.2 The Ocle Pychard Group Parish NDP does proposes 1 main site allocation which is located in Burley Gate, which is identified within table 4.14 which is targeted for proportional levels of growth in Policy RA1 of the Herefordshire Local Plan (Core Strategy). The other identified sites for windfall and smaller development are in Ocle Pychard and Ullingswick which are identified within table 4.15 and are other settlements where proportionate housing is appropriate. The NDP will provide general policies for guiding future development across the parish as a whole as well as allocating sites.

Purpose of the SEA

- 1.3 SEA is a requirement of EC Directive 2001/42/EC (the SEA Directive) which requires the assessment of the effects of certain plans and programmes on the environment to ensure that the proposals in that plan or programme contribute to the achievement of sustainable development.
- 1.4 The Directive was transposed into domestic legislation through the Environmental Assessment of Plans and Programmes Regulations 2004 and which applies to plans with significant environmental effects.
- 1.5. A screening opinion was carried out on the Ocle Pychard Group Parish NDP and it concluded that due to the range of environmental designations in and around the parish, there may be significant environmental effects and consequently an SEA would be required.

Parish Neighbourhood Plan Context

- 1.6 Ocle Pychard Group, the three parishes lie in the east of Herefordshire. The market town of Bromyard is six miles to the east and offers local services including schools, employment and shopping. Higher level services are available in Hereford (eight miles), Worcester or Gloucester (both 20 miles). The Area is crossed by two 'A' class roads – the A465 linking Hereford and Bromvard, and the A417 running north-south. These two main roads intersect at a roundabout junction to the west of Burley Gate.
- The Parish area consists of 6 ancient woodlands, 2 Local Wildlife Sites, no site of Special 1.7 Scientific Interest, no registered park and garden and no unregistered park and garden. The area falls within the River Wye Special Area of Conservation.
- 1.8 The Draft Ocle Pychard Group Parish NDP includes 3 main objectives, which are designed to deliver the overarching vision on the ground, and it is intended that these objectives will be supported by 13 criteria based planning policies and 1 main site allocation for housing. Alternative options were considered prior to reaching a decision over the format of the draft
- 1.9 There are numerous built heritage assets including numerous listed buildings. There are no Scheduled Ancient Monuments. The group parish has two conservation areas.
- 1.10 The vision for Ocle Pychard Group Parish in 2031 is as follows:
 - A home for thriving and distinct local communities, where the needs of all ages, including those of the younger generation, can be met;
 - A location which supports successful farming enterprises and other small businesses, providing local employment; and
 - A location where high-quality and sustainable community services and infrastructure are available; and

 A sustainable rural environment where the character of the villages, the natural beauty of the landscape, wildlife and historic heritage are protected and enhanced, providing an attractive and peaceful countryside for all to enjoy.

The 3 NDP objectives are as follows:

Objectives for housing

The Neighbourhood Development Plan will ensure that new housing contributes to thriving communities by:

- Identifying land for new housing and demonstrating delivery to meet the requirements of the Local Plan Core Strategy.
- Defining the extent of the settlements of Burley Gate, Ocle Pychard and Ullingswick.
- Requiring new housing to provide a mix of size and type of properties to meet community needs.

Objectives for economic and social development

The Neighbourhood Development Plan will guide economic and social development by:

- Supporting rural diversification and other forms of economic development which are appropriate to their location and setting.
- Working to improve electronic communications.
- Supporting renewable energy, particularly community-led proposals.
- Supporting the retention of existing community facilities and new provision.
- Identifying Community Actions in respect of matters outside the formal scope of the Neighbourhood Development Plan.

Objectives for the environment

The Neighbourhood Development Plan will ensure that the local environment is protected and enhanced by:

- Providing for the protection, conservation and enhancement of the natural and historic environments in accordance with Local Plan Core Strategy policies.
- Ensuring that new development is in keeping with its surroundings and appropriately designed and accessed.
- Supporting modern design approaches that make a positive contribution to local character and distinctiveness.

Context of Neighbourhood Plans

- 1.11 NDPs are a relatively new type of planning document that form a key part of the Government's localism agenda. They enable local communities to develop plans that reflect local aspirations, in accordance with strategic policies.
- 1.12 The Ocle Pychard Group Parish NDP must therefore conform to national planning policy set within the NPPF and strategic level local policy including the Herefordshire Local Plan (Core Strategy).
- 1.13 The Herefordshire Local Plan (Core Strategy) was adopted on the 16th October 2015.
- 1.14 Paragraph 216 of the NPPF and Planning Practice Guidance set out the weight that may be given to relevant policies in emerging plans, including NDPs, and indicated that weight may be given to relevant policies in emerging NDPs according to:
 - The stage of preparation of the emerging plan (the more advanced the preparation, the grater the weight that may be given);
 - The extent to which there are unresolved objections to relevant policies (the less significant the unresolved objections, the greater the weight that may be given); and

This document is copyright of Herefordshire Council.

- The degree of consistency of the relevant policies in the emerging plan to the policies in this Framework (the closer the policies in the emerging plan to the policies in the Framework, the greater the weight that may be given).
- This part of the NPPF is reinforced by Planning Practice Guidance published in March 2014, 1.15 which is clear that an emerging NDP may be a material planning considered once it has reached submission/local authorities publication stage (Regulation 16). This is reinforced by recent ministerial statements and case law (West Sussex), all of which have demonstrated that an emerging NDP may be a material consideration at the Regulation 16 stage¹.
- Table 4.14 of the Local Plan (Core Strategy) lists Burley Gate as a settlement which it 1.16 considers to be a sustainable location for growth, with a 15% proportional growth target as part of the Bromvard HMA. As part of the Group Parish, Ocle Pychard and Ullingswick are listed as 4.15 settlements as other settlements where proportionate housing is appropriate.
- 1.17 Once made (adopted) by Herefordshire Council, the Ocle Pychard Group Parish NDP will have a role in guiding future development proposals within the Parish, by setting out policies against which planning applications will be determined.

Structure of SEA

- 1.19 The structure of the document is as follows:
 - Section 2 Explains the SEA methodology and summarises the comments received in respect of the SEA Scoping Report
 - Section 3 Introduces the Ocle Pychard Neighbourhood Plan objectives and the SEA framework
 - Section 4 Appraises the objectives contained within the Neighbourhood Plan against the SEA framework
 - Section 5 Appraises the options considered within the Neighbourhood Plan against the SEA framework
 - Section 6 Appraises the policies contained within the Neighbourhood Plan against the SEA framework
 - Section 7 Discusses the implementation and monitoring of the Neighbourhood Plan
 - Section 8 Concludes the SEA report by outlining next steps

2.0 Methodology

- 2.1 The SEA process comprised several stages and which are summarised, in some detail, below.
- 2.2 Stage A involved 4 tasks and culminated in a Scoping Report:
 - Task A1: Identified and reviewed relevant policies, plans and programmes and environmental protection objectives from European, National and Local sources.
 - Task A2: Collected baseline information to provide a picture of past, present and likely future conditions within the area. This helped to establish indicators which will be used to monitor the effects and performance of the Ocle Pychard NDP.
 - Task A3: Focused on the environmental issues identified from the

This document is copyright of Herefordshire Council. Please contact the Neighbourhood Planning team if you wish to reuse it in whole or part

¹ For the avoidance of doubt, this NDP is currently at the Draft Plan Stage (Regulation 14) and cannot, therefore, be given weight in reaching decisions on planning applications

- baseline, highlighting key issues and problems within the neighbourhood area.
- Task A4: Used the information gathered from Tasks A1-A3 to develop a set of SEA objectives, sometimes referred to as the 'sustainability framework'.
- Task A5: Collated the results of Tasks A1-A4 within a Scoping Report, a document which was subject to a statutory 5 week consultation.
- 2.3 Stage B involved 4 tasks and assessed the effects of the NDP.
 - Task B1: Tested NDP Objectives against the SEA Objectives
 - Task B2: Developed and refined the NDP options and policies
 - Task B3/B4: Predicted and evaluated the significant effects of the NDP
- 2.4 Stage C involved preparing an Environmental Report. This report presents information compiled during Stage B of the SEA process and constitutes the Draft Environmental Appraisal of the NDP. It accompanies the Draft Plan during its formal Regulation 14 consultation with people who live, work and carry out businesses in the neighbourhood area, as well as statutory bodies listed in the Neighbourhood Planning (General) Regulations 2012.
- 2.5 Producing an Environmental Report was therefore a legal requirement and the submission of this report to Herefordshire Council forms Stage D of the SEA process.

Scoping Report Consultation

- 2.6 With regard to the SEA scoping assessments, documents A1 to A4 were completed by a Herefordshire Council Planning Officer and sent to the Parish Council for comment, in readiness for a 5 week consultation with statutory bodies, pursuant to the Environmental Assessment of Plans and Programmes Regulations 2004.
- 2.7 After the document was approved by the Parish Council, the Ocle Pychard Group Parish SEA Scoping Report was available to four² statutory bodies for consultation from 21 February 2017 to 28 March 2017.

Consultation outcomes from Statutory Consultees

- 2.8 The consultation resulted in 2 responses, both of which are attached at Appendix 3.
- 2.9 Both responses were collated and incorporated within this document where relevant.

Natural England:

Commented that:

We welcome the production of this SEA Scoping report. The following comments are intended to further improve the SEA and its usefulness in assessing the Neighbourhood Plan.

Appendix A1 - Plans, policies and programmes

Natural England approves of the plans, policies and programmes listed.

Appendix A2 - Baseline information

Water, air, soil and material assets

This section (or suitable alternative) should include information on geodiversity. The baseline and assessment should make reference to geological conservation and the need to conserve, interpret and manage geological sites and features, both in the wider environment and in relation to designated features. The Herefordshire & Worcestershire Earth Heritage Trust may be of assistance. Soil

This document is copyright of Herefordshire Council. Please contact the Neighbourhood Planning team if you wish to reuse it in whole or part

² Statutory consultation bodies: Natural England; English Heritage; Environment Agency Natural Resources Wales

Natural England notes and supports the consideration of best and most versatile agricultural land at objective 18.

Appendix A3 – Environmental issues identified from the baseline

We welcome the recognition that development can be a pressure on biodiversity and the inclusion of landscape and soils as environmental issues, as per our previous recommendations in response to other neighbourhood plan SEA Scoping reports

Appendix A4

Under the SEA topic "Nature Conservation (Biodiversity, flora and fauna) we note and support the inclusion of the target of "no net losses" of biodiversity.

Under the SEA topic "Landscape" we suggest that reference could be made to the county Landscape Character Assessment and Landscape Characterisation studies including Historic Landscape Characterisation if this has been carried out. Applications resulting in the loss of open space could be monitored.

Habitats Regulations Assessment Screening

Where a Neighbourhood Plan could potentially lead to significant environmental effects it will be necessary to screen the Plan in relation to the Habitats and Species Regulations (2010), as amended (the 'Habitats Regulations'). One of the basic conditions that will be tested at Examination is whether the making of the plan is compatible with European obligations and this includes requirements relating to the Habitats Directive.

In relation to the Habitats Regulations, a Neighbourhood Plan cannot progress if the likelihood of significant effects on any European Site, either alone (or in combination with other plans and projects) cannot be ruled out) (see Schedule 2, The Neighbourhood Planning (General) Regulations 2012). Therefore measures may need to be incorporated into the Neighbourhood Plan to ensure that any likely significant effects are avoided in order to secure compliance with the Regulations. A screening exercise should be undertaken if there is any doubt about the possible effects of the Plan on European protected sites. This will be particularly important if a Neighbourhood Plan is to progress before a Local Plan has been adopted and/or the Neighbourhood Plan proposes development which has not be assessed and/or included in the Habitats Regulations Assessment for the Local Plan.

Historic England: Have no substantive concerns as to the contents of the document.

Environment Agency: No comments received

Natural Resources Wales: No comments received

3.0 The SEA Framework

- 3.1 As mentioned previously, Stage A of the SEA identifies and reviews relevant policies, plans and programmes and environmental protection objectives from European, National and Local sources (refer to Table A1 in Appendix 2 for details of those documents that were reviewed in completing Stage A of SEA on the Ocle Pychard Group Parish NDP).
- 3.2 The requirement to undertake this 'context review' is contained in Annexes 1(a) and (e) of the SEA Directive which states that an Environmental Report should include:
 - "...an outline of the contents, main objectives of the plan or programme and relationship with other relevant plans and programmes" and
 - "...the environmental protection objectives, established at international, Community or Member State level, which are relevant to the plan or programme and the way those objectives and any environmental considerations have been taken into account during its preparation"

Policy context

3.3 The Ocle Pychard Group Parish NDP will deliver the Local Plan (Core Strategy) at parish level by adding locally specific detail to strategic policies. As a consequence, the Scoping

Report for the NDP was based on the context review Herefordshire Council undertook for its Local Plan (Core Strategy).

- 3.4 The results of this assessment (context review) provide the source of the local baseline data and have been incorporated into the SEA framework. It should be noted that:
 - No list of policies, plans and programmes can ever be exhaustive and that Herefordshire Council has selected those considered to be of particular relevance to the planning system;
 - New or revised plans and policies can emerge during the SEA process
- 3.5 The following strategies and plans have been reviewed and, where appropriate, incorporated within the SA Framework objectives:
 - The EC Conservation of Habitats and Species Regulations (2010) These regulations transpose the Habitats Directive in England, Wales and to a limited extent Scotland by ensuring that activities are carried out in accordance with the Habitats Directive, which is to protect biodiversity through the conservation of natural habitats and species of wild flora and fauna.
 - The EC Water Framework Directive (2000) Commits all EU member states to achieve good qualitative and quantitative status of all water courses by 2015
 - The Wildlife and Countryside Act (1981) The major legal instrument for wildlife protection in Britain, although other significant acts have been passed since. It has numerous parts and supplementary lists and schedules many of which have been amended since publication.
 - Biodiversity 2020: A strategy for England's wildlife and ecosystem services (2011) Forms part of the UK's Post-2010 Biodiversity Framework by setting out England's
 contribution towards the UK's commitments under the United Nations Convention of
 Biological Diversity.
 - The Countryside and Right of Way Act (2000) Creates a statutory right of access on foot to certain types of open land, to modernise the public rights of way system, to strengthen nature conservation legislation, and to facilitate better management of AONBs
 - The Natural Environment and Rural Communities Act (2006) Designed to help achieve a rich and diverse natural environment and thriving rural communities through modernised and simplified arrangements for delivering Government policy.
 - Revised EU Sustainable Development strategy (2009) Sets out a single strategy on how the EU will more effectively meet its long-standing commitment to meet the challenges of sustainable development.
 - National Planning Policy Framework (NPPF) (2012) Consolidates the suite of PPG/PPS into one succinct planning policy document.
 - Planning Practice Guidance (2013) Sets out the vision, objectives and policies for the Herefordshire Local Plan (Core Strategy), which will guide development across the county up to 2031.
 - Herefordshire Local Transport Plan 3 (LTP) 2013-2015 Sets out the Council's strategy for supporting economic growth, social inclusion and reducing the environmental impacts of transport, as well as the program of investment for the period April 2013 to April 2015.

 Understanding Herefordshire Report (2014) - Important to understand the place such as the local economy natural and built environment in which people live, learn and work as part of understanding their quality of life. Enable development for economy and housing to required levels and growth should be supported by sustainable transport measures.

- Malvern Hills AONB Management Plan 2009-2014 (2009) Identifies the issues and challenges facing the special features of the area and contains 24 guiding principles and 46 strategic objectives which will help address them.
- Wye Valley AONB management Plan 2009-2014 (2009) The Management Plan is the prime document which sets out the vision for the area and the priorities for its management.
- Herefordshire Economic Development Strategy 2011-2016 Aims to increase the economic wealth of Herefordshire by setting out proposals and to support business growth up to 2016.
- Herefordshire Employment Land Study (2012) Includes employment land assessments for the plan period 2011-2031. The study includes Quantitative and Qualitative assessments of employment land, assessment of market demand and need, as well as providing forecasts and recommendations for future employment need over the plan period.
- Herefordshire Strategic Housing Land Availability Assessment (SHLAA) (2009) The SHLAA aims to justify site allocations in plans by:
 - o Identifying sites which are capable of delivering housing development
 - Assessing sites for their housing potential; and
 - o Predicting when a site could be developed for housing.
- Herefordshire Local Housing Market Assessment (LHMA) (2013) Builds on an earlier Strategic Housing Market Assessment (SHMA) developed for Herefordshire and Shropshire. Its purpose is to inform the Local Plan's policies regarding housing need and demand (for market and affordable housing) within each of the 7 Housing Market Areas (HMAs) in Herefordshire between 2011 and 2031.
- Herefordshire Local Housing Requirements Study (2012) Technical assessment of the housing market and potential future local housing requirements which supports planning policy regarding the amount of growth, housing tenure and housing type needed within Herefordshire up to 2031.
- Herefordshire Rural Housing Background Report (2013) Provides the justification for the proportional housing growth targets outlined in the Core Strategy
- Herefordshire Draft Gypsies and Travellers Assessment (2013) Assesses the accommodation needs of Gypsies and Travellers across Herefordshire.
- Herefordshire Local Biodiversity Action Plan (2007) Focuses conservation
 efforts on the areas within Herefordshire that will result in the greatest benefit for
 ecological networks, habitats and species.
- Building Biodiversity into the LDF (2009) Provides the Council's Local Plan (Core Strategy) with evidence in respect of biodiversity and geodiversity, identifying both opportunities and constraints across Herefordshire.

• Herefordshire Green Infrastructure Strategy (2010) - Develops a framework of natural and culturally important features and functions so that planning for a sustainable future is at the heart of planning within Herefordshire.

- Renewable Energy Study (2010) Assesses the energy demand within Herefordshire and the ability for the county to accommodate renewable and low carbon energy technologies.
- Herefordshire Playing Pitch Assessment (2012) Produces a strategic framework, audit and assessment and needs analysis of outdoor sports pitches and facilities for Herefordshire. The document arises as a result of a recommendation in the Herefordshire and Worcestershire Sports Facilities Framework to develop local standards for playing fields and sports pitches throughout Herefordshire.
- Open Spaces Study (2006) The 2006 space audit and assessment of need is a snap shot of the quality, quantity and distribution of open space across Herefordshire.
- Play Facilities Study (2012) The Play Facilities Study 2012 updates the
 previous play facilities analysis under the Open Spaces Study 2006 and provides
 guidance and a framework for the development, delivery and continued
 sustainability of providing new and improved play facilities for children and young
 people in Herefordshire to 2031.
- Strategic Flood Risk Assessment (SFRA) and Water Cycle Study (2009) The
 Strategic Flood Risk Assessment (SFRA) provides a summary of flood risk in
 Herefordshire to inform the location of future development. The Water Cycle
 Study examines how water resources and water supply infrastructure,
 wastewater treatment, water quality, sewerage and flood risk could constrain
 growth across Herefordshire.
- 3.6 Appendix 1 of the Ocle Pychard Group Parish NDP Scoping Report provides additional detail on the Plans, Policies and Programmes mentioned above and identifies the implications for the SEA and NDP.

SEA Objectives and baseline characteristics

3.7 The SEA objectives that were used at Stages A and B of the process are listed in the following table.

SEA C	SEA Objective									
1	To maintain or enhance nature conservation (biodiversity, flora and fauna)									
2	To maintain or enhance the quality of landscapes and townscapes									
3	To improve the quality of surroundings									
4	To conserver or where appropriate enhance the historic environment and culture heritage									
5	To improve air quality									
6	To reduce the effect of traffic on the environment									
7	To reduce contributions to climate change									
8	To reduce vulnerability to climate change									
9	To improve water quality									
10	To provide for sustainable sources of water supply									
11	To avoid, reduce and manage flood risk									
12	To conserve soil resources and quality									
13	To minimise the production of waste									

This document is copyright of Herefordshire Council.

Please contact the Neighbourhood Planning team if you wish to reuse it in whole or part

To improve the health of the population
 To reduce crime and nuisance
 To conserve natural and manmade resources

- 3.8 The SEA objectives detailed above conform to the SEA Directive, and are derived from the Sustainability Appraisal undertaken for the Herefordshire Local Plan Core Strategy 2011-2031.
- 3.9 Baseline information gathered during Stage A of the SEA process provided details of the current environmental characteristics of the neighbourhood area and the status of its natural assets and features (refer to Appendix 2). This information was analysed as part of Task B2 of SEA, which looked at the extent to which the emerging NDP policies will help or obstruct these characteristics.
- 3.10 Following the completion of Task B2 of SEA there were no major issues identified against environmental impacts.
- 3.11 The NDP proposes that 1 main site is allocated for development and alongside this site and the small site identification and windfall identification, contains 13 criteria-based policies.
- 3.12 Baseline characteristics within the SEA detail the current environmental status of environmental characteristics in the neighbourhood plan area from different sources. The source of Baseline Information used in Table A2 in Appendix 2, and analysed in Table B2 can be found in Appendix 4.
- 3.13 There are four objectives for which there is no local baseline data available and therefore this provides a limitation on the baseline data and whether the NDP policies are able to more towards or away from this data, this also means that there are no future trends to link the SEA objective too.

4.0 Assessing the NDP Objectives

4.1 The following are objectives listed in the NDP that aim to realise the vision for Ocle Pychard Group Parish in 2031:

Objectives for housing

The Neighbourhood Development Plan will ensure that new housing contributes to thriving communities by:

- Identifying land for new housing and demonstrating delivery to meet the requirements of the Local Plan Core Strategy.
- Defining the extent of the settlements of Burley Gate, Ocle Pychard and Ullingswick.
- Requiring new housing to provide a mix of size and type of properties to meet community needs.

Objectives for economic and social development

The Neighbourhood Development Plan will guide economic and social development by:

- Supporting rural diversification and other forms of economic development which are appropriate to their location and setting.
- Working to improve electronic communications.
- Supporting renewable energy, particularly community-led proposals.
- Supporting the retention of existing community facilities and new provision.
- Identifying Community Actions in respect of matters outside the formal scope of the Neighbourhood Development Plan.

Objectives for the environment

The Neighbourhood Development Plan will ensure that the local environment is protected and enhanced by:

This document is copyright of Herefordshire Council.

Please contact the Neighbourhood Planning team if you wish to reuse it in whole or part

- Providing for the protection, conservation and enhancement of the natural and historic
- Ensuring that new development is in keeping with its surroundings and appropriately designed and accessed.

environments in accordance with Local Plan Core Strategy policies.

- Supporting modern design approaches that make a positive contribution to local character and distinctiveness.
- 4.2 The table below tests these NDP objectives against the SEA objectives, providing a summary of the results of Task B1 of SEA. The full results are available at Appendix 4 of this report.
- 4.3 The majority of those NDP objectives which have a relationship with the SEA framework are positively compatible with it or have an unknown effect, requiring more detail at planning application stage or in policy detail.
- 4.4 The objectives had an uncertain impact on some of the key SEA Objectives relating to the environment aspects of water, mainly 9 and 10. This is because at this this stage given the lack of detail over the exact specification and or locations of schemes that may come to fruition as a result of the implementation of these objectives; however, it is accepted that further development of the planning policies that relate to these objectives would move them towards a compatible outcome.
- 4.5 Task B1 of the SEA did not identify any major potential conflicts between the NDP objectives and the SEA framework.

Key:	
+	Compatible
-	Possible conflict
0	Neutral
X	No relationship between objectives
?	Unclear, more information needed

NDP Objectives	SEA	Objective	s													
	1	2	3	4	5	6	7	8	9	10	11	12	13	14	15	16
Objective 1 Housing	+	++	++	+	?	+	?	?	?	?	+	+	X	+	+	?
Objective 2 Economic and social development	+	++	++	+	+	?	+	+	?	?	?	+	X	+	X	+
Objective 3 for the environment:	++	++	++	++	+	+	+	+	?	?	?	?	X	X	X	+

5.0 Assessing the NDP Options

5.1 All options that were considered by Ocle Pychard Group Parish during the development of their Plan have been assessed as part of the SEA, the summary matrix of the assessment

can be found in Table B2 options these tables are in Appendix 4.

- 5.2 The options covered were are followed:
 - Option 1- Do nothing and NDP and let HC use the Core Strategy and Allocations Plan
 - Option 2- Use a criteria based plan only
 - Option 3-Allocate sites
 - Option 4- Define settlement boundaries
 - Option 5- Define settlement boundaries and allocate sites

The Neighbourhood Planning Steering Group chose to recommend Option 5 to the Parish Council and has based the Ocle Pychard Group Parish Neighbourhood Plan upon that approach.

- 5.3 These options were formulated from the responses to residents' surveys and community consultation. The results of which will feed into the identification of the preferred options and ultimately the draft policies.
- 5.4 A 'do nothing' option (option 1) was considered by the Parish, i.e. not undertaking a Neighbourhood Development Plan, however this was discounted after due consideration at an early stage by the Parish Council.
- 5.5 The options all had a generally positive or unknown impact upon the Baseline data and SEA objectives, in particular Option 3 and Option 5 would have the least impact upon the environment and will provide the most certainty for delivering housing as they allocated sites. Option 2, to only use criteria based plan was not acceptable as housing was required to be delivered in the NDP area. Option 4 and 5, to define a settlement boundary, had a positive impact on the baseline objectives and help set out criteria for potential development and definition of a new settlement boundary will need to consider the SEA objectives.
- 5.6 Overall all of the options had mainly a positive effect on the SEA objectives and baseline. If the policies that are developed incorporated the elements of the options that are ensuring mitigation of new development and additional details are provided for the location and design of any proposed site then the assessment of the policies should result in a positive result. As these options were generally moving towards the SEA objectives any further alternatives would probably be moving away and therefore no further options are required to be assessed.
- 5.7 Overall the last three options had a positive effect on the SEA objectives and baseline, if the policies that are developed incorporated the elements of the options that are ensuring mitigation of new development and additional details are provided for the location and design of any proposed site then the assessment of the policies should result in a positive result. As these options were generally moving towards the SEA objectives any further alternatives would probably be moving away and therefore no further options are required to be assessed. Option 1, to do nothing was not deemed to be relevant against the baseline as it was not directly contributing to any locally specific environmental issues.

NDP Options	SEA	SEA Objectives														
	1	2	3	4	5	6	7	8	9	10	11	12	13	14	15	16
Option 1	х	х	х	х	х	х	х	х	х	х	Х	х				Х
Option 2	+	+	+	+	+	+	+	+	+	+	+	+				+
Option 3	++	++	++	++	++	+	+	+	+	+	+	+				+
Option 4	++	++	++	++	++	+	+	+	+	+	+	+				+

6.0 Appraisal of the policies

- 6.1 A key part of developing a plan such as the Ocle Pychard Group Parish NDP is developing a range of options and testing these, so that a preferred way forward can be selected.
- 6.2 The following, emerging set of draft policies can be appraised for the purposes of Stage B of the SEA:
- OPG1 Sustainable Development
- OPG2 Development needs and requirement
- OPG3 Burley Gate
- OPG4 Land East of the Telephone Exchange, Burley Gate
- OPG5 Ocle Pychard
- OPG 6 Ullingswick
- OPG7 Economic development in Ocle Pychard
- OPG8 Communications and broadband
- OPG9 Renewable energy
- OPG10 Community facilities
- OPG11 Natural environment
- OPG12 Historic environment
- OPG13 Design and access

Stage B of SEA

- In the context of Task B1 of SEA, the previous section of this report identified that many of the NDP objectives are compatible with the SEA framework, while others had either a neutral impact, no relationship with the SEA objectives or if needed; further information such as location of development. Additional policy safeguards within the NDP and Local Plan (Core Strategy) would help mitigate any possible conflicts.
- 6.4 With regard to Task B2 of SEA, the NDP policies were measured against both the SEA framework and the baseline characteristics identified during Stage A of the process. Full details of this appraisal are attached at Appendix 4.
- 6.5 The policies largely score as positive or are not relevant against the SEA objectives and will not, therefore, have an adverse impact on the baseline characteristics or immediate environmental impacts. This is because they are criteria based policies which only consider schemes on their own merits, as and when planning applications are submitted to the local planning authority.
- Impact on water quality, water supply and flood risk can be fully assessed further when more details are known, such as location, scale and type of development. This could be determined on an individual basis at planning application stage. Mitigation measures have been included within the Core Strategy and criteria policies within the NDP.

NDP Options and Policies																
	1	2	3	4	5	6	7	8	9	10	11	12	13	14	15	16
Baseline	1	2	3	4	5	6	7	8	9	10	11	12	Х	X	X	16
OPG1 Sustainable Development	++	++	++	++	?	+	0	0	?	?	?	+				+
OPG2 Development needs and requirement	+	++	++	+	?	?	?	?	?	?	?	?				+
OPG3 Burley Gate	+	++	++	++	?	?	?	?	?	?	?	?				+
OPG4 Land East of the Telephone Exchange, Burley Gate	+	++	++	++	?	+	?	?	?	+	х	+				+
OPG5 Ocle Pychard	+	++	++	++	?	?	?	?	?	?	?	?				+
OPG 6 Ullingswick	+	++	++	++	?	?	?	?	?	?	?	?				+
OPG7 Economic development in Ocle Pychard	+	+	++	+	+	+	0	0	?	?	?	+				+
OPG8 Communicati ons and broadband	x	+	+	+	x	+	+	?	x	?	x	+				+
OPG9 Renewable energy	++	++	++	++	+	++	+	+	+	+	?	+				+
OPG10 Community facilities	0	++	++	+	+	++	+	+	x	x	х	+				+
OPG11 Natural environment	++	+	+	++	+	x	0	+	0	0	+	++				++
OPG12 Historic environment	0	++	++	++	+	x	+	+	+	?	?	++				++
OPG13 Design and access	++	++	++	++	++	+	+	+	+	+	?	+				++

- 6.7 The results of Task B3, as shown at Appendix 4, demonstrate that the cumulative impact of the NDP policies over the course of the plan period is generally positive. Although some policies may have a neutral or uncertain impact during the first 5 years of the plan period, there is no reason why they cannot have a positive effect in the medium to long-term due to policy safeguards included in the Local Plan (Core Strategy); these safeguards should avoid or mitigate against unacceptable adverse impacts.
- Task B4 of SEA brings together the results of earlier tasks and thus identifies the cumulative impact of the entire of the NDP. This task, which is also attached at Appendix 4, reveals that the objectives and policies contained in the Ocle Pychard NDP are by and large in general conformity with the Local Plan (Core Strategy), which means that the cumulative effect of the plan will contribute to the achievement of the SEA objectives.

None of the NDP policies are considered to be in direct conflict with or propose greater levels of growth and development than strategic policies contained in the Local Plan (Core Strategy), which themselves have undergone a full Sustainability Appraisal.

Stage D of the SEA - assessment changes to policies

- 6.10 Regulation 14 Draft Plan Consultation As mentioned previously, three policies were amended following the Draft Plan stage; these changes were necessitated by comments received during the consultation period. Wording changes were made to policy OPG2, OPG3 and OPG4 in light of the consultation comments to add additional clarification on the criteria for local allocation of new development in accordance with Herefordshire Councils guidelines.
- 6.11 The amended policies OPG2, OPG3 and OPG4 were re screened for their cumulative impact over the course of the plan period. The results of this assessment, shown at Appendix 8, reveal that the outcomes Stage B of the SEA process mentioned above were largely unaffected by the refinements. The conclusion for amended policies OPG2, OPG3 and OPG4 is that these criteria based policies will have no significant effects towards the surrounding environment.

7.0 Implementation and monitoring

- 7.1 Herefordshire Council as the Local Planning Authority should make arrangements to monitor the significant effects of implementing a neighbourhood plan.
- 7.2 Indeed, Regulation 17 of the Environmental Assessment of Plans and Programmes Regulations 2004 requires the Local Planning Authority to monitor the significant environmental effects of the implementation of any NDP that was subject to SEA, in order to identify unforeseen adverse effects at an early stage and to enable appropriate remedial actions.
- 7.3 Accordingly, Herefordshire Council will monitor outcomes from the NDP policies and the results of these will be reported in the Council's Annual Monitoring Report (AMR).
- 7.4 The AMR runs from 1 April to 31 March each year and the topics covered therein include the following:
 - Housing delivery;
 - Previously developed land
 - Housing completions
 - Affordable housing conditions
 - Employment land delivery.

8.0 Next steps

- 8.1 This report will be subject to a formal public consultation of 6 weeks duration alongside the Draft Ocle Pychard NDP.
- 8.2 Responses on the Draft NDP will be reviewed and the plan amended where appropriate.
- 8.3 Any changes made to the NDP as a consequence of the Regulation 14 consultation with those who live, work or carry out business in the neighbourhood area, as well as statutory consultation bodies, will trigger a review of the SEA, unless they do not materially affect the outcomes of Stage B of the SEA process.

Appendix 1



Initial Habitat Regulations Assessment and Strategic Environmental Assessment Screening Notification

The Neighbourhood Planning (General) (Amendment) Regulations 2015 (Reg. 32)

Conservation of Habitats and Species Regulations 2010 (d)

Neighbourhood Area:	Ocle Pychard Group Neighbourhood Area				
Parish Council:	Ocle Pychard Group Parish Council				
Neighbourhood Area Designation Date:	3 May 2016				

Introduction

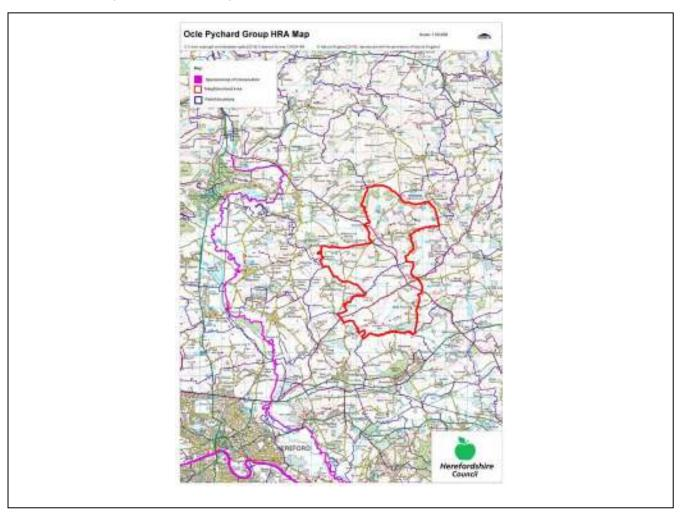
This Initial Habitat Regulations Assessment (HRA) and Strategic Environmental Assessment (SEA) Screening has been undertaken to assess whether any European sites exist within or in proximity to the Neighbourhood Area which could be affected by any future proposals or policies.

Through continual engagement the outcomes of any required assessments will help to ensure that proposed developments will not lead to Likely Significant Effects upon a European site or cause adverse impacts upon other environmental assets, such as the built historic or local natural environment.

This document is copyright of Herefordshire Council, please contact the Neighbourhood Planning team if you wish to reuse it in whole or part

HRA Initial Screening

Map showing relationship of Neighbourhood Area with European Sites (not to scale)



River Wye (including the River Lugg) Special Area of Conservation (SAC):

Does the Neighbourhood Area have the River Wye (including the River Lugg) in or next to its boundary?	N	The River Wye is 3km away from the Group Parish
Is the Neighbourhood Area in the hydrological catchment of the River Wye (including the River Lugg) SAC?	Y	The Group Parish is within the hydrological catchment of the River Lugg.
If yes above, does the Neighbourhood Area have mains drainage to deal with foul sewage?	Υ	There is mains drainage at Ocle Pychard and Bullocks Bridge (near Ullingswick)

Downton Gorge SAC:

Is the Neighbourhood Area within 10km of Downton Gorge SAC?	N	Downton Gorge is 26km away from the
---	---	-------------------------------------

River Clun SAC:											
Does the River Clun border the Neighbourhood Area	N	River Clun does not border the Group Parish.									
Wye Valley & Forest of Dean Bat Sites SAC:											
Is the Neighbourhood Area within 10km of any of the individual sites that make up the Wye Valley & Forest of Dean Bat Sites?	N	Wye Valley and Forest of Dean Bat Sites are 25km away from the Group Parish.									
Wye Valley Woodlands SAC:											
Is the Neighbourhood Area within 10km of any of the individual sites that make up the Wye Valley	N	Wye Valley Woodlands are 29km away from the Group Parish.									

Group Parish.

HRA Conclusion:

Woodlands Site?

The assessment above highlights that European Sites will need to be taken into account in the future Neighbourhood Development Plan for the Ocle Pychard Group Neighbourhood Area and a Full HRA Screening will be required.

European Site

(List only those which are relevant from above)

River Wye (including the River Lugg) SAC

Strategic Environmental Assessment Initial Screening for nature conservation landscape and heritage features

The following environmental features are within or in general proximity to the Ocle Pychard Group Neighbourhood Area and would need to be taken into account within a Strategic Environmental Assessment. In addition, the NDP will also need to consider the other SEA topics set out in Guidance Note 9a to ensure that the plan does not cause adverse impacts.

		Within Neighbourhood Area		Bordering Neighbourhood Area					
SEA features	Total number	Name(s)	Total number	Name(s)					
Ancient Woodland	6	Ely Poles Wood; Round Hill; Redhill Coppice; Jordans Coppice; Long Coppice; 1 Unnamed plot of land.	8	Venns Wood; Combs Hill Wood; Westfields Wood; Dudales Wood; Huddle Wood; Pye Coppice; Ash Coppice; Westhide Wood.					
Areas of Outstanding Natural Beauty (AONB)	0	-	0	-					
Conservation Areas	2	Ocle Pychard; Ullingswick.	0	-					
Flood Areas	Flood Zon	es 2 and 3 run along the Parish Boundaries of	Ocle Pychard, F	elton and Ullingswick.					
Geoparks	0	-	0	-					
Listed Buildings	There are	numerous Listed Buildings in the Neighbourho	od Area						
Local Geological Sites (LGS)	0	-	0	-					
Local Wildlife Sites (LWS)	2	Woodlands above Ullingswick; Jordans Coppice.	8	Upper Maund Common; Venns Wood; Maund Common; Dudales Wood and Old Coppice; Cowarne Wood; Ash Coppice; Old canal at Monkhide;					

					Woodland on Shucknall.
Mineral Reserves	0	-		3	South of Little Cowarne, Hundred Bank Cottage to Mount Pleasant; South of Little Cowarne, Crossways to Starpit Farm, Much Cowarne; Bodenham Moor, north west of Maund Bryan.
National Nature Reserve (NNR)	0	-		0	-
Nature Trails	1	Three Rivers Ride.		1	Bromyard Walks.
Registered Parks and Gardens	0	-		0	-
Scheduled Ancient Monuments (SAM)	0	-		3	Churchyard cross at St Mary The Virgins Churchyard; Medieval Settlement at Much Cowarne immediately south east of Mill House; Churchyard cross at St Bartholomew's Churchyard.
Sites of Importance in Nature Conservation (SINC)	0	-		0	-
Special Areas of Conservation (SAC)	0	-		0	-
Unregistered parks and gardens	0	-		4	Venn Wood; Cowarne Court; Westhide Court; Porch House.
			SSSI Status		SSSI Status
Sites of Special Scientific Interest (SSSI)	0	-	-	0	-

Decision Notification:

The initial screening highlights that the Neighbourhood Development Plan for the Ocle Pychard Group Neighbourhood Area:

a) Will require further environmental assessment for Strategic Environmental Assessment and Habitats Regulations Assessment.

Assessment date: 13 April 2016

Assessed by: James Latham

Appendix 1: European Sites

The table below provides the name of each European Site, which has been screened in for the purposes of neighbourhood planning in Herefordshire; includes their site features of integrity; and vulnerability data. This is based on the sites individual features of integrity and their vulnerabilities, which could include distance criteria. This has been used in identifying which parishes are likely to require a full HRA Screening of their future Neighbourhood Development Plan, to establish if their plan might have Likely Significant Effects on a European Site.

Downton Gorge

Site Features: Tilio-Acerion forests of slopes, screes and ravines

Vulnerability data: 10km for air quality associated with poultry units or other intensive agricultural practices.

River Clun

Site Features: Freshwater pearl mussel Margaritifera margaritifera

Vulnerability data: Water quality is important to maintain the site feature. Parishes either side of the River Clun will be affected.

River Wye

Site Features: Water courses of plain to montane levels with the *Ranunculion fluitantis* and *Callitricho-Batrachion* vegetation. Transition mires and quaking bogs. White-clawed (or Atlantic Stream) crayfish *Austropotamobius pallipes*. Sea lamprey *Petromyzon marinus*. Brook lamprey *Lampetra planeri*. River lamprey *Lampetra fluviatilis*. Twaite shad *Alosa fallax*. Atlantic salmon *Salmo salar*. Bullhead *Cottus gobio*. Otter *Lutra lutra*. Allis shad *Alosa alosa*

Vulnerability data: Proximity: Developments should not be within 100m of the designated bank. Some developments beyond 100m may also have impacts based on proximity and these issues should be addressed where possible when developing NDP policy and choosing site allocations.

Water Quality: Within the whole catchment of the River Wye, which includes the River Lugg, mains drainage issues with regards to water quality are being resolved through the Core Strategy / Local Plan and development of a Nutrient Management Plan. Welsh Water should be consulted to ensure that the proposed growth will be within the limit of their consents.

Otters: "An otter will occupy a 'home range', which on fresh waters usually includes a stretch of river as well as associated tributary streams, ditches, ponds, lakes and woodland. The size of a home range depends largely on the availability of food and shelter, and the presence of neighbouring otters. On rivers, a male's home range may be up to 40km or more of watercourse and associated areas; females have smaller ranges (roughly half the size) and favour quieter locations for breeding, such as tributary streams.

Otters without an established home range are known as 'transients'. They are mostly juveniles looking for a territory of their own, or adults that have been pushed out of their territories. Transient otters may use an area for a short while, but they will move on if conditions are not suitable or if they are driven away by resident otters. Transients will have been important in extending the range of otters, but they are very difficult to identify from field signs.

Within a home range an otter may use many resting sites. These include above-ground shelters, such as stands of scrub or areas of rank grass, and underground 'holts' – for example, cavities under tree roots and dry drainage pipes."

Wye Valley and Forest of Dean Bat Sites

Site Features: Annex II species that are a primary reason for site selection: Lesser horseshoe bat *Rhinolophus hipposideros*. Greater horseshoe bat *Rhinolophus ferrumequinum*

Vulnerability data: Lesser Horseshoe bats are known to migrate between 5km and 10km between their summer and winter roosts. The Lesser Horseshoe Bat is vulnerable to disturbance; light pollution; and habitat loss. Check with the planning ecologist for other issues.

Greater Horseshoe bats are known to migrate between 20-30km between their summer and winter roosts.

NDPs closest to the European Site will need to consider:

Woodland habitat buffer.

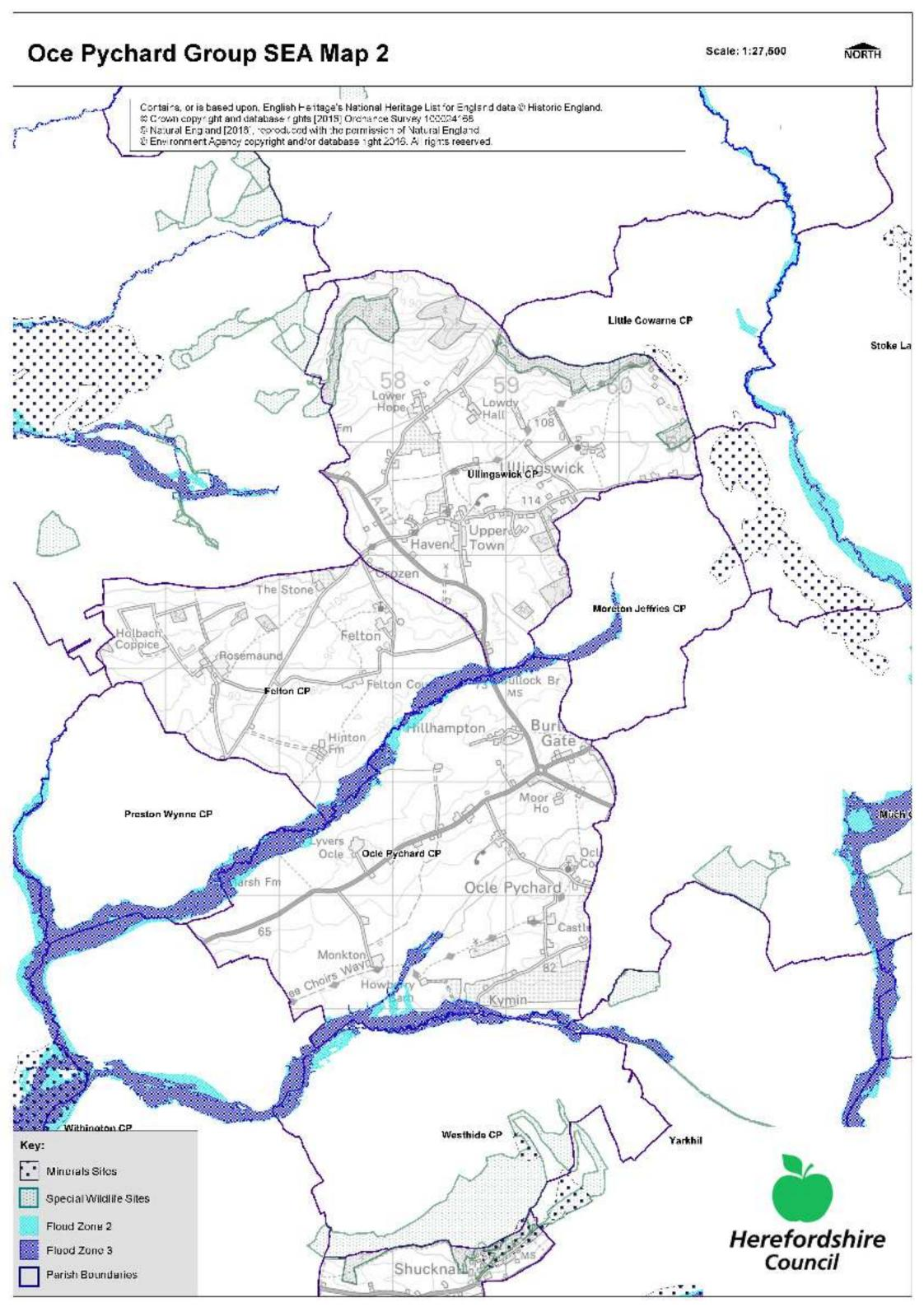
Lesser Horseshoe Bat: Old buildings; woodland locations; sheltered valleys, extensive deciduous woods or dense scrub, close to roost sites. In areas of fragmented habitats, linear habitats such as hedgerows are important corridors. Vulnerable to loss or disturbance of both summer and winter roosts and removal of linear habitat.

Greater Horseshoe Bat: Large buildings, pasture, edge of mixed deciduous woodland and hedgerows. Mixed land-use especially south-facing slopes, favours beetles, moths and insects they feed on. During the winter they depend on caves, abandoned mines and other underground sites for undisturbed hibernation. A system/series of sites required. Vulnerable to loss of insect food supply, due to insecticide use, changing farming practices and loss of broad-leaved tree-cover and loss / disturbance of underground roosts sites.

Wye Valley Woodlands

Site Features: Annex I habitats that are a primary reason for site selection: Beech forests *Asperulo-Fagetum, Tilio-Acerion* forests of slopes, screes and ravines, *Taxus baccata* woods of the British Isles. Annex II species present as a qualifying feature, but not a primary reason for site selection: Lesser horseshoe bat *Rhinolophus hipposideros*, 51-100 residents

Vulnerability data: Lesser Horseshoe bats are known to migrate between 5km and 10km between their summer and winter roosts. The Lesser Horseshoe Bat is vulnerable to disturbance; light pollution; and habitat loss. Check with the planning ecologist for other issues. NDPs closest to the European Site will need to consider: Woodland habitat buffer. Lesser Horseshoe Bat: Old buildings; woodland locations; sheltered valleys, extensive deciduous woods or dense scrub, close to roost sites. In areas of fragmented habitats, linear habitats such as hedgerows are important corridors. Vulnerable to loss or disturbance of both summer and winter roosts and removal of linear habitat.



Appendix 2

Strategic Environmental Assessment



Ocle Pychard Group Neighbourhood Area

Scoping Report

February 2017



Consultation on the Scoping Report

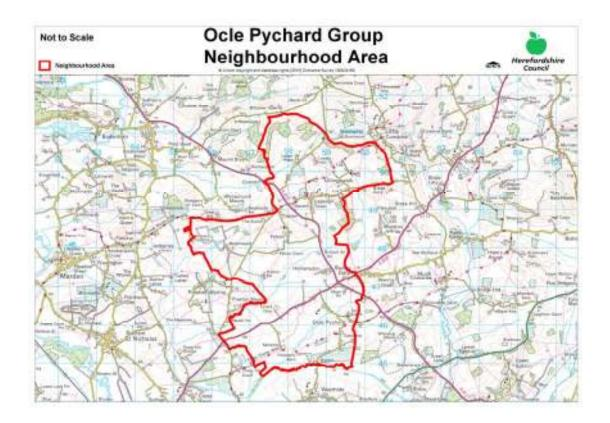
The aim of the consultation process is to involve and engage with statutory consultees and other relevant bodies on the scope of the appraisal. In particular, it seeks to:

- Ensure the SEA is both comprehensive and sufficiently robust to support the Neighbourhood Development Plan during the later stages of full public consultation;
- Seek advice on the completeness of the plan review and baseline data and gain further information where appropriate;
- Seek advice on the suitability of key sustainability issues;
- Seek advice on the suitability of the sustainability objectives.

Comments on this Scoping Report have been invited from the three consultation bodies as required by the SEA regulations, together with Natural Resources Wales.

The three consultation bodies are as follows:

- 1. Natural England;
- 2. Historic England;
- 3. Environment Agency.



Template A1: Identification and review of local Neighbourhood Area relevant plans, policies and programmes

Parish Council Name: Ocle Pychard Group

Neighbourhood Development Plan Name: Ocle Pychard Group Neighbourhood Development Plan

Date completed: January 2017

Plans and Programmes	Type of document	Date	Overview	Key message, target/objective/indicator	SEA topic(s) ¹	Implications for the NDP and SEA
The EC Conservation of Habitats and Species Regulations	European Union Legislation	2010	These regulations transpose the Habitats Directive in England, Wales and to a limited extent Scotland by ensuring that activities are carried out in accordance with the Habitats Directive, which is to protect biodiversity through the conservation of natural habitats and species of wild flora and fauna.	The Regulations make it an offence (subject to exceptions) to deliberately capture, kill, disturb, or trade in the animals listed in Schedule 2, or pick, collect, cut, uproot, destroy, or trade in the plants listed in Schedule 4. However, these actions can be made lawful through the granting of licenses by the appropriate authorities.	Biodiversity Cultural heritage and the landscape	The Neighbourhood Plan should be compliant with all the relevant legislation and regulations.
The EC Water Framework Directive	European Union	2000	Commits all EU member states to achieve good qualitative and quantitative status of all water courses by 2015	Aims for 'good status' for all ground and surface waters (rivers, lakes, transitional waters, and coastal waters) in the EU	Water	The Neighbourhood Plan should be compliant with all the relevant legislation and regulations.
The Wildlife and Countryside Act (1981)	Domestic Legislation	1981	The major legal instrument for wildlife protection in Britain, although other significant acts have been passed since. It	The principle mechanism for the legislative protection of wildlife in Great Britain.	 Biodiversity Cultural heritage and the landscape Flora and fauna 	The Neighbourhood Plan should be compliant with all the relevant legislation and regulations.

-

¹ Derived from the LDF General Scoping Report (June 2007)

Plans and Programmes	Type of document	Date	Overview	Key message, target/objective/indicator	SEA topic(s) ¹	Implications for the NDP and SEA
			has numerous parts and supplementary lists and schedules many of which have been amended since publication.		Material assetsSoil	
The Countryside and Right of Way Act (2000)	Domestic Legislation	2000	Creates a statutory right of access on foot to certain types of open land, to modernise the public rights of way system, to strengthen nature conservation legislation, and to facilitate better management of AONBs.	The Act provides for a new right of access on foot to areas of open land comprising: Mountain (land over 600 metres); Moorland; Heath; Downland; Registered common land. There are provisions to consider extending the right in the future to coastal land, but not woodland despite some early publicity suggesting this.	Biodiversity Cultural heritage and the landscape Flora and fauna Material assets Soil	The Neighbourhood Plan should be compliant with all the relevant legislation and regulations.
The Natural Environment and Rural Communities Act (2006)	Domestic Legislation	2006	Designed to help achieve a rich and diverse natural environment and thriving rural communities through modernised and simplified arrangements for delivering	Provides that any public body or statutory undertaker in England and Wales must have regard to the purpose of conservation of biological diversity in the exercise of their functions.	 Biodiversity Cultural heritage and the landscape Flora and fauna Material assets Soil 	The Neighbourhood Plan should be compliant with all the relevant legislation and regulations.

Plans and Programmes	Type of document	Date	Overview	Key message, target/objective/indicator	SEA topic(s) ¹	Implications for the NDP and SEA
Revised EU Sustainable Development strategy	European Union Strategy	2009	Government policy. Sets out a single strategy on how the EU will more effectively meet its long-standing commitment to meet the challenges of sustainable development.	Recognises the need to gradually change current unsustainable consumption and production patterns and move towards a better integrated approach to policy making. The Strategy sets overall objectives, targets and concrete actions for seven key priority challenges, predominantly environmental: Climate change and clean energy; Sustainable transport Sustainable production and consumption; Public health threats; Better management of natural resources; Social inclusion, demography and migration;	Air Climate factors Cultural heritage and the landscape Population and human health	The Neighbourhood Plan should take into account the objectives of the strategy. The aim of sustainable development should be implicit in its approach.

Plans and Programmes	Type of document	Date	Overview	Key message, target/objective/indicator	SEA topic(s) ¹	Implications for the NDP and SEA
Biodiversity 2020: A strategy for England's wildlife and ecosystem services	National Strategy	2011	Forms part of the UK's Post-2010 Biodiversity Framework by setting out England's contribution towards the UK's commitments under the United Nations Convention of Biological Diversity.	Sets out to halt overall biodiversity loss, support healthy well-functioning ecosystems and establish coherent ecological networks, with more and better places for nature for the benefit of wildlife and people.	Biodiversity	The NDP should take account of the provisions of the strategy, making the most of opportunities to enhance wildlife habitats or restore degraded ecosystems in the process.
National Planning Policy Framework (NPPF)	National planning policy.	2012	Consolidates the suite of PPG/PPS into one succinct planning policy document.		 Air Biodiversity Climate factors Cultural heritage and the landscape Flora and fauna Material assets Population and human health Soil Water 	The NDP should take into account the relevant policies set within the NPPF.
Planning Practice Guidance	Governmen t Guidance	2014	Provides guidance to local planning authorities and others on the operation of the planning system.		 Air Biodiversity Climate factors Cultural heritage and the landscape Flora and fauna Material assets 	The NDP should take into account the planning guidance provided within these documents.

Plans and Programmes	Type of document	Date	Overview	Key message, target/objective/indicator	SEA topic(s) ¹	Implications for the NDP and SEA
					Population and human healthSoilWater	
Herefordshire Core Strategy, (adopted) 2011- 2031	Developme nt Plan Document (DPD)	2015	Sets out the vision, objectives and policies for the Herefordshire Local Plan (Core Strategy), which will guide development across the county up to 2031.	Outlines the emerging suite of countywide planning policies relating to housing, economic development and the environment, which the NDP will need to be in conformity with where relevant. The Core Strategy includes a range of objectives, five of which directly relate to rural areas: To meet the housing needs of all sections of the community To improve access to services in rural areas To strengthen the economic viability of the villages and their rural hinterlands To achieve sustainable communities and protect the environment	 Air Biodiversity Climate factors Cultural heritage and the landscape Flora and fauna Material assets Population and human health Soil Water 	The NDP should take account of relevant policies set within in the Core Strategy. Where necessary, the NDP should provide services, facilities and employment opportunities that are accessible to both local and neighbouring communities. Ocle Pychard Group is made up of four areas. These are listed in the Core Strategy under the listed Bromyard HMA as: Ocle Pychard – Figure 4.15 Ullingswick – Figure 4.15 Burley Gate – Figure 4.14 Felton – not listed This means the NDP should take into consideration the criteria set within Policy RA1 and RA2.

Plans and Programmes	Type of document	Date	Overview	Key message, target/objective/indicator	SEA topic(s) ¹	Implications for the NDP and SEA
				 To conserve, promote, utilise and enjoy our natural, built, historic and cultural assets for the fullest benefit of the whole community. 		The neighbourhood plan should allocate a minimum of 36 dwellings within Ocle Pychard Group within the plan period of 2011 to 2031.
				To achieve a thriving rural Herefordshire, the Core Strategy seeks to enhance the role the villages have traditionally played in as accessible, sustainable centres for their rural catchments.		Completions from 2011 – 2016 and Commitments as at April 1 2016, totalling 5, leaves a minimum figure of 31 dwellings to allocate.
				Ocle Pychard Group is within the Bromyard Housing Market Area (HMA). The target for proportionate growth is 15% across the parish.		

Plans and Programmes	Type of document	Date	Overview	Key message, target/objective/indicator	SEA topic(s) ¹	Implications for the NDP and SEA
Herefordshire Local Transport Plan 2016-2031	Corporate	2016	The Local Transport Plan outlines the significant role that transport will play to enable the delivery of the Core Strategy proposals. This sets out the Council's strategy for supporting economic growth, social inclusion and reducing the environmental impacts of transport, as well as the program of investment for the period 2016 to 2031.	The Transport Plan aims to increase highway capacity for new development sites as improve efficiency of existing transport network. The document includes five key objectives, one which plans to enable economic growth connecting new roads with developments. Intrinsic to this is to provide a good quality transport network. The other objectives aim to promote healthy lifestyles with pollution reduction and active travel schemes. Improvements will be made to make journeys easier and safer, ensuring access to services for living in rural areas maximising accessibility.	Air Climate factors Population and human health	The LTP does not explore current transport issues in the Ocle Pychard Group Neighbourhood Plan area, but any new development proposed through the NDP should seek to reduce the environmental impacts of transport.

Plans and Programmes	Type of document	Date	Overview	Key message, target/objective/indicator	SEA topic(s) ¹	Implications for the NDP and SEA
Understanding Herefordshire Report	Built and natural environ-ment	2016	Important to understand the place such as the local economy natural and built environment in which people live, learn and work as part of understanding their quality of life Promotion of healthy lifestyle choices. Enable development for economy and housing to required levels. Growth should be supported by sustainable transport measures.	An air quality management plan is in place to tackle this. Destination Hereford project is in place to give locals more sustainable transport options. Sustainable transport measures will also help to promote active lifestyles within Herefordshire.	Improve air quality. Have a more diverse range of transport options.	None identified.

Plans and Programmes	Type of document	Date	Overview	Key message, target/objective/indicator	SEA topic(s) ¹	Implications for the NDP and SEA
Malvern Hills AONB Management Plan 2014-2019	Corporate	2015	The Management Plan is the prime document which sets out the vision and objectives for the Malvern Hills AONB area and the priorities for its management.	Identifies the issues and challenges facing the special features of the area and contains 21 guiding principles and 14 strategic objectives and 76 policies which will help address them.	 Air Biodiversity Climate factors Cultural heritage and the landscape Flora and fauna Material assets Population and human health Soil Water 	The Ocle Pychard Group Neighbourhood Plan Area is not within or adjacent to the Malvern Hills AONB.
Wye Valley AONB management Plan 2015-2020	Corporate	2015	The Management Plan is the prime document which sets out the vision for the Wye Valley AONB area and the priorities for its management.	Sets out a range of objectives which seek to reconcile the competing interests of the environment, the ecology and the social and economic wellbeing of the AONB.	 Air Biodiversity Climate factors Cultural heritage and the landscape Flora and fauna Material assets Population and human health Soil Water 	Ocle Pychard Group Neighbourhood Plan Area is not within the Wye Valley AONB.

Plans and Programmes	Type of document	Date	Overview	Key message, target/objective/indicator	SEA topic(s) ¹	Implications for the NDP and SEA
Herefordshire Economic Development Strategy 2011- 2016	Corporate	2011	Aims to increase the economic wealth of Herefordshire by setting out proposals and to support business growth up to 2016.	 The document outlines the path and direction to foster economic vitality within Herefordshire. Key objectives therefore include: Sustaining business survival and growth Increasing wage levels, range and quality of jobs Having a skilled population to meet future work needs Developing the county's built infrastructure so enterprise can flourish. 	 Cultural heritage and the landscape Material assets Population and human health 	None of merit

Plans and Programmes	Type of document	Date	Overview	Key message, target/objective/indicator	SEA topic(s) ¹	Implications for the NDP and SEA
Herefordshire Employment Land Study	Evidence	2012	Includes employment land assessments for the plan period 2011-2031. The study includes Quantitative and Qualitative assessments of employment land,	This study covers existing employment sites in Hereford, the five market towns and their rural hinterlands. There are no direct employment land allocations within Ocle Pritchard Group (Ocle Pychard,	Material assetsPopulation and human health	None of merit.
			assessment of market demand and need, as well as providing forecasts and recommendations for future employment need over the plan period.	Burley Gate, Felton, Ullingswick) at present and so the study does not identity sites which are worthy of continued protection from alternative uses. Nor does it make any recommendations in respect of employment need within the neighbourhood area.		

Plans and Programmes	Type of document	Date	Overview	Key message, target/objective/indicator	SEA topic(s) ¹	Implications for the NDP and SEA
Herefordshire Housing Land Availability Assessment (SHLAA)	Evidence	2015	The HELAA aims to justify site allocations in plans by: • Identifying sites which are capable of delivering housing development • Assessing sites for their housing potential; and • Predicting when a site could be developed for housing.	In terms of Ocle Pychard Group the previous SHLAA doesn't identify direct development areas for Ocle Pychard (4.15), Ullingswick (4.15) or Felton (Unclassified). Burley Gate (4.14) is identified in the 2015 SHLAA with numerous allocated SHLAA sites: HLLA/322/001 – Low suitability - Identified via call for sites, 0.36 ha, brownfield, 5 dwellings, 16-20 year timescale for development. O/Bgate/001 – No suitability during plan period – LA Officer identified, greenfield, 0.63 ha, 0 dwellings. O/Bgate/002 – No suitability during plan period – LA Officer identified, greenfield, 0.73 ha, 0 dwellings. O/Bgate/003 - No suitability during plan period – LA Officer identified, greenfield, 0.64 ha, 0 dwellings. O/Bgate/004 - Low suitability – LA Officer identified, greenfield, 1.46 ha, 5 dwellings, 16-20 year timescale for development, availability unknown. O/Bgate/005 - No suitability during plan period P653 – No suitability during plan period – UDP, greenfield, 1.57 ha, 0 dwellings.	 Air Biodiversity Climate factors Cultural heritage and the landscape Flora and fauna Population and human health Soil Water 	The SHLAA assesses the potential availability of land for housing in the wider HMA, however does not directly allocate land for development in Ocle Pychard Group. The SHLAA has however identified a number of low to non-suitable sites in Burley Gate (4.14). The Ocle Pychard Group NDP should be informed by the findings of the SHLAA.

Plans and Programmes	Type of document	Date	Overview	Key message, target/objective/indicator	SEA topic(s) ¹	Implications for the NDP and SEA
Herefordshire Local Housing Market Assessment (LHMA)	Evidence	2013	Builds on an earlier Strategic Housing Market Assessment (SHMA) developed for Herefordshire and Shropshire. Its purpose is to inform the Local Plan's policies regarding housing need and demand (for market and affordable housing) within each of the 7 Housing Market Areas (HMAs) in Herefordshire between 2011 and 2031	 The LHMA uses 7 HMAs as the geography for presenting data. Ocle Pychard Group and falls within the Bromyard HMA. 57% of households are unable to afford market housing. There is an annual requirement for 72 affordable dwellings between 2012 and 2017. The study highlights that within the Bromyard HMA the overall estimated housing need by size 2012-2017 is as follows: Bed – 45.8% 2 bed – 29.9%, bed – 8.4%, 4 bed- 15.9%. The study identifies that, in rural parts of Bromyard LHMA, between 2011-2031 there is a need for: 519 market houses 346 affordable houses 	 Air Biodiversity Climatic factors Cultural heritage Flora and fauna Population Soil Water 	The LHMA provides an indication of housing needs and affordability within the Bromyard HMA. It provides evidence that could be used to inform policies or market and affordable housing requirements in the NDP.

Plans and Programmes	Type of document	Date	Overview	Key message, target/objective/indicator	SEA topic(s) ¹	Implications for the NDP and SEA
Herefordshire Local Housing Requirements Study 2012 (updated in 2014)	Evidence	2014	Technical assessment of the housing market and potential future local housing requirements which supports planning policy regarding the amount of growth, housing tenure and housing type needed within Herefordshire up to 2031.	 The delivery of 5,300 homes in the rural areas would: Support growth in the rural population by 6% Increase the number of households by 14.5% Forecasts also predict that growth in the population of the rural areas is likely to be primarily through an increase in those aged over 75. Moderate growth is expected in the 30-44 and 60-74 age brackets. The Local Housing Requirements Study therefore anticipates continuing improvements in life expectancy; significant growth is expected of those in their 80s, with the existing population in their 40s and 50s moving into retirement. As a consequence, the rural areas will face an increasing urgency to provide more 3 bedroom homes, with more 1 	 Air Biodiversity Climate factors Cultural heritage and the landscape Flora and fauna Material assets Population and human health Soil Water 	This study provides an indication of housing requirements in the rural areas and the Bromyard HMA. This evidence can be used to inform the content of the Ocle Pychard Group, which could include policies to facilitate the provision of the right types of homes in the right places.

Plans and Programmes	Type of document	Date	Overview	Key message, target/objective/indicator	SEA topic(s) ¹	Implications for the NDP and SEA
				and 2 bed homes required in the affordable sector.		
Herefordshire Rural Housing Background Report	Evidence	2013	Provides the justification for the proportional housing growth targets outlined in the Core Strategy	The area of Ocle Pychard Group is made up of split classified areas. Burley Gate is classified as a 4.14 settlement, which means it is considered a sustainable location for proportional growth of up to 15% across the parish. Ocle Pychard and Ullingswick are classified as 4.15 settlements which fall within the Bromyard HMA and are also is considered a sustainable location for proportional growth of up to 15% across the parish. Felton is included in this HMA also.	 Air Biodiversity Climate factors Cultural heritage and the landscape Flora and fauna Material assets Population and human health Soil Water 	The Ocle Pychard Group NDP will need to be in conformity with the provisions of Core Strategy Policy RA1 and RA2.

Plans and Programmes	Type of document	Date	Overview	Key message, target/objective/indicator	SEA topic(s) ¹	Implications for the NDP and SEA
Herefordshire Draft Gypsies and Travellers Assessment	Evidence	2016	Assesses the accommodation needs of Gypsies and Travellers across Herefordshire.	 Key findings from the survey of Gypsy and Traveller households in 2012 found that: 31% of households surveyed have some sort of accommodation need Of the 17 households with an accommodation need, 7 had a requirement for at least one additional pitch 10 households had a requirement for bricks and mortar housing There is an additional requirement for 7 pitches and 9 units of Registered Social Landlord accommodation within Herefordshire. 	 Air Biodiversity Climate factors Cultural heritage and the landscape Flora and fauna Material assets Population and human health Soil Water 	The Ocle Pychard Group NDP must establish whether any of the need identified in this assessment falls within the neighbourhood area and make appropriate provisions for it.
Herefordshire Local Biodiversity Action Plan	Evidence	2007	Focuses conservation efforts on the areas within Herefordshire that will result in the greatest benefit for ecological networks, habitats and species.	Integrating biodiversity objectives with other environmental, social and economic needs can provide a sustainable living and working environment that benefits both people and nature.	Biodiversity	The NDP can help to achieve the LBAP priorities.

Plans and Programmes	Type of document	Date	Overview	Key message, target/objective/indicator	SEA topic(s) ¹	Implications for the NDP and SEA
Building Biodiversity into the LDF	Evidence	2009	Provides the Council's Local Plan (Core Strategy) with evidence in respect of biodiversity and geodiversity, identifying both opportunities and constraints across Herefordshire.	This document provides useful information in respect of Hereford and the market towns only.	 Air Biodiversity Climate factors Cultural heritage and the landscape Flora and fauna Material assets Population and human health Soil Water 	There is a lack of information about rural areas which means it will be necessary to gather and assess existing biodiversity and geodiversity data, in order to ensure that the Ocle Pychard Group NDP can overcome any existing constraints and capitalise on opportunities to enhance habitats and their networks.
Herefordshire Green Infrastructure Strategy	Evidence	2010	Develops a framework of natural and culturally important features and functions so that planning for a sustainable future is at the heart of planning within Herefordshire.	Establishes policies and principles for the protection and enhancement of those features and functions that contributes to the environment of Herefordshire across a range of scales.	 Air Biodiversity Climate factors Cultural heritage and the landscape Flora and fauna Material assets Population and human health Soil Water 	The study provides evidence that could be taken into account when preparing policies for the Ocle Pychard Group NDP.

Plans and Programmes	Type of document	Date	Overview	Key message, target/objective/indicator	SEA topic(s) ¹	Implications for the NDP and SEA
Renewable Energy Study	Evidence	2010	Assesses the energy demand within Herefordshire and the ability for the county to accommodate renewable and low carbon energy technologies.	The total energy demand excluding transport for Herefordshire, at that point in time, was calculated as being: • Electrical: 731 GWh/yr • Heat: 1,810 GWh/yr • Total: 2,541 GWh/yr There is scope for all types of renewable energy production.	 Air Biodiversity Climate factors Cultural heritage and the landscape Flora and fauna Material assets Population and human health Soil Water 	The study provides evidence that could be taken into account when preparing policies for the Ocle Pychard Group NDP.

Plans and Programmes	Type of document	Date	Overview	Key message, target/objective/indicator	SEA topic(s) ¹	Implications for the NDP and SEA
Herefordshire Playing Pitch Assessment	Evidence	2012	Produces a strategic framework, audit and assessment and needs analysis of outdoor sports pitches and facilities for Herefordshire. The document arises as a result of a recommendation in the Herefordshire and Worcestershire Sports Facilities Framework to develop local standards for playing fields and sports pitches throughout Herefordshire.	The study updates components of the Herefordshire and Worcestershire Sports Facilities Framework 2010 such as updating population forecasts, setting local standards for synthetic turf pitches and grass playing fields within Herefordshire. It identifies any current gaps in provision, and looks forward to 2031 to assess what facilities are likely to be required by that date. There are no playing pitches within Ocle Pychard Group.	 Biodiversity Cultural heritage and the landscape Flora and fauna Material assets Population and human health 	The study provides evidence that could be taken into account when preparing policies for the Ocle Pychard Group NDP. Additional local evidence may be required to identify if there is a need for any secured playing pitch facilities within the Group Parish.

Plans and Programmes	Type of document	Date	Overview	Key message, target/objective/indicator	SEA topic(s) ¹	Implications for the NDP and SEA
Open Spaces Study	Evidence	2006	The 2006 space audit and assessment of need is a snap shot of the quality, quantity and distribution of open space across Herefordshire.	The study reveals that within the Bromyard area, to which Ocle Pychard Group NDP is a part, there is: • Extensive under provision of parks and Gardens • Extensive over provision of natural and semi natural greenspace • Under provision of amenity greenspace and outdoor sport • Average provision for children and young people	 Biodiversity Climate factors Cultural heritage and the landscape Flora and fauna Material assets Population and human health 	The open space audit and assessment of does not give a specific indication of open space shortfalls and surpluses in Ocle Pychard Group.

Plans and Programmes	Type of document	Date	Overview	Key message, target/objective/indicator	SEA topic(s) ¹	Implications for the NDP and SEA
Play Facilities Study	Evidence	2006	The Play Facilities Study 2012 updates the previous play facilities analysis under the Open Spaces Study 2006 and provides guidance and a framework for the development, delivery and continued sustainability of providing new and improved play facilities for children and young people in Herefordshire to 2031.	Ocle Pychard Group have a population of under 500 with no formal play provision.	 Biodiversity Climate factors Cultural heritage and the landscape Flora and fauna Material assets Population and human health 	The study provides evidence that could be taken into account when preparing policies for the Ocle Pychard Group NDP.

	Type of document	Date	Overview	Key message, target/objective/indicator	SEA topic(s) ¹	Implications for the NDP and SEA
Strategic Flood Risk Assessment (SFRA) and Water Cycle Study 2009	Evidence	2009	The Strategic Flood Risk Assessment (SFRA) provides a summary of flood risk in Herefordshire to inform the location of future development. The Water Cycle Study examines how water resources and water supply infrastructure, wastewater treatment, water quality, sewerage and flood risk could constrain growth across Herefordshire.	Ocle Pychard Group The Group Parish lies within the hydrological catchment of the River Wye SAC and sits in the hydrological catchment of the River Lugg, in the Little Lugg sub-catchment. The SFRA study states that: It has a 35-40% standard run percentage run off by sub catchment. This is potentially highly unsuitable for infiltration source control. A moderately rapid flood response (Tp-time to peak) time at around 5-7 hours. The River Lugg is currently designated as 'Poor' in its ecological status, and it has been established that there will be significant housing pressure particularly around Leominster that is likely to exacerbate this problem. The River Wye from the Lugg confluence (part of the SAC) is designated as a eutrophic sensitive waterbody, and hence mitigation measures will be required in conjunction with improved farming practice to provide mitigation measures.	 Biodiversity Climate factors Material assets Population and human health Water 	New development proposed through the Ocle Pychard Group NDP should be assessed against the capacity of local infrastructure. Where appropriate mitigation measures should be established within the NDP. Up-to-date flood risk information should be gathered from the Environment Agency, in order to ensure that any flood risks are considered when preparing the Ocle Pychard Group NDP.

Appendix A2 – Baseline information for Ocle Pychard Group

N.B. This is based on countywide baseline information with some additions relevant to Ocle Pychard Group (in red). Where no locally specific data is available for current status, trends and targets, only countywide data is reported. Any gaps in data may be filled following additional research.

SA Objective ¹	SA Theme	Proposed indicator	Current status	Trends	Targets	Issues and constraints	Baseline (information) source					
SEA Topic cover	SEA Topic covered by objective: <i>Biodiversity, flora and fauna</i>											
13. Value, maintain, restore and expand county biodiversity.	Natural environment	Net change in condition of SSSIs across Herefordshire.	The 2011-2013 AMR does not contain updated conservation data. 2010/11: 27% of Herefordshire's SSSI land was in favourable condition. There are no local or bordering SSSI's	2006: 22% 2007: 22% 2008: 22% 2010: 24 % Proportion of SSSI land that was in unfavourable condition but recovering increased between 2010 and 2012 going from 41% to 65%. Proportion in unfavourable and declining condition had also decreased from 4% to 1%.	% of SSSI land in favourable condition (Increase) % of SSSI land in unfavourable condition but recovering (Increase) % of SSSI land in unfavourable condition and declining (Decrease)	Herefordshire's SSSIs are in extremely poor condition relative to England as whole, where 96.1% of all SSSI land was in favourable condition in April 2014. The proportion of SSSI in unfavourable condition but recovering is greater than England as a whole, where the figure currently stands at 58.6%.	Understanding Herefordshire: An integrated needs assessment NE & DEFRA Website					

¹ Derived from the Pre Submission Core Strategy Sustainability Appraisal Assessment (May 2014)

This document is copyright of Herefordshire Council. Please contact the Neighbourhood Planning team if you wish to reuse it in whole or part.

Page 1 of 15

SA Objective ¹	SA Theme	Proposed indicator	Current status	Trends	Targets	Issues and constraints	Baseline (information) source
13. Value, maintain, restore and expand county biodiversity.	Natural environment	After use of mineral sites especially wildlife habitat creation	There is no countywide or locally specific data available at present.	-	Percentage of opportunities taken	Should be monitored through AMR following the adoption of the Core Strategy, in line with SA recommendations.	-
13. Value, maintain, restore and expand county biodiversity.	Natural environment	Phosphate levels within the River Wye SAC and adjoining tributaries that receive increased phosphates from proportional growth.	Countywide data is available, but this indicator would apply to this Neighbourhood Area, as the parish falls inside the hydrological catchment area for the River Wye and River Lugg SAC.	N/A	N/A	N/A	Nutrient Management Plan

SA Objective ¹	SA Theme	Proposed indicator	Current status	Trends	Targets	Issues and constraints	Baseline (information) source
13. Value, maintain, restore and expand county biodiversity.	Natural environment	Changes to protected habitats and impacts of species within the Herefordshire Local Biodiversity Action Plan.	The 2013 - 2014 AMR does not contain updated conservation data. There is no locally specific data available at present.	2010/11: 17 Habitat Action Plans and 14 Species Action Plans are currently in operation across Herefordshire. There are no formal records of any unacceptable adverse impacts on habitats or protected species. Originally 156 Priority Species were identified for inclusion in Herefordshire's LBAP. Similarly Herefordshire's LBAP covered 23 habitats with Action Plans.	To protect and where possible enhance the habitats of protected species identified. No net losses.	Herefordshire Biological Records Centre (HBRC) holds limited data on some individual sites.	Herefordshire Council AMR (2013/14)

This document is copyright of Herefordshire Council. Please contact the Neighbourhood Planning leam if you wish to reuse it in whole or part.

SA Objective ¹	SA Theme	Proposed indicator	Current status	Trends	Targets	Issues and constraints	Baseline (information) source
13. Value, maintain, restore and expand county biodiversity.	Natural environment	Changes in the areas of designated nature conservation sites as a consequence of planning permission.	Ocle Pychard Group has: SSSI: 0 (Bordering SSSI's: 0) LWS: 2 Woodlands above Ullingswick; Jordans Coppice. (Bordering LWS:8) Upper Maund Common; Venns Wood; Maund Common; Dudales Wood and Old Coppice; Cowarne Wood; Ash Coppice; Old canal at Monkhide; Woodland on Shucknall. There are no SACs, NNRs, SINCs and LNRs within the parish.	As of 2012, there had been no change in the areas of designated nature conservation sites as a consequence of the planning permissions granted.	To capitalise on opportunities to enhance the areas of value to nature conservation as much as possible.	Herefordshire Biological Records Centre (HBRC) holds limited data on some individual sites.	Herefordshire Council Initial Screening Report for the Neighbourhood Plan Ocle Pychard Group 3 May 2016

.....

SA Objective ¹	SA Theme	Proposed indicator	Current status	Trends	Targets	Issues and constraints	Baseline (information) source
13. Value, maintain, restore and expand county biodiversity.	Natural environment	Proportion of local sites where positive conservation management has or is being implemented.	The neighbourhood area comprises the following types of landscapes: Principal settled farmlands Principal timbered woodlands Riverside meadows (small area mainly situated within Burley Gate)		No specific targets identified.	Should be monitored through AMR following the adoption of the Core Strategy, in line with SA recommendations.	Herefordshire Landscape Character Assessment (2004 updated 2009)
SEA Topic cover	red by objectives: A	Material assets					
14. Use natural resources and energy more efficiently.	Resource consumption and climate change	Maintaining Herefordshire Council's County Site and Monuments Register.	Countywide data would be too large to incorporate into this template. Whilst there is no qualitative, locally specific data available at present, there are numerous	-	No specific targets identified, but need to ensure that the register is kept up to date.	Should be monitored through AMR following the adoption of the Core Strategy, in line with SA recommendations.	Herefordshire Environmental Records Register (search January 2017).

SA Objective ¹	SA Theme	Proposed indicator	Current status	Trends	Targets	Issues and constraints	Baseline (information) source
			scheduled monuments in Ocle Pychard Group according to the latest version of the register. There are 43 shown on HER database.				
14. Use natural resources and energy more efficiently.	Resource consumption and climate change	Monitoring changes to historic landscapes.	Historic Landscape Character assessments have only been undertaken for Hereford City. Rapid townscape Assessments (2010) were only undertaken for Hereford, Ledbury and Ross. Urban Fringe Sensitivity Analysis (2010) only considers sites on the urban fringe of Hereford and the five market towns.		No specific targets identified.	Should be monitored through AMR following the adoption of the Core Strategy, in line with SA recommendations.	Historic Landscape Character Assessment for Hereford. Rapid townscape Assessments (2010) Urban Fringe Sensitivity Analysis (2010)

SA Objective ¹	SA Theme	Proposed indicator	Current status	Trends	Targets	Issues and constraints	Baseline (information) source
SEA Topic cover	ed by objective: P	opulation, Biodivers	ity, Flora and Fauna				
15. Value, protect, enhance and restore the landscape quality of Herefordshire, including its rural areas and open spaces.	Natural environment	Number of developments meeting and surpassing national design standards.	There is no countywide or locally specific data available at present.	-	No specific targets identified.	Should be monitored through AMR following the adoption of the Core Strategy, in line with SA recommendations.	AMR 2013-14
15. Value, protect, enhance and restore the landscape quality of Herefordshire, including its rural areas and open spaces.	Natural environment	The need for, frequency and outcomes of planning enforcement investigations/ planning appeals concerning aspects of local loss of heritage assets and locally important buildings particularly within a conservation area.	Countywide data would be too large to incorporate into this template. There are no outstanding enforcement actions or appeals concerning local loss of heritage assets and locally important buildings within Ocle Pychard Group.	No historic records of any planning enforcement action or appeals concerning locally important buildings.	To wherever possible improve upon or otherwise maintain current status.	Current status must be verified by Dvt Mgt and Enforcement Officers, but the NDP can help to avoid enforcement action and appeals during the plan period.	Council Dvt Mgt records (searched January 2017)

SA Objective ¹	SA Theme	Proposed indicator	Current status	Trends	Targets	Issues and constraints	Baseline (information) source
SEA Topic cover	ed by objective: C	Climatic Factors					
16. Reduce Herefordshire's vulnerability to the impacts of climate change as well as its contribution to the problem.	Resource consumption and climate change.	Transport patronage by mode	% of Herefordshire residents who travel to work by: Car: 70.1% Foot: 14.7: Bicycle: 4.3% Bus: 2% Train: 0.8% Motorbike: 0.8% Taxi: 0.3% Other: 7% There is no locally specific data available at present	The number of people cycling or travelling by bus as the main form transport to get to work declined between 2001 and 2011 – across England and Wales there was little change in either. Walking or driving a car or van on the other hand increased.	To encourage the take up of lesser polluting modes of transport.	There are a lack of transport options for many rural communities and therefore high car ownership and dependency – the last decade has seen a 15 per cent increase in household car ownership, although this is not reflected in traffic flows of recent years with volumes in Hereford City and wider county having decreased. The proportion of people working from home increased over the decade from 15 per cent in 2001 to 17 per cent in 2011.	2011 Census

SA Objective ¹	SA Theme	Proposed indicator	Current status	Trends	Targets	Issues and constraints	Baseline (information) source
16. Reduce Herefordshire's vulnerability to the impacts of climate change as well as its contribution to the problem.	Resource consumption and climate change.	Number of decentralised energy schemes granted permission.	There is no countywide or locally specific data available at present.	-	To contribute towards the national target.	Should be monitored through AMR following the adoption of the Core Strategy, in line with SA recommendations.	-

SA Objective ¹	SA Theme	Proposed indicator	Current status	Trends	Targets	Issues and constraints	Baseline (information) source
16. Reduce Herefordshire's vulnerability to the impacts of climate change as well as its contribution to the problem.	Resource consumption and climate	Total CO2 emissions per capita	Latest figure dates back to 2010: 1.61 million tonnes (mtCO²) Domestic emissions accounted for 35 per cent (438,237 tonnes) of Herefordshire's carbon footprint. There is no locally specific data available at present.	Between 2005 and 2010 Herefordshire's total and per capita carbon emission reduced by 7% and 8% respectively; while UK's total and per capita carbon emission reduced by 8% and 12% respectively within the same period. This trend hides an increase in emissions between 2009 and 2010 when total emissions in the county increased by 5% the same as across the UK (+5%).	To reduce the overall carbon emissions.	CO ² emissions produced are decreasing.	Understanding Herefordshire: An integrated needs assessment (June 2013). Understanding Herefordshire: Joint Strategic Needs Assessment (July 2015).

SA Objective ¹	SA Theme	Proposed indicator	Current status	Trends	Targets	Issues and constraints	Baseline (information) source
SEA Topic cover	ed by objective: W	ater					
17. Reduce the risk of flooding and the resulting detriment to public wellbeing, the economy and the environment.	Natural environment	Number of planning permissions granted contrary to the advice of the Environment Agency on flood defence grounds.	2010/11: None 2011/13: Not specified 2013/14: None There is no locally specific data available at present.	There have been no approvals contrary to EA advice since reporting began in 2004.	To have no applications permitted contrary to EA advice.	None identified.	Herefordshire Council AMR (2010/11)
SEA Topic cover	ed by objective: W	ater, air, soil, mater	rial assets				
18. Minimise local and global pollution and protect or enhance environmental resources.	Natural environment	Agricultural land usage by quality. LA to monitor the number of hectares of the best and most versatile agricultural land (grades 3a and higher) lost to development.	2011: Majority of land within the neighbourhood area was listed Grades 3 (Good to Moderate) and 4 (Poor) with a small area noted Grade 1 (Excellent) to the north west of Ullingswick.	-	Measure the number of hectares of best and most versatile soil lost through development.	Should be monitored through AMR following the adoption of the Core Strategy, in line with SA recommendations.	West Midland ALC Map (Natural England 2011).

SA Objective ¹	SA Theme	Proposed indicator	Current status	Trends	Targets	Issues and constraints	Baseline (information) source
18. Minimise local and global pollution and protect or enhance environmental resources.	Natural environment	Percentage of river length assessed as good or very good chemical quality and ecological quality as required by the Water Framework Directive	Latest figures for the county as a whole dates back to 2005 when there was considered to be 84% assessed as good or very good. This represents a decrease in the % since 2002 There is no locally specific data available at present.	Figure steadily improved before going into decline: Herefordshire 1999 85.9%, 2000 89.5%, 2001 92.2%, 2002 91.8%	To ensure that rivers meet their conservation objectives and do not fall below the required standard of quality.	None identified.	The State of Herefordshire (2007) Water Framework Directive (2000)
19. Ensure integrated, efficient and balanced land use.	Built environment	Percentage of all new development completed on previously developed land.	2010/11: 67% 2011-13: 57% 2013-14: 65% There is no locally specific data available at present.	Completions on PDL had risen to 71% by 2005.	To increase the number of homes built on PDL in line with the provisions of national planning policy.	The number of brownfield completions has fallen slightly in recent years, though this is probably the offshoot of tough market conditions.	Herefordshire Council AMR (2010/11),(2011- 2013) and (2013- 2014)

SA Objective ¹	SA Theme	Proposed indicator	Current status	Trends	Targets	Issues and constraints	Baseline (information) source
19. Ensure integrated, efficient and balanced land use.	Built environment	Housing densities in urban and rural areas	There is no countywide or locally specific data available at present.	-	No specific targets identified.	Should be monitored through AMR following the adoption of the Core Strategy, in line with SA recommendations.	-
19. Ensure integrated, efficient and balanced land use.	Built environment	Level of development in urban areas compared to rural.	There is no countywide or locally specific data available at present. This indicator would not be applicable to rural NDPs.	N/A	N/A	N/A	N/A

SEA Topic covered by objective: Cultural heritage

SA Objective ¹	SA Theme	Proposed indicator	Current status	Trends	Targets	Issues and constraints	Baseline (information) source
20. Value, protect and enhance the character and built quality of settlements and neighbourhoods and the county's heritage assets, including conservation areas, historic environment and cultural heritage.	Built environment	Number and percentage of listed buildings and Scheduled Ancient Monuments on Buildings at Risk Register (Historic England).	Up-to-date countywide information will be presented in the next AMR and which is due to be published in 2014. However, this data would be too large to incorporate into this template. There are numerous listed buildings within the parish group. HE Heritage at Risk Register: Church of St James the Great (1276199) Condition: Poor Priority Category: C - Slow decay; no solution agreed Owner Type: Religious organisation	There were 71 heritage assets in Herefordshire that were considered to be at high risk and included in the Heritage at Risk Register January 2017.	To wherever possible improve upon or otherwise maintain current status. Promote opportunities to improve condition Promote opportunities to achieve the removal of heritage assets from the at risk register.	Church of St James the Great - Poor condition, slow decay; no solution agreed	Buildings at Risk Register (Historic England); (search January 2017)
Th	is document is co	pyright of Hereford	shire Council. Please o	ontact the Neighbo	ourhood Planning t	eam if you wish to reus	se it in whole or part. Page 14 of 15

SA Objective ¹	SA Theme	Proposed indicator	Current status	Trends	Targets	Issues and constraints	Baseline (information) source
20. Value, protect and enhance the character and built quality of settlements and neighbourhoods and the county's heritage assets, including conservation areas, historic environment and cultural heritage.	Built environment	The need for, frequency and outcomes of planning enforcement investigations/ planning appeals concerning aspects of local loss of heritage assets, locally important buildings within the parish and particularly within a conservation area.	Countywide data would be too large to incorporate into this template. There are no outstanding enforcement actions or appeals concerning local loss of heritage assets locally important buildings particularly within conservation areas within Ocle Pychard Group	No historic records of any planning enforcement action or appeals concerning locally important buildings within the two conservation areas of Ocle Pychard and Ullingswick.	To wherever possible improve upon or otherwise maintain current status	Current status must be verified by Dvt Mgt and Enforcement Officers, but the NDP can help to avoid enforcement action and appeals during the plan period.	Council Dvt Mgt records (searched January 2017)

Appendix A3 – Environmental issues identified from Ocle Pychard Group baseline

These environmental issues are the same as most of those identified for the Herefordshire Core Strategy¹

SE	A Topic	Environmental issue	SA objectives
1	Air	High reliance upon the private car causing high levels of air pollution and in Hereford in particular	Objective 16
ļ	Air	Need to reduce carbon emissions by encouraging alternative modes of travel.	
		Habitats and species of national, regional and local importance are under pressure from the adaptation and diversification of farming and forestry employment.	
2	Biodiversity	Habitats and species of national, regional and local importance are under pressure from development	
		Minimise loss of biodiversity and expand opportunities for wildlife everywhere.	
3	Climatic factors	Reduce greenhouse gas emissions through planning, design and build.	Objective 16
4	Cultural heritage	There are numerous listed buildings and scheduled monuments in Ocle Pychard Group according to the latest version of the register. All of which require ongoing protection and many in need of high levels of maintenance. There are no listed Ancient Scheduled Monuments.	Objective 20
5	Flora and fauna	Conserve and enhance the character and quality of historic landscapes, including all types of natural flora and fauna.	Objective 15
6	Material assets	How the countryside can continue to be managed in an economically, socially and environmentally beneficial way in the face of continuing pressures on traditional farming.	Objectives 14 & 18
7	Population	Minimise energy waste through good designs, which help to reduce energy consumption and maximise efficiency.	Objective 15
'	Fopulation	Need to avoid enforcement investigations/action concerning locally important buildings and those within conservation areas in particular.	Objective 13
8	Soil	Promoting development of previously developed land and buildings as opposed to greenfield sites or agricultural land of the highest quality.	Objectives 18 & 19

¹ Derived from the Pre-submission Core Strategy Sustainability Appraisal Assessment (May 2014) and LDF General Scoping Report (June 2007)

9	Water	Issues relating to availability of resources, foul drainage, pollution, and abstraction in a county which supports water dependent biodiversity of international and national importance, given the predicted climate change consequences for water availability and demanding projections for new housing.	Objectives 17 & 18	
		Steady decline in the chemical quality of rivers over the last 10 years.		l

.....

Appendix A4: SEA Framework

SEA Scoping Stage A, Task A4 - SEA Framework SEA Objectives, Indicators, Targets

Parish Council Name: Ocle Pychard Group

Neighbourhood Development Plan Name: Ocle Pychard Neighbourhood Plan

Date completed: January 2017

SEA Topics	SA Objective	SEA Objective	Sub-objectives / Appraisal Questions (Will the option/proposal/site)	Indicators	Targets
Nature Conservation (Biodiversity, flora and fauna)	Value, maintain, restore or expand county biodiversity. Value, protect, enhance or restore the landscape quality of Herefordshire, including its rural areas and open spaces.	To maintain and enhance nature conservation (biodiversity, flora and fauna)	 Protect or enhance habitats of international, national, regional or local importance. Protect international, national, regional or locally important terrestrial or aquatic species. Maintain wildlife corridors and minimise fragmentation of ecological areas and green spaces. Manage access to sites in a sustainable way that protects or enhances their nature conservation value. Create new appropriate habitats. Value, enhance and protect natural environmental assets including AONB's, historic 	After use of mineral sites especially wildlife habitat creation Changes to protected habitats and impacts of species within the Herefordshire Local Biodiversity Action Plan.	% of SSSI land in favourable condition (Increase) % of SSSI land in unfavourable condition but recovering (Increase) % of SSSI land in unfavourable condition and declining (Decrease) Percentage of opportunities taken To protect and where possible enhance the habitats of protected species identified. No net losses

SEA Topics	SA Objective	SEA Objective	Sub-objectives / Appraisal Questions (Will the option/proposal/site)	Indicators	Targets
			landscapes, open spaces, parks and gardens and their settings		
			Encourage local stewardship of local environments, for example by promoting best practices in agricultural management		
			 Ensure that environmental impacts caused by mineral operations and the transport of minerals are minimised. 		
			 Promote the use of rural areas and open space by all, encourage easy non- car based access, and accommodate the needs of disabled users. 		
Landscape	Not covered in SA	To maintain and enhance the quality of landscapes and townscapes To improve quality of	 Protect and enhance the landscape everywhere and particularly in designated areas Value and protect 	Changes in the areas of designated nature conservation sites as a consequence of planning permission.	To capitalise on opportunities to enhance the areas of value to nature conservation as much as possible.
		surroundings	diversity and local distinctiveness Improve landscape and ecological quality and character of the	Proportion of local sites where positive conservation management has or is being implemented.	No specific targets identified.
			countryside Improve the quantity and	Monitoring changes to historic landscapes.	No specific targets identified.
			quality of publicly accessible open space	Area resulting in a loss of open space as a result of planning	No specific targets identified

This document is copyright of Herefordshire Council, please contact the Neighbourhood Planning team if you wish to reuse it in whole or part.

SEA Topics	SA Objective	SEA Objective	Sub-objectives / Appraisal Questions (Will the option/proposal/site)	Indicators	Targets
			Improve satisfaction of people with their neighbourhoods as places to live Decrease litter and graffiti in towns and countryside Result in the loss of open space	permission	
Heritage	Value, protect or enhance the character and built quality of settlements and neighbourhoods and the county's heritage assets, historic environment and cultural heritage.	To conserve and where appropriate enhance the historic environment , heritage assets and culture heritage	 Preserve, protect and enhance heritage assets including conservation areas, listed buildings, archaeological sites and other culturally important features in both urban and rural settings. Prevent development which is inappropriate in scale, form or design to its setting or to its function or local area. Encourage development that creates and sustains well-designed, high quality built environments that incorporate green space, encourage biodiversity and promote local distinctiveness and sense of place. 	The need for, frequency and outcomes of planning enforcement investigations/ planning appeals concerning the aspects of local loss of locally important buildings within a conservation area. Number and percentage of listed buildings and Scheduled Ancient Monuments on Buildings at Risk Register (Historic England). Ensure that Herefordshire Council's Sites and Monuments Register is kept up to date.	To improve upon or otherwise maintain current status. To improve upon or otherwise maintain current status. No specific targets identified, but need to ensure that the register is kept up to date.

SEA Topics	SA Objective	SEA Objective	Sub-objectives / Appraisal Questions (Will the option/proposal/site)	Indicators	Targets
			Encourage cleanliness and/or improve the general appearance of the area.		

SEA Topics	SA Objective	SEA Objective	Sub-objectives / Appraisal Questions (Will the option/proposal/site)	Indicators	Targets
Air and Climate	Minimise local and global pollution and protect or enhance environmental resources. Reduce Herefordshire's vulnerability to the impacts of climate change as well as its contribution to the problem.	To improve air quality To reduce the effect of traffic on the environment To reduce contributions to climate change To reduce vulnerability to climate change	 Minimise water, air, soil, groundwater, noise and light pollution from current activities and the potential for such pollution. Protect or enhance the quality of watercourses. Provide opportunities to improve soil quality or reduce contaminated land. Reduce the county's contribution to climate change by reducing greenhouse gas emissions from transport, domestic, commercial and industrial sources. Increase the proportion of energy generated from renewable and low carbon sources including by microgeneration, Combined Heat and Power (CHP), district heating and in transportation. 	Number of decentralised energy schemes granted permission. Total CO2 emissions per capita	To increase the take up of alternative modes to the private car. To contribute towards the national target. To reduce the overall carbon emissions.

SA Objective	SEA Objective	Sub-objectives / Appraisal Questions (Will the option/proposal/site)	Indicators	Targets
Reduce the risk of flooding and the resulting detriment to public wellbeing, the economy and the environment. Minimise local and global pollution and protect or enhance environmental resources.	To improve water quality To provide for sustainable sources of water supply To avoid, reduce and manage flood risk	 Reduce flood risk both presently and taking into account climate change. Prevent inappropriate development of the floodplain, and include flood protection systems. Include sustainable urban drainage systems where appropriate. Minimise water, air, soil, groundwater, noise and light pollution from current activities and the potential for such pollution. Protect or enhance the quality of watercourses. 	Number of planning permissions granted contrary to the advice of the Environment Agency on flood defence grounds. Percentage of river length assessed as good or very good chemical quality and ecological quality Phosphate levels within the River Wye SAC and adjoining tributaries that receive increased phosphates from proportional growth.	To have no applications permitted contrary to EA advice. To ensure that rivers meet their conservation objectives and do not fall below the required standard of quality as set out in the Water Framework Directive. To meet the targets set out in the Nutrient Management Plan (2014)
Minimise local and global pollution and protect or enhance environmental resources. Ensure integrated,	To conserve soil resources and quality Ensure integrated, efficient and balanced land use.	 Minimise water, air, soil, groundwater, noise and light pollution from current activities and the potential for such pollution. Provide opportunities to improve soil quality or reduce contaminated land. 	Percentage of all new development completed on previously developed land. Amount of land identified as best and most versatile agricultural land lost to development.	To increase the number of homes built on PDL in line with the provisions of national planning policy. Measure the number of hectares of best and most versatile soil lost through development.
enhance environme resources	ental s. tegrated,	Ensure integrated, efficient and balanced land use.	Ensure integrated, efficient and balanced land use. Ensure integrated, efficient and balanced land use. The provide opportunities to improve soil quality or reduce contaminated land.	Ensure integrated, efficient and balanced land use. Ensure integrated, efficient and balanced land use. Provide opportunities to improve soil quality or reduce contaminated land. Ensure integrated, activities and the potential for such pollution. Amount of land identified as best and most versatile agricultural land lost to development.

SEA Topics	SA Objective	SEA Objective	Sub-objectives / Appraisal Questions (Will the option/proposal/site)	Indicators	Targets
	balanced land use.		are in appropriate locations, optimising the use of previously developed land and buildings, primarily focussed on the urban areas and are accessible by walking, cycling or sustainable transport and/or will increase the share of these transport modes, thereby reducing the need to travel.		
Population and Human Health	Value, protect, enhance or restore the landscape quality of Herefordshire, including its rural areas and open spaces.	To improve health of the population To reduce crime and nuisance	 Value, enhance and protect natural environmental assets including AONB's, historic landscapes, open spaces, parks and gardens and their settings. Encourage local stewardship of local environments, for example by promoting best practices in agricultural management. 	Number of developments meeting and surpassing national design	No specific targets identified.
			 Ensure that environmental impacts caused by mineral operations and the transport of minerals are minimised. Promote the use of rural areas and open 		

SEA Topics	SA Objective	SEA Objective	Sub-objectives / Appraisal Questions (Will the option/proposal/site)	Indicators	Targets
			space by all, encourage easy non- car based access, and accommodate the needs of disabled users.		
Material Assets	Use natural resources and energy more efficiently. Minimise local and global pollution and protect or enhance environmental resources.	To conserve natural and manmade resources	 Maximise energy efficiency and minimise the consumption of non-renewable energy i.e. from fossil fuels. Minimise the consumption of water, land, soil, minerals, aggregates and other raw materials by all? E.g. through integrated transport, sustainable resource-efficient design, local sourcing of food, goods, materials. Encourage the reuse/enhancement (to high standards of sustainable resource-efficient design) of existing buildings and minimise the need for new build. Encourage the use of clean technologies and water minimisation techniques. 	The need for, frequency and outcomes of planning enforcement investigations/ planning appeals concerning the aspects of local loss of locally important buildings within a conservation area. Maintaining Herefordshire Council's County Site and Monuments Register. Monitoring changes to historic landscapes. Agricultural land usage by quality	Measure the number of hectares of best and most versatile soil lost through development. No specific targets identified. No specific targets identified, but need to ensure that the register is kept up to date. No specific targets identified. Measure the number of hectares of best and most versatile soil lost through development.

Appendix 3



WEST MIDLANDS OFFICE

Mr James Latham
Herefordshire Council
Neighbourhood Planning & Strategic Planning
Planning Services, PO Box 230, Blueschool House
Blueschool Street
Hereford
HR1 2ZB

Direct Dial: 0121 625 6887

Our ref: PL00067909

27 March 2017

Dear Mr Latham

CONSULTATION ON SEA SCOPING REPORTS FOR NEIGHBOURHOOD PLANS IN: Dilwyn; Ocle Pychard Group; Pencombe Group; Titley Group.

Thank you for your e-mail and the invitation to comment on the SEA Scoping Reports for the Neighbourhood Plans listed above. We have no substantive concerns as to the contents of the documents.

However, having considered the above Neighbourhood Plans please note that overall our comments and recommendations to you in relation to these remain substantively the same as those which we communicated to you in our letter of the 15th August 2014 in response to the first tranche of SEA Scoping Reports. We urge you to refer back to and consider these representations before finalizing the reports in relation to the above Neighbourhood Plans also.

I hope this is helpful.

Yours sincerely.

Peter Boland

Historic Places Advisor

peter.boland@HistoricEngland.org.uk

CC:





Date: 20 March 2017

Our ref: 209111

Your ref: Ocle Pychard Group

James Latham, Neighbourhood Planning and Strategic Planning Teams

BY EMAIL ONLY



Customer Services Hornbeam House Crewe Business Park Electra Way Crewe Cheshire CW1 6GJ

T 0300 060 3900

Dear Mr Latham,

Ocle Pychard Group - SEA Scoping Report

Thank you for your consultation on the above dated 21 February 2017 which was received by Natural England on 21 February 2017.

Natural England is a non-departmental public body. Our statutory purpose is to ensure that the natural environment is conserved, enhanced, and managed for the benefit of present and future generations, thereby contributing to sustainable development.

Where Neighbourhood Plans could have significant environmental effects, they may require a Strategic Environmental Assessment (SEA) under the Environment Assessment of Plans and Programmes Regulations 2004.

Further guidance on deciding whether the proposals are likely to have significant environmental effects and the requirements for consulting Natural England on SEA are set out in the National Planning Practice Guidance.

We welcome the production of this SEA Scoping report. The following comments are intended to further improve the SEA and its usefulness in assessing the Neighbourhood Plan.

Appendix A1 – Plans, policies and programmes

Natural England approves of the plans, policies and programmes listed.

Appendix A2 – Baseline information

Water, air, soil and material assets

This section (or suitable alternative) should include information on geodiversity. The baseline and assessment should make reference to geological conservation and the need to conserve, interpret and manage geological sites and features, both in the wider environment and in relation to designated features. The Herefordshire & Worcestershire Earth Heritage Trust may be of assistance.

Soil

Natural England notes and supports the consideration of best and most versatile agricultural land at objective 18.

Appendix A3 – Environmental issues identified from the baseline

We welcome the recognition that development can be a pressure on biodiversity and the inclusion of landscape and soils as environmental issues, as per our previous recommendations in response to other neighbourhood plan SEA Scoping reports

Appendix A4

Under the SEA topic "Nature Conservation (Biodiversity, flora and fauna) we note and support the inclusion of the target of "no net losses" of biodiversity.

Under the SEA topic "Landscape" we suggest that reference could be made to the county Landscape Character Assessment and Landscape Characterisation studies including Historic Landscape Characterisation if this has been carried out. Applications resulting in the loss of open space could be monitored.

Habitats Regulations Assessment Screening

Where a Neighbourhood Plan could potentially lead to significant environmental effects it will be necessary to screen the Plan in relation to the Habitats and Species Regulations (2010), as amended (the 'Habitats Regulations'). One of the basic conditions that will be tested at Examination is whether the making of the plan is compatible with European obligations and this includes requirements relating to the Habitats Directive.

In relation to the Habitats Regulations, a Neighbourhood Plan cannot progress if the likelihood of significant effects on any European Site, either alone (or in combination with other plans and projects) cannot be ruled out) (see Schedule 2, The Neighbourhood Planning (General) Regulations 2012). Therefore measures may need to be incorporated into the Neighbourhood Plan to ensure that any likely significant effects are avoided in order to secure compliance with the Regulations. A screening exercise should be undertaken if there is any doubt about the possible effects of the Plan on European protected sites. This will be particularly important if a Neighbourhood Plan is to progress before a Local Plan has been adopted and/or the Neighbourhood Plan proposes development which has not be assessed and/or included in the Habitats Regulations Assessment for the Local Plan.

We would be happy to comment further should the need arise but if in the meantime you have any queries please do not hesitate to contact us.

For any queries relating to the specific advice in this letter <u>only</u> please contact Tom Amos on 02080 260961. For any new consultations, or to provide further information on this consultation please send your correspondences to <u>consultations@naturalengland.org.uk</u>.

We really value your feedback to help us improve the service we offer. We have attached a feedback form to this letter and welcome any comments you might have about our service.

Yours sincerely

Tom Amos Adviser Sustainable Development South Mercia Team

Appendix 4

Objectives verses SEA Objectives (SMART and Compatibility Test)				
SEA Stage B1	Key:	SMART criteria:		
+ =/++	Compatible/ Very comp	S - Specific:	NDP objectives should specify what is intended to be done in detail and should not be open to a wide range of misinterpretations	The following matrix appraises the emerging
-=	Possible conflict	M – Measurable:	It should be possible to monitor NDP objectives in a quantifiable way, by the use of indicators. Indicators should be measurable with limited resource implications.	Ocle Pychard Group NDP Objectives in terms of their SMART criteria and their
0 =	Neutral	A – Attainable/achievable:	NDP objectives should be achievable and deliverable, related to the scale of growth proposed	compatibility with the SEA Objectives. These have been developed from Government guidance on SEA and from the local
X =	No relationship between objectives	R – Realistic:	NDP objectives should relate to the overall vision of the plan. Likewise, chosen indicators should relate to objectives and their outcomes.	evidence base gathered for identifying the NDP issues.
?=	Unclear, more information needed	T – Time-Bound:	Objectives should be specific to the NDP period or another specified time-frame. Objectives should be associated with a target and indicators should specify when the target should be achieved.	

SEA Objectives

- 1- To maintain and enhance nature conservation (biodiversity, flora and fauna)
- 2- To maintain and enhance the quality of landscapes and townscapes
- 3- To improve quality of surroundings
- 4- To conserve and where appropriate enhance the historic environment and culture heritage
- 5- To improve air quality
- 6- To reduce the effect of traffic on the environment
- 7- To reduce contributions to climate change
- 8- To reduce vulnerability to climate change
- 9- To improve water quality
- 10- To provide for sustainable sources of water supply
- 11- To avoid, reduce and manage flood risk
- 12- To conserve soil resources and quality
- 13- To minimise the production of waste
- 14- To improve health of the population
- 15- To reduce crime and nuisance
- 16- To conserve natural and manmade resources

NDP objectives	SEA Objectives																			
	1	2	3	4	5	6	7	8	9	10	11	12	13	14	15	16	Conclusions	Recommendations	SMART Test of NDP objective	After SMART objectives
Objectives for Housing: The Neighbourhood Development Plan will ensure that new housing contributes to thriving communities by: -Identifying land for new housing and demonstrating delivery to meet the requirements of the Local Plan Core Strategy.	+	+	+ +	+	?	+	?	?	?	?	+	+	X	+	+	?	Overall this objective has a positive outcome over the SEA objectives. The unknown factors are due to not knowing possible details of any climate related sustainability measures at this level.	Ensure that detail of the aims of the objective are thoroughly explained in any emerging policy.	This objective is achievable and deliverable. It could be monitored against policy sustainability criteria and is in line with the overall vision for the plan and it is considered that this objective meets the SMART criteria.	No changes recommended
-Defining the extent of the settlements of Burly Gate, Ocle Pychard and Ullingswick. - Requiring new housing to provide a mix of size and type of properties to meet community needs.																				
Objectives for economic and social development: The Neighbourhood Development Plan will guide economic and	+	+	+	+	+	?	+	+	?	?	?	+	X	+	X	+	Overall this objective has a positive outcome over the SEA objectives. The unknown factors are due to not knowing possible details of any sustainability measures at this level.	Ensure that policies relating to this objective have details specifying how maintenance and development of facilities and communication services will be achieved.	This objective is achievable and deliverable. It could be monitored against policy sustainability and economic viability and enhancement criteria and is in line with the overall vision for the plan and it is considered that this objective meets the SMART criteria.	No changes recommended

social development by: -Supporting rural diversification and other forms of economic development which are appropriate to their location and setting. -Working to improve electronic communications - Supporting renewable energy, particularly community-led proposals. - Supporting the retention of existing community facilities and new provision. - Identifying Community Actions in respect of matters outside of the formal scope of the Neighbourhood Development Plan.																				
Objectives for the environment: The Neighbourhood Development Plan will ensure that the local environment is protected and	+	+	+	+	+	+	+	+	?	?	?	?	X	X	X	+	Overall this objective has a positive outcome over the SEA objectives. The unknown factors are due to not knowing possible details of any sustainability measures at this level.	Ensure that policies relating to this objective have details specifying how development will meet sustainability principle and have details regarding the design criteria and how it will reflect and enhance the historic environment.	This objective is achievable and deliverable. It could be monitored against policy sustainability criteria and is in line with the overall vision for the plan and it is considered that this objective meets the SMART criteria.	No changes recommended

enhanced by:								
-Providing for								
the protection,								
conservation								
and								
enhancement of								
the natural and								
historic								
environments in								
accordance with								
Local Plan Core								
Strategy								
policies.								
- Ensuring that								
new								
development is								
in keeping with								
its surroundings								
and								
appropriately								
designed and								
accessed.								
- Supporting								
modern design								
approaches that								
make a positive								
contribution to								
local character								
and								
distinctiveness.								

Objectives verses SEA Objectives (SMART and Compatibility Test)				
SEA Stage B1	Key:	SMART criteria:		
+ =/++	Compatible/very comp	S - Specific:	NDP objectives should specify what is intended to be done in detail and should not be open to a wide range of misinterpretations	The following matrix appraises the emerging Ocle Pychard Group NDP
-=	Possible conflict	M – Measurable:		Objectives in terms of their SMART criteria and their compatibility with
0 =	Neutral	A – Attainable/achievable:	NDP objectives should be achievable and deliverable, related to the scale of growth proposed	the SEA Objectives. These have been developed from Government
X =	No relationship between objectives	R – Realistic:	NDP objectives should relate to the overall vision of the plan. Likewise, chosen indicators should relate to objectives and their outcomes.	guidance on SEA and from the local evidence base gathered for
? =	Unclear, more information needed	T – Time-Bound:	Objectives should be specific to the NDP period or another specified time-frame. Objectives should be associated with a target and indicators should specify when the target should be achieved.	identifying the NDP issues.

SEA Objectives

- 1- To maintain and enhance nature conservation (biodiversity, flora and fauna)
- 2- To maintain and enhance the quality of landscapes and townscapes
- 3- To improve quality of surroundings
- 4- To conserve and where appropriate enhance the historic environment and culture heritage
- 5- To improve air quality
- 6- To reduce the effect of traffic on the environment
- 7- To reduce contributions to climate change
- 8- To reduce vulnerability to climate change
- 9- To improve water quality
- 10- To provide for sustainable sources of water supply
- 11- To avoid, reduce and manage flood risk
- 12- To conserve soil resources and quality
- 13- To minimise the production of waste
- 14- To improve health of the population
- 15- To reduce crime and nuisance
- 16- To conserve natural and manmade resources

Baseline carried over from Stage A

- -The 2011-2013 AMR does not contain updated conservation data.2010/11: 27% of Herefordshire's SSSI land was in favourable condition.— August 2014 status of the SSSIs are: River Wye unfavourable recovering. The existing status of the Wye SAC between Hay and the Lugg confluence is currently meeting its phosphate target and is meeting the conservation targets. The 2011-2013 AMR does not contain updated conservation data. 2010/11: 17 Habitat Action Plans and 14 Species Action Plans are currently in operation across Herefordshire. Ocle Pychard Group Parish has: 0 SSSI, 2 LWS. Ocle Pychard Group The Group Parish lies within the hydrological catchment of the River Wye SAC and sits in the hydrological catchment of the River Lugg, in the Little Lugg sub-catchment. There are no NNRs and SINCs within the parish.
- 2-There are no outstanding enforcement actions or appeals concerning locally important buildings within Ocle Pychard Group Parish at present. There are two conservation areas covering the Group Parish, including areas of Ocle Pychard and Ullingswick.
- 3- In terms of Ocle Pychard Group Parish itself, there are no playing pitches.
- 4-Whilst there is no qualitative, locally specific data available at present, There are numerous listed buildings and scheduled monuments within the parish but no SAMs. There is one building currently recorded in the Buildings at Risk Register, according to the latest version of the register.
- 5-Between 2005 and 2010 Herefordshire's total and per capita carbon emission reduced by 7% and 8% respectively; while UK's total and per capita carbon emission reduced by 8% and 12% respectively within the same period. This suggests that air quality is improving.
- 6-% of Herefordshire residents who travel to work by: Car: 70.1%, Foot: 14.7: Bicycle: 4.3%, Bus: 2%, Train: 0.8%, Motorbike: 0.8%, Taxi: 0.3%, Other: 7%.
- 7-Herefordshire latest figure of C02 emissions per capita-dates back to 2010: 1.61 million tonnes (mtCO2)
- 8-Reduce the risk of flooding-There have been no approvals contrary to EA advice since reporting began in 2004. The 2011-2013 AMR does not contain updated conservation data.
- 9-Percentage of river length assessed as good or very good chemical quality and ecological quality as required by the Water Framework Directive. Latest figure dates back to 2005: 84%.
- 10-Pembridge parish falls into the Herefordshire Conjunctive Use Water Resource Zones (WRZs), one of 6 zones covering Herefordshire. 39% of demand is from non-household use.
- 11-Number of planning permissions granted contrary to the advice of the Environment Agency on flood defence grounds. The 2011-2013 AMR does not contain updated conservation data.
- 12- Majority of land within the Ocle Pychard Group neighbourhood area was listed Grades 3 (Good to Moderate) and 4 (Poor) with a small area noted Grade 1 (Excellent) to the north west of Ullingswick..

 Percentage of all new development completed on previously developed land.2010/11: 67%2011-13: 57%.
- 16-There are numerous listed buildings within the parish and 0 SAMs. There are no outstanding enforcement actions or appeals concerning locally important buildings within Ocle Pychard Group Parish at present. The neighbourhood area comprises the following types of landscapes: Principal settled farmlands, Principal timbered woodlands, Riverside meadows (small area mainly situated within Burley Gate)

NDP							SE	EA ob	jectiv	ves									
Options and Site Options	1	2	3	4	5	6	7	8	9	10	11	12	13	14	15	16	Summary in relation to baseline	Overall commentary and any initial cumulative effects/ Recommendations	Conformity with Core Strategy
Baseline	1	2	3	4	5	6	7	8	9	10	11	12	Х	X	Х	16			
Option 1- Do nothing and NDP and let HC use the Core Strategy and Allocations Plan	X	X	X	X	X	X	X	×	X	x	X	X				X	Do nothing option sees the parish choose not to produce a neighbourhood plan and rely on the criteria policies within the Core Strategy to guide further development. Specific policies and proposals for the parishes would not exist until a Rural Areas Development Plan Document is drafted.	All developments would need to be in conformity with the Core Strategy. The Core Strategy has been subject to a Sustainability Appraisal and policies met the SEA objectives.	N/A
Option 2- Use a criteria based plan only	+	+	+	+	+	+	+	+	+	+	+	+				+	Criteria based policy does not give the same level of certainty as other options. It will be more reactionary than proactive in terms of growth proposals. However providing criteria is added to the policy to safeguard or mitigate against any harm, the option will have an overall positive effect on the baseline.	Criteria would need to be included within the policy to safeguard against effects on any SEA objectives. Further determination of environmental impact can be assessed at planning application stage.	This option would meet the Core Strategy requirements in terms of the SEA
Option 3-Allocate sites	+	+ +	+	+	+	+	+	+	+	+	+	+				+	Allocation of sites for housing or other uses would give certainty to future development. Specific environmental issues could be investigated further during the site search and allocation, therefore could be positively addressed within policy. This option would have an overall positive effect on the baseline.	This option would give greater certainty over future development within the group parish area as a percentage of proportional growth is expected. Mitigation measures can be added to site allocations policies to ensure all SEA objectives are achieved.	This option would meet the Core Strategy requirements in terms of the SEA.
Option 4- Define settlement boundaries	+	+	+	+	+	+	+	+	+	+	+	+				+	The designation of a settlement boundary will give additional certainty and help define those areas considered as the built form and open countryside. This can aid the direction of further growth to maintain the quality of the landscape and surroundings. There is less certainty over the positive effects on the baseline as any growth with be adjudged by criteria based policy.	The development of a settlement boundary would need to ensure that sufficient capacity was included to permit the proportional growth requirements within Policy RA2 of the Core Strategy. Criteria would need to be included within the policy to safeguard against effects on any SEA objectives.	This option would meet the Core Strategy requirements in terms of the SEA.
Option 5- Define settlement boundaries and allocate sites	+	+	+	+	+	+	+	+	+	+	+	+				+	Allocation of sites for housing or other uses would give certainty to future development. Specific environmental issues could be explored during site searches and identification of sites and be positively addressed within policy wording. The designation of a settlement boundary will give additional certainty and help define those areas considered as the built form and	Pursuing this option would give greater certainty over future development NDP area, where proportional growth is expected. If required mitigation criteria can be added to site allocations policies to ensure all SEA objectives are achieved.	This option would meet the Core Strategy requirements in terms of the SEA.

														open countryside This option could have a positive effect on the baseline.		
OPG4: Land East of the Telephone Exchange, Burley Gate	+	+++	+++	+	?	0	?	?	?	?	?	+	+	This site allocation is overall positive when assessed against the SEA baseline criteria in terms of being of appropriate size and its positioning within the historical and heritage landscape, as well as traffic, access and community provision.	Criteria in policies will support development on site and mitigate any issues that may arise from the unknown baseline outcomes. These have been noted at neutral in light of no specifics regarding the future housing having been progressed at this stage. Further determination of this could be reviewed at planning application stage when more detail is available.	This site option would meet the Core Strategy requirements in terms of the SEA where relevant.
Possible Rural area opportunities (assorted)	?	?	?	?	?	?	?	?	?	?	?	?:	?	This site allocation is currently unknown when assessed against the relevant SEA baseline criteria.	There are six suggested sites to accommodate around 18 windfall dwellings across the three parishes in the group parish, however these are not specifically allocated sites, but based on the supporting policies within the plan the outcomes should be positive. Therefore, criteria in policies will support development on site and mitigate any issues that may arise from the unknown baseline outcomes. These have been noted as unknown in light of no specifics regarding the direct allocation of site for housing having been progressed at this stage. Further determination of this could be reviewed at planning application stage when more detail is available.	These windfall site options, at present would not meet the Core Strategy requirements in terms of the SEA where relevant as too many factors are unknown.
Possible small sites at Upper Town Ullingswick	?	?	?	?	?	?	?	?	?	?	?	?-	?	This site allocation is currently unknown when assessed against the relevant SEA baseline criteria.	There are three suggested small sites that have been identified that will look to accommodate a total of 5 dwellings as single or up to three dwellings. These are located in Ullingswick and were identified through the call for sites. They are within the settlements boundary and are known to be available for residential development in the plan period. As they are not specifically allocated sites, but based on the supporting policies within the plan the outcomes should be positive. Therefore, criteria in policies will support development on site and mitigate any issues that may arise from the unknown baseline outcomes. These have been noted as unknown in light of no specifics regarding the direct allocation of site for housing having been progressed at this stage. Further determination of this could be reviewed at planning application stage when more detail is available.	These small site options, at present would not meet the Core Strategy requirements in terms of the SEA where relevant as too many factors are unknown.

Objectives verses SEA Objectives (SMART and Compatibility Test)				
SEA Stage B1	Key:	SMART criteria:		
+ =/++	Compatible/very comp	S - Specific:	NDP objectives should specify what is intended to be done in detail and should not be open to a wide range of misinterpretations	The following matrix appraises the emerging Ocle Pychard NDP
-=	Possible conflict	M – Measurable:	It should be possible to monitor NDP objectives in a quantifiable way, by the use of indicators. Indicators should be measurable with limited resource implications.	Objectives in terms of their SMART criteria and their compatibility with
0 =	Neutral	A – Attainable/achievable:	NDP objectives should be achievable and deliverable, related to the scale of growth proposed	the SEA Objectives. These have been developed from Government
X =	No relationship between objectives	R – Realistic:	NDP objectives should relate to the overall vision of the plan. Likewise, chosen indicators should relate to objectives and their outcomes.	guidance on SEA and from the local evidence base gathered for
?=	Unclear, more information needed	T – Time-Bound:	Objectives should be specific to the NDP period or another specified time-frame. Objectives should be associated with a target and indicators should specify when the target should be achieved.	identifying the NDP issues.

SEA Objectives

- 1- To maintain and enhance nature conservation (biodiversity, flora and fauna)
- 2- To maintain and enhance the quality of landscapes and townscapes
- 3- To improve quality of surroundings
- 4- To conserve and where appropriate enhance the historic environment and culture heritage
- 5- To improve air quality
- 6- To reduce the effect of traffic on the environment
- 7- To reduce contributions to climate change
- 8- To reduce vulnerability to climate change
- 9- To improve water quality
- 10- To provide for sustainable sources of water supply
- 11- To avoid, reduce and manage flood risk
- 12- To conserve soil resources and quality
- 13- To minimise the production of waste
- 14- To improve health of the population
- 15- To reduce crime and nuisance
- 16- To conserve natural and manmade resources

Baseline carried over from Stage A

- 1-The 2011-2013 AMR does not contain updated conservation data.2010/11: 27% of Herefordshire's SSSI land was in favourable condition.— August 2014 status of the SSSIs are: River Wye unfavourable recovering. Moseley Common (Unfavourable but recovering). The existing status of the Wye SAC between Hay and the Lugg confluence is currently meeting its phosphate target and is meeting the conservation targets. The 2011-2013 AMR does not contain updated conservation data. 2010/11: 17 Habitat Action Plans and 14 Species Action Plans are currently in operation across Herefordshire. Ocle Pychard Group Parish has: 0 SSSI, 2 LWS. Ocle Pychard Group The Group Parish lies within the hydrological catchment of the River Wye SAC and sits in the hydrological catchment of the River Lugg, in the Little Lugg sub-catchment. There are no NNRs and SINCs within the parish.
- 2-There are no outstanding enforcement actions or appeals concerning locally important buildings within Ocle Pychard Group Parish at present? There are two conservation areas covering the Group Parish, including areas of Ocle Pychard and Ullingswick.
- 3- In terms of Ocle Pychard Group Parish itself, there are no playing pitches.
- 4-Whilst there is no qualitative, locally specific data available at present, There are numerous listed buildings and scheduled monuments within the parish but no SAMs. There is one building currently recorded in the Buildings at Risk Register, according to the latest version of the register.
- 5-Between 2005 and 2010 Herefordshire's total and per capita carbon emission reduced by 7% and 8% respectively; while UK's total and per capita carbon emission reduced by 8% and 12% respectively within the same period. This suggests that air quality is improving.
- 6-% of Herefordshire residents who travel to work by: Car: 70.1%, Foot: 14.7: Bicycle: 4.3%, Bus: 2%, Train: 0.8%, Motorbike: 0.8%, Taxi: 0.3%, Other: 7%.
- 7-Herefordshire latest figure of C02 emissions per capita-dates back to 2010: 1.61 million tonnes (mtCO2)
- 8-Reduce the risk of flooding-There have been no approvals contrary to EA advice since reporting began in 2004. The 2011-2013 AMR does not contain updated conservation data.
- 9-Percentage of river length assessed as good or very good chemical quality and ecological quality as required by the Water Framework Directive. Latest figure dates back to 2005: 84%.
- 10-Pembridge parish falls into the Herefordshire Conjunctive Use Water Resource Zones (WRZs), one of 6 zones covering Herefordshire. 39% of demand is from non-household use.
- 11-Number of planning permissions granted contrary to the advice of the Environment Agency on flood defence grounds. The 2011-2013 AMR does not contain updated conservation data.
- 12- Majority of land within the Ocle Pychard Group neighbourhood area was listed Grades 3 (Good to Moderate) and 4 (Poor) with a small area noted Grade 1 (Excellent) to the north west of Ullingswick..

 Percentage of all new development completed on previously developed land.2010/11: 67%2011-13: 57%.
- 16-There are numerous listed buildings within the parish and 0 SAMs. There are no outstanding enforcement actions or appeals concerning locally important buildings within Ocle Pychard Group Parish at present. The neighbourhood area comprises the following types of landscapes: Principal settled farmlands, Principal timbered woodlands, Riverside meadows (small area mainly situated within Burley Gate)

NDP	SEA objectives																		
Options and Policies	1	2	3	4	5	6	7	8	9	10	11	12	13	14	15	16	Summary in relation to baseline	Overall commentary and any initial cumulative effects/ Recommendations	Conformity with Core Strategy
Baseline	1	2	3	4	5	6	7	8	9	10	11	12	X	X	X	16			
OPG1 Sustainable Development	+	+	+	+	?	+	0	0	?	?	?	+				+	Overall this policy has mainly a positive impact on the baseline data and successfully addresses some of the SEA and baseline objectives. Some of the environmental baseline statistics that have been assessed as unknown can be addressed through supporting policies and those that are neutral can be monitored.	Overall this policy meets the SEA baseline as it will help to guide sustainable development.	This policy meets the Core Strategy requirements for the purposes of the SEA.
OPG2 Development needs and requirement	+	+	+	+	?	?	?	?	?	?	?	?				+	Overall this policy has mainly a positive impact on the baseline data and successfully addresses some of the SEA and baseline objectives. Some of the environmental baseline statistics results are unclear as to how development will deliver and impact upon the baseline data, however these can be addressed through supporting policies.	Overall this policy meets the SEA baseline as it will help to guide development and identifies the requirement for development across the area.	This policy meets the Core Strategy requirements for the purposes of the SEA.
OPG3 Burley Gate	+	+	+	+	?	?	?	?	?	?	?	?				+	This policy is compatible and will have a positive effect on the baseline data where relevant. Some of the environmental baseline statistics results are unclear as to how development will deliver and impact upon the baseline data, however these can be addressed through supporting policies.	Overall this policy meets the SEA baseline as it will help to guide development in Ullingswick and although some of the environmental baseline statistics can be addressed through supporting policies, however needs to be more specific in terms of structure regarding environmental issues.	This policy meets the Core Strategy requirements for the purposes of the SEA.
OPG4 Land East of the Telephone Exchange, Burley Gate	+	+	+	+	?	+	?	?	?	+	X	+				+	This policy is compatible and will have a positive effect on the baseline data where relevant. Some of the environmental baseline statistics results are unclear as to how development will deliver and impact upon the baseline data, however these can be addressed through supporting policies.	Overall this policy meets the SEA baseline as it will help to guide the development of 15 dwellings in Burley Gate and although some of the environmental baseline statistics can be addressed through supporting policies, however needs to be more specific in terms of structure regarding environmental issues.	This policy meets the Core Strategy requirements for the purposes of the SEA.
OPG5 Ocle Pychard	+	+	+	+	?	?	?	?	?	?	?	?				+	This policy is compatible and will have a positive effect on the baseline data where relevant. Some of the environmental baseline statistics results are unclear as to how development will deliver and impact upon the baseline data, however these can be addressed through supporting policies.	Overall this policy meets the SEA baseline as it will help to guide development in Ullingswick and although some of the environmental baseline statistics can be addressed through supporting policies, however needs to be more specific in terms of structure regarding environmental issues.	This policy meets the Core Strategy requirements for the purposes of the SEA.

OPG 6 Ullingswick	+	+	+	+	?	?	?	?	?	?	?	?	+	This policy is compatible and will have a positive effect on the baseline data where relevant. Some of the environmental baseline statistics results are unclear as to how development will deliver and impact upon the baseline data, however these can be addressed through supporting policies.	Overall this policy meets the SEA baseline as it will help to guide development in Ullingswick and although some of the environmental baseline statistics can be addressed through supporting policies, however needs to be more specific in terms of structure regarding environmental issues.	This policy meets the Core Strategy requirements for the purposes of the SEA.
OPG7 Economic development in Ocle Pychard	+	+	+	+	+	+	0	0	?	?	?	+	+	This policy is compatible and will have a positive effect on the baseline data.	Overall this policy meets the SEA baseline as it will help to support economic development in the parish.	This policy meets the Core Strategy requirements for the purposes of the SEA.
OPG8 Communications and broadband	x	+	+	+	x	+	+	?	X	?	X	+	+	This policy is compatible and will have a positive effect on the baseline data where relevant.	Overall this policy meets the SEA baseline as it will help to support development in Ocle Pychard group parish and enabling home working with will work towards reducing the need to travel, reducing emissions as people can work from home.	This policy meets the Core Strategy requirements for the purposes of the SEA.
OPG9 Renewable energy	+	+	+	+	+	+	+	+	+	+	?	+	+	This policy is compatible and will have a positive effect on the baseline data.	Overall this policy meets the SEA baseline as it will help to guide development and how the integration of renewable energy can be integrated in the plan area.	This policy meets the Core Strategy requirements for the purposes of the SEA.
OPG10 Community facilities	0	+	+	+	+	+	+	+	X	X	X	+	+	This policy is compatible and will have a positive effect on the baseline data where relevant.	Overall the policy is positive as it will encourage the continuing use and enhancement of existing facilities which will help to retain the village character, heritage and environment. It will also reduce the impact of climate change by reducing the need to travel by car to other facilities.	This policy meets the Core Strategy requirements for the purposes of the SEA.
OPG11 Natural environment	+	+	+	+	+	X	0	+	0	0	+	+	+	This policy is compatible and will have a positive effect on the baseline data where relevant.	Overall this policy meets the SEA baseline as it will help to guide development and how this will affect the natural environment. Some impacts are neutral and these should be monitored	This policy meets the Core Strategy requirements for the purposes of the SEA.
OPG12 Historic environment	0	+	+	+	+	x	+	+	+	?	?	+	+	This policy is overall positive as to how it will deliver and impact upon the baseline data.	This policy meets some of the SEA baseline criteria. By preserving the natural environment will help to mitigate against climate change factors. Canal could provide some mitigation against and add to development of sustainable water sources.	This policy meets the Core Strategy requirements for the purposes of the SEA.
OPG13 Design and access	+	+	+	+	+	+	+	+	+	+	?	+	+	This policy is compatible and will have a positive effect on the baseline data.	Overall this policy meets the SEA baseline as it will help to guide development including residential and business.	This policy meets the Core Strategy requirements for the purposes of the SEA.

B3: Predict and evaluate the effects of the policies and sites within the Neighbourhood Development Plan

Key:

++ Move	+ Move towards	Move away	- Move away	0 Neutral	? Uncertain	N/A No
towards	Marginally	significantly	marginally			relationship
significantly						

Policy OPG1 – Sustainable Development

SEA Objective	cumulative of effect and m	nt of effect (con effects, significal nagnitude of the three time perio	nce of the effect in	Summary Explanation	Enhancement and mitigation opportunities	
	Short term (1 –	Medium term	Long term (11 years +)			
	5 years)	(6 – 10 years)				
To maintain and enhance nature conservation (biodiversity, flora and fauna)	+	++	++	This Policy is not over and above the Core Strategy in terms of SEA objectives and would work towards ensuring that sustainability measures are included in new development, especially avoiding undue loss of visual amenity. Policy safeguards are included within the policy.	N/A	
To maintain and enhance the quality of landscapes and	+	++	++	This Policy is not over and above the Core Strategy in terms of SEA objectives and would lead to the protection and enhancement of	N/A	

B3: Predict and evaluate the effects of the policies and sites within the Neighbourhood Development Plan

townscapes				sustainable infrastructure, landscapes and townscapes. Policy safeguards are included within the policy to ensure landscape and townscape features are taken into consideration.	
To improve quality of surroundings	+	+	++	This Policy is not over and above the Core Strategy in terms of SEA objectives and would only see to enhance surroundings with sustainable development in line with the proportional growth within the Core Strategy.	N/A
To conserve and where appropriate enhance the historic environment and cultural heritage	+	+	+	This Policy is not over and above the Core Strategy in terms of SEA objectives and see to enhance surroundings with sustainable development in line with the proportional growth within the Core Strategy. Policy safeguards are included within the policy to ensure historic and cultural heritage features are taken into consideration.	N/A
To improve air quality	+	+	++	This Policy is not over and above the Core Strategy in terms of SEA objectives and would only see to enhance surroundings with sustainable development in line with the proportional growth within	N/A

B3: Predict and evaluate the effects of the policies and sites within the Neighbourhood Development Plan

				the Core Strategy. This could have a positive effect on air quality if implemented correctly over time.	
To reduce the effect of traffic on the environment	+	+	+	This Policy is not over and above the Core Strategy in terms of SEA objectives and would only see to enhance surroundings with sustainable development in line with the proportional growth within the Core Strategy. With development there will be some margin increase in traffic however this would be balanced by the implementation of sustainable development and measures to mitigate against impacts.	N/A
To reduce contributions to climate change	+	+	+	This Policy is not over and above the Core Strategy in terms of SEA objectives and would only see to enhance surroundings with sustainable development in line with the proportional growth within the Core Strategy. Some margin increase in traffic could occur but this would be balanced by sustainable development.	N/A
To reduce vulnerability to climate change	+	+	+	This Policy is not over and above the Core Strategy in terms of SEA objectives and would only see to enhance surroundings with	N/A

B3: Predict and evaluate the effects of the policies and sites within the Neighbourhood Development Plan

				sustainable development in line with the proportional growth within the Core Strategy. Some margin increase in traffic could occur but this would be balanced by sustainable development.	
To improve water quality	+	+	+	This Policy is not over and above the Core Strategy in terms of SEA objectives and would only see to enhance surroundings with sustainable development in line with the proportional growth within the Core Strategy. The rural area is given consideration in this policy in terms of how development will affect it, and in turn, over time could have a positive impact on water quality.	N/A
To provide for sustainable sources of water supply	+	+	+	This Policy is not over and above the Core Strategy in terms of SEA objectives and would only see to enhance surroundings with sustainable development in line with policy RA2 and E3 and proportional growth within the Core Strategy. Policy safeguards exist which will help avoid or mitigate against impacts on the natural environment.	N/A

B3: Predict and evaluate the effects of the policies and sites within the Neighbourhood Development Plan

To avoid, reduce and manage flood risk	0	0	0	There is no flooding issue in the parish but any policy would only see to enhance surroundings with sustainable development in line with policy RA2 and RA3 and proportional growth within the Core Strategy.	N/A
To conserve soil resources and quality	+	+	+	This Policy is not over and above the Core Strategy in terms of SEA objectives and would only see to enhance surroundings with sustainable development in line with policy RA2 and proportional growth within the Core Strategy.	N/A
To minimise the production of waste					
To improve health of the population					
To reduce crime and nuisance					
To conserve natural and manmade resources	+	+	+	This Policy is not over and above the Core Strategy in terms of SEA objectives and would only see to enhance surroundings with sustainable development in line with policy RA2 and proportional growth within the Core Strategy.	N/A

B3: Predict and evaluate the effects of the policies and sites within the Neighbourhood Development Plan

effects measures in terms of dwellings and economic development. Policy safeguards exist to ensure that environmental considerations are taking into account and open spaces and the character of the conservation area are protected.	Overall commentary and any cumulative	across Ocle Pychard Group Parish work to enhance surroundings through these sustainable development
	effects	environmental considerations are taking into account and open spaces and the character of the conservation

B3: Predict and evaluate the effects of the policies and sites within the Neighbourhood Development Plan

Policy OPG2 – Development needs and requirements

SEA Objective	cumulative of effect and m	nt of effect (con effects, significan nagnitude of the three time perio	nce of the effect in	Summary Explanation	Enhancement and mitigation opportunities	
	Short term (1 – 5 years)	Medium term (6 – 10 years)	Long term (11 years +)			
To maintain and enhance nature conservation (biodiversity, flora and fauna)	0	+	+	This policy focuses on settlement boundary issues, the delivery of the required proportional growth and economic development in the NDP area. It is in line with the core strategy and is supported by policy RA3. This Policy is not over and above the Core Strategy in terms of SEA objectives and additional policy safeguards are included within the policy to ensure nature conservation is taken into consideration.	N/A	
To maintain and enhance the quality of landscapes and townscapes	+	++	++	This Policy is not over and above the Core Strategy in terms of SEA objectives and aims to protect and enhance the conservation area through housing development and	N/A	

B3: Predict and evaluate the effects of the policies and sites within the Neighbourhood Development Plan

				economic development.	
To improve quality of surroundings	+	+	+	This Policy is not over and above the Core Strategy in terms of SEA objectives and aims to improve the quality of the surrounding through a development strategy in line with RA2 and RA3.	N/A
To conserve and where appropriate enhance the historic environment and cultural heritage	+	++	++	This Policy is not over and above the Core Strategy in terms of SEA objectives and additional policy safeguards are included within the policy to ensure that the historic environment, two conservation areas and overall heritage is taken into consideration.	N/A
To improve air quality	0	0	0	This Policy is not over and above the Core Strategy in terms of SEA objectives and additional policy safeguards are included within the policy to ensure that environmental factors are taken into consideration regarding any development or increased economic activity.	None identified. Policy safeguards within the NDP and Core Strategy will help to alleviate impact caused from new development particularly policies LD1, LD2 and SD3.
To reduce the effect of traffic on the environment	+	+	++	This Policy is not over and above the Core Strategy in terms of SEA objectives and additional policy safeguards are included within the policy to ensure that no increase in traffic should occur from economic	Policy safeguards within the NDP and Core Strategy will help to alleviate impact caused from new development particularly policies LD1,

B3: Predict and evaluate the effects of the policies and sites within the Neighbourhood Development Plan

				development in the area.	LD2 and MT1.
To reduce contributions to climate change	+	+	+	This Policy is not over and above the Core Strategy in terms of SEA objectives and would only lead to small scale development in line with Policy RA2 within the Core Strategy. Policy safeguards ensure that development should not have a significant impact on environmental factors.	N/A
To reduce vulnerability to climate change	?	?	?	This Policy is not over and above the Core Strategy in terms of SEA objectives and would only lead to small scale development in line with Policy RA2 within the Core Strategy. Policy safeguards ensure that development should not have a significant impact on environmental factors.	Policy safeguards within the NDP and Core Strategy will help to alleviate impact caused from new development. Policies LD1, LD2, SS6, SS7 and SD3 cover these and will help to mitigate any uncertain impacts.
To improve water quality	?	?	?	This Policy is not over and above the Core Strategy in terms of SEA objectives and would only lead to small scale development in line with Policy RA2 and RA3 within the Core Strategy. Policy safeguards ensure that development should not have a significant impact on environmental factors and through supporting policy sustainable	Policy safeguards within the NDP and Core Strategy will help to alleviate impact caused from new development. Policies LD1, LD2, SS6, SS7 and SD3 cover these and will help to mitigate any uncertain

B3: Predict and evaluate the effects of the policies and sites within the Neighbourhood Development Plan

				measures may be implemented to ensure water quality is improved.	impacts.
To provide for sustainable sources of water supply	?	?	?	This Policy is not over and above the Core Strategy in terms of SEA objectives and would only lead to small scale development in line with Policy RA2 and RA3 within the Core Strategy. Policy safeguards ensure that development should not have a significant impact on environmental factors and through supporting policy sustainable measures may be implemented to ensure sustainable water sources are investigated and implemented.	Policy safeguards within the NDP and Core Strategy will help to alleviate impact caused from new development. Policies LD1, LD2, SS6, SS7 and SD3 cover these and will help to mitigate any uncertain impacts.
To avoid, reduce and manage flood risk	0	0	0	There is no flooding issue in the parish but any policy would only see to enhance surroundings with sustainable development in line with policy RA2 and RA3 and proportional growth within the Core Strategy.	N/A
To conserve soil resources and quality	+	+	+	This Policy is not over and above the Core Strategy in terms of SEA objectives and would only lead to appropriate scale development in line with Policy RA2 and RA3 within the Core Strategy.	N/A

B3: Predict and evaluate the effects of the policies and sites within the Neighbourhood Development Plan

To minimise the production of waste To improve health of the population							
To reduce crime and nuisance							
To conserve natural and manmade resources	+	+	+	This Policy is not over and above the Core Strategy in terms of SEA objectives and would only lead to small scale development in line with Policy RA2 within the Core Strategy.	N/A		
Overall commentary and any cumulative effects	line with the poutside of the to ensure that	This policy compliments policy RA2 of the Core Strategy and would deliver appropriate scale development in line with the proportional growth required. It also acknowledges the potential for new residential development outside of the designated settlement boundary where they fall in line with RA3 criteria. Policy safeguards exist to ensure that environmental considerations are taking into account housing and economic development and the character of the conservation area are protected and ensure a positive cumulative impact on the baseline.					

B3: Predict and evaluate the effects of the policies and sites within the Neighbourhood Development Plan

Policy OPG3 - Burley Gate

SEA Objective	cumulative of effect and m	nt of effect (con effects, significal nagnitude of the three time perio	nce of the effect in	Summary Explanation	Enhancement and mitigation opportunities
	Short term (1 – 5 years)	Medium term (6 – 10 years)	Long term (11 years +)		
To maintain and enhance nature conservation (biodiversity, flora and fauna)	+	+	++	This Policy is not over and above the Core Strategy in terms of SEA objectives and would only lead to small scale development in line with Policy RA2 within the Core Strategy. This is positive in terms of the SEA objectives.	N/A
To maintain and enhance the quality of landscapes and townscapes	+	+	++	This Policy is not over and above the Core Strategy in terms of SEA objectives and would only lead to small scale development in line with Policy RA2 within the Core Strategy. This is positive in terms of the SEA objectives.	N/A
To improve quality of surroundings	+	+	++	This Policy is not over and above the Core Strategy in terms of SEA objectives and would only lead to small scale development in line with	N/A

B3: Predict and evaluate the effects of the policies and sites within the Neighbourhood Development Plan

To conserve and where				Policy RA2 within the Core Strategy. This is positive in terms of the SEA objectives. This Policy is not over and above	N/A
appropriate enhance the historic environment and cultural heritage	+	+	++	the Core Strategy in terms of SEA objectives and would only lead to small scale development in line with Policy RA2 within the Core Strategy. This is positive in terms of the SEA objectives.	
To improve air quality	+	+	+	This Policy is not over and above the Core Strategy in terms of SEA objectives and would only lead to small scale development in line with Policy RA2 within the Core Strategy. This is positive in terms of the SEA objectives.	N/A
To reduce the effect of traffic on the environment	+	+	+	This Policy is not over and above the Core Strategy in terms of SEA objectives and would only lead to small scale development in line with Policy RA2 within the Core Strategy. This is positive in terms of the SEA objectives.	N/A
To reduce contributions to climate change	?	?	?	This Policy is not over and above the Core Strategy in terms of SEA objectives and would only lead to small scale development in line with Policy RA2 within the Core	Policy safeguards within the NDP and Core Strategy will help to alleviate impact caused from new development.

B3: Predict and evaluate the effects of the policies and sites within the Neighbourhood Development Plan

				Strategy. Policy safeguards ensure that development should not have a significant impact on environmental factors.	Policies LD1, LD2, SS6, SS7 and SD3 cover these and will help to mitigate any uncertain impacts.
To reduce vulnerability to climate change	?	?	?	This Policy is not over and above the Core Strategy in terms of SEA objectives and would only lead to small scale development in line with Policy RA2 within the Core Strategy. Policy safeguards ensure that development should not have a significant impact on environmental factors.	Policy safeguards within the NDP and Core Strategy will help to alleviate impact caused from new development. Policies LD1, LD2, SS6, SS7 and SD3 cover these and will help to mitigate any uncertain impacts.
To improve water quality	?	?	?	This Policy is not over and above the Core Strategy in terms of SEA objectives and would only lead to small scale development in line with Policy RA2 and RA3 within the Core Strategy. Policy safeguards ensure that development should not have a significant impact on environmental factors and through supporting policy sustainable measures may be implemented to ensure sustainable water sources are investigated and implemented.	Policy safeguards within the NDP and Core Strategy will help to alleviate impact caused from new development. Policies LD1, LD2, SS6, SS7 and SD3 cover these and will help to mitigate any uncertain impacts.

B3: Predict and evaluate the effects of the policies and sites within the Neighbourhood Development Plan

To provide for sustainable sources of water supply	?	?	?	This Policy is not over and above the Core Strategy in terms of SEA objectives and would only lead to small scale development in line with Policy RA2 and RA3 within the Core Strategy. Policy safeguards ensure that development should not have a significant impact on environmental factors and through supporting policy sustainable measures may be implemented to ensure sustainable water sources are investigated and implemented.	Policy safeguards within the NDP and Core Strategy will help to alleviate impact caused from new development. Policies LD1, LD2, SS6, SS7 and SD3 cover these and will help to mitigate any uncertain impacts.
To avoid, reduce and manage flood risk	0	0	0	There is no flooding issue in the parish but any policy would only see to enhance surroundings with sustainable development in line with policy RA2 and RA3 and proportional growth within the Core Strategy.	N/A
To conserve soil resources and quality	+	+	+	This Policy is not over and above the Core Strategy in terms of SEA objectives and would only lead to small scale development in line with Policy RA2 within the Core Strategy. This is positive in terms of the SEA objectives.	N/A
To minimise the production of waste					

B3: Predict and evaluate the effects of the policies and sites within the Neighbourhood Development Plan

To improve health of the population						
To reduce crime and nuisance						
To conserve natural and manmade resources	+	+	+	This Policy is not over and above the Core Strategy in terms of SEA objectives and would only lead to small scale development in line with Policy RA2 within the Core Strategy. This is positive in terms of the SEA objectives.	N/A	
Overall commentary and any cumulative effects	This policy seeks to allocated development in line with proportional growth requirements. This Policy is not over and above the Core Strategy in terms of SEA objectives and would only lead to small scale development in line with Policy RA2 within the Core Strategy. It includes the area of development within the settlement boundary and is supported by design and conservation policies within the plan. It supports the relevant SEA baseline objectives and is in line with the Core Strategy. Policy safeguards are also in place to mitigate against any unknown impacts.					

B3: Predict and evaluate the effects of the policies and sites within the Neighbourhood Development Plan

Policy OGP4 – Land east of the Telephone Exchange, Burley Gate

SEA Objective	Assessment of effect (consider cumulative effects, significance of the effect and magnitude of the effect in terms of the three time periods)			Summary Explanation	Enhancement and mitigation opportunities
	Short term (1 – 5 years)	Medium term (6 – 10 years)	Long term (11 years +)		
To maintain and enhance nature conservation (biodiversity, flora and fauna)	+	+	+	This policy specifies criteria relating to the main site allocation in the plan. It will only lead to development in line with Core Strategy Policies. Policy safeguards re in place in avoid or mitigate effects on nature conservation.	N/A
To maintain and enhance the quality of landscapes and townscapes	+	+	++	This policy specifies criteria relating to the main site allocation in the plan. It will only lead to development in line with Core Strategy Policies. It will only lead to development in line with Core Strategy Policies. Policy safeguards and supporting policies are in place to maintain and enhance quality of landscapes and townscapes.	N/A

B3: Predict and evaluate the effects of the policies and sites within the Neighbourhood Development Plan

To improve quality of surroundings	+	+	++	This policy specifies criteria relating to the main site allocation in the plan. It will only lead to development in line with Core Strategy Policies. It will only lead to development in line with Core Strategy Policies. Policy safeguards and supporting policies are in place.	N/A
To conserve and where appropriate enhance the historic environment and cultural heritage	+	+	++	This policy specifies criteria relating to the main site allocation in the plan. It will only lead to development in line with Core Strategy Policies. It will only lead to development in line with Core Strategy Policies. Policy safeguards and supporting policies are in place to avoid or mitigate effect on the historic environment or cultural heritage.	N/A
To improve air quality	?	?	?	This policy specifies criteria relating to the main site allocation in the plan. It will only lead to development in line with Core Strategy Policies. It will only lead to development in line with Core Strategy Policies	N/A
To reduce the effect of traffic on the	0	0	0	This policy specifies criteria relating to the main site allocation in the plan. It will only lead to	N/A

B3: Predict and evaluate the effects of the policies and sites within the Neighbourhood Development Plan

environment				development in line with Core	
environment				Strategy Policies	
				Strategy i sholes	
To reduce contributions		+		This policy specifies criteria relating	N/A
to climate change	Т	Т	T	to the main site allocation in the	
				plan. It will only lead to	
				development in line with Core	
				Strategy Policies and OPG polices	
				that relate to sustainable	
				development.	
To reduce vulnerability		+	_1_	This policy specifies criteria relating	N/A
to climate change	Т	T	T	to the main site allocation in the	
				plan. It will only lead to	
				development in line with Core	
				Strategy Policies SS7 and OPG	
				polices that relate to sustainable	
				development.	
To improve water	?	2	+	This policy specifies criteria relating	It is uncertain if new
quality	•	=	•	to the main site allocation in the	development will
				plan. It will only lead to	improve water quality.
				development in line with Core	Supporting policies and
				Strategy Policies and OPG polices	guidance at planning
				that relate to sustainable	stage should address
				development.	this. Policy safeguards
					within the NDP and
					Core Strategy will help
					to alleviate impact
					caused from new
					development. Policies LD1, LD2, SS6, SS7
					and SD3 cover these
					and 3D3 Cover these

B3: Predict and evaluate the effects of the policies and sites within the Neighbourhood Development Plan

					and will help to mitigate any uncertain impacts.
To provide for sustainable sources of water supply	+	+	+	This policy specifies criteria relating to the main site allocation in the plan. It will only lead to development in line with Core Strategy Policies and OPG polices that relate to sustainable development. Certainty can be provided at planning application stage.	New development has the opportunity to plan for sustainable water resources and this should be considered. Policy safeguards within the NDP and Core Strategy will help to alleviate impact caused from new development. Policies SD3, SS6 cover these and will help to mitigate any uncertain impacts.
To avoid, reduce and manage flood risk	0	0	0	There is no flooding issue in the parish but any policy would only see to enhance surroundings with sustainable development in line with policy RA2 and RA3 and proportional growth within the Core Strategy.	N/A
To conserve soil resources and quality	+	+	+	This policy specifies criteria relating to the main site allocation in the plan. It will only lead to development in line with Core Strategy Policies.	N/A

B3: Predict and evaluate the effects of the policies and sites within the Neighbourhood Development Plan

To minimise the production of waste To improve health of the population							
To reduce crime and nuisance							
To conserve natural and manmade resources	+	+	+	This policy specifies criteria relating to the main site allocation in the plan. It will only lead to development in line with Core Strategy Policies.	N/A		
Overall commentary and any cumulative effects	targets. Thei change at this and be deper regard to env	This policy specifies criteria relating to the main site allocation in the plan in line with proportional growth targets. There environmental factors could be noted as an unknown cumulative effect or one that is unlikely to change at this point in time, however these would be likely to be addressed at a more detailed planning stage and be dependent on the type of development. The site will be supported by associated strategic policy LD4 in regard to environmental and heritage factors, SD3 in terms of sustainable water management and SS7 regarding climate change specifically in those impacts that are currently unknown.					

B3: Predict and evaluate the effects of the policies and sites within the Neighbourhood Development Plan

Policy OPG5 - Ocle Pychard

SEA Objective	Assessment of effect (consider cumulative effects, significance of the effect and magnitude of the effect in terms of the three time periods)			Summary Explanation	Enhancement and mitigation opportunities
	Short term (1 – 5 years)	Medium term (6 – 10 years)	Long term (11 years +)		
To maintain and enhance nature conservation (biodiversity, flora and fauna)	+	+	+	This policy summarises specification for development in Ocle Pychard. It will only lead to development in line with Core Strategy Policies. Policy safeguards are in place in avoid or mitigate effects on nature conservation.	N/A
To maintain and enhance the quality of landscapes and townscapes	+	+	++	This policy summarises specification for development in Ocle Pychard. It will only lead to development in line with Core Strategy Policies. Policies are in place to maintain and enhance quality of landscapes and townscapes.	N/A
To improve quality of surroundings	+	++	++	This policy specifies the type of housing that should be provided through development. It will only	N/A

B3: Predict and evaluate the effects of the policies and sites within the Neighbourhood Development Plan

				lead to development in line with Core Strategy Policies	
To conserve and where appropriate enhance the historic environment and cultural heritage	+	+	++	This policy summarises specification for development in Ocle Pychard. It will only lead to development in line with Core Strategy Policies. Policies are in place to maintain and enhance quality of landscapes and townscapes.	N/A
To improve air quality	?	?	?	The policy has an uncertain impact on the baseline objectives, this can be clarified when further details are known.	N/A
To reduce the effect of traffic on the environment	+	?	?	This policy will only lead to development in line with Core Strategy Policies. Policy safeguards exist in the Core Strategy.	The long term effect of traffic on the environment is unknown as there is no guidance as to the location or density of housing in the long term. More detail will be available at planning stage.
To reduce contributions to climate change	+	?	?	This policy will only lead to development in line with Core Strategy Policies. Policy safeguards exist in the Core Strategy.	The long term effect environment is unknown as there is no guidance as to the location or density of housing in the long term. More detail

B3: Predict and evaluate the effects of the policies and sites within the Neighbourhood Development Plan

					will be available at planning stage and can be clarified when further details are known.
To reduce vulnerability to climate change	+	?	?	This Policy is not over and above the Core Strategy and will have an overall uncertain impact towards the baseline data.	It is uncertain if new development will include design measure to address vulnerability to climate change; it also depends on location and type of development. Supporting policies and guidance at planning stage should address this.
To improve water quality	?	?	?	This Policy will have an uncertain impact towards the baseline data. Policy safeguards are in place in other OPG policies but additional certainty can be provided at planning application stage.	It is uncertain if new development will improve water quality. Supporting policies SD3 and guidance at planning stage should address this.
To provide for sustainable sources of water supply	?	?	?	This Policy will have an uncertain impact towards the baseline data. Certainty can be provided at planning application stage.	New development has the opportunity to plan for sustainable water resources and this should be considered.
To avoid, reduce and	0	0	0	There is no flooding issue in the parish but any policy would only	N/A

B3: Predict and evaluate the effects of the policies and sites within the Neighbourhood Development Plan

manage flood risk				see to enhance surroundings with sustainable development in line with policy RA2 and RA3 and		
				proportional growth within the Core		
				Strategy.		
To conserve soil resources and quality	+	+	+	This policy summarises specification for development in Ocle Pychard. It will only lead to development in line with Core Strategy Policies. Policy safeguards are in place in avoid or mitigate effects on nature conservation.	N/A	
To minimise the						
production of waste						
To improve health of						
the population						
To reduce crime and nuisance						
To conserve natural and manmade resources	+	+	+	This policy summarises specification for development in Ocle Pychard. It will only lead to	N/A	
				development in line with Core Strategy Policies. Policy safeguards		
				are in place in avoid or mitigate effects on nature conservation.		
Overall commentary	This policy summarises specification for development in Ocle Pychard. It will only lead to development in line					
and any cumulative	with Core Strategy Policies. Policies are in place to maintain and enhance quality of landscapes and					

B3: Predict and evaluate the effects of the policies and sites within the Neighbourhood Development Plan

effects	townscapes. There are some uncertain environmental factors, however these would be likely to be addressed
	at a more detailed planning stage and be dependent on the type of development. Each tenure, size and type of
	housing will be supported by associated policies in regard to environmental and heritage factors.

B3: Predict and evaluate the effects of the policies and sites within the Neighbourhood Development Plan

Policy OPG6 - Ullingswick

SEA Objective	Assessment of effect (consider cumulative effects, significance of the effect and magnitude of the effect in terms of the three time periods)			Summary Explanation	Enhancement and mitigation opportunities
	Short term (1 – 5 years)	Medium term (6 – 10 years)	Long term (11 years +)		
To maintain and enhance nature conservation (biodiversity, flora and fauna)	+	+	+	This policy summarises specification for development in Ullingswick. It will only lead to development in line with Core Strategy Policies. Policy safeguards are in place in avoid or mitigate effects on nature conservation.	N/A
To maintain and enhance the quality of landscapes and townscapes	+	+	++	This policy summarises specification for development in Ullingswick. It will only lead to development in line with Core Strategy Policies. Policies are in place to maintain and enhance quality of landscapes and townscapes.	N/A
To improve quality of surroundings	+	++	++	This policy specifies the type of housing that should be provided through development. It will only	N/A

B3: Predict and evaluate the effects of the policies and sites within the Neighbourhood Development Plan

				lead to development in line with Core Strategy Policies	
To conserve and where appropriate enhance the historic environment and cultural heritage	+	+	++	This policy summarises specification for development in Ullingswick. It will only lead to development in line with Core Strategy Policies. Policies are in place to maintain and enhance quality of landscapes and townscapes.	N/A
To improve air quality	?	?	?	The policy has an uncertain impact on the baseline objectives, this can be clarified when further details are known.	N/A
To reduce the effect of traffic on the environment	+	?	?	This policy will only lead to development in line with Core Strategy Policies. Policy safeguards exist in the Core Strategy.	The long term effect of traffic on the environment is unknown as there is no guidance as to the location or density of housing in the long term. More detail will be available at planning stage.
To reduce contributions to climate change	+	?	?	This policy will only lead to development in line with Core Strategy Policies. Policy safeguards exist in the Core Strategy.	The long term effect environment is unknown as there is no guidance as to the location or density of housing in the long term. More detail

B3: Predict and evaluate the effects of the policies and sites within the Neighbourhood Development Plan

					will be available at planning stage and can be clarified when further details are known.
To reduce vulnerability to climate change	+	?	?	This Policy is not over and above the Core Strategy and will have an overall uncertain impact towards the baseline data.	It is uncertain if new development will include design measure to address vulnerability to climate change; it also depends on location and type of development. Supporting policies and guidance at planning stage should address this.
To improve water quality	?	?	?	This Policy will have an uncertain impact towards the baseline data. Policy safeguards are in place in other OPG policies but additional certainty can be provided at planning application stage.	It is uncertain if new development will improve water quality. Supporting policies SD3 and guidance at planning stage should address this.
To provide for sustainable sources of water supply	?	?	?	This Policy will have an uncertain impact towards the baseline data. Certainty can be provided at planning application stage.	New development has the opportunity to plan for sustainable water resources and this should be considered.
To avoid, reduce and	0	0	0	There is no flooding issue in the parish but any policy would only	N/A

B3: Predict and evaluate the effects of the policies and sites within the Neighbourhood Development Plan

manage flood risk				see to enhance surroundings with sustainable development in line with policy RA2 and RA3 and proportional growth within the Core Strategy.	
To conserve soil resources and quality	+	+	+	This policy summarises specification for development in Ullingswick. It will only lead to development in line with Core Strategy Policies. Policy safeguards are in place in avoid or mitigate effects on nature conservation.	N/A
To minimise the production of waste					
To improve health of the population					
To reduce crime and nuisance					
To conserve natural and manmade resources	+	+	+	This policy summarises specification for development in Ullingswick. It will only lead to development in line with Core Strategy Policies. Policy safeguards are in place in avoid or mitigate effects on nature conservation.	N/A
Overall commentary and any cumulative	This policy summarises specification for development in Ullingswick. It will only lead to development in line with Core Strategy Policies. Policies are in place to maintain and enhance quality of landscapes and				

B3: Predict and evaluate the effects of the policies and sites within the Neighbourhood Development Plan

effects	townscapes. There are some uncertain environmental factors, however these would be likely to be addressed
	at a more detailed planning stage and be dependent on the type of development. Each tenure, size and type of
	housing will be supported by associated policies in regard to environmental and heritage factors.

B3: Predict and evaluate the effects of the policies and sites within the Neighbourhood Development Plan

Policy OPG7 – Economic development in Ocle Pychard Group

SEA Objective	Assessment of effect (consider cumulative effects, significance of the effect and magnitude of the effect in terms of the three time periods) Short Medium Long term			Summary Explanation	Enhancement and mitigation opportunities
	Short term (1 – 5 years)	term (6 – 10 years)	Long term (11 years +)		
To maintain and enhance nature conservation (biodiversity, flora and fauna)	+	+	++	This Policy is not over and above the Core Strategy and will have a positive impact towards the SEA baseline data.	Regard is taken to the environmental factors in this policy but more detail will be available at planning stage and can be clarified when further details are known.
To maintain and enhance the quality of landscapes and townscapes	+	+	+	This Policy is not over and above the Core Strategy and will have a positive impact towards the SEA baseline data.	Regard is taken to the scale of economic development factors in this policy but more detail will be available at planning stage and can be clarified when further details are known.
To improve quality of surroundings	+	+	++	This Policy is not over and above the Core Strategy and will have a positive impact towards the SEA	N/A

B3: Predict and evaluate the effects of the policies and sites within the Neighbourhood Development Plan

				baseline data.	
To conserve and where appropriate enhance the historic environment and cultural heritage	+	+	++	This Policy is not over and above the Core Strategy and will have a positive impact towards the SEA baseline data.	N/A
To improve air quality	0	+	This Policy is not over and above the Core Strategy and will have a positive impact towards the SEA baseline data, re-use of existing rural buildings and diversification of rural enterprises may work towards reducing the need to travel and in time improve air quality.		N/A
To reduce the effect of traffic on the environment	0	+	+	This Policy is not over and above the Core Strategy and will have a positive impact towards the SEA baseline data, re-use of existing rural buildings and diversification of rural enterprises may work towards reducing the need to travel.	N/A
To reduce contributions to climate change	0	0	0	This Policy is not over and above the Core Strategy, impact towards the SEA baseline data could be noted as neutral.	More detail will be available at planning stage and can be clarified when further details are known.

B3: Predict and evaluate the effects of the policies and sites within the Neighbourhood Development Plan

To reduce vulnerability to climate change	0	0	0	This Policy is not over and above the Core Strategy and will have a positive impact towards the SEA baseline data.	More detail will be available at planning stage and can be clarified when further details are known.
To improve water quality	0	0	0	This Policy is not over and above the Core Strategy and will have a positive impact towards the SEA baseline data.	More detail will be available at planning stage and can be clarified when further details are known.
To provide for sustainable sources of water supply	0	0	0	This Policy is not over and above the Core Strategy and will have a positive impact towards the SEA baseline data.	More detail will be available at planning stage and can be clarified when further details are known.
To avoid, reduce and manage flood risk	0	0	0	N/A	N/A
To conserve soil resources and quality	+	+	++	This Policy is not over and above the Core Strategy and will have a positive impact towards the SEA baseline data.	N/A
To minimise the production of waste					
To improve health of the population					

B3: Predict and evaluate the effects of the policies and sites within the Neighbourhood Development Plan

To reduce crime and nuisance							
To conserve natural and manmade resources	+	+	++	This Policy is not over and above the Core Strategy and will have a positive impact towards the SEA baseline data.	N/A		
Overall commentary and any cumulative effects	This Policy is not over and above the Core Strategy and will have an overall positive impact towards the SEA baseline data. The re-use of existing rural buildings and diversification of rural enterprises may work towards reducing the need to travel and in time improve air quality, reducing traffic as well as improving the existing surroundings in line, most concurrently with Core strategy policies SS1, SS6, RA4, RA5, RA6, MT1, E1,LD1, LD4 among other relevant policies.						

B3: Predict and evaluate the effects of the policies and sites within the Neighbourhood Development Plan

Policy OPG8 – Communications and broadband

SEA Objective	Assessment of effect (consider cumulative effects, significance of the effect and magnitude of the effect in terms of the three time periods)			Summary Explanation	Enhancement and mitigation opportunities
	Short term (1 – 5 years)	Medium term (6 – 10 years)	Long term (11 years +)		
To maintain and enhance nature conservation (biodiversity, flora and fauna)	0	0	0	This Policy is not over and above the Core Strategy and will have a positive impact towards the SEA baseline data.	More detail will be available at planning stage and can be clarified when further details are known, other OPG policies support environmental issues but this should have minimal impact overall.
To maintain and enhance the quality of landscapes and townscapes	+	+	+	This Policy is not over and above the Core Strategy and will have a positive impact towards the SEA baseline data.	N/A
To improve quality of surroundings	+	+	+	This Policy is not over and above the Core Strategy and will have a positive impact towards the SEA baseline data.	N/A

B3: Predict and evaluate the effects of the policies and sites within the Neighbourhood Development Plan

To conserve and where appropriate enhance the historic environment and cultural heritage	+	+ +		This Policy is not over and above the Core Strategy and will have a positive impact towards the SEA baseline data as there will be limited impact on the physical environment.	N/A
To improve air quality	+	+	This Policy is not over and above the Core Strategy and will have a positive impact towards the SEA baseline data.		N/A
To reduce the effect of traffic on the environment	+	+	+	This Policy is not over and above the Core Strategy and will have a positive impact towards the SEA baseline data. Over time the improvement of communications infrastructure will mean that home working is possible, reducing the amount of commuter traffic.	N/A
To reduce contributions to climate change	0	+	+	This Policy is not over and above the Core Strategy and will have a positive impact towards the SEA baseline data.	N/A
To reduce vulnerability to climate change	X	X	X	N/A	N/A
To improve water quality	X	X	X	N/A	N/A

B3: Predict and evaluate the effects of the policies and sites within the Neighbourhood Development Plan

To provide for sustainable sources of water supply	x	X	X	N/A	N/A
To avoid, reduce and manage flood risk	x	X	x	N/A	N/A
To conserve soil resources and quality	x	X	X	N/A	N/A
To minimise the production of waste					
To improve health of the population					
To reduce crime and nuisance					
To conserve natural and manmade resources	x	X	x	N/A	N/A
Overall commentary and any cumulative effects	data. Over tir	ne the improven	nent of commu	nications infrastructure wi	ositive impact towards the SEA baseline Il mean that home working is possible, d impact on the physical environment.

B3: Predict and evaluate the effects of the policies and sites within the Neighbourhood Development Plan

Policy OPG9 - Renewable Energy

SEA Objective Assessment of effect (consider cumulative effects, significance of the effect and magnitude of the effect in terms of the three time periods)			Summary Explanation	Enhancement and mitigation opportunities	
	Short term (1 – 5 years)	Medium term (6 – 10 years)	Long term (11 years +)		
To maintain and enhance nature conservation (biodiversity, flora and fauna)	++	++	++	This Policy is not over and above the Core Strategy and will have a positive impact towards the SEA baseline data. Cumulative impacts on the environment will be mitigated directly by the policy.	N/A
To maintain and enhance the quality of landscapes and townscapes	+	+	+	This Policy is not over and above the Core Strategy and will have a positive impact towards the SEA baseline data.	More detail will be available at planning stage and can be clarified when further details are known.
To improve quality of surroundings	+	+	+	This Policy is not over and above the Core Strategy and will have a positive impact towards the SEA baseline data.	More detail will be available at planning stage and can be clarified when further details are known.

B3: Predict and evaluate the effects of the policies and sites within the Neighbourhood Development Plan

To conserve and where appropriate enhance the historic environment and cultural heritage	+	+	+	This Policy is not over and above the Core Strategy and will have a positive impact towards the SEA baseline data. Cumulative impacts on the historic and cultural heritage will be mitigated directly by the policy itself.	More detail will be available at planning stage and can be clarified when further details are known.
To improve air quality	+	+	+	This Policy is not over and above the Core Strategy and will have a positive impact towards the SEA baseline data.	N/A
To reduce the effect of traffic on the environment	+	++	++	This Policy is not over and above the Core Strategy and will have a positive impact towards the SEA baseline data. Cumulative impacts of traffic impacts are mitigated directly by the policy itself.	N/A
To reduce contributions to climate change	+	++	++	This Policy is not over and above the Core Strategy and will have a positive impact towards the SEA baseline data. Cumulative impacts on will be mitigated directly by the policy itself.	N/A
To reduce vulnerability to climate change	+	++	++	This Policy is not over and above the Core Strategy and will have a positive impact towards the SEA baseline data. Cumulative impacts will be mitigated directly by the policy itself.	N/A

B3: Predict and evaluate the effects of the policies and sites within the Neighbourhood Development Plan

To improve water quality	+	+	+	This Policy is not over and above the Core Strategy and will have a positive impact towards the SEA baseline data.	N/A
To provide for sustainable sources of water supply	+	+	+	This Policy is not over and above the Core Strategy and will have a positive impact towards the SEA baseline data. Cumulative impacts will be mitigated directly by the policy itself.	N/A
To avoid, reduce and manage flood risk	X	X	X	N/A	N/A
To conserve soil resources and quality	+	+	+	This Policy is not over and above the Core Strategy and will have a positive impact towards the SEA baseline data.	N/A
To minimise the production of waste					
To improve health of the population					
To reduce crime and nuisance					
To conserve natural and manmade resources	++	++	++	This Policy is not over and above the Core Strategy and will have a positive impact towards the SEA baseline data.	N/A

B3: Predict and evaluate the effects of the policies and sites within the Neighbourhood Development Plan

Overall commentary	This Policy is not over and above the Core Strategy and will have a positive impact towards the SEA baseline
and any cumulative	data. Cumulative impacts will be mitigated directly by the policy itself.
effects	

B3: Predict and evaluate the effects of the policies and sites within the Neighbourhood Development Plan

OPG 10 – Community Facilities

SEA Objective	cumulative effect and n	nt of effect (con effects, significal nagnitude of the three time perio	nce of the effect in	Summary Explanation	Enhancement and mitigation opportunities
	Short term (1 – 5 years)	Medium term (6 – 10 years)	Long term (11 years +)		
To maintain and enhance nature conservation (biodiversity, flora and fauna)	+	+	+	This Policy is not over and above the Core Strategy in terms of SEA objectives and would work towards ensuring that sustainability measures are included in new development. Policy safeguards are included within the supporting policy.	N/A
To maintain and enhance the quality of landscapes and townscapes	+	+	+	This Policy is not over and above the Core Strategy in terms of SEA objectives and would lead to the protection and enhancement of sustainable infrastructure, landscapes and townscapes. Policy safeguards are included within the policy to ensure landscape and townscape features are taken into consideration.	N/A

B3: Predict and evaluate the effects of the policies and sites within the Neighbourhood Development Plan

To improve quality of surroundings	+	+	++	This Policy is not over and above the Core Strategy in terms of SEA objectives and would lead to the protection and enhancement of sustainable infrastructure, landscapes and townscapes. Policy safeguards are included within the policy to ensure the improvement of the quality of surrounding features are taken into consideration.	N/A
To conserve and where appropriate enhance the historic environment and cultural heritage	+	+	+	This Policy is not over and above the Core Strategy in terms of SEA objectives. Policy safeguards are included within the policy to ensure that causes of possible cumulative impacts are taken into consideration.	N/A
To improve air quality	0	0	0	This Policy is not over and above the Core Strategy in terms of SEA objectives.	N/A
To reduce the effect of traffic on the environment	+	+	++	This Policy is not over and above the Core Strategy in terms of SEA objectives. By combining the location of facilities around the school this will lead to a reduction of overall traffic movements in the area.	N/A

B3: Predict and evaluate the effects of the policies and sites within the Neighbourhood Development Plan

To reduce contributions to climate change	+	+	+		N/A
To reduce vulnerability to climate change	0	0	0	This Policy is not over and above the Core Strategy, impact towards the SEA baseline data could be noted as neutral.	More detail will be available at planning stage and can be clarified when further details are known.
To improve water quality	0	0	0	This Policy is not over and above the Core Strategy and will have a positive impact towards the SEA baseline data.	More detail will be available at planning stage and can be clarified when further details are known.
To provide for sustainable sources of water supply	0	0	0	This Policy is not over and above the Core Strategy and will have a positive impact towards the SEA baseline data.	More detail will be available at planning stage and can be clarified when further details are known.
To avoid, reduce and manage flood risk	0	0	0	N/A	N/A
To conserve soil resources and quality	0	0	0	This Policy is not over and above the Core Strategy and will have a positive impact towards the SEA baseline data.	N/A
To minimise the production of waste					

B3: Predict and evaluate the effects of the policies and sites within the Neighbourhood Development Plan

To improve health of the population						
To reduce crime and nuisance						
To conserve natural and manmade resources	0	0	0	This Policy is not over and above the Core Strategy and will have a positive impact towards the SEA baseline data.	More detail will be available at planning stage and can be clarified when further details are known.	
Overall commentary and any cumulative effects	Overall this policy is not above and beyond the Core Strategy and will have a positive impact on the SEA baseline data. Community facilities could have an effect on the natural environment but this will be mitigated with supporting policy safeguards within the Core Strategy as well as those in the OPG NDP.					

B3: Predict and evaluate the effects of the policies and sites within the Neighbourhood Development Plan

Policy OPG11 – Natural Environment

SEA Objective	Assessment of effect (consider cumulative effects, significance of the effect and magnitude of the effect in terms of the three time periods)			Summary Explanation	Enhancement and mitigation opportunities
	Short term (1 – 5 years)	Medium term (6 – 10 years)	Long term (11 years +)		
To maintain and enhance nature conservation (biodiversity, flora and fauna)	++	++	++	This Policy is not over and above the Core Strategy and is in accordance with policies LD1, LD2 and LD3 and will have a positive impact towards the SEA baseline data.	N/A
To maintain and enhance the quality of landscapes and townscapes	++	++	++	This Policy is not over and above the Core Strategy and is in accordance with policies LD1, LD2 and LD3 and will have a positive impact towards the SEA baseline data.	N/A
To improve quality of surroundings	++	++	++	This Policy is not over and above the Core Strategy and is in accordance with policies LD1, LD2 and LD3 and will have a	N/A

B3: Predict and evaluate the effects of the policies and sites within the Neighbourhood Development Plan

To conserve and where appropriate enhance the historic environment and cultural heritage	++	++	++	positive impact towards the SEA baseline data. This Policy is not over and above the Core Strategy and is in accordance with policies LD1, LD2 and LD3 and will have a positive impact towards the SEA baseline data.	N/A
To improve air quality	+	+	+	This Policy is not over and above the Core Strategy and an overall positive impact towards the SEA baseline data.	N/A
To reduce the effect of traffic on the environment	?	?	?	This Policy is not over and above the Core Strategy however has an unknown and uncertain impact towards the SEA baseline data.	N/A
To reduce contributions to climate change	0	0	0	This Policy is not over and above the Core Strategy however and at this stage will have a neutral impact towards the SEA baseline data.	N/A
To reduce vulnerability to climate change	0	0	0	This Policy is not over and above the Core Strategy however and at this stage will have a neutral impact towards	N/A

B3: Predict and evaluate the effects of the policies and sites within the Neighbourhood Development Plan

				the SEA baseline data.	
To improve water quality	+	+	+	This Policy is not over and above the Core Strategy however has an unknown and uncertain impact towards the SEA baseline data.	N/A
To provide for sustainable sources of water supply	0	0	0	This Policy is not over and above the Core Strategy however and at this stage will have a neutral impact towards the SEA baseline data.	N/A
To avoid, reduce and manage flood risk	+	+	+	This Policy is not over and above the Core Strategy and an overall positive impact towards the SEA baseline data	N/A
To conserve soil resources and quality	+	+	+	This Policy is not over and above the Core Strategy and an overall positive impact towards the SEA baseline data.	N/A
To minimise the production of waste					
To improve health of the population					
To reduce crime and nuisance					

B3: Predict and evaluate the effects of the policies and sites within the Neighbourhood Development Plan

To conserve natural and manmade resources	+	+	+	This Policy is not over and above the Core Strategy and an overall positive impact towards the SEA baseline data.	N/A		
Overall commentary and any cumulative effects	_	This Policy is not over and above the Core Strategy and is in accordance with policies LD1, LD2 and LD3 and will have a positive impact towards the SEA baseline data.					

B3: Predict and evaluate the effects of the policies and sites within the Neighbourhood Development Plan

Policy OPG12 – Historic Environment

SEA Objective	Assessment of effect (consider cumulative effects, significance of the effect and magnitude of the effect in terms of the three time periods)			Summary Explanation	Enhancement and mitigation opportunities
	Short term (1 – 5 years)	Medium term (6 – 10 years)	Long term (11 years +)		
To maintain and enhance nature conservation (biodiversity, flora and fauna)	+	+	+	This Policy is not over and above the Core Strategy and is in accordance with policy LD4 and will have a positive impact towards the SEA baseline data.	N/A
To maintain and enhance the quality of landscapes and townscapes	++	++	++	This Policy is not over and above the Core Strategy and is in accordance with policy LD4 and will have a positive impact towards the SEA baseline data.	N/A
To improve quality of surroundings	++	++	++	This Policy is not over and above the Core Strategy and is in accordance with policy LD4 and will have a positive impact towards the SEA baseline data.	N/A

B3: Predict and evaluate the effects of the policies and sites within the Neighbourhood Development Plan

To conserve and where appropriate enhance the historic environment and cultural heritage	++	++	++	This Policy is not over and above the Core Strategy and is in accordance with policies LD1, LD2 and LD3 and will have a positive impact towards the SEA baseline data.	N/A
To improve air quality	+	+	+	This Policy is not over and above the Core Strategy and an overall positive impact towards the SEA baseline data.	N/A
To reduce the effect of traffic on the environment	?	?	?	This Policy is not over and above the Core Strategy however has an unknown and uncertain impact towards the SEA baseline data.	N/A
To reduce contributions to climate change	0	0	0	This Policy is not over and above the Core Strategy however and at this stage will have a neutral impact towards the SEA baseline data.	N/A
To reduce vulnerability to climate change	0	0	0	This Policy is not over and above the Core Strategy however and at this stage will have a neutral impact towards the SEA baseline data.	N/A

B3: Predict and evaluate the effects of the policies and sites within the Neighbourhood Development Plan

To improve water quality	+	+	+	This Policy is not over and above the Core Strategy however has an unknown and uncertain impact towards the SEA baseline data.	N/A
To provide for sustainable sources of water supply	+	+	+	This Policy is not over and above the Core Strategy however has an unknown and uncertain impact towards the SEA baseline data.	N/A
To avoid, reduce and manage flood risk	+	+	+	This Policy is not over and above the Core Strategy and an overall positive impact towards the SEA baseline data.	N/A
To conserve soil resources and quality	+	+	+	This Policy is not over and above the Core Strategy and an overall positive impact towards the SEA baseline data.	N/A
To minimise the production of waste					
To improve health of the population					
To reduce crime and nuisance					

B3: Predict and evaluate the effects of the policies and sites within the Neighbourhood Development Plan

To conserve natural and manmade	+	+	+	This Policy is not over and above the Core Strategy and an	N/A
resources				overall positive impact towards the SEA baseline data.	
Overall commentary and any cumulative effects		s not over and a tive impact towa		Strategy and is in accordance with aseline data.	policy LD4 and will

B3: Predict and evaluate the effects of the policies and sites within the Neighbourhood Development Plan

Policy OPG13 - Design and Access

SEA Objective	cumulative of effect and m	nt of effect (con effects, significal nagnitude of the three time perio	nce of the effect in	Summary Explanation	N/A
	Short term (1 – 5 years)	Medium term (6 – 10 years)	Long term (11 years +)		
To maintain and enhance nature conservation (biodiversity, flora and fauna)	+ ++		++	This policy is not over and above the Core Strategy and aims to guide development design by taking into consideration impacts on the baseline and will have a positive cumulative effect.	N/A
To maintain and enhance the quality of landscapes and townscapes	++	++ ++		This policy is not over and above the Core Strategy and aims to guide development design by taking into consideration impacts on the baseline and will have a positive cumulative effect.	N/A
To improve quality of surroundings	+	++	++	This policy is not over and above the Core Strategy and aims to guide development design by taking into consideration impacts on the baseline and will have a	N/A

B3: Predict and evaluate the effects of the policies and sites within the Neighbourhood Development Plan

				positive cumulative effect.	
To conserve and where appropriate enhance the historic environment and cultural heritage	++	++	++	This policy is not over and above the Core Strategy and aims to guide development design by taking into consideration impacts on the baseline and will have a positive cumulative effect.	N/A
To improve air quality	+	+	+	This policy is not over and above the Core Strategy and aims to guide development design by taking into consideration impacts on the baseline and will have a positive cumulative effect.	N/A
To reduce the effect of traffic on the environment	+	+	This policy is not over and above the Core Strategy and aims to guide development design by taking into consideration impacts the baseline and will have a positive cumulative effect.		N/A
To reduce contributions to climate change	+	+	+	This policy is not over and above the Core Strategy and aims to guide development design by taking into consideration impacts on the baseline and will have a positive cumulative effect.	N/A
To reduce vulnerability to climate change	+	+	+	This policy is not over and above the Core Strategy and aims to guide development design by taking into consideration impacts on	N/A

B3: Predict and evaluate the effects of the policies and sites within the Neighbourhood Development Plan

				the baseline and will have a positive cumulative effect.	
To improve water quality	+	+	++	This policy is not over and above the Core Strategy and aims to guide development design by taking into consideration impacts on the baseline and will have a positive cumulative effect.	N/A
To provide for sustainable sources of water supply	+	+	+	This policy is not over and above the Core Strategy and aims to guide development design by taking into consideration impacts on the baseline and will have a positive cumulative effect.	N/A
To avoid, reduce and manage flood risk	X	X	X	N/A	N/A
To conserve soil resources and quality	+	+	+	This policy is not over and above the Core Strategy and aims to guide development design by taking into consideration impacts on the baseline and will have a positive cumulative effect.	N/A
To minimise the production of waste					
To improve health of the population					

B3: Predict and evaluate the effects of the policies and sites within the Neighbourhood Development Plan

To reduce crime and nuisance					
To conserve natural and manmade resources	+	+	+	This policy is not over and above the Core Strategy and aims to guide development design by taking into consideration impacts on the baseline and will have a positive cumulative effect.	N/A
Overall commentary and any cumulative effects				itegy and aims to guide development d have a positive cumulative effect.	esign by taking into

Key:

+ + Move	+ Move towards	Move away	- Move away	0 Neutral	? Uncertain	X No
towards	marginally	Significantly	marginally			relationship
significantly						

SEA Objective	1. To	2. To	3. To	4. To	5. To	6. To	7. To reduce	8. To reduce	9. To	10. To	11. To	12. To	13. To	14. To	15. To	16. To
Objective /	maintain and enhance nature conservation (biodiversity, flora and fauna)	maintain and enhance the quality of landscapes and townscapes	improve quality of surroundings	conserve and where appropriate enhance the historic environment and culture heritage	improve air quality	reduce the effect of traffic on the environment	contributions to climate change	vulnerability to climate change	improve water quality	provide for sustainable sources of water supply	avoid, reduce and manage flood risk	conserve soil resources and quality	minimise the production of waste	improve health of the population	reduce crime and nuisance	conserve natural and manmade resources
Objectives for Housing:	+	++	++	+	?	+	?	?	?	?	+	+	X	+	+	?
The Neighbourhood Development Plan will ensure that new housing contributes to thriving communities by: -Identifying land for new housing and demonstrating delivery to meet the requirements of the Local Plan Core Strategy.																
-Defining the extent of the settlements of Burly Gate, Ocle Pychard and Ullingswick.																
- Requiring new housing to provide a mix of size and type of properties to meet community needs.																

Objectives for																
economic and	+	++	++	+	+	?	+	+	?	?	?	+	X	+	X	+
social						•			•	-	•				-	
development:																
development.																
The																
Neighbourhood																
Development																
Plan will guide																
economic and																
social																
development by:																
development by.																
-Supporting rural																
diversification and																
other forms of																
economic																
development																
which are																
appropriate to																
their location and																
setting.																
Journal of the state of the sta																
-Working to																
improve electronic																
communications																
- Supporting																
renewable																
energy,																
particularly																
community-led																
proposals.																
Cupporting the																
- Supporting the retention of																
existing																
community																
facilities and new																
provision.																
provision.																
- Identifying																
Community																
Actions in respect																
of matters outside																
of the formal																
scope of the																
Neighbourhood																
Development																
Plan.																

Objectives for the					_	_	_	_								_
environment:	++	++	++	++	+	+	+	+	?	?	?	?	X	X	X	+
									_	_	_	_	-			
The																
Neighbourhood																
Development																
Plan will ensure																
that the local																
environment is																
protected and																
enhanced by:																
cilianoca by.																
-Providing for the																
protection,																
conservation and																
enhancement of																
the natural and																
historic																
environments in																
accordance with																
Local Plan Core																
Strategy policies.																
- Ensuring that																
new development																
is in keeping with																
its surroundings																
and appropriately																
designed and																
accessed.																
accesseu.																
- Supporting																
modern design																
approaches that																
make a positive																
contribution to																
local character																
and																
distinctiveness.																
OPG1	++	++	++	++	?	+	0	0	?	?	?	+				+
Sustainable	T T		TT		.		U	U				T				_
Development																
OPG2																
Development Development	+	++	++	+	?	?	?	?	?	?	?	?				+
needs and						_		_	_	_		•				
requirement																

OPG3 Burley Gate	+	++	++	++	?	?	?	?	?	?	?	?		+
OPG4 Land East of the Telephone Exchange, Burley Gate	+	++	++	++	?	+	?	?	?	+	X	+		+
OPG5 Ocle Pychard	+	++	++	++	?	?	?	?	?	?	?	?		+
OPG 6 Ullingswick	+	++	++	++	?	?	?	?	?	?	?	?		+
OPG7 Economic development in Ocle Pychard	+	+	++	+	+	+	0	0	?	?	?	+		+
OPG8 Communications and broadband	X	+	+	+	x	+	+	?	x	?	x	+		+
OPG9 Renewable energy	++	++	++	++	+	++	+	+	+	+	?	+		+
OPG10 Community facilities	0	++	++	+	+	++	+	+	X	X	x	+		+
OPG11 Natural environment	++	+	+	++	+	X	0	+	0	0	+	++		++
OPG12 Historic environment	0	++	++	++	+	X	+	+	+	?	?	++		++
OPG13 Design and access	++	++	++	++	++	+	+	+	+	+	?	+		++

OPG4: Land East of the Telephone Exchange, Burley Gate	+	++	++	+	?	0	?	?	?	?	?	+		+
Possible rural area opportunities (assorted)	?	?	?	?	?	?	?	?	?	?	?	?		?
Possible small sites at Upper Town Ullingswick	?	?	?	?	?	?	?	?	?	?	?	?		?
Summary of effects of whole plan on each SEA Objective	+	+	+	+	+	+	+	?	?	?	?	+		+
Cumulative effects of whole plan (1 + 2 + 3)														
Commentary for significant cumulative effects	this may red	verall the plan is positive and would have a positive impact upon the SEA baseline data. Key recommendations would be to ensure that the environmental mitigation impacts are clear and robust, is may require some enhancement of existing policies in regard to air quality and water resources. However the plan as a whole is robust and meets key targets, the unknown areas require further tail such as location, scale and size of development, therefore are likely to be determined at planning application/ proposal stage. No significant cumulative effects have been identified.												

Appendix 5

Appendix 5 – Ocle Pychard Group Parish (Reg 14)

Options Considered

September 2017

Option 1- Do nothing and NDP and let HC use the Core Strategy and Allocations Plan. The Group PC carefully considered whether or not to undertake a NDP, or rely instead on the LPCS and the RASA DPD. Having taken advice, it was resolved in February 2016 to undertake a NDP.

Option 2- Use a criteria based plan only This option was not pursued because of the scale of the minimum housing requirement, the nature of the three LPCS settlements within the N. Area and the policy requirements of the LPCS, notably the need to clearly define the extent of the RA2 settlements. A windfall/criteria based approach would not suffice to demonstrate that the housing requirement could be met.

Option 3-Allocate sites This option was considered in order to address the LPCS housing requirement. To this end, a call for sites was held in spring 2017 and a Housing Site Assessment (HSA) prepared which confirmed the need to select this option and allocate sites if the requirement was to be met.

On this basis, three options for site release at Burley Gate were set out in the HSA. These were then refined in public consultation. The Revised Housing Option (RHO), document previously supplied, explains the process and sets out the basis of the approach which now appears in the draft Plan.

Option 4- Define settlement boundaries This option was considered in conjunction with an option 3 approach order to meet LPCS policy requirements and having regard to the nature of the named settlements.

Draft boundaries were set out in the HSA and confirmed in the RHO.

Option 5- Define settlement boundaries and allocate sites This is a combination of 3 and 4 above. As explained, this approach forms the basis of the Plan's approach to housing delivery.

Appendix 6

Template C2: SEA Quality Assurance Checklist

Parish Council Name: Ocle Pychard Group

Neighbourhood Development Plan Name: Ocle Pychard Group Neighbourhood

Plan

Date completed: March 2018

Objectives and context	Where are the points covered in Neighbourhood Development Plan SEA (insert chapter, section, page references, as necessary)
The Neighbourhood Development Plan's purpose and objectives are made clear.	Chapter 1.6 – 1.10
• The Neighbourhood Area's environmental issues and constraints, including acknowledgement of those in the Local Plan (Core Strategy) SA, where relevant, and local environmental	Chapter 2 methodology, chapter 3 and tables A2 and A3
protection objectives, are considered in developing objectives and targets.	Chapter 3 paragraph 3.5 and 3.7
 SEA objectives are clearly set out and linked to indicators and targets where appropriate. 	
• Links with other locally related plans, programmes and policies are identified, explained and acknowledgement for those set out in the SA of the Local Plan (Core Strategy) is given, where relevant.	Chapter 3, paragraph 3.1
Conflicts that exist between SEA objectives; between SEA and Neighbourhood Development Plan objectives; and between SEA objectives and other local plan objectives are identified and described.	Chapter 3
Scoping	
Statutory Consultees_are consulted in appropriate ways and at appropriate times on the content and scope of the Environmental Report.	Chapter 2, paragraphs 2.6-2.9
The assessment focuses on significant issues.	Chapter 2 and chapter 4

Technical, procedural and other difficulties encountered are discussed; assumptions and uncertainties are made explicit.	Chapter 2
Reasons are given for eliminating issues from further consideration.	Chapter 2, chapter 4 and chapter 5
Alternatives	
Realistic alternatives are considered for key issues, and the reasons for choosing them are documented.	Chapter 4 and chapter 5
Alternatives include 'do minimum' and/or 'business as usual' scenarios wherever relevant.	Paragraph 5.4
The environmental effects (both adverse and beneficial) of each alternative are identified and compared.	Chapter 5
 Inconsistencies between the alternatives and other relevant local plans, programmes or policies are identified and explained. 	Chapter 5
Reasons are given for selection or elimination of alternatives.	Chapter 5
Baseline information	
• Relevant aspects of the current state of the local, neighbourhood area environment and their likely evolution without the Neighbourhood Development Plan are described. Acknowledgement to the information in the SA of the Local Plan (Core Strategy) is given, where relevant.	Chapter 1, Chapter 3
• Environmental characteristics of the local, neighbourhood area, likely to be significantly affected are described, including areas wider than the physical boundary of the designated neighbourhood area, where it is likely to be affected by the Neighbourhood Development Plan.	Initial screening report and Chapter 1
Difficulties such as deficiencies in information or methods are explained.	Chapter 2

Prediction and evaluation of likely	
significant environmental effects	
• Effects identified include the types listed in the Directive (biodiversity, population, human health, fauna, flora, soil, water, air, climate factors, material assets, cultural heritage and landscape), as	Tables A2, A3 and A4
relevant; and other local likely environmental effects are also covered, as appropriate.	
Both positive and negative effects are considered, and the duration of effects (short, medium or long-term) is addressed.	Tables B2 and B3
Likely as an damy symmetric (annuing	Table B4
 Likely secondary, cumulative (growing in quantity and strength) and synergistic (acting together) effects are identified, where practicable. 	
Inter-relationships between effects are considered, where practicable.	Chapter 5, chapter 6
The prediction and evaluation of effects makes use of relevant accepted standards, regulations, and thresholds (i.e. data gathered for the evidence	Chapter 5, chapter 6
base).	Chapter 2
Methods used to evaluate the effects are described.	·
Mitigation measures	
Measures envisaged to prevent, reduce and offset any significant adverse effects of implementing the Neighbourhood Development Plan are indicated.	Chapter 6, paragraph 6.6 – 6.9
Issues to be taken into account when determining planning applications or other projects, for example funding bids, are identified.	Chapter 6
The Environmental Report	
Is clear and concise in its layout and presentation.	-
Uses simple, clear language and avoids or explains technical terms.	
Uses maps and other illustrations,	

where appropriate.	Chapter 2
Explains the methodology used.	
Explains who was consulted and what methods of consultation were used.	Paragraph 2.6-2.9
Identifies sources of information, including expert judgement and matters of opinion.	Paragraph 2.8-2.9
Contains a non-technical summary covering the overall approach to the SEA, the objectives of the Neighbourhood Development Plan, the main options considered, and any changes to the Neighbourhood Development Plan resulting from the SEA.	Page 1 / Paragraph 1.8 / Chapter 6
Consultation	
The SEA is consulted on as an integral part of the plan-making process of the Neighbourhood Development Plan.	Paragraph 2.6-2.9
Consultation Bodies and the public likely to be affected by, or having an interest in, the Neighbourhood Development Plan are consulted in ways and at times, which give them an early and effective opportunity within appropriate time frames to express their opinions on the draft Neighbourhood Development Plan and Environmental Report.	Chapter 8
Decision-making and information on the decision	
The environmental report and the opinions of those consulted are taken into account in finalising and adopting the Neighbourhood Development Plan.	Chapter 8
An explanation is given of how they have been taken into account.	Following draft consultation
Reasons are given for choosing the Neighbourhood Development Plan as adopted, in the light of other reasonable alternatives considered.	Following draft consultation

Monitoring measures

 Measures proposed for monitoring the Neighbourhood Development Plan are clear, practicable and linked to the indicators and objectives used in the SEA.

Chapter 7

 Monitoring is used, where appropriate, during implementation of the Neighbourhood Development Plan to make good deficiencies in baseline information in the SEA.

Chapter 7

 Acknowledgement that monitoring enables unforeseen adverse effects to be identified at an early stage. (These effects may include predictions which prove to be incorrect.) And that

Chapter 7

 Proposals are made for action in response to significant adverse effects arising from the monitoring of the Neighbourhood Development Plan.

Chapter 7

Appendix 7

Template D1: SEA Consultation Feedback

This consultation feedback is **only** for comments received on the SEA of your Neighbourhood Development Plan

Parish Council Name: Ocle Pychard Group

Neighbourhood Development Plan Name: Ocle Pychard Group NDP

Details of consultation: Reg 14

Consultation date: 1 November 2017 - 31 December 2017

Consultation title: Ocle Pychard Group Draft Neighbourhood Development Plan Regulation 14

Response Date	Acknowledgement Sent	Consultee	Summary of Comments	Response to Comments

No comments received

Appendix 8

Template D3: Predict and evaluate the effects of the amended Neighbourhood Development Plan policies and sites

Parish Council Name: Ocle Pychard Group

Neighbourhood Development Plan Name: Ocle Pychard Group NDP (Post Regulation 14)

Date completed: March 2018

Key:

++	Move	+ Move towards	Move away	- Move away	0 Neutral	? Uncertain	N/A No
	towards	Marginally	significantly	marginally			relationship
	significantly						

Policy OPG2 – Development needs and requirements

SEA Objective	cumulative effect and n	nt of effect (con effects, significal nagnitude of the three time perio	nce of the effect in	Summary Explanation	Enhancement and mitigation opportunities
	Short term (1 – 5 years)	Medium term (6 – 10 years)	Long term (11 years +)		
To maintain and enhance nature conservation (biodiversity, flora and fauna)	0	+	+	This policy focuses on settlement boundary issues, the delivery of the required proportional growth and economic development in the NDP area. It is in line with the core strategy and is supported by policy RA3. This Policy is not over and	N/A

				above the Core Strategy in terms of SEA objectives and additional policy safeguards are included within the policy to ensure nature conservation is taken into consideration.	
To maintain and enhance the quality of landscapes and townscapes	+	++	++	This Policy is not over and above the Core Strategy in terms of SEA objectives and aims to protect and enhance the conservation area through housing development and economic development.	N/A
To improve quality of surroundings	+	+	+	This Policy is not over and above the Core Strategy in terms of SEA objectives and aims to improve the quality of the surrounding through a development strategy in line with RA2 and RA3.	N/A
To conserve and where appropriate enhance the historic environment and cultural heritage	+	++	++	This Policy is not over and above the Core Strategy in terms of SEA objectives and additional policy safeguards are included within the policy to ensure that the historic environment, two conservation areas and overall heritage is taken into consideration.	N/A
To improve air quality	0	0	0	This Policy is not over and above the Core Strategy in terms of SEA objectives and additional policy safeguards are included within the	None identified. Policy safeguards within the NDP and Core Strategy will help to alleviate

				policy to ensure that environmental factors are taken into consideration regarding any development or increased economic activity.	impact caused from new development particularly policies LD1, LD2 and SD3.
To reduce the effect of traffic on the environment	+	+	++	This Policy is not over and above the Core Strategy in terms of SEA objectives and additional policy safeguards are included within the policy to ensure that no increase in traffic should occur from economic development in the area.	Policy safeguards within the NDP and Core Strategy will help to alleviate impact caused from new development particularly policies LD1, LD2 and MT1.
To reduce contributions to climate change	+	+	+	This Policy is not over and above the Core Strategy in terms of SEA objectives and would only lead to small scale development in line with Policy RA2 within the Core Strategy. Policy safeguards ensure that development should not have a significant impact on environmental factors.	N/A
To reduce vulnerability to climate change	?	?	?	This Policy is not over and above the Core Strategy in terms of SEA objectives and would only lead to small scale development in line with Policy RA2 within the Core Strategy. Policy safeguards ensure that development should not have a significant impact on environmental factors.	Policy safeguards within the NDP and Core Strategy will help to alleviate impact caused from new development. Policies LD1, LD2, SS6, SS7 and SD3 cover these and will help to mitigate any uncertain impacts.

To improve water quality	?	?	?	This Policy is not over and above the Core Strategy in terms of SEA objectives and would only lead to small scale development in line with Policy RA2 and RA3 within the Core Strategy. Policy safeguards ensure that development should not have a significant impact on environmental factors and through supporting policy sustainable measures may be implemented to ensure water quality is improved.	Policy safeguards within the NDP and Core Strategy will help to alleviate impact caused from new development. Policies LD1, LD2, SS6, SS7 and SD3 cover these and will help to mitigate any uncertain impacts.
To provide for sustainable sources of water supply	?	?	?	This Policy is not over and above the Core Strategy in terms of SEA objectives and would only lead to small scale development in line with Policy RA2 and RA3 within the Core Strategy. Policy safeguards ensure that development should not have a significant impact on environmental factors and through supporting policy sustainable measures may be implemented to ensure sustainable water sources are investigated and implemented.	Policy safeguards within the NDP and Core Strategy will help to alleviate impact caused from new development. Policies LD1, LD2, SS6, SS7 and SD3 cover these and will help to mitigate any uncertain impacts.
To avoid, reduce and manage flood risk	0	0	0	There is no flooding issue in the parish but any policy would only see to enhance surroundings with sustainable development in line with policy RA2 and RA3 and proportional growth within the Core	N/A

				Strategy.		
To conserve soil resources and quality	+	+	+	This Policy is not over and above the Core Strategy in terms of SEA objectives and would only lead to appropriate scale development in line with Policy RA2 and RA3 within the Core Strategy.	N/A	
To minimise the production of waste						
To improve health of the population						
To reduce crime and nuisance						
To conserve natural and manmade resources	+	+	+	This Policy is not over and above the Core Strategy in terms of SEA objectives and would only lead to small scale development in line with Policy RA2 within the Core Strategy.	N/A	
Overall commentary and any cumulative effects	This policy compliments policy RA2 of the Core Strategy and would deliver appropriate scale development in line with the proportional growth required. It also acknowledges the potential for new residential development outside of the designated settlement boundary where they fall in line with RA3 criteria. Policy safeguards exist to ensure that environmental considerations are taking into account housing and economic development and the character of the conservation area are protected and ensure a positive cumulative impact on the baseline.					

Policy OPG3 – Burley Gate

SEA Objective	Assessment of effect (consider cumulative effects, significance of the effect and magnitude of the effect in terms of the three time periods) Short Medium Long term			Summary Explanation	Enhancement and mitigation opportunities
	term (1 – 5 years)	term (6 – 10 years)	Long term (11 years +)		
To maintain and enhance nature conservation (biodiversity, flora and fauna)	+	+	++	This Policy is not over and above the Core Strategy in terms of SEA objectives and would only lead to small scale development in line with Policy RA2 within the Core Strategy. This is positive in terms of the SEA objectives.	N/A
To maintain and enhance the quality of landscapes and townscapes	+	+	++	This Policy is not over and above the Core Strategy in terms of SEA objectives and would only lead to small scale development in line with Policy RA2 within the Core Strategy. This is positive in terms of the SEA objectives.	N/A
To improve quality of surroundings	+	+	++	This Policy is not over and above the Core Strategy in terms of SEA objectives and would only lead to small scale development in line with Policy RA2 within the Core Strategy. This is positive in terms	N/A

				T	T
				of the SEA objectives.	
To conserve and where appropriate enhance the historic environment and cultural heritage	+	+	++	This Policy is not over and above the Core Strategy in terms of SEA objectives and would only lead to small scale development in line with Policy RA2 within the Core Strategy. This is positive in terms of the SEA objectives.	N/A
To improve air quality	+	+	+	This Policy is not over and above the Core Strategy in terms of SEA objectives and would only lead to small scale development in line with Policy RA2 within the Core Strategy. This is positive in terms of the SEA objectives.	N/A
To reduce the effect of traffic on the environment	+	+	+	This Policy is not over and above the Core Strategy in terms of SEA objectives and would only lead to small scale development in line with Policy RA2 within the Core Strategy. This is positive in terms of the SEA objectives.	N/A
To reduce contributions to climate change	?	+	+	This Policy is not over and above the Core Strategy in terms of SEA objectives and would only lead to small scale development in line with Policy RA2 within the Core Strategy. Policy safeguards ensure that development should not have a significant impact on environmental	Policy safeguards within the NDP and Core Strategy will help to alleviate impact caused from new development. Policies LD1, LD2, SS6, SS7 and SD3 cover these and will help to

				factors.	mitigate any uncertain impacts.
To reduce vulnerability to climate change	?	?	?	This Policy is not over and above the Core Strategy in terms of SEA objectives and would only lead to small scale development in line with Policy RA2 within the Core Strategy. Policy safeguards ensure that development should not have a significant impact on environmental factors.	Policy safeguards within the NDP and Core Strategy will help to alleviate impact caused from new development. Policies LD1, LD2, SS6, SS7 and SD3 cover these and will help to mitigate any uncertain impacts.
To improve water quality	?	?	?	This Policy is not over and above the Core Strategy in terms of SEA objectives and would only lead to small scale development in line with Policy RA2 and RA3 within the Core Strategy. Policy safeguards ensure that development should not have a significant impact on environmental factors and through supporting policy sustainable measures may be implemented to ensure sustainable water sources are investigated and implemented.	Policy safeguards within the NDP and Core Strategy will help to alleviate impact caused from new development. Policies LD1, LD2, SS6, SS7 and SD3 cover these and will help to mitigate any uncertain impacts.
To provide for sustainable sources of water supply	?	?	?	This Policy is not over and above the Core Strategy in terms of SEA objectives and would only lead to small scale development in line with Policy RA2 and RA3 within the Core Strategy. Policy safeguards	Policy safeguards within the NDP and Core Strategy will help to alleviate impact caused from new development. Policies LD1, LD2, SS6,

				ensure that development should not have a significant impact on environmental factors and through supporting policy sustainable measures may be implemented to ensure sustainable water sources are investigated and implemented.	SS7 and SD3 cover these and will help to mitigate any uncertain impacts.
To avoid, reduce and manage flood risk	0	0	0	There is no flooding issue in the parish but any policy would only see to enhance surroundings with sustainable development in line with policy RA2 and RA3 and proportional growth within the Core Strategy.	N/A
To conserve soil resources and quality	+	+	+	This Policy is not over and above the Core Strategy in terms of SEA objectives and would only lead to small scale development in line with Policy RA2 within the Core Strategy. This is positive in terms of the SEA objectives.	N/A
To minimise the production of waste					
To improve health of the population					
To reduce crime and nuisance					

To conserve natural and manmade resources	+	+	+	This Policy is not over and above the Core Strategy in terms of SEA objectives and would only lead to small scale development in line with Policy RA2 within the Core Strategy. This is positive in terms of the SEA objectives.	N/A
Overall commentary and any cumulative effects	This policy seeks to allocated development in line with proportional growth requirements. This Policy is not over and above the Core Strategy in terms of SEA objectives and would only lead to small scale development in line with Policy RA2 within the Core Strategy. It includes the area of development within the settlement boundary and is supported by design and conservation policies within the plan. It supports the relevant SEA baseline objectives and is in line with the Core Strategy. Policy safeguards are also in place to mitigate against any unknown impacts.				

Policy OGP4 – Land east of the Telephone Exchange, Burley Gate

SEA Objective	Assessment of effect (consider cumulative effects, significance of the effect and magnitude of the effect in terms of the three time periods)		Summary Explanation	Enhancement and mitigation opportunities	
	Short term (1 – 5 years)	Medium term (6 – 10 years)	Long term (11 years +)		

To maintain and enhance nature conservation (biodiversity, flora and fauna)	+	+	+	This policy specifies criteria relating to the main site allocation in the plan. It will only lead to development in line with Core Strategy Policies. Policy safeguards re in place in avoid or mitigate effects on nature conservation.	N/A
To maintain and enhance the quality of landscapes and townscapes	+	+	++	This policy specifies criteria relating to the main site allocation in the plan. It will only lead to development in line with Core Strategy Policies. It will only lead to development in line with Core Strategy Policies. Policy safeguards and supporting policies are in place to maintain and enhance quality of landscapes and townscapes.	N/A
To improve quality of surroundings	+	+	++	This policy specifies criteria relating to the main site allocation in the plan. It will only lead to development in line with Core Strategy Policies. It will only lead to development in line with Core Strategy Policies. Policy safeguards and supporting policies are in place.	N/A
To conserve and where appropriate enhance the historic environment and	+	+	++	This policy specifies criteria relating to the main site allocation in the plan. It will only lead to development in line with Core Strategy Policies. It will only lead to	N/A

cultural heritage				development in line with Core Strategy Policies. Policy safeguards and supporting policies are in place to avoid or mitigate effect on the historic environment or cultural heritage.	
To improve air quality	+	+	+	This policy specifies criteria relating to the main site allocation in the plan and will have a positive short and long term impact on air quality when including sustainable transport provision and pedestrian routes. It will only lead to development in line with Core Strategy Policies.	N/A
To reduce the effect of traffic on the environment	0	0	+	This policy specifies criteria relating to the main site allocation in the plan. It will only lead to development in line with Core Strategy Policies	N/A
To reduce contributions to climate change	+	+	+	This policy specifies criteria relating to the main site allocation in the plan. It will only lead to development in line with Core Strategy Policies and OPG polices that relate to sustainable development.	N/A
To reduce vulnerability to climate change	+	+	+	This policy specifies criteria relating to the main site allocation in the plan. It will only lead to	N/A

				development in line with Core Strategy Policies SS7 and OPG polices that relate to sustainable development.	
To improve water quality	?	?	+	This policy specifies criteria relating to the main site allocation in the plan. It will only lead to development in line with Core Strategy Policies and OPG polices that relate to sustainable development.	It is uncertain if new development will improve water quality. Supporting policies and guidance at planning stage should address this. Policy safeguards within the NDP and Core Strategy will help to alleviate impact caused from new development. Policies LD1, LD2, SS6, SS7 and SD3 cover these and will help to mitigate any uncertain impacts.
To provide for sustainable sources of water supply	+	+	+	This policy specifies criteria relating to the main site allocation in the plan. It will only lead to development in line with Core Strategy Policies and OPG polices that relate to sustainable development. Certainty can be provided at planning application stage.	New development has the opportunity to plan for sustainable water resources and this should be considered. Policy safeguards within the NDP and Core Strategy will help to alleviate impact caused from new development. Policies SD3, SS6 cover these and will help to

					mitigate any uncertain impacts.
To avoid, reduce and manage flood risk	0	0	0	There is no flooding issue in the parish but any policy would only see to enhance surroundings with sustainable development in line with policy RA2 and RA3 and proportional growth within the Core Strategy.	N/A
To conserve soil resources and quality	+	+	+	This policy specifies criteria relating to the main site allocation in the plan. It will only lead to development in line with Core Strategy Policies.	N/A
To minimise the production of waste					
To improve health of the population					
To reduce crime and nuisance					
To conserve natural and manmade resources	+	+	+	This policy specifies criteria relating to the main site allocation in the plan. It will only lead to development in line with Core Strategy Policies.	N/A
Overall commentary and any cumulative	targets. The	This policy specifies criteria relating to the main site allocation in the plan in line with proportional growth targets. There environmental factors could be noted as an unknown cumulative effect or one that is unlikely to change at this point in time, however these would be likely to be addressed at a more detailed planning stage			

effects	and be dependent on the type of development. The site will be supported by associated strategic policy LD4 in
	regard to environmental and heritage factors, SD3 in terms of sustainable water management and SS7
	regarding climate change specifically in those impacts that are currently unknown.