What is the South Wye Transport Package?

The South Wye Transport Package (SWTP) aims to promote economic growth within Hereford while tackling specific problems in the South Wye area. The aim is to promote economic development by unlocking the barriers to economic growth, including land at the Hereford Enterprise Zone (HEZ).

SWTP Objectives

Reduce congestion and delay

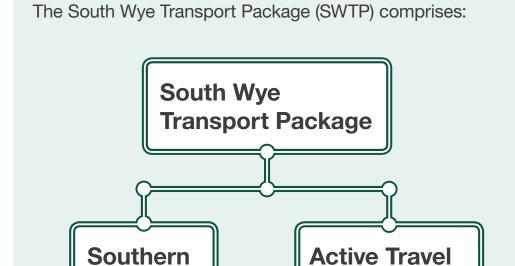
Enable access to developments such as the HEZ

Reduce the growth in emissions

Reduce traffic noise

Reduce accidents

Encourage physical activity



Improvements

The Southern Link Road (SLR) has recently been granted planning permission and the delivery of the scheme continues.

Why are active travel measures proposed?

Southern

Link Road

Herefordshire Council is looking at ways to improve active travel (including walking and cycling) in South Wye, Hereford. This consultation is specifically seeking your views on a range of possible active travel improvements.

What is active travel?

Active travel is about physical activity in the form of walking and cycling, rather than motorised forms of travel, such as the private car.







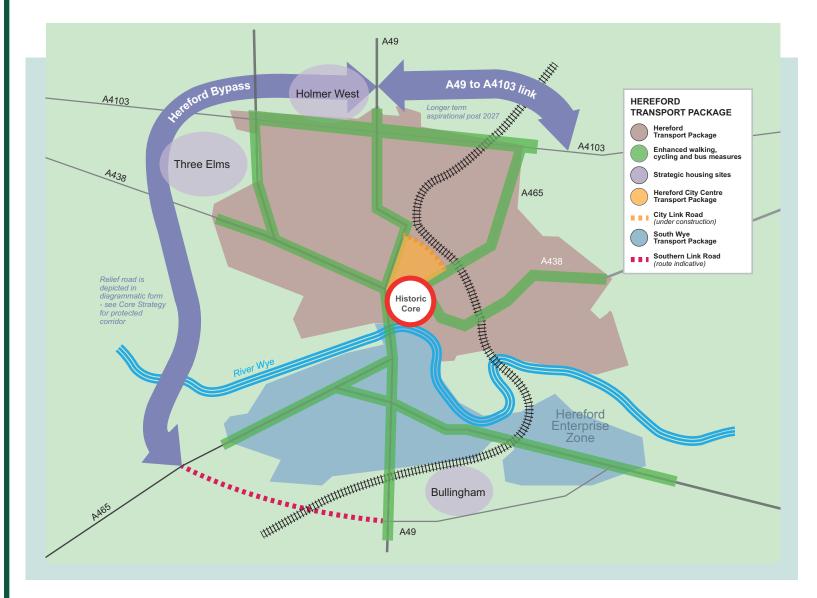




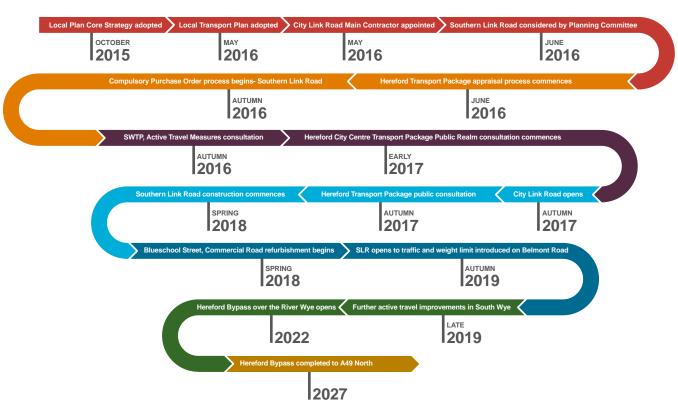








Infrastructure timeline















New

Holme Lacy Road crossing

Traffic free













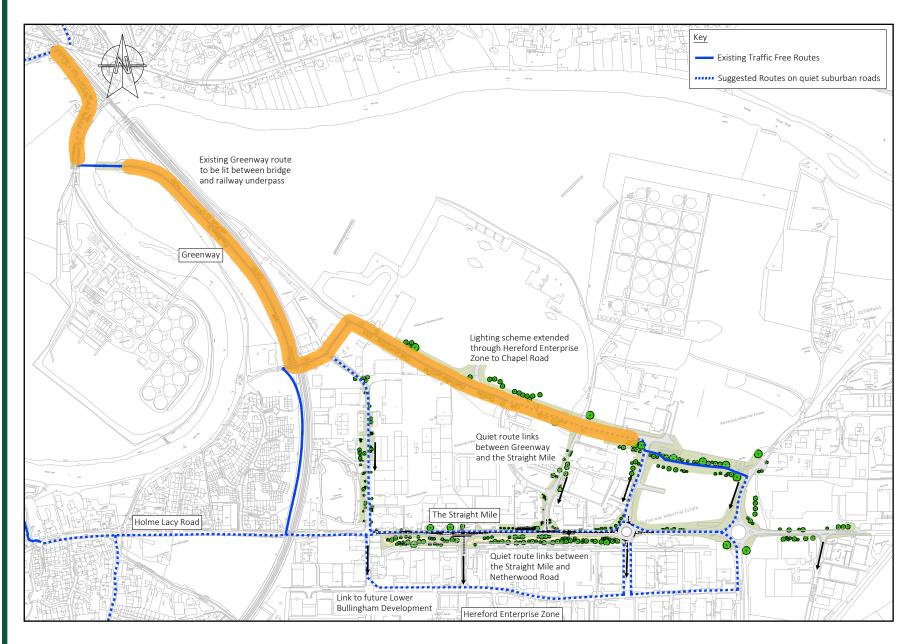





Traffic

Hereford Greenway lighting and The Straight Mile cycle route

We are providing new lighting on the Hereford Greenway and a new cycle route along The Straight Mile.



Visualisation of lighting scheme along Hereford Greenway



Visualisation looking east. Entrance to Edison's coffee shop is on the left



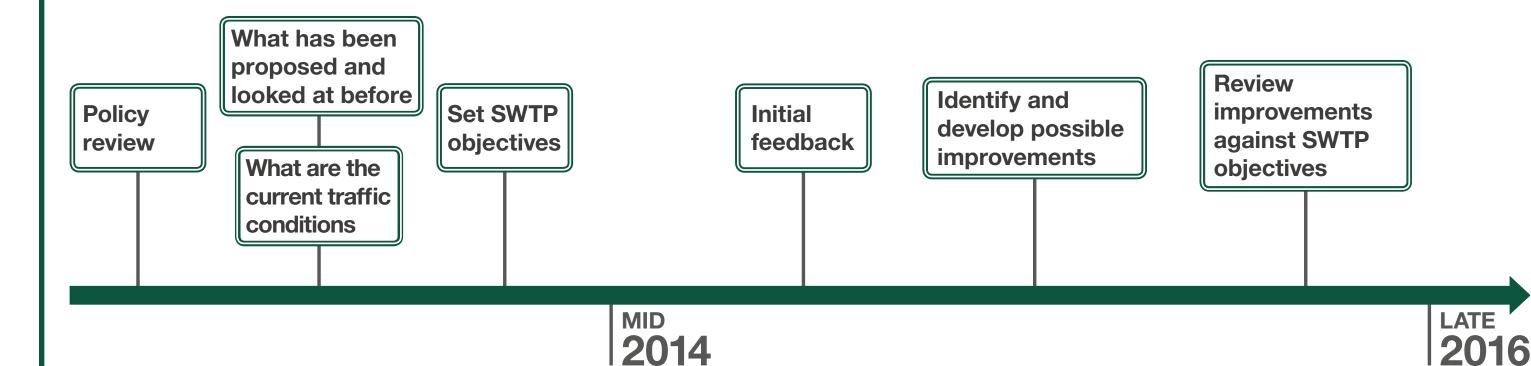












2014

INITIAL PUBLIC CONSULTATION IN 2014

At the 2014 consultation you said:

- Poor walking and cycling is one of the top five transport issues in South Wye
- You support more and improved walking and cycling infrastructure in South Wye

SECOND PUBLIC CONSULTATION IN 2016

At this consultation we want to hear:

• Your level of support for each of the possible improvements, what you like about them, and what could be improved?



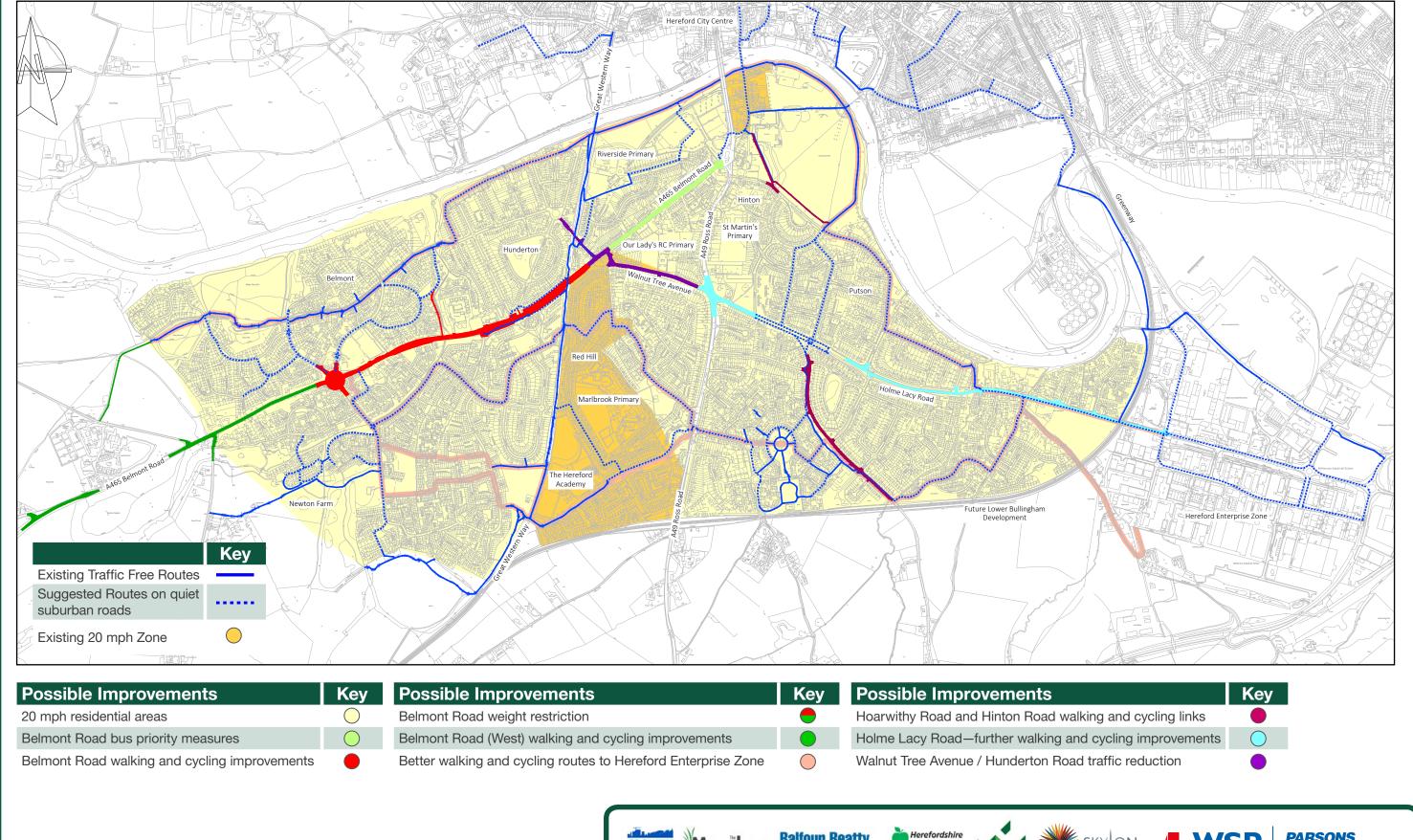




















Possible improvements and SWTP objectives	Reduce congestion and delay	Enable access to developments such as the HEZ	Reduce the growth in emissions	Reduce traffic noise	Reduce accidents	Encourage physical activity
20 mph residential areas	√	√	√	√	\checkmark	√
Belmont Road bus priority measures	√	✓	√		\checkmark	√
Belmont Road walking and cycling improvements	\checkmark	\checkmark	\checkmark	\checkmark	\checkmark	\checkmark
Belmont Road weight restriction	√		√	√	\checkmark	√
Belmont Road (West) walking and cycling improvements	\checkmark		\checkmark	\checkmark	\checkmark	\checkmark
Better walking and cycling routes to Hereford Enterprise Zone	√	√			√	\checkmark
Hoarwithy Road and Hinton Road walking and cycling links	\checkmark	\checkmark	\checkmark	\checkmark	\checkmark	\checkmark
Holme Lacy Road—further walking and cycling improvements	√	√	√	\checkmark	\checkmark	√
Walnut Tree Avenue / Hunderton Road traffic reduction	\checkmark	\checkmark	\checkmark	\checkmark	\checkmark	\checkmark











20 mph residential areas

A 20 mph area covering all residential streets in South Wye excluding primary routes (A Roads)

Benefits

More walking and cycling friendly streets

Better connected local communities

Cleaner air quality

Quieter streets

Safer journeys for all road users

Healthier and happier journeys

