From: Turner, Andrew Sent: 20 July 2017 11:12

To: Neighbourhood Planning Team

Subject: RE: Abbeydore & Bacton Group, Ewyas Harold Group and Kentchurch Regulation

16 Neighbourhood Development Plan Consultation

RE: Abbeydore & Bacton Group, Ewyas Harold Group and Kentchurch Regulation 16 Neighbourhood Development Plan Consultation

Dear Neighbourhood Planning Team,

I refer to the above and would make the following comments with regard to the above proposed development plan.

It is my understanding that you do not require comment on Core Strategy proposals as part of this consultation or comment on sites which are awaiting or have already been granted planning approval.

• Given that no other specific sites have been identified in the plan I am unable to provide comment with regard to potential contamination.

Kind regards

Andrew

Andrew Turner
Technical Officer (Air, Land and Water Protection),
Environmental Health & Trading Standards,
Economy, Communities and Corporate Directorate
Herefordshire Council,
8 St Owen Street,
Hereford. HR1 2PJ.
Direct Tel: 01432 260159

email: aturner@herefordshire.gov.uk

From: Neighbourhood Planning Team

Sent: 27 June 2017 10:30

Subject: Abbeydore & Bacton Group, Ewyas Harold Group and Kentchurch Regulation 16 Neighbourhood

Development Plan Consultation

Dear Consultee,

Abbeydore & Bacton Group, Ewyas Harold Group and Kentchurch Parish Councils have submitted their Regulation 16 Neighbourhood Development Plan (NDP) to Herefordshire Council for consultation.

The plan can be viewed at the following link: https://myaccount.herefordshire.gov.uk/abbeydore-and-bacton-ewyas-harold-group-and-kentchurch

Once adopted, this NDP will become a Statutory Development Plan Document the same as the Core Strategy.

The consultation runs from 27 June 2017 to 8 August 2017.

Carter Jonas

NEIGHBOURHOOD DEVELOPMENT PLAN CONSULTATION

South Pavilion Sansaw Business Park Hadnall Shrewsbury SY4 4AS

T: 01939 210174 F: 01939 210535

NDP:	ABBEYDORE, BACTON, EWYAS HAROLD, DULAS, LLANCILLO, ROWLESTONE & KENTCHURCH
PLAN DATE:	2017-2031
CONSULTATION:	REGULATION 16 CONSULTATION DRAFT
CONSULTEE:	HEREFORD DIOCESE
SITE:	LAND TO THE REAR OF THE RECTORY, EWYAS HAROLD
DATE:	07.08.2017

1. INTRODUCTION

- 1.1. Carter Jonas LLP have been instructed by the Hereford Diocese to prepare this consultation paper in response to the Abbeydore, Bacton, Ewyas Harold, Dulas, Llancillo, Rowlestone and Kentchurch Neighbourhood Development Plan (2017-2031) Regulation 16 Consultation Draft.
- 1.2. Carter Jonas is a national firm of chartered surveyors, town planners and property consultants established in 1855 with 38 offices nationwide. Carter Jonas aims to bring together the strengths of experience in every aspect of property together with a forward-looking approach. Openness and close co-operation are an essential part of achieving our aims and we look to work closely with interested parties in order to ensure the best possible outcome. Carter Jonas has created a comprehensive network of specialist regional teams, each with the full range of knowledge and experience in its field.

2. HEREFORDSHIRE LOCAL PLAN

- 2.1. As part of the Local Plan process, Neighbourhood Plans form a large and vital role to the future of rural communities and settlements in Herefordshire.
- 2.2. The adopted Core Strategy aims to support housing growth in Hereford and the main market towns (Bromyard, Leominster, Ledbury, Ross on Wye). In the rural areas, the Core Strategy lists a number of

settlements where they will accept growth, but it does not however allocate specific sites within these settlements. The more detailed planning policies required for each settlement have largely been offered out to the community by way of the production of Neighbourhood Plans. The County have 108 designated Neighbourhood Plan Areas and 21 made/adopted Neighbourhood Development Plans to date.

2.3. Once fully adopted, Neighbourhood Development Plans form part of the statutory Development Plan (Herford LP).

3. NEIGHBOURHOOD DEVELOPMENT PLAN

- 3.1. The seven parishes (Abbeydore, Bacton, Ewyas Harold, Dulas, Llancillo, Rowlestone and Kentchurch) were designated as a Neighbourhood Planning Area in November 2012.
- 3.2. The area is predominately rural with the main industry being mixed agriculture. Amongst the productive agricultural land there are sites of biodiversity interest and ancient and native woodland. In terms of the built environment, the area benefits from a number of highly regarded historic buildings including Dore Abbey, Pontrilas and Kentchurch Court. The area is extremely attractive and boasts wonderful views onto open countryside. Henceforth, it is paramount that housing growth is located in the most appropriate settlements to ensure there is limited impact on the surrounding environment, whilst at the same time, providing an opportunity for new housing of all types and sizes that are appropriate and required in the area.
- 3.3. The overall vision for the Neighbourhood Plan Area in 2031 is:
 - 'The vibrant village centres act as a focus for this rural Neighbourhood Development plan area, supporting local services and encouraging appropriate industry. The rural character of both village and countryside is conserved until 2031. New development is integrated into its setting, whether at the heart of villages, or in the more rural areas. All development has minimal impact on the area's distinctive character and environment. All development is essential to support the needs and functioning of the local community.'
- 3.4. In terms of housing, this was identified as a Plan-wide issue as 'The need for suitable market and affordable housing to allow local people to continue to live locally'.
- 3.5. The level and location of housing growth has to have regard to policies RA1 (Rural Housing Distribution) and RA2 (Housing in Settlements Outside Hereford and the Market Towns' as identified overleaf:

Parish	No. of Households in Parish in 2011	Indicative Grand	owth	Indicative Target No. New Dwellings	Planning Permissions and Completions
Abbeydore & Bacton	169	12%		20	3+1
Ewyas Harold	486	12%		58	51+2
Kentchurch	137	14%		19	11
Total	623			97	68

4. EWYAS HAROLD

- 4.1. Ewyas Harold is the largest village in South West Herefordshire with approximately 460 dwellings. The village provides a range of services to the wider community including:
 - Primary School
 - Doctors' Surgery
 - Pubs (x2)
 - Post Office & Convenience Store
 - Petrol Station
 - Business Parks (x2)
 - Veterinary Surgery
 - Agricultural Merchant
 - Hardware Store
 - Hairdresser & Beautician
- 4.2. Ewyas Harold will form the main focus for housing development and service provisions in the plan period.
- 4.3. The surrounding settlements of Dulas, Kentchurch, Llancillo and Rowlestone are very rural and therefore new housing will be strictly limited. To the North of Ewyas Harold, the settlements of Abbeydore and Bacton are considered as smaller settlements capable of accommodating some housing development (where appropriate). The settlement of Pontrilas lies to the East of Ewyas Harold and is designated as a main village in the Ross on Wye housing market area in Herefordshire's Core Strategy. The Neighbourhood Plan identifies this settlement as another main focus for house in the Neighbourhood Plan Area.

4.4. The main aims identified in the Neighbourhood Plan for Ewyas include the protection of services and businesses, assurance of housing provision to meet local needs, improvement of road networks and local transport.

5. PROPOSED SITE

- 5.1. It is requested that The Site included with this paper at Appendix 1 is considered by the Neighbourhood Plan Group and local community as a site suitable for housing development.
- 5.2. In accordance with the Neighbourhood Plan, the site could accommodate up to 15-20 homes as it is noted that residents have stated that new development should be limited in size. The most preferred option is 6-10 dwellings, and although achievable, it is envisaged that The Site could accommodate a greater mix of housing sizes and types with a larger number available. Such thoughts include terrace and small semi-detached starter homes, together with detached family homes. This mix would encourage a variety of age groups and ensure that the community continues to be vibrant.
- 5.3. Any housing development would take into full account the objectives of the Ewyas Harold Village Design Statement and would display a high standard of construction, design and sustainability. The development would respect the rural character of Ewyas Harold and would be in keeping with the surroundings.
- 5.4. The Site would be considered under the Neighbourhood Plan Policy EH1 as it will fall beyond the settlement boundary. However, the site does adjoin the settlement boundary on two sides and can be easily integrated into the wider village and rural environment with the benefit of good design. The Site is in an appropriate location and will provide a range and mix of house types and tenures. On street parking will be provided and the development would not jeopardise road safety or lead to congestion. The Site will not result in the loss of any community assets, green space or assets of any heritage value. The development would not lead to the loss of employment and it is not on a site with a significant risk of flooding.

6. CONCLUSION

- 6.1. It is considered that The Site presented for inclusion in the Neighbourhood Plan would make a sustainable extension to the existing village and provide for a mix of house types and tenures.
- 6.2. The proposed residential development would assist in ensuring that local business' thrive together with the sustainability of key services, whilst considering the character of the parish.

Carter Jonas

APPENDIX 1

SITE PLAN

Reproduced from the Ordnance Survey Map with permission of the Controller of Her Majesty's Stationery Office. © Crown Copyright 2017. Carter Jonas LLP ES100021719





200 Lichfield Lane Berry Hill Mansfield Nottinghamshire NG18 4RG



Tel: 01623 637 119 (Planning Enquiries)

Email: planningconsultation@coal.gov.uk

Web: www.gov.uk/coalauthority

For the Attention of: Neighbourhood Planning and Strategic Planning teams

Herefordshire Council

[By Email: neighbourhoodplanning@herefordshire.gov.uk]

26 July 2017

Dear Neighbourhood Planning and Strategic Planning teams

Abbeydore & Bacton Group, Ewyas Harold Group and Kentchurch

Thank you for consulting The Coal Authority on the above.

Having reviewed your document, I confirm that we have no specific comments to make on it.

Should you have any future enquiries please contact a member of Planning and Local Authority Liaison at The Coal Authority using the contact details above.

Yours sincerely

Rachael A. Bust B.Sc.(Hons), MA, M.Sc., LL.M., AMIEnvSci., MInstLM, MRTPI Chief Planner / Principal Manager Planning and Local Authority Liaison

Protecting the public and the environment in mining areas

From: CPRE Herefordshire Admin <admin@cpreherefordshire.org.uk>

Sent: 27 June 2017 12:35

To: Neighbourhood Planning Team

Subject: RE: Abbeydore & Bacton Group, Ewyas Harold Group and Kentchurch Regulation

16 Neighbourhood Development Plan Consultation

Dear James

Thank you for your email, which I have forwarded on to the relevant volunteer

Kind regards Barbara

Barbara Bromhead-Wragg CPRE Herefordshire Administrator www.cpreherefordshire.org.uk

This email is confidential and may also be legally privileged. If you have received it in error, please notify us immediately by reply email and delete this message from your system. Views expressed in this message are those of the sender and may not necessarily reflect the views of CPRE Herefordshire. This email and its attachments have been checked by AVG Anti-Virus. No virus is believed to be resident but it is your responsibility to satisfy yourself that your systems will not be harmed by any of its contents.

From: Neighbourhood Planning Team [mailto:neighbourhoodplanning@herefordshire.gov.uk]

Sent: 27 June 2017 10:30

Subject: Abbeydore & Bacton Group, Ewyas Harold Group and Kentchurch Regulation 16 Neighbourhood

Development Plan Consultation

Dear Consultee,

Abbeydore & Bacton Group, Ewyas Harold Group and Kentchurch Parish Councils have submitted their Regulation 16 Neighbourhood Development Plan (NDP) to Herefordshire Council for consultation.

The plan can be viewed at the following link: https://myaccount.herefordshire.gov.uk/abbeydore-and-bacton-ewyas-harold-group-and-kentchurch

Once adopted, this NDP will become a Statutory Development Plan Document the same as the Core Strategy.

The consultation runs from 27 June 2017 to 8 August 2017.

If you wish to make any comments on this Plan, please do so by e-mailing: neighbourhoodplanning@herefordshire.gov.uk, or sending representations to the address below.

If you wish to be notified of the local planning authority's decision under Regulation 19 in relation to the Neighbourhood Development Plan, please indicate this on your representation.

Kind regards

James Latham
Technical Support Officer
Neighbourhood Planning and Strategic Planning teams
Herefordshire Council

Norman Ryan < Ryan.Norman@dwrcymru.com> From:

04 August 2017 14:59 Sent:

To: Neighbourhood Planning Team

Cc: **Evans Rhys**

RE: Abbeydore & Bacton Group, Ewyas Harold Group and Kentchurch Regulation **Subject:**

16 Neighbourhood Development Plan Consultation

Dear Sir/Madam,

I refer to the below consultation and would like to thank you for allowing Welsh Water the opportunity to respond.

Whilst we note there are no specific housing allocations, we feel that the addition of the following policy would offer the assurance that no development can come forward unless there is capacity at the receiving foul sewerage network and wastewater treatment works (WwTW):

New policy: Public sewerage network and wastewater treatment works (WwTW)

Development that may result in the capacity of the public sewerage network and/or the wastewater treatment works (WwTW) becoming overloaded will not be permitted.

In either of these instances, development will need to be phased or delayed until later in the plan period when capacity becomes available, either through DCWW regulatory investment or, in advance of this through the developer funding the improvements themselves via the provisions of the Water Industry Act (1991) and/or Section 106 of the Town & Country Planning Act (1990).

I trust that the above is useful, but if you require any further information then please let me know.

Kind regards,



Ryan Norman

Forward Plans Officer | Developer Services | Dwr Cymru Welsh Water

Linea | Cardiff | CF3 OLT | T: 0800 917 2652 | www.dwrcymru.com

We will respond to your email as soon as possible but you should allow up to 10 working days to receive a response. For most of the services we offer we set out the timescales that we work to on our Developer Services section of our website. Just follow this link http://www.dwrcymru.com/en/Developer-Services.aspx and select the service you require where you will find more information and quidance notes which should assist you. If you cannot find the information you are looking for then please call us on 0800 917 2652 as we can normally deal with any questions you have during the call.

If we've gone the extra mile to provide you with excellent service, let us know. You can nominate an individual or team for a Diolch award through our website.

From: Neighbourhood Planning Team [mailto:neighbourhoodplanning@herefordshire.gov.uk]

Sent: 27 June 2017 10:30

Subject: Abbeydore & Bacton Group, Ewyas Harold Group and Kentchurch Regulation 16 Neighbourhood

Development Plan Consultation

***** External Mail ******

Dear Consultee,

From: Abakasanga, Ngozi < Ngozi. Abakasanga@highwaysengland.co.uk>

Sent: 17 July 2017 10:43

To: Neighbourhood Planning Team

Cc: Thomas, Patrick

Subject: FW: Abbeydore & Bacton Group, Ewyas Harold Group and Kentchurch Regulation

16 Neighbourhood Development Plan Consultation

Dear Sirs,

Thank you for consulting Highways England on your Neighbourhood plan.

Highways England are responsible for the operation and maintenance of the Strategic Road Network which includes all major motorways and trunk roads in England.

The strategic road network in the vicinity of the areas in the Neighbourhood plan is the A49.

Given the significant distance of your plan from our network, we have no comments to make.

Regards,

Ngozi

Ngozi Abakasanga, Asset Development Team (West Midlands)

Highways England | The Cube | 199 Wharfside Street | Birmingham | B1 1RN

Tel: +44 (0) 300 470 3667

Web: http://www.highways.gov.uk

GTN: 3667

From: Neighbourhood Planning Team [mailto:neighbourhoodplanning@herefordshire.gov.uk]

Sent: 27 June 2017 10:30

Subject: Abbeydore & Bacton Group, Ewyas Harold Group and Kentchurch Regulation 16 Neighbourhood

Development Plan Consultation

Dear Consultee,

Abbeydore & Bacton Group, Ewyas Harold Group and Kentchurch Parish Councils have submitted their Regulation 16 Neighbourhood Development Plan (NDP) to Herefordshire Council for consultation.

The plan can be viewed at the following link: https://myaccount.herefordshire.gov.uk/abbeydore-and-bacton-ewyas-harold-group-and-kentchurch

Once adopted, this NDP will become a Statutory Development Plan Document the same as the Core Strategy.

The consultation runs from 27 June 2017 to 8 August 2017.

If you wish to make any comments on this Plan, please do so by e-mailing: neighbourhoodplanning@herefordshire.gov.uk, or sending representations to the address below.

If you wish to be notified of the local planning authority's decision under Regulation 19 in relation to the Neighbourhood Development Plan, please indicate this on your representation.

Kind regards



WEST MIDLANDS OFFICE

Mr James Latham
Herefordshire Council
Neighbourhood Planning & Strategic Planning
Planning Services, PO Box 230, Blueschool House
Blueschool Street
Hereford
HR1 2ZB

Direct Dial: 0121 625 6887

Our ref: PL00122902

28 July 2017

Dear Mr Latham

ABBEYDORE AND BACTON GROUP; EWYAS HAROLD GROUP AND KENTCHURCH NEIGHBOURHOOD PLAN- REGULATION 16 CONSULTATION.

Thank you for the invitation to comment on the Neighbourhood Plan. We are pleased to note that our suggestions at Regulation 14 stage have been addressed. Our earlier Regulation 14 comments, prior to our becoming Historic England, remain entirely relevant. That is:

"We are supportive of the content of the document, particularly the comprehensive treatment of the wider historic environment and its' emphasis on local distinctiveness. Overall English Heritage consider it to be a well-considered, concise and fit for purpose document that effectively embraces the ethos of "constructive conservation".

I hope you find this advice helpful.

Yours sincerely,

Peter Boland Historic Places Advisor peter.boland@HistoricEngland.org.uk

CC:





Date: 10 July 2017 Our ref: 219385

Your ref: Abbeydore & Bacton Group, Ewyas Harold Group and Kentchurch NDP

Regulation 16

NATURAL ENGLAND

James Latham
Technical Support Officer
Neighbourhood Planning and Strategic Planning teams
Herefordshire Council
Council Offices
Plough Lane
Hereford
HR4 0LE

Hornbeam House Crewe Business Park Electra Way Crewe Cheshire CW1 6GJ

T 0300 060 3900

BY EMAIL ONLY

neighbourhoodplanning@herefordshire.gov.uk

Dear Mr Latham

Abbeydore & Bacton Group, Ewyas Harold Group and Kentchurch Neighbourhood Development Plan Regulation 16 Consultation

Thank you for your consultation on the above dated 27/06/2017

Natural England is a non-departmental public body. Our statutory purpose is to ensure that the natural environment is conserved, enhanced, and managed for the benefit of present and future generations, thereby contributing to sustainable development.

Natural England is a statutory consultee in neighbourhood planning and must be consulted on draft neighbourhood development plans by the Parish/Town Councils or Neighbourhood Forums where they consider our interests would be affected by the proposals made.

We have read through the neighbourhood plan and noted amendments made to policies following suggestions in our response dated 25 March 2015. Natural England does not have further comments on this neighbourhood plan.

However, we refer you to the attached annex which covers the issues and opportunities that should be considered when preparing a Neighbourhood Plan.

For clarification of any points in this letter, please contact Yana Burlachka on 02082256013. For any further consultations on your plan, please contact: consultations@naturalengland.org.uk.

We really value your feedback to help us improve the service we offer. We have attached a feedback form to this letter and welcome any comments you might have about our service.

Yours sincerely

Yana Burlachka Adviser South Mercia Team

Annex 1 - Neighbourhood planning and the natural environment: information, issues and opportunities

Natural environment information sources

The Magic¹ website will provide you with much of the nationally held natural environment data for your plan area. The most relevant layers for you to consider are: Agricultural Land Classification, Ancient Woodland, Areas of Outstanding Natural Beauty, Local Nature Reserves, National Parks (England), National Trails, Priority Habitat Inventory, public rights of way (on the Ordnance Survey base map) and Sites of Special Scientific Interest (including their impact risk zones). Local environmental record centres may hold a range of additional information on the natural environment. A list of local record centres is available here².

Priority habitats are those habitats of particular importance for nature conservation, and the list of them can be found here-3. Most of these will be mapped either as **Sites of Special Scientific Interest**, on the Magic website or as **Local Wildlife Sites**. Your local planning authority should be able to supply you with the locations of Local Wildlife Sites.

National Character Areas (NCAs) divide England into 159 distinct natural areas. Each character area is defined by a unique combination of landscape, biodiversity, geodiversity and cultural and economic activity. NCA profiles contain descriptions of the area and statements of environmental opportunity, which may be useful to inform proposals in your plan. NCA information can be found here⁴.

There may also be a local **landscape character assessment** covering your area. This is a tool to help understand the character and local distinctiveness of the landscape and identify the features that give it a sense of place. It can help to inform, plan and manage change in the area. Your local planning authority should be able to help you access these if you can't find them online.

If your neighbourhood planning area is within or adjacent to a **National Park** or **Area of Outstanding Natural Beauty** (AONB), the relevant National Park/AONB Management Plan for the area will set out useful information about the protected landscape. You can access the plans on from the relevant National Park Authority or Area of Outstanding Natural Beauty website.

General mapped information on **soil types** and **Agricultural Land Classification** is available (under 'landscape') on the <u>Magic</u>⁵ website and also from the <u>LandIS website</u>⁶, which contains more information about obtaining soil data.

Natural environment issues to consider

The <u>National Planning Policy Framework</u>⁷ sets out national planning policy on protecting and enhancing the natural environment. Planning Practice Guidance⁸ sets out supporting guidance.

Your local planning authority should be able to provide you with further advice on the potential impacts of your plan or order on the natural environment and the need for any environmental assessments.

Landscape

¹ http://magic.defra.gov.uk/

² http://www.nbn-nfbr.org.uk/nfbr.php

³http://webarchive.nationalarchives.gov.uk/20140711133551/http://www.naturalengland.org.uk/ourwork/conservation/biodiversity/protectandmanage/habsandspeciesimportance.aspx

⁴ https://www.gov.uk/government/publications/national-character-area-profiles-data-for-local-decision-making

⁵ http://magic.defra.gov.uk/

⁶ http://www.landis.org.uk/index.cfm

⁷ https://www.gov.uk/government/publications/national-planning-policy-framework--2

⁸ http://planningguidance.planningportal.gov.uk/blog/guidance/natural-environment/

Your plans or orders may present opportunities to protect and enhance locally valued landscapes. You may want to consider identifying distinctive local landscape features or characteristics such as ponds, woodland or dry stone walls and think about how any new development proposals can respect and enhance local landscape character and distinctiveness.

If you are proposing development within or close to a protected landscape (National Park or Area of Outstanding Natural Beauty) or other sensitive location, we recommend that you carry out a landscape assessment of the proposal. Landscape assessments can help you to choose the most appropriate sites for development and help to avoid or minimise impacts of development on the landscape through careful siting, design and landscaping.

Wildlife habitats

Some proposals can have adverse impacts on designated wildlife sites or other priority habitats (listed here), such as Sites of Special Scientific Interest or Ancient woodland¹⁰. If there are likely to be any adverse impacts you'll need to think about how such impacts can be avoided, mitigated or, as a last resort, compensated for.

Priority and protected species

You'll also want to consider whether any proposals might affect priority species (listed here 1) or protected species. To help you do this, Natural England has produced advice here ¹² to help understand the impact of particular developments on protected species.

Best and Most Versatile Agricultural Land

Soil is a finite resource that fulfils many important functions and services for society. It is a growing medium for food, timber and other crops, a store for carbon and water, a reservoir of biodiversity and a buffer against pollution. If you are proposing development, you should seek to use areas of poorer quality agricultural land in preference to that of a higher quality in line with National Planning Policy Framework para 112. For more information, see our publication Agricultural Land Classification; protecting the best and most versatile agricultural land¹³.

Improving your natural environment

Your plan or order can offer exciting opportunities to enhance your local environment. If you are setting out policies on new development or proposing sites for development, you may wish to consider identifying what environmental features you want to be retained or enhanced or new features you would like to see created as part of any new development. Examples might include:

- Providing a new footpath through the new development to link into existing rights of way.
- Restoring a neglected hedgerow.
- Creating a new pond as an attractive feature on the site.
- Planting trees characteristic to the local area to make a positive contribution to the local landscape.
- Using native plants in landscaping schemes for better nectar and seed sources for bees and birds.
- Incorporating swift boxes or bat boxes into the design of new buildings. •
- Think about how lighting can be best managed to encourage wildlife. •
- Adding a green roof to new buildings.

You may also want to consider enhancing your local area in other ways, for example by:

http://webarchive.nationalarchives.gov.uk/20140711133551/http://www.naturalengland.org.uk/ourwork/conservation/biodiv ersity/protectandmanage/habsandspeciesimportance.aspx

https://www.gov.uk/guidance/ancient-woodland-and-veteran-trees-protection-surveys-licences

¹¹http://webarchive.nationalarchives.gov.uk/20140711133551/http://www.naturalengland.org.uk/ourwork/conservation/biodiv ersity/protectandmanage/habsandspeciesimportance.aspx

https://www.gov.uk/protected-species-and-sites-how-to-review-planning-proposals

http://publications.naturalengland.org.uk/publication/35012

- Setting out in your plan how you would like to implement elements of a wider Green Infrastructure Strategy (if one exists) in your community.
- Assessing needs for accessible greenspace and setting out proposals to address any deficiencies or enhance provision.
- Identifying green areas of particular importance for special protection through Local Green Space designation (see <u>Planning Practice Guidance on this</u> ¹⁴).
- Managing existing (and new) public spaces to be more wildlife friendly (e.g. by sowing wild flower strips in less used parts of parks, changing hedge cutting timings and frequency).
- Planting additional street trees.
- Identifying any improvements to the existing public right of way network, e.g. cutting back hedges, improving the surface, clearing litter or installing kissing gates) or extending the network to create missing links.
- Restoring neglected environmental features (e.g. coppicing a prominent hedge that is in poor condition, or clearing away an eyesore).

¹⁴ http://planningguidance.planningportal.gov.uk/blog/guidance/open-space-sports-and-recreation-facilities-public-rights-of-way-and-local-green-space/local-green-space-designation/

From: Bullock Lisa <Lisa.Bullock@networkrail.co.uk>

Sent: 08 August 2017 15:14

To: Neighbourhood Planning Team

Subject: Abbeydore & Bacton Group, Ewyas Harold Group and Kentchurch Regulation 16

Neighbourhood Development Plan Consultation

Dear Mr Latham,

Thank you for consulting us on the Abbeydore & Bacton, Ewyas Harold Group & Kentchurch Neighbourhood Plan on the 27th of June 2017. This email forms the basis of our response.

As Network Rail is a publicly funded organisation with a regulated remit it would not be reasonable to require Network Rail to fund rail improvements necessitated by commercial development. It is therefore appropriate to require developer contributions to fund such improvements. With this in mind I would strongly urge that when the council undertakes its viability testing for any proposed allocated sites it considers the impact the proposal may have on the railway infrastructure. The cost of mitigating any impact may have a bearing on the viability and deliverability of any such proposed site.

Network Rail is a statutory undertaker responsible for maintaining and operating the country's railway infrastructure and associated estate. Network Rail owns, operates, maintains and develops the main rail network. This includes the railway tracks, stations, signalling systems, bridges, tunnels, level crossings and viaducts. The preparation of development plan policy is important in relation to the protection and enhancement of Network Rail's infrastructure.

<u>Level Crossings – there are several level crossings within the plan area!</u>

Councils are urged to take the view that level crossings can be impacted in a variety of ways by planning proposals:

- By a proposal being directly next to a level crossing
- By the cumulative effect of development added over time
- By the type of crossing involved
- By the construction of large developments (commercial and residential) where road access to and from site includes a level crossing
- By developments that might impede pedestrians ability to hear approaching trains
- By proposals that may interfere with pedestrian and vehicle users' ability to see level crossing warning signs
- By any developments for schools, colleges or nurseries where minors in numbers may be using a level
 crossing.

The Council have a statutory responsibility under planning legislation to consult the statutory rail undertaker where a proposal for development is likely to result in a material increase in the rail volume or a material change in the character of traffic using a level crossing over a railway:-

(Schedule 5 (f)(ii) of the Town & Country Planning (Development Management Procedure) order, 2010) to requires that ... where a proposed development is likely to result in a material increase in the volume or a material change in the character of traffic using a level crossing over the railway (public footpath, public or private road) the Planning Authority's Highway Engineer must submit details to both Her Majesty's Railway Inspectorate and Network Rail for separate approval".

Policy G4 – Design, part g could be amended to include 'rail' as well as road. I.e.

"g. Access and highway safety, including the provision of new and improved pedestrian footpaths and footways, permissive pedestrian rights of way and cyclepaths, and provide safe pedestrian road **and rail** crossings where required."

We would appreciate an opportunity to comment on any future planning policy documents as we may have more specific comments to make (further to those above). We look forward to continuing to work with you to maintain consistency between local and rail network planning strategy and to permit the successful delivery of the Garden Town outcomes.

We trust these comments will be considered in your preparation of the forthcoming Plan documents.

Yours sincerely,

Lisa Bullock MRTPI

Town Planner (Western and Wales) | Property Network Rail 1st Floor | Temple Point | Redcliffe Way | Bristol | BS1 6NL

M 07710940757

E <u>lisa.bullock@networkrail.co.uk</u> www.networkrail.co.uk/property

The content of this email (and any attachment) is confidential. It may also be legally privileged or otherwise protected from disclosure.

This email should not be used by anyone who is not an original intended recipient, nor may it be copied or disclosed to anyone who is not an original intended recipient.

If you have received this email by mistake please notify us by emailing the sender, and then delete the email and any copies from your system.

Liability cannot be accepted for statements made which are clearly the sender's own and not made on behalf of Network Rail.

Network Rail Infrastructure Limited registered in England and Wales No. 2904587, registered office Network Rail, 2nd Floor, One Eversholt Street, London, NW1 2DN

TO: DEVELOPMENT MANAGEMENT- PLANNING AND

TRANSPORTATION

FROM: ENVIRONMENTAL HEALTH AND TRADING

STANDARDS



APPLICATION DETAILS

235047 /

Susannah Burrage, Environmental Health Officer

I have received the above application on which I would be grateful for your advice.

The application form and plans for the above development can be viewed on the Internet within 5-7 working days using the following link: http://www.herefordshire.gov.uk

I would be grateful for your advice in respect of the following specific matters: -

Air Quality	Minerals and Waste
Contaminated Land	Petroleum/Explosives
Landfill	Gypsies and Travellers
Noise	Lighting
Other nuisances	Anti Social Behaviour
Licensing Issues	Water Supply
Industrial Pollution	Foul Drainage
Refuse	

Please can you respond by ..

Comments

From a noise and nuisance perspective our department has no specific observations to make with regard to this neighbourhood plan.

Signed: Susannah Burrage

Date: 10 July 2017



Neighbourhood Development Plan (NDP) – Core Strategy Conformity Assessment

From Herefordshire Council Strategic Planning Team

Name of NDP: Abbeydore & Bacton, Ewyas Harold Group & Kentchurch- Regulation 16 submission version (no Strategic Planning comments provided at Regulation 14 draft stage)

Date: 04/07/17

Draft Neighbourhood plan policy	Equivalent CS policy(ies) (if appropriate)	In general conformity (Y/N)	Comments
G1- Protecting and Enhancing the Landscape of the Golden Valley	LD1, LD2, LD3, LD4	Y	Point D- Is there a defined list of non-designated assets in the Parishes that could be referred to? This could give the policy more clarity and certainty in ensuring it protects the assets that are most valued.
G2- Design	MT1, SD1, SD2	Y	
G3- Flooding	SD3	Υ	
G4- Tourism	E4	Υ	
G5- Golden Valley Green Infrastructure	LD3	Υ	Suggested wording amendment to point B- Providing on site new Green Infrastructure, including priority new habitats where possible; Priority Habitats generally refers to already existing habitats under threat and requiring protection.
G6- Highways and Transport	SS4, MT1	Υ	
G7- Rural Environment and Tranquillity	SD1	Y	



Draft Neighbourhood plan policy	Equivalent CS policy(ies) (if appropriate)	In general conformity (Y/N)	Comments
G8- Dark Skies	SD1	Υ	
G9- Rural Businesses and Homeworking	E3, RA6	Υ	
G10- Local Green Spaces	N/A	Υ	Check policies map
G11- Community Infrastructure Levy	N/A	Y	At present, there is no adopted CIL charging schedule, and its development is on hold, pending a future Government review. It may be better to use this policy to outline how existing (S106) or future development contribution mechanisms in general will be sought and used.
AB1- New Housing Development in Abbeydore & Bacton Villages	RA2	Y	Point B- The policy should be used to promote development that is proportionate, but not to place an outright cap on the size of development proposals. Only allowing 1 or 2 could prove unnecessarily restrictive to otherwise suitable schemes coming forward. For example, a small terrace of cottages or conversion of a group of redundant barns.
EH1- New Housing Development in the Village of Ewyas Harold	RA2	Y	
EH2- New Housing Development in Rowlestone Village	RA2	Y	See comments on question AB1.
EH3- Housing Design in Ewyas Harold and	LD1, LD2, LD3, LD4,	Υ	



Draft Neighbourhood plan policy	Equivalent CS policy(ies) (if appropriate)	In general conformity (Y/N)	Comments
Rowlestone	SD1, SD2		
EH4- Development Affecting Highways and Streetscapes	MT1, LD1	Y	
EH5- Ewyas Harold Primary School	N/A	Υ	
EH6- Ewyas Harold Local Centre	SC1	Υ	
K1- New Housing Development in the Village of Pontrilas	RA2	Y	

From: Withers, Simon **Sent:** 29 June 2017 07:52

To: Neighbourhood Planning Team

Subject: RE: Abbeydore & Bacton Group, Ewyas Harold Group and Kentchurch Regulation

16 Neighbourhood Development Plan Consultation

Dear NP Team,

Please find my comments and observations upon the Reg 16 Consultation.

My main points are:

- (a) A concern that the Plan as a whole will not deliver on the growth targets based upon the smaller settlements of Abbeydore and Bacton making sufficient contribution would it be worth considering another allocation at Ewyas Harold and/or Pontrilas in this context?
- (b) There are a number of references to meeting local housing need which isn't defined and infers some form of long terms occupancy restriction
- (c) There are definitive statements about the use of materials in EH3 which I fear the LPA will not be able to deliver in its decision-making

Policy G5 - there is an I missing from INFRASTRUCTURE

Policy G6(b) - this needs to make reference to "where appropriate" as not all proposals will require speed reduction measures

Policy G7(b) – caution needed here as NIA wont always be something that the LPA can insist on – eg would this be required for 1 or 2 shepherds huts close to an existing farm complex as part of a tourism diversification?

Policy AB1 – is local needs housing defined. Does it need to be as this policy infers some level of restriction upon occupancy which is not defined. Not sure that a definitive limit of 1-2 dwellings is appropriate as there may be opportunities for slightly larger schemes

Para 5.2.1 – is the reference to policy BA1 correct. Think it should be AB1?

Policy EH1 – some reservation about the lack of a further allocation in Ewyas Harold – it is the main settlement in the Plan and I am not entirely convinced that the smaller settlements identified will deliver the overall growth required. Would it be better to focus some of this on another allocation in Ewyas Harold?

Policy EH2 - Not sure that a definitive limit of 1-2 dwellings is appropriate as there may be opportunities for slightly larger schemes

Policy EH3 (c) and (e) – these should refer to use of local materials, stone tiles being encourage/welcomed as LPA will not be able to insist on the use of specific materials in new builds

I do hope these comments are of assistance.

Kind regards

Simon Withers

From: Banks, Samantha
Sent: 21 August 2017 08:24

To: Neighbourhood Planning Team **Subject:** FW: Emailing - Eywasharold - NDP.pdf

Attachments: Eywasharold - NDP.pdf

From: Tookey-Williams, Jill Sent: 09 August 2017 10:55

To: Banks, Samantha <sbanks@herefordshire.gov.uk>

Subject: Emailing - Eywasharold - NDP.pdf

Hi Sam,

Please see attached comments

Kind regards

Jill Tookey-Williams

Area Engineer - South | Development Control | Highways and Transportation Economy, Communities and Corporate Services

Personal Contact Details:



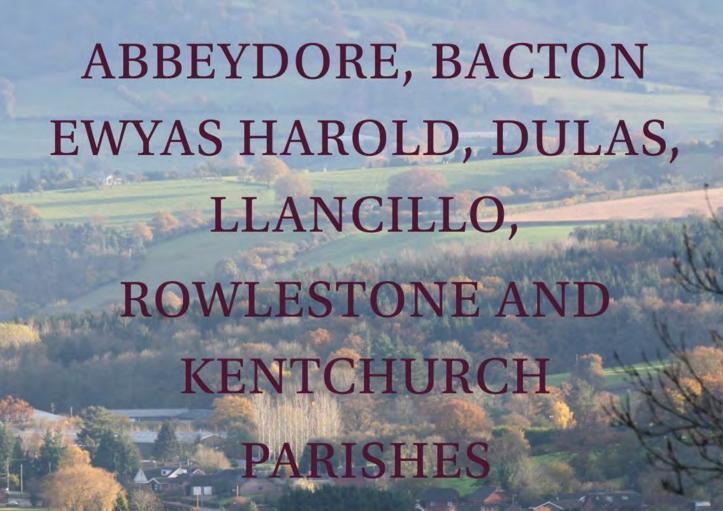
Jill.Tookey-Williams@Herefordshire.gov.uk

Tel 01432 383607

Mail Highways and Transportation, Herefordshire Council, P.O. Box 236, Plough Lane, Hereford, HR4 0WZ

"Any opinion expressed in this e mail or any attached files are those of the individual and not necessarily those of Herefordshire Council

Heref ordshire.gov.uk



NEIGHBOURHOOD IDEVELOPMENT PLAN

2017-2031

REGULATION 16 CONSULTATION DRAFT

June 2017

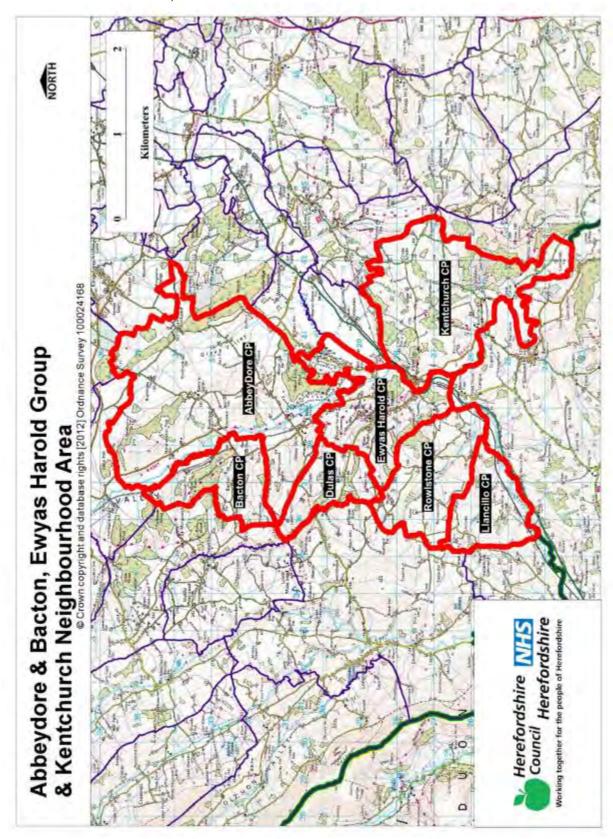


View over Ewyas Harold from Ewyas Harold Common (Liz Overstall)

Contents

Introduction4
Why are we preparing a Neighbourhood Development Plan for Abbeydore, Bacton, Ewyas Harold, Dulas, Llancillo, Rowlestone and Kentchurch?
Preparing the Neighbourhood Development Plan? 20
Plan wide policies and proposals of the Neighbourhood Development Plan22
Abbeydore and Bacton policies and proposals 41
Ewyas Harold, Dulas, Llancillo and Rowlestone policies and proposals46
Kentchurch policies and proposals 63
How to comment on this document 68

Figure 1 – The Abbeydore and Bacton, Ewyas Harold Group and Kentchurch Neighbourhood Development Plan Area (Ewyas Harold Group Parish Council Licence Number 100055482)



1

Introduction

1.1 In late 2012 the parishes of Abbeydore and Bacton Group, Ewyas Harold Group (which includes Ewyas Harold, Dulas, Llancillo and Rowlestone) and Kentchurch came together to work on a Neighbourhood Development Plan for the seven parishes. Taking advantage of the new power available to parish councils granted through the Localism Act 2011, the parishes, as qualifying bodies, applied for the area of the seven parishes to be designated as a Neighbourhood Planning Area (see Figure 1). Neighbourhood area status was approved by Herefordshire Council in November 2012.



Neighbourhood Development Plan Consultation, July 2014

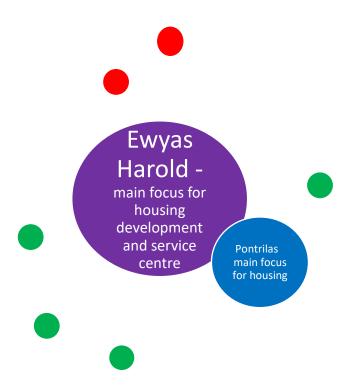
The neighbourhood area

1.2 Ewyas Harold is the largest village in south west Herefordshire (see Figure 2). This busy community of 460¹ dwellings is situated on the

¹ Rural Settlement Hierarchy Background Paper, Herefordshire Council 2010

Dulas Brook, one mile from the A465. Five rural roads meet here, and the village provides services for a large part of south west Herefordshire. Here you will find a primary school, doctors' surgery, two pubs and a post office/grocery shop. There are two business parks supporting local entrepreneurs, as well as a petrol station, veterinary surgery, agricultural merchant, hardware store, hairdresser and beautician. There are more than thirty clubs in this active village and four public halls. The parishes of Rowlestone, Llancillo and Dulas are extremely rural, mostly scattered farmhouses, many of which are Grade II listed buildings. St Peter's Church at Rowlestone has important twelfth century carvings of the Kilpeck School. The surrounding settlements consist of hamlets and scattered farms. The landscape follows ancient field patterns, with thick hedges, pasture fields, copses and woodland. All four parishes enjoy fine views. The area is celebrated for its natural beauty, and its biodiversity, but it is a fragile and highly valued landscape under much pressure. There are several ancient woodland sites, and two nature reserves of importance.

Figure 2 – Strategic relationship of the villages



Abbeydore and Bacton – villages where proportionate housing may be supported

Dulas, Kentchurch, Llancillo, Rowlestone – villages where new housing will be strictly limited

1.3 To the north, the adjacent rural parishes of Abbeydore and Bacton lie in the heart of Herefordshire's beautiful Golden Valley. The landscape of Abbeydore and Bacton is traditional mixed farmland punctuated with numerous woodlands, some designated as ancient woodland. This combines highly productive agriculture with exemplary countryside. The main industry is mixed agriculture and the settlements small and dispersed. Everyone who lives here has a close connection to the land, whether it is their business, hobby or pleasure. The community is a harmonious mix of long established residents and relative newcomers united by a commitment to the countryside. The land is green rolling hills, mainly fields, but with a healthy scattering of native woodland. The focal points for the local community are the magnificent Dore Abbey, Bacton Church and the two village halls.



View along the Dore Valley (Peter Rostron)

1.4 Kentchurch Parish contains two settlements: Pontrilas village and the smaller hamlet of Kentchurch. Pontrilas was a railway junction until 1941, the line to Cardiff still runs through the village. Pontrilas is identified as a "main village" in the Ross on Wye housing market area in Herefordshire's Core Strategy and has 66 homes in total. The village is adjacent to Ewyas Harold, separated only by the A465 road. Kentchurch is a much smaller settlement, that is dominated in terms of land ownership by the Kentchurch Estate. This is a traditional mixeduse estate including let farms, woodland, let shooting and fishing, residential properties and some commercial property interests. Kentchurch Court is the principal house of the Estate and is Grade 1

- Listed, erected in the late 14th century. The house remains a private family residence.
- 1.5 The other substantial historic buildings in the parish are Pontrilas Court (a 17th Century Gable House) and the Parish Church (rebuilt in 1859).



Kentchurch Court

- 1.6 As one of the most important historic houses in England, Kentchurch Court is set in a 5,000 acre wider estate owned by the Lucas-Scudamore family. The deer park partly surrounding Kentchurch Court includes historic woodland features such as the Jack of Kent oak tree, and is home to a pedigree 200 plus head herd of deer. The park also boasts an original lime kiln, deer larder and ha ha. The park is managed through a Higher-Level Stewardship scheme in conjunction with Natural England. There is a considerable area of ancient woodland within the Park together with ongoing forestry of modern plantations.
- 1.7 The stone built Gatehouse at the head of the drive way to Kentchurch Court is also listed, and complements the main house in both its style and structure. The property is located adjacent to the bridge over the River Monnow which forms the border into Wales. The nearby Bridge Inn is also owned by the Estate and has been operating as a public house for 400 years. Kentchurch is important for wildlife. Otter and kingfisher breed on the River Monnow, and the unique mixture of park and agricultural land supports may species of protected plant and animal life.

- 1.8 The Herefordshire Trail (long distance footpath) passes through Pontrilas, Kentchurch, Abbeydore and Ewyas Harold.
- 1.9 The area covered by this Neighbourhood Development Plan is not only beautiful but of great biological, heritage and landscape interest (see Figures 3, 4 and 5). These include the following:
 - Small woodlands are a definitive and unifying feature of the Neighbourhood Development Plan area; many are Plantations on Ancient Woodland Sites (PAWS), together with hedgerow trees and single landmark trees, they are the remnant of an ancient small-leaved lime forest that covered this landscape more than 1,000 years ago. Individual small leaved lime trees can still be found; survivors from another time. Largely unchanged for generations, the landscape of fields, hedgerows and woods is rich in biodiversity.
 - Heritage assets such as lime kilns, and charcoal platforms can be found in the woods. Callow Hill Wood was the site of one of the first battles in the English Civil War (1642).
 - Rare species listed on the IUCN Red List of Endangered Animals can be found in the Neighbourhood Development Plan area. They include European Otter, Hazel Dormouse and Greater Horseshoe Bat. Otters need streams but they also need the old woodlands, where they hunt for frogs. Dormice can be found on Ewyas Harold Common as well as the woodland in the Neighbourhood Development Plan area. The wealth and variety of natural habitats have resulted in the Herefordshire Wildlife Trust and the Butterfly Conservation Society purchasing reserves in the area.
 - Grimmia ovalis is a very rare oval dry rock moss, or bryophyte, which only occurs on old stone-tiled roofs. This part of Herefordshire is one of its last strongholds in Britain, because stone roofs still exist in this area. Unfortunately, they are being replaced by alternative roofing materials. Grimmia ovalis could be saved if property owners (particularly Listed property owners) were encouraged to use new and recycled stone tiles. The bryophyte spores survive on the stone, even when it is moved from one site to another. Mossy, stone-tiled roofs are also an important habitat for many insects and birds, as well as supporting the character of the area.



Ewyas Harold Common (Liz Overstall)

1.10 The Neighbourhood Development Plan area has many heritage assets. Whilst some, like Ewyas Harold Castle Mound, Abbey Dore Church, and Kentchurch Court enjoy protection, other assets need recognition so that protection can be extended to them. Our landscape and our heritage assets are important indicators of local character. This is of financial as well as aesthetic importance to the local tourist industry

Consultation.

1.11 This plan is based on extensive consultation, this is set out in the accompanying Consultation Statement. So far, the parish councils have held the following consultations:

Abbeydore and Bacton Group

Public Meeting to gather information from the local community, Abbeydore Village Hall, 25th April 2013. A drop-in event that ran from mid-afternoon until 8:00pm, with light refreshments. This was an information gathering exercise to establish the initial thoughts and concerns of the community on the area's future development. It was attended by over 60 people representing more than a third of the residences in the two parishes. A large map of the parishes of Abbeydore and Bacton was presented in the room, along with a variety of ways for people to note areas of particular interest and/or concern. There were also liberal supplies of pens and papers and a suggestion box and participants were encouraged to leave their comments. The principal outcome was the identification of the interests and concerns of the local community. These were collated from the

post-it notes left on the map, the comments left in the suggestion box and the discussions, as noted, by the members of Abbeydore and Bacton Parish Councils who attended. These comments formed the basis of the questionnaire described in the following paragraph.

 Questionnaire to every resident of Abbeydore and Bacton October 2013. There was a response rate of over 50%, the results have informed the development of the Neighbourhood Development Plan.

Ewyas Harold Group (EHGPC)

In Ewyas Harold there is a longstanding history of community engagement on issues facing the parish that is relevant to the Neighbourhood Development Plan and this goes back to work on the Parish Plan.

- 16th September 2010 Public Meeting at The Pavilion, Ewyas Harold: Parish Plan explained and Steering Group was appointed. 40 people attended: age range 28 70 years. The Steering Group worked for the next three years to prepare Parish Plans for Ewyas Harold, Dulas, and Rowlestone with Llancillo.
- Christmas Fair 2010 at the Memorial Hall, Ewyas Harold: 600 people attended coming from all the rural parishes as well as Ewyas Harold. Age range 3 84 years. Members of the Steering Group engaged residents in conversation and comments were sought on a range of issues, such as: housing needs, planning and development, education and recreation, transport, police and public safety, highways and road safety, economic development and the environment.
 Results: Many residents were anxious about unwanted large housing development, others were concerned about: parking issues, school traffic chaos, drainage and flooding, recycling and the poor bus service.



Memorial Hall consultation (Liz Overstall)

- 15th December 2010 Dulas Parish Consultation at the Barn, Dulas, to consider local issues for the Parish Plan. Refreshments were provided. Maps and boards were displayed, and a short questionnaire was distributed to stimulate discussion. Subjects included housing needs, planning and development, education and recreation, transport, police and public safety, highways and road safety, economic development and environmental issues. Results: Local issues identified for inclusion in the questionnaire including the dangerous state of the Dulas Road.
- 16th December 2010 Rowlestone and Llancillo Parishes Consultation at Rowlestone Village Hall: to consider local issues for the Parish Plan. Refreshments were provided. Maps and boards were displayed, and a short questionnaire was distributed to stimulate discussion. Subjects included housing needs, planning and development, education and recreation, transport, police and public safety, highways and road safety, economic development and environmental issues. Results: Local issues identified for inclusion in the questionnaire including poorly maintained roads with few passing places.
- Primary School Mapping Exercise, June 2011: Conducted at Ewyas Harold Primary School and led by Herefordshire Council Youth Team with assistance of teachers. A sense of belonging and love of the village was obvious from the children's conversation. A substantial amount of art work was produced for an end-of-term Public Exhibition.



School Consultation 2014 (Liz Overstall)

 Youth Electronic Survey Consultation, June 2011 led by Herefordshire Council Youth Team working with the Youth Club. Thirty young people took part: 14 males and 16 females, Age ranges: 11 to 20 years. Issues raised demonstrated the isolation of young people in rural areas. Lack of local amenity provision for their age-group means they must travel 16 miles to Hereford to enjoy normal sports and social activities. Unfortunately, the bus service is slow, infrequent, and expensive. Youngsters agreed they would like to see Pontrilas Station re-opened to give them swift access to city facilities. Again, addressing isolation issues, the young people wanted better internet connection and better mobile phone service. There was a wide range of "wish list" items, with suggestions such as Cycle Paths, Archery, and Zip Wires. Despite the rural isolation issues uncovered, the youngsters said they liked living in Ewyas Harold, but said that - most of all – they wanted a place to "hang out" and meet with each other.

- Questionnaire to every resident July 2011: A Questionnaire was distributed and collected by reply-paid mail. There was a response rate of 31%. A report based on the data acquired from the questionnaire was then prepared by Herefordshire Council Research Team, and a Draft Parish Plan was written based on this information. See Herefordshire Council report at: http://issuu.com/swhcfrs/docs/ewyas harold_questionnaire_report-issue_2?e=4503655/6436738
- Public Meeting 3rd March 2012,10am, at the Memorial Hall, Ewyas Harold to discuss the Ewyas Harold Draft Parish Plan, which was made available for study, mounted on boards around the hall with facilities for comment. 46 residents attended. Refreshments served. Comments from this meeting are available online at http://ewyasharoldparishplan.wordpress.com/method/meetings/about/ Comments were used to make final adjustments to the plan. The Ewyas Harold Parish Plan was subsequently published and adopted and can be seen at: http://ewyasharoldparishplan.wordpress.com/the-parish-plan/draft-pp/
- Public Meeting, 15th March, 2012, 7.00pm, at The Barn, Dulas, to discuss Dulas Draft Parish Plan. 11 people attended out of a population of 40 residents. Many residents live at Dulas Court Residential Care Home and are unable to participate in such events, so this was a reasonable turn-out. (The age range at the meeting was 50 to 70+). Refreshments were provided. The Dulas Parish Plan was discussed and approved by those present. It was agreed that little or no housing development was wanted. Results: The Dulas Parish Plan was subsequently published and adopted and can be seen at: http://ewyasharoldparishplan.wordpress.com/the-parish-plan/dulas-parish-plan/

- Public Meeting, 16th March, 2012, at Rowlestone Village Hall to discuss Rowlestone and Llancillo Draft Parish Plan. 15 people attended from a population of 80 residents (The age range was 40-70+). Refreshments were provided. Results: The overwhelming majority said that they wished the rural nature of the parish to be maintained and said that there had been too much "windfall" development, through change-of-use of barns to residential dwellings. This had increased traffic on the single-track road leading to the village, causing problems and the need for more passing places. Whilst appreciating the need for housing provision for local people, they agreed that affordable and market housing would be better sited in Ewyas Harold. The Rowlestone and Llancillo Parish Plan was subsequently published and adopted and can be seen
 - at:http://ewyasharoldparishplan.wordpress.com/the-parish-plan/rowlestone-llancillo-parish-plan/
- School Event 13th July 2014: Neighbourhood Development Plan Steering Committee members attended to distribute and explain a Public Consultation Questionnaire (presented in a newsletter). The forthcoming Public Meeting on 15th July 2014 was given publicity. Four questions were asked:
 - o Should the Settlement Boundary be maintained?
 - What green spaces should never be built on, and need protection?
 - What local views of special interest or beauty need protection from development blight?
 - What buildings, historic or otherwise, need protection because they are important to the community or of special interest.

Results: 61 adults and children attended. The Questionnaire provoked discussion and offers of help for Ewyas Harold Group Parish Council (EHGPC). Additional suggestions were made regarding traffic flow, which were forwarded to EHGPC.

Public Meeting Memorial Hall 15th July 2014 Steering Group members from all the parishes involved in the Neighbourhood Development Plan set up individual stalls; maps of the Neighbourhood Development Plan area were displayed; and visitors were invited to make general comments as well as answer the specific questions outlined in the Consultation Questionnaire/Newsletter (See above). 82 people attended. (Age range: 6 to 85 years). Results: The Ewyas Harold Steering Group members were able to advise EHGPC on the Settlement Boundary issue. A list of green spaces, views and special buildings that might require protection was made. Further information and opinion on a wide range of issues related to all the parishes involved in the Neighbourhood Development Plan was acquired.

Kentchurch

- Public Meeting to gather information from the local community in Kentchurch, 3 July 2013
- Questionnaire to every resident of Kentchurch October/November 2013

Informal Consultation across the Neighbourhood Area

1.12 During November and December 2014 a wide ranging informal consultation exercise was undertaken on the initial draft of the plan. A number of responses were received and have been taken into account in the preparation of the plan. At this time, Herefordshire Council carried out a Strategic Environmental Assessment (SEA) and a Habitat Regulations Assessment (HRA) of the initial draft plan. The SEA largely found the plan was compatible with national and strategic planning policy. Policy EH4 and K1 were identified as needing further amendment and these were incorporated into the Regulation 14 Draft of the plan. The HRA concluded, at this stage, there would be no requirement for a full HRA of the Neighbourhood Development Plan.

Regulation 14 Consultation

- 1.13 The plan was then revised and published for the formal Regulation 14 consultation 16th February to 30th of March 2015. Several representations were received during this period. The Consultation Statement that accompanies this Submission version of the Neighbourhood Development Plan sets out how each of the representations has been considered and where any changes have been made to the plan. Also, submitted alongside the plan are a Basic Condition Statement and an updated Environment Report.
- 1.15 Working together as a group of parishes is harder than preparing a Neighbourhood Development Plan for one area, some of the planning issues that we are seeking to tackle are common ones across the whole group. Others are more specific issues affecting one of the parishes within the Neighbourhood Development Plan area. Therefore, this document is structured in the following way:
 - Chapters 2 and 3 explain why we are preparing a Neighbourhood Development Plan for Abbeydore and Bacton Group, Ewyas Harold Group and Kentchurch, and how long we expect this to take.
 - Chapter 4 sets out the policies and proposals affecting the whole Group.
 - Chapters 5, 6, 7 and 8 then sets out planning policies and proposals, individually for each of the parishes in the Group



Norman carving on archway in Dulas. An example of a heritage asset requiring protection.

Figure 3 – Strategic Environmental Assessment for Abbeydore and Bacton (Ewyas Harold Group Parish Council Licence Number 100055482)

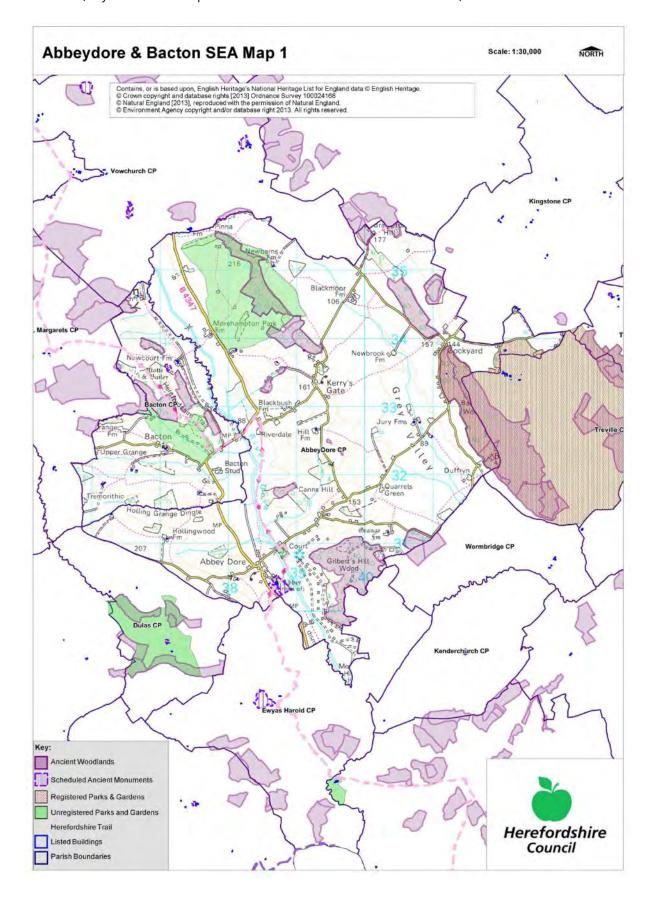


Figure 4 – Strategic Environmental Assessment for Ewyas Harold Group (Ewyas Harold Group Parish Council Licence Number 100055482)

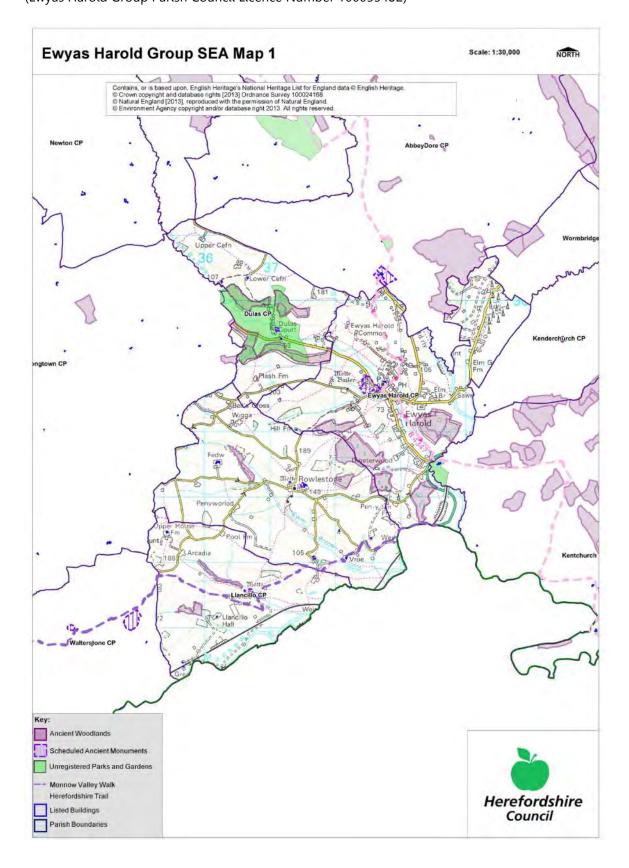
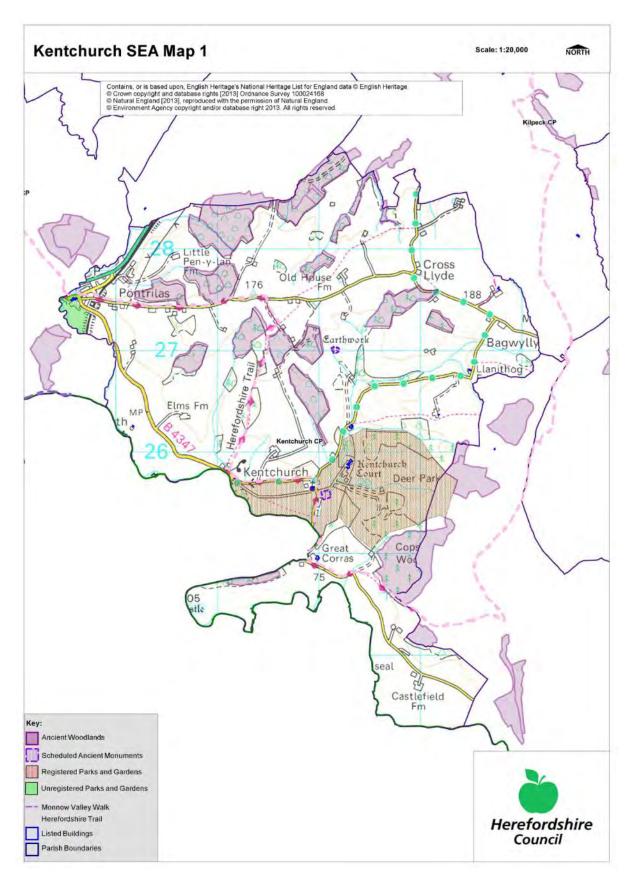


Figure 5 – Strategic Environmental Assessment for Kentchurch (Ewyas Harold Group Parish Council Licence Number 100055482)



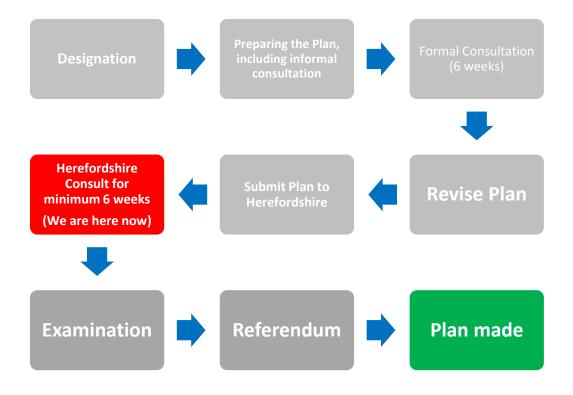
Why are we preparing a Neighbourhood Development Plan for Abbeydore, Bacton, Ewyas Harold, Dulas, Llancillo, Rowlestone and Kentchurch?

- 2.1 Neighbourhood Development Plans are a relatively new part of the statutory development planning system. Just as local authorities, such as Herefordshire Council, can produce development plans to promote, guide and control development of houses, businesses, open spaces and other uses of land, so, too, can parish councils by preparing a Neighbourhood Development Plan.
- 2.2 Neighbourhood Development Plans form part of the statutory development plan for an area. They are used to promote and guide development and will be used to help determine planning applications.
- 2.3 The Parish Councils of Abbeydore, Bacton, Ewyas Harold, Dulas, Lancillo, Rowlestone and Kentchurch felt it was important to exercise their rights to influence local development and, in October 2012, the Parish Councils came together and applied for the area covered by the group of parishes to be designated a Neighbourhood Planning Area, for a map see Figure 1. Herefordshire Council approved this application in November 2012. Since designation the Parish Councils' Steering Group has been preparing this Draft Neighbourhood Development Plan. Successfully completed, this Plan will enable local residents to help shape future development in their parishes.

Preparing the Neighbourhood Development Plan

3.1 Neighbourhood Development Plans have to be prepared following a procedure set by government (see Figure 6). The Neighbourhood Development Plan has been submitted to Herefordshire Council for a minimum six-weeks' of formal consultation (Regulation 16). Prior to reaching this stage the plan was developed through a series of informal consultations (see Chapter 1 Introduction for more details) and a formal consultation in early 2015, the responses to this consultation are summarised in the Consultation Statement that accompanies this plan.

Figure 6 – The Neighbourhood Development Planning Process



- 3.2 After this current Regulation 16 consultation, the Neighbourhood Development Plan and any comments made upon it will be passed to an independent examiner. The independent examiner will assess the plan and decide if it meets the basic conditions and recommend if the plan should proceed to referendum. The referendum, of all those eligible to vote in the neighbourhood plan area, will give local people the opportunity to decide whether the plan should be made part of the statutory development plan for Herefordshire. The full process is shown in Figure 2.
- 3.3 We hope to reach referendum stage later in 2017 and have a final Neighbourhood Development Plan by the end of 2017.
- 3.4 Neighbourhood Development Plans must undergo a screening for the purposes of Strategic Environmental Assessment and Habitat Regulations. This screening has been undertaken by Herefordshire Council and can be found in the Environment Report submitted alongside this NDP. The Environment Report can be found on the Herefordshire Council Neighbourhood Development Planning web page (https://www.herefordshire.gov.uk/planning-and-building-control/neighbourhood-planning/neighbourhood-areas-and-plans) and is being consulted on alongside this plan.

Plan wide policies and proposals of the Neighbourhood Development Plan

4.1 There are a number of planning issues that affect all of the parishes. This section of the plan sets out the plan-wide policies and proposals to deal with these issues. Our overall vision for the area in 2031 is:

The vibrant village centres act as a focus for this rural Neighbourhood Development Plan area, supporting local services and encouraging appropriate industry. The rural character of both village and countryside is conserved until 2031. New development is integrated into its setting, whether at the heart of the villages, or in the more rural areas. All development has minimal impact on the area's distinctive character and environment. All development is essential to support the needs and functioning of the local community.

- 4.2 The Plan-wide issues we have identified are:
 - The need for suitable market and affordable housing to allow local people to continue to live locally.

The Herefordshire Core Strategy sets strategic planning policy for the Neighbourhood Development Plan Area. In planning for new housing the Neighbourhood Development Plan has to have regard to policies RA1 "Rural Housing Distribution" and RA2 "Housing in Settlements Outside Hereford and the Market Towns". Policy RA1 identifies an indicative housing growth target for the Golden Valley Housing Market Area of 12% for the period 2011 to 2031. This will mean approximately 304 new homes will be built over this 20-year period. To meet this target a group of settlements have been identified as "settlements which will be the main focus of proportionate housing development", this group of settlements includes Ewyas Harold. Below these larger settlements, a group "other settlements where proportionate housing is appropriate" are identified". This group includes Abbeydore, Bacton and Rowlestone. In terms of the Core Strategy, Pontrilas is within the Ross-on-Wye Housing Market Area (HMA), this HMA has an indicative growth target of 14%, 2011-2031. Pontrilas, in a similar way to Ewyas Harold, is identified as a settlement "which will be the main focus of proportionate housing growth".

One of the main things that the Core Strategy seeks from Neighbourhood Development Plans is that they demonstrate how they will meet the indicative housing targets.

Table 1: Indicative Housing Growth Targets and Commitments (November 2016)

Parish	Number of Households in the Parish 2011	Indicative growth target	Indicative target number of dwellings	Commitments Planning permissions+completions
Abbeydore and Bacton	169	12%	20	3+1
Ewyas Harold Group	486	12%	58	51+2
Kentchurch	137	14%	19	11
Total for Neighbourhood Development Plan area	623		97	68

Source: Herefordshire Council

In Table 1 the number of dwellings is the number of dwellings identified in each parish in the 2011 Census; the indicative growth target is the percentage change each village should grow by over the period 2011-2031 as set out in the Core Strategy; and the indicative target number of dwellings indicates how many new

homes this would be. The final column - "commitments" shows how close, or far away we are to meeting this "indicative target". This includes dwellings under construction and planning permissions. Our plan sets out a set of policies to show how each of the five villages will meet this set of targets. As can be seen, over 70% of this target for the Neighbourhood Development Plan Area can be met only five years' in to the plan period.

- The need to provide opportunities for small-scale local businesses, including tourism, to establish and thrive.
- The need to ensure that all development proceeds in such a way as to conserve the character of the parishes.
- The need to conserve buildings, sites and assets of heritage importance.



Traffic congestion problems in School Lane, Ewyas Harold

- The need to protect the sustainability of services, shops, businesses and transport network, and foster viability through the appropriate development of social and economic infrastructure.
- The need to protect the environment of the region by ensuring the viability of the current flood protection scheme, and sewage provision.
- The need to support sports and outdoor activities for all age groups and to foster arts and educational activities.
- need to improve the transport network together with the longterm objective of re-opening Pontrilas Railway Station.
- The need to ensure all development is of high quality, sustainable and in sympathy with the environment.
- The need to protect important local green spaces.
- 4.3 This chapter of the plan includes a set of general policies to deal with these issues.



View to the Black Mountains from Abbeydore parish (Peter Rostron)

POLICY G1 – PROTECTING AND ENHANCING THE LANDSCAPE OF THE GOLDEN VALLEY

To protect and enhance the valued landscape of the Golden Valley, where appropriate, development proposals will have to demonstrate that:

- a. The character of the Golden Valley landscape has influenced the design, scale, form and siting of the development proposed;
- b. They protect and enhance the differing settings of the various settlements in the Golden Valley;
- c. They protect and enhance any designated areas such as wildlife sites, listed buildings, and ancient monuments;
- d. They retain and enhance non-designated assets such as stone walls, ancient and veteran trees, other features with biodiversity value (hedges, roadside verges) and commons;
- e. They protect and enhance the natural environment, heritage and scenic beauty of the Golden Valley;
- f. They incorporate appropriate landscaping schemes, and future on-going management of such schemes, to ensure the proposal integrates in to the surrounding landscape;

- g. They maintain and extend native tree species, hedgerows, and other important vegetation;
- h. They will not have an adverse impact on the environmental quality of the area's priority habitats and ancient woodlands; and
- i. Proposals should conserve watercourses and riverside habitats. Where necessary, this should include management and mitigation measures for the improvement and enhancement of water quality and habitat.

Background/Justification

4.4 Our local landscape is one of our strongest assets. The value attached to the Golden Valley landscape is widely accepted and the area has been put forward as a potential Area of Outstanding Natural Beauty. This policy identifies those aspects that make the landscape so important. In developing this policy regard has been had to Natural England's National Character Area (NCA) Profiles. The north of the Neighbourhood Development Plan Area being situated within NCA99 "Black Mountains and Golden Valley" and the area covered by Kentchurch parish being within NCA104 "South Herefordshire and Over Severn".



Local stone used to construct a new building in a rural setting (Liz Overstall)

POLICY G2 – DESIGN

All new development in the area will be expected to be of high quality design. Proposals will be assessed against the following criteria:

- a. Contribution to improving and enhancing the built heritage and natural environment of the site and its surroundings;
- b. The overall design of the proposal in terms of siting, scale, height, proportions, massing, orientation, mix of uses, detailing, and materials;
- c. The development does not adversely impact on existing natural horizons, and has appropriate regard to existing roof lines;
- d. The impact on the residential amenity of existing and future residents;
- e. Sustainable construction and design that minimises the use of resources and emissions and uses recycled materials, renewable energy and the natural treatment of waste water and the re-use of greywater, wherever possible;
- f. The use of locally-sourced or recycled natural stone tiles for roofing and walling is encouraged;
- g. Use of suitable native species in any planting and inclusion of bird nest boxes and roosting opportunities for bats; and
- h. Access and highway safety, including the provision of new and improved pedestrian footpaths and footways, permissive pedestrian rights of way and cyclepaths, and provision of safe pedestrian road crossings where required.

Background/Justification

4.5 Our Neighbourhood Development Plan seeks to encourage all new development to be of high quality design.

Para. 58 of the national planning framework states:

"Neighbourhood Development Plans should develop robust and comprehensive policies that set out the quality of development that

will be expected for the area. Such policies should be based on stated objectives for the future of the area and an understanding and evaluation of its defining characteristics."

4.6 Policy G2 has been developed to set out the quality of development we expect and is based on a thorough understanding and evaluation of the area's defining characteristics. This policy will be used in the assessment of all planning proposals and will help secure high quality development in the future. This approach is in line with the aims of national planning policy to promote good design, Core Strategy policy, and, in the case of Ewyas Harold builds into the development plan guidance previously in the Village Design Statement.

POLICY G3 – FLOODING

All new development is required to include adequate surface water drainage measures (including Sustainable Drainage Systems) to protect existing and new development from flooding.

Development should be designed to reduce the consequences of flooding and to facilitate recovery from the effects of flooding.

All development of existing properties (including alterations) must demonstrate that surface water is diverted into suitable and adequate drainage systems and not sewers.

Background/Justification

- 4.7 In line with the National Planning Policy Framework (NPPF), inappropriate development in areas at risk of flooding will be avoided by directing development away from the areas at highest risk. Where development is unavoidable, measures should be included to make it safe without increasing flood risk elsewhere.
- 4.8 The parishes of Ewyas Harold and Abbeydore are susceptible to flooding on the River Dore and the Dulas Brook. Only a few dwellings are directly affected as settlements have traditionally been constructed above flood-prone areas, however, serious disruption of the road system occurs on a regular basis. This limits access to schools and businesses, and isolates many other rural communities, affecting hundreds of people.



Ford on Mill Lane, Dulas. Cars can use the ford when the Dulas Brook is low (Liz Overstall)



Ford on Mill Lane, Dulas. Cars cannot use the ford when the Dulas Brook is in flood (Liz Overstall)

4.9 In rural Abbeydore, the flood meadows on either side of the River Dore retain water after heavy rain, which sometimes overflows onto the A4347 road at Dore Bridge and Moorhampton Bridge. The water is often too deep to permit traffic, and can persist for some time. Regular dredging of the River Dore, on both sides of these bridges, is considered essential. For up to date information on flood risk use this link https://flood-map-for-planning.service.gov.uk/.

4.10 In Ewyas Harold parish, the A4347 and the C1213 are frequently flooded at several points in the village after heavy rain. The causes of this flooding are complex. In the past, flooding was most severe in the areas of the bridges but dredging has improved this. Recent flooding seems to be related to the inadequacy of the drainage system. One of the most serious concerns residents report, is that floodwater enters the sewage system on Elm Green Road and spreads faecal matter on to the roads. Flooding issues in Ewyas Harold urgently need further investigation and structural improvement, as well as regular monitoring and maintenance. Of particular concern is a drainage pipe that runs the length of the Pontrilas Road (Ewyas Harold,) following the line of the old Village Ditch. It is theoretically maintained by more than 20 landowners. But this arrangement is unsatisfactory. Responsibility for the upgrading, repair and maintenance of this crucial drainage pipe should be transferred to Herefordshire Council, so that it can be replaced by a functional single pipe of standard width, throughout its length.

POLICY G4 – TOURISM

Proposals for new tourism development, or to improve and enhance existing tourist facilities, will be supported when:

- a. They are appropriate within the local landscape setting;
- b. They do not have a significant adverse impact on the landscape, tranquility or views within the wider Golden Valley;
- c. They do not lead to road safety, traffic congestion or car parking problems; and
- d. They do not have a significant adverse impact on residential amenity.

Background/Justification

- 4.11 Tourism makes a small but important contribution to the local economy. Policy G4 seeks to manage future tourism development in a way that does not compromise the area's significant environmental assets or lead to significant adverse impacts on residents, visitors or businesses.
- 4.12 The intent is to promote development that will provide facilities for the use of local inhabitants as well as attracting more visitors to the area. A visitor's centre based at Dore Abbey focussing on the Abbey and the

southern portion of the Golden Valley would be welcomed and the keepers of the Abbey have already indicated that they would consider this proposal favourably. This would require further car parking either along the road in Abbeydore or at a suitable nearby location.



The Parks, Dulas, is one of Herefordshire Wildlife Trust's largest nature reserves (Liz Overstall)

POLICY G5 – GOLDEN VALLEY REEN NFRASTRUCTURE

Development proposals should protect, enhance and introduce new Green Infrastructure (open spaces, tracks, woodlands, streams, rivers and other water features) by:

- a. Retaining existing open spaces, trees, hedgerows, woodlands, water courses, parks and gardens;
- b. Providing on site new Green Infrastructure, including priority habitat where possible; and
- c. By making links and connections to the surrounding network of Green Infrastructure and contributing, wherever possible, to the overall network of Green Infrastructure in the Golden Valley.

Background/Justification

4.13 The area's multi-functional Green Infrastructure network is the open spaces, tracks, lanes, woodlands, rivers and streams. Our plan seeks to

protect this network as a key asset in the Golden Valley for its recreational, tourism, landscape and wildlife value.



Most of the roads in the Neighbourhood Development Plan area are single track and present passing problems. (Liz Overstall)

POLICY G6 – HIGHWAYS AND TRANSPORT

All new development proposals should include appropriate measures to minimise their impact on the Neighbourhood Plan Area by including:

- a. Safe and suitable access;
- b. Measures to reduce road speeds;
- c. Off-road car parking that avoids the use of large areas of hardstandings, particularly using materials more appropriate to urban locations. All car parking should be appropriately sited and screened within the landscape; and
- d. Access to public transport including the creation of permissive footpaths to bus stops, where appropriate.

Background/Justification

4.14 One of the issues raised consistently during our consultations on the Neighbourhood Development Plan has been the problems associated

with car traffic. Through this policy, the NDP will seek to ensure such problems do not get any worse, and, where possible, are reduced.

POLICY G7 – RURAL ENVIRONMENT AND TRANQUILITY

To protect the integrity of the rural environment and the tranquility of the Golden Valley development proposals will be supported when they do not give rise to significant adverse impacts on these resources. The following criteria will be used to assess proposals:

- a. The use, nature, scale, type of activity and opening hours (where appropriate) of any proposal;
- b. For business and tourism proposals a Noise Impact Assessment will be required with any planning application, and may be required, in certain circumstances, for other forms of development; and
- c. The inclusion of suitable mitigation measures to reduce to a minimum any significant adverse impact. Such measures will be conditioned where necessary.

Background/Justification

4.15 Key characteristics of the area are the rural environment and its tranquility. Policy G7 seeks to protect these characteristics by seeking to ensure that development is appropriate in terms of its use, scale and type of activity suitable to a tranquil, rural environment.



Grey Valley (Peter Rostron)

POLICY G8 – DARK SKIES

To minimise light pollution in the Golden Valley and to improve the views of our night time skies, planning proposals that include external lighting and significant openings that would allow internal lighting to be seen externally, will have to demonstrate the following:

- a) They have undertaken an appropriate assessment and can demonstrate the need for the lighting proposed;
- b) That care has been taken to provide appropriate lighting, using systems designed to prevent obtrusive lighting nuisance, minimise light pollution and reduce energy consumption.

Background/Justification

- 4.16 Obtrusive lighting installations can have a devastating impact in a community, causing nuisance to neighbours, and obscuring views of the night sky, as well as wasting energy. Well-designed lighting installations reduce the risk of crime, and improve public safety.
- 4.17 The neighbourhood area's rural environment means it benefits from "dark skies", this means when skies are clear people can see the stars

and constellations in all their glory. To ensure that this will be the same in the future, this policy will be used to assess the light generated from development proposals. Light pollution from the ground is one of the reasons many areas do not enjoy the type of "dark skies" found in this area. In limiting or reducing light pollution there may also be benefits to the owners and users of development through reduced energy bills as a result of lower energy consumption. Reducing light pollution also reduces the impact on species affected by inappropriate lighting such as bats.



During consultation on the Parish Plan many residents requested that Island Field (in the middle of Ewyas Harold village) should be a protected green space. (Liz Overstall)

POLICY G9 – RURAL BUSINESSES AND HOMEWORKING

Proposals for new rural businesses and homeworking will be encouraged when they meet the following criteria:

- a. They do not have a significant adverse impact on residential amenity;
- b. They do not have a significant adverse impact on the landscape, tranquility or Green Infrastructure network of the Golden Valley; and
- c. They include suitable access and car parking.

Background/Justification

4.18 To ensure that the communities in the neighbourhood area continue to thrive suitable new rural business and homeworking will be encouraged. Such proposals will be looked on favourably when they do not have an any significant adverse impact on residential amenity; landscape, tranquility, green infrastructure and where they do not lead to access or car parking problems.

POLICY G10 – LOCAL GREEN SPACES

The Local Green Spaces designated below and shown on the Ewyas Harold Policies Map, Figure 9, will be protected. Development for uses considered inappropriate in the NPPF for such Local Green Spaces will only be supported in very special circumstances, that is when the harm to the local green space and any other harm is clearly outweighed by other considerations.

G10/1 – Recreation Ground, Ewyas Harold

G10/2 - Horsecroft, Ewyas Harold

G10/3 - Island Field, Ewyas Harold

G10/4 - Oakbrook Close, Ewyas Harold,

G10/5 - Elmdale, Ewyas Harold

Background/Justification

- 4.19 National planning policy allows local communities to identify and designate Local Geen Spaces. Such spaces are given special protection because of the particular importance local communities place on them. Identifying a Local Green Space rules out the development of such spaces other than in "very special circumstances". Where harm to the space, and any other harm, are clearly outweighed by other considerations.
- 4.20 To be designated a Local Green Space must meet a set of criteria:
 - It must be in reasonably close proximity to the community it serves
 - It must be demonstrably special to a local community and hold a particular local significance, e.g. because of its beauty, historic significance, recreational value, tranquility or wildlife value; and
 - It must be local in character and not an extensive tract of land.

4.21 We have assessed a number of green and open spaces in the neighbourhood plan area against these criteria and those meeting all of the criteria have been identified in Policy G10 as protected Local Green Spaces. For a summary of this assessment for the designated Local Green Spaces see Table 2. In line with the NPPF these areas will remain permanently open. Appropriate development that maintains the openness of these areas will be supported. Development that is inappropriate or would lead to the loss of such spaces will only be supported in very special circumstances.

Table 2. Designated Local Green Spaces

Local Green Space	Proximity to local community	Demonstrably special	Local in character, not an extensive tract of open land
G10/1 – Recreation Ground, Ewyas Harold	Recreation Ground site, very close to village centre and local amenities	One of main areas for recreation in the area. Originally a large meadow it was gifted to the parish in the 1920s and, now, is used for formal recreation. The site was identified as important in the Parish Plan and is registered with Fields in Trust. The site is owned by Ewyas Harold Group Parish Council	The site is local in character being set out as formal open space (Recreation Ground) with defined boundaries. The site is not an extensive tract of open land.
G10/2 – Horsecroft, Ewyas Harold	A small green space, in the centre of Ewyas Harold, on the Horsecroft housing estate for older people.	This small open space, at the entrance to Horsecroft, is a valuable amenity for residents. It helps preserve peace and tranquility.	The site is local in character being set out as a small open space with defined boundaries. The site is not an extensive tract of open land.
G10/3 – Island Field, Ewyas Harold	Highly valued small meadow close to the centre of Ewyas Harold village	A small meadow, formerly part of Bridge Farm. Lying at the heart of Ewyas Harold,	The site is local in character with defined boundaries on all sides of either

Local Green	Proximity to local	Demonstrably	Local in character,
Space	community	special	not an extensive tract of open land
	and amenities.	it has the appearance of a village green, and lends an air of rural tranquility to the settlement. Until recently the meadow was the traditional site for the Ewyas Harold May Fair, a travelling fair, connected to St Ethelbert's Fair in Hereford. Parish Council records show that the Fair was a famous attraction during the nineteenth century (people came by rail) but its origins probably date back to medieval times when Ewyas Harold was a substantial Norman borough.	walls, hedges or fences. The western boundary of the site adjoins the Dulas Brook. The site is not an extensive tract of open land.
G10/4 – Oakbrook Close, Ewyas Harold,	A small local green space on a recently developed housing estate. The space provides a safe play area for children, close to their homes, in a location some distance from the Recreation Ground.	A small local green space providing valuable amenity and play space for local residents.	The site is local in character being set out as a small open space with defined boundaries. The site is not an extensive tract of open land.
G10/5 - Elmdale, Ewyas Harold	A small area of grassed open	A small local green space	The site is local in character being

Local Green Space	Proximity to local community	Demonstrably special	Local in character, not an extensive tract of open land
	space on an existing housing estate. This provides an informal play area, close to their homes, for children who live in a location some distance from the Recreation Ground.	providing valuable amenity and play space for local residents.	set out as a small open space with defined boundaries. The site is not an extensive tract of open land.

POLICY G11 – COMMUNITY INFRASTRUCTURE LEVY

Community Infrastructure Levy (CIL) made available to the Parish Councils will be used by the Parish Councils in accordance with the Community Infrastructure Levy Regulations.

The Parish Councils will use their existing decision-making structures to ensure that local people are involved in identifying projects and establishing priorities. In Ewyas Harold, this will be the Ewyas Harold Group Parish Council Action Plan.

In all cases, priorities will be reviewed annually. Where proposed projects cross parish boundaries, the relevant parishes will consult local people jointly.

Background/Justification

- 4.22 The Community Infrastructure Levy (CIL) is a levy that Herefordshire Council can charge on new developments in the County. The money raised can be used to support development by funding infrastructure that the council, local community and neighbourhoods want.
- 4.23 At the moment, Herefordshire have developed a preliminary draft charging schedule which introduces charge variations by geographical zone within its area, by land use, or both. Some of the levy will be paid directly to parish councils to pay for projects identified by local

- communities. In neighbourhoods with a neighbourhood development plan this will be 25% of the total CIL raised by Herefordshire Council in that particular parish.
- 4.24 The amount of CIL raised will be dependent on the level of development liable to pay the levy in each parish. To ensure that local people are involved in identifying suitable projects and establishing priorities the Parish Councils will use their existing decision-making structures. For example, in Ewyas Harold, this will be through reviews of the Ewyas Harold Group Parish Council Action Plan.
- 4.25 In all cases, priorities will be reviewed annually. Where proposed projects cross parish boundaries, the relevant parishes will consult local people jointly.

Abbeydore and Bacton

5.1 This section of our Neighbourhood Development Plan sets out the Vision, Key Issues, Objectives and Policies for Abbeydore and Bacton.

Vision

5.2 The rural character of Abbeydore and Bacton is conserved until 2031 and beyond. New development is integrated into the rural setting of the area and has minimal impact on the area's setting and fragile environment. All development that takes place will have been supported by being essential to support the needs and functioning of the local community.

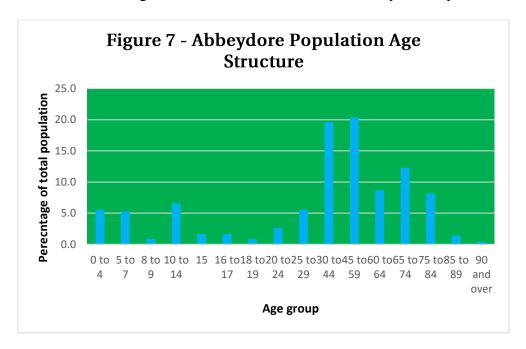


Dore Abbey (Geoffrey Hollom)

Key Issues

5.2 The following key issues have been identified for Abbeydore and Bacton:

- The need for suitable market and affordable housing to allow local people to continue to live locally.
- The need to provide opportunities for small-scale local businesses, including tourism, to establish and thrive.
- The need to ensure that all development proceeds in such a way as to conserve the rural character of the parishes, and the integrity of the natural environment with particular regard to protected and endangered wild species.
- The need to conserve buildings and sites of heritage importance, including those on the National Heritage List for England, and Herefordshire Council's Monuments Record such as Dore Abbey, Bacton Church, both Abbeydore and Bacton Village Halls; and buildings associated with the Golden Valley Railway line.



- 5.3 There is a desire to see that any development in the Abbeydore area includes measures to contribute to traffic calming on the B4347 through the village.
- 5.4 A majority of the local community are concerned that there are insufficient facilities for young people in the immediate locality. Any plans to develop such facilities would be welcome but it should also be noted that demand is likely to be relatively small, due to the small population and demographic of the parishes.
- 5.5 There is strong local support for a cycle path through the parishes. Two suggestions for routes are either along the old Golden Valley Railway line or along the Herefordshire Way.
- 5.6 Response to the Abbeydore and Bacton neighbourhood plan questionnaire has shown overwhelming support for the retention of the Parish's quiet, rural character. There is considerable support for the

- area's inclusion in any future Black Mountains/Golden Valley Area of Outstanding Natural Beauty.
- 5.7 Abbeydore and Bacton is blessed with a beautiful landscape, enhanced by views to the majestic Black Mountains, Orcop Hill, the Skirrid, and the iconic view northward up the Golden Valley to the spire of Peterchurch. From Bacton, the view over Paradise Wood to Holling Grange and beyond is incomparable, and from the Cockyard, the Grey Valley's tranquillity is very special. This landscape is integral to the character of the Parish and must not be impaired.

Objectives

- 5.9 To attain our Vision and address these key issues we have identified two objectives for Abbeydore and Bacton:
 - **OBJECTIVE 1** To ensure that the housing and employment needs of the local community are met in such a way that minimises the impact of development on the rural nature of the parishes.

OBJECTIVE 2 – To control and guide how new development is designed and integrated in to the existing fragile rural setting of Abbeydore and Bacton.

Policies for Abbeydore and Bacton

Housing

- 5.10 The Herefordshire Local Plan Core Strategy identifies the villages of Abbeydore and Bacton as being "other settlements where proportionate housing is appropriate". Whilst the neighbourhod plan consultations indicated there are a small, but significant number of people who have identified a need for more housing for family and workers over the next 25 years it is important that the NDP is in line with the Core Strategy and that any new development is appropriate to the size, role and function of the villages of Abbeydore and Bacton.
- 5.11 The majority view is that any new housing in the two villages should focus on small to medium sized family houses. The intent being to provide housing for those who wish to live and work in the community and which blends in with the current housing stock.

5.12 The overwhelming view is that any development should be in keeping with the local environment. This includes, but is not restricted to, using red brick or Herefordshire stone for the primary building material; no disproportionally large properties; suitable screening be used where possible, to ensure the character of the landscape is maintained. There is also a majority in the community in favour of domestic solar panels being fitted to properties.

POLICY AB1 – NEW HOUSING DEVELOPMENT IN ABBEYDORE AND BACTON VILLAGES

New housing to meet local needs will be supported within the villages of Abbeydore and Bacton when it is appropriate and proportionate to the size, role and function of the existing villages. To ensure this is managed appropriately proposals must satisfy the following criteria:

- a. Be within or immediately adjacent to the existing main built-up area of the villages;
- b. Be a small-scale development of 1 and 2 homes;
- c. Cumulatively such development does not lead to the erosion of the villages existing character and setting;
- d. Re-use previously developed land, where possible;
- e. They enhance the character of the area;
- f. Do not lead to isolated homes, detached from the main village in the open countryside;
- g. They are of good, sustainable design appropriate to its local context;
- h. Where appropriate measures are included to mitigate any identified traffic impact on the B4347; and
- i. They protect and enhance the surrounding environment and rural landscape.

Background/Justification

5.13 The Neighbourhood Development Plan brings together a number of parishes under Policy RA2 of the Core Strategy. The closely linked settlements of Ewyas Harold and Pontrilas, with the Neighbourhood Area's main facilities and services, will be the main focus of proportionate housing development.

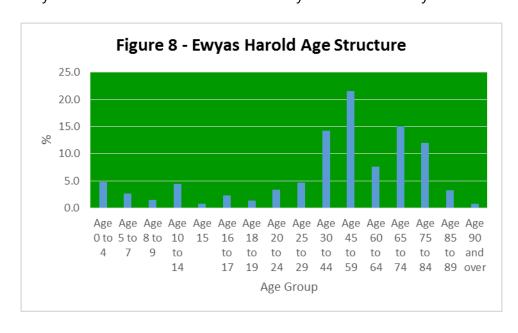
- 5.14 Abbeydore and Bacton are identified in the Core Strategy under Policy RA2 *Housing in settlements outside Hereford and the market towns* as settlements where proportionate new housing development is considered to be appropriate.
- 5.15 To support this strategic policy aim, the Neighbourhood Development Plan focusses development in Ewyas Harold and Pontrilas and seeks a lower level of growth in the smaller, dispersed settlements with very limited facilities and services.
- 5.16 This approach is in line with the guidance contained in para. 4.8.21 of the Core Strategy, where, in parishes with more than one settlement, the Neighbourhood Development Plan should have the flexibility to apportion the indicative housing target between the various settlements concerned.
- 5.17 The criteria based Policy AB1 will, therefore, be used to manage planning applications for future housing growth in the villages of Abbeydore and Bacton.
- 5.18 This approach is considered to be the most appropriate: given the requirements of strategic planning policy to focus development in the larger settlements; the very limited nature of existing development; and the dispersed nature of built development in Abbeydore and Bacton. This combination of strategic planning policy and physical form has also resulted in other options for management for future growth in Abbeydore and Bacton being rejected. Primarily, these are definition of settlement boundaries or site allocations. Settlement boundaries for Abbeydore and Bacton would be difficult to define and the result would be crude and inflexible and could result in over-development that potentially reduces the character of the two villages and the area's landscape quality.
- 5.19 In terms of site allocations, no data is available from the Herefordshire Strategic Housing Land Availability Assessment (SHLAA) 2012 and the Site Allocations Herefordshire Housing Land Assessments 2015.
- 5.20 The "do nothing" option is not considered appropriate given national planning and strategic planning policy support for housing growth.
- 5.21 The criteria based approach in Policy BA1 is, therefore, the best option for achieving sustainable development in Abbeydore and Bacton whilst supporting the overall indicative housing target for the Neighbourhood Development Plan Area (Table 1).

Ewyas Harold, Dulas, Llancillo and Rowlestone

6.1 This section of the Neighbourhood Development Plan sets out the Vision, Key Issues, Objectives and Policies and Proposals for Ewyas Harold, Dulas, Llancillo and Rowlestone.

Aims

- 6.2 The following aims have been identified:
 - To work with neighbouring parishes towards a joint vision of a sustainable future for our rural communities.
 - To move the school to a larger, and more accessible site as requested by residents and the Governors of Ewyas Harold Primary School.



- To protect the sustainability of services, shops, businesses and the transport network, in and around, Ewyas Harold, and to foster the main village's viability through the appropriate development of a vibrant social and economic infrastructure.
- To ensure housing provision meets local needs, and to support housing development based on an agreed figure that takes into account current planning commitments and windfall.
- To enhance the rural village character of Ewyas Harold, and promote the aims of the Ewyas Harold Design Statement.
- To protect the quiet rural character of areas outside the settlement boundary of Ewyas Harold, and the rural parishes of Rowlestone, Llancillo and Dulas.
- To improve all aspects of road safety and maintenance, including pedestrian crossing and pavement provision, to create a safe roadscape.
- To reduce traffic congestion in Ewyas Harold village centre, School Lane and Dark Lane.
- To protect the environment of Ewyas Harold village by ensuring the viability of drains, the current flood protection, and sewerage provision.
- To support sports and outdoor activities for all age groups.
- To foster arts and educational activities.
- To improve the local transport network.



Ewyas Harold Shop and Post Office (Liz Overstall)

Key Issues

6.3 These aims have been identified in response to the following key issues:

- Size of individual housing developments: To protect the rural nature of Ewyas Harold village, residents have stated that new residential development should be limited in size. In the Ewyas Harold Parish Plan (2012); 29% of residents preferred single housing developments of 1-5 homes; 30% preferred developments of 6 10 homes; and 21% preferred developments of 11-20 homes.
- Encouraging a community of mixed age groups: In the Ewyas Harold Parish Plan (2005), residents said they did not wish to live in a retirement village. In the Ewyas Harold Parish Plan (2012) they asked developers to provide a range of different sized housing, to encourage a community of mixed age groups.
- Design and build quality: Development should take account of the objectives of the Ewyas Harold Village Design Statement, and display high standards of construction, design and sustainability.
- Rural parish character: The quiet rural nature of the parishes of Dulas, Llancillo and Rowlestone is felt to be under threat and residents have asked in their Parish Plan, that it should be respected and protected.
- Rural Parish Housing needs: To support development to meet local needs where it does not compromise the quiet rural nature of the parish, and where it complies with Policy RA3 of the Core Strategy.
- Rural Village character: Development should seek to enhance the rural village character of Ewyas Harold, taking account of the aims of the Ewyas Harold Village Design Statement. Protection should be given to assets listed on the National Heritage List for England and Herefordshire Council's Monument Record as well as valued green spaces, views and semi-natural wild areas in the parishes.



Ewyas Harold Primary School (Liz Overstall)

- Overcrowded school: Residents are afraid that extra housing development will place intolerable burdens on Ewyas Harold Primary School which is already over-crowded. The problem cannot be solved by further building on site, as the school site is too small for the number of children attending at present.
- parents dropping off and picking up their children by car creates road safety and access problems, immediately around the school, and, in nearby roads. Residents fear that emergency services would be unable to reach them at busy times of the day because of congestion. The school has tried to relieve the congestion: by encouraging children to walk to school; and setting up pedestrian School Crocodiles. This has had limited success as the main problem is the absence of pavements and the extremely narrow nature of Dark Lane. A one-way system has been considered, but this met with opposition by residents.

 arger, and more accessible site should be found for the school, as a matter of urgency.
- Flooding, drainage and sewerage: Residents point to regular flooding due it is considered to inadequate drainage and flood prevention measures. Sewerage has been forced on to the road by floodwater in Elm Green Road. Checks with service providers show that these outages have not been recorded.
- **Buses:** Residents complain of poor bus service provision. The bus timetable is limited and does not serve all age groups.
- Rail link: The long-term objective of re-opening the Pontrilas Railway Station should be promoted, with the aim of reducing road use and for the wider economic benefit of south west Herefordshire.



Pontrilas Rail Halt (Liz Overstall)

- **Sport and Recreation:** The Recreation Ground in Ewyas Harold is highly valued and much used. There are requests for more sporting provision, but no land to accommodate this. Dog walkers are often in conflict with sports activities on the Recreation Ground. More land for recreation should be sought, as a long-term objective.
- Further education, recreation, art and culture: to support the various halls that provide facilities for meetings, and to encourage the provision of cultural and educational events.

Objectives

6.4 To attain our Vision and address these key issues the following objectives have been identified for Ewyas Harold, Dulas, Llancillo and Rowlestone:

OBJECTIVE 1 - To ensure local housing needs are met in Ewyas Harold, and to support housing development in line with the Core Strategy taking into account current planning commitments and windfall.

OBJECTIVE 2 – To support housing development in Dulas, Llancillo and Rowlestone that meets purely local needs; does not compromise the quiet rural nature of the parish; and complies with Core Strategy Policy RA3.

OBJECTIVE 3 – To promote the Ewyas Harold Design Statement objectives, and to encourage all development to be appropriate, and of high quality design; achieving the best sustainable development standards available at the time.

OBJECTIVE 4 – To improve service provision, and develop Ewyas Harold as the main service centre in south west Herefordshire. This will include (but is not limited to) developing health and well-being services; bus and transport services; encouraging shops and commercial businesses; assisting B&B and other tourist related development.

OBJECTIVE 5 — To redevelop the former Catholic Church of St John Kemble for use as a Community Health and Wellbeing Centre

OBJECTIVE 6 – To use development agreements/funding to finance the improvement of Trappe House corner on the Abbeydore Road. This will provide a safe pedestrian crossing, with adequate pavements on all sides, and appropriate traffic calming measures.

OBJECTIVE 7 – To improve pedestrian access across the A465 between Ewyas Harold and Pontrilas villages.

OBJECTIVE 8 – To work with Herefordshire Council to improve the vehicular turning on/off the A465, at the junction with the Rowlestone Road.

OBJECTIVE 9 – To improve road, cycleway and pavement facilities to a standard that enables children to walk and cycle safely to school, thus safeguarding the system for the use of the whole community.

OBJECTIVE 10 – To improve facilities for families with young people and children in Ewyas Harold to encourage young families to live in the village.

Policies and Proposals for Ewyas Harold, Dulas, Llancillo and Rowlestone

Housing

6.5 The Herefordshire Local Plan Core Strategy identified Ewyas Harold as a "main focus" for proportionate housing development. Rowlestone, along with Abbeydore and Bacton, is identified as a settlement where proportionate housing may be appropriate. All the other settlements in the parish are considered to be countryside where new housing development will be strictly controlled.



The redundant parish church at Dulas (Liz Overstall)

POLICY EH1 – HOUSING IN THE VILLAGE OF EWYAS HAROLD

Within the defined settlement boundary for Ewyas Harold village, see the Ewyas Harold Policies Map (Figure 9), new housing development proposals will be supported when they:

- a. Re-use previously developed land, where possible;
- b. Are appropriate to the size, role and function of the village;

- c. Provide a range and mix of house sizes, types and tenures;
- d. Enhance the character of the area, by being in accordance with the design policy in this plan, and taking account of guidance in the Ewyas Harold Village Design Statement;
- e. Do not increase traffic congestion, encourage on-street parking, or jeopard road safety.
- f. Do not lead to the loss, damage or detriment of existing community facilities, Local Green Space or assets on the National Heritage List for England and Herefordshire Council's Monuments Record;
- g. Do not lead to the loss of local employment opportunities, including tourism;
- h. Are not at significant risk of flooding and they can demonstrate they will not increase the risk of flooding elsewhere; and
- i. Where applicable, they provide appropriate affordable housing when assessed against Core Strategy Policy H1.

Proposals for development beyond the settlement boundary will only be supported when:

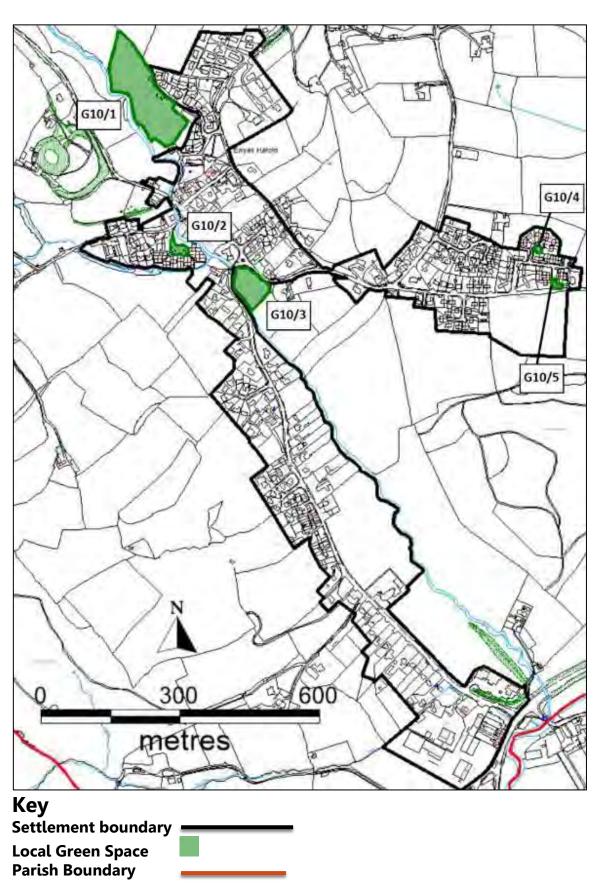
- j. They adjoin the settlement boundary;
- k. They can be easily integrated into the wider village and rural environment;
- l. There are no alternative previously developed land sites within the settlement boundary; and
- m. They also meet criteria b to i above.

Background/Justification

- 6.6 Ewyas Harold is identified in the Herefordshire Core Strategy as a village that will be the main focus for proportionate housing development.
- 6.7 This policy will be used to assess new housing development proposals in Ewyas Harold village. Various options were considered and consulted upon during the development of this Neighbourhood Development Plan. It has been decided that the most appropriate course of action for the future is to retain the settlement boundary approach originally used in the Herefordshire Unitary Development Plan (UDP). This will allow future development to be controlled in an appropriate manner so

- that it does not lead to disproportionate growth beyond the existing settlement boundary, whilst allowing landowners and developers to bring forward suitable, proportionate development when it is in line with the criteria defined in Policy EH1.
- 6.8 The revised settlement boundary is shown in Figure 9 Ewyas Harold Policies Map. This boundary has been drawn using advice contained in Herefordshire Council's Neighbourhood Development Planning Guidance Note 20: *Guide to Settlement Boundaries*. The defined settlement boundary includes existing, large planning permissions.
- 6.9 Given the high level of commitments that already exist within the Neighbourhood Development Plan Area, more than 70% of the target being met (Table 1), the approach set out in Policy EH1 will provide sufficient flexibility to meet the Core Strategy's indicative growth target. The 70% level of commitments, over 75% of which are in Ewyas Harold, have been achieved with the UDP settlement boundary in place and through windfalls. With 14 years of the plan period remaining, Policy EH1 will be used to manage future housing proposals as they come forward and provides a suitable framework to support housing growth to meet the indicative housing growth target for the Neighbourhood Development Plan Area.
- 6.10 In terms of site allocations, data from the *Herefordshire Strategic Housing Land Availability Assessment (SHLAA) 2012* and the *Site Allocations Herefordshire Housing Land Assessments 2015* show that most assessed sites adjoining the settlement boundary have no potential for housing development up to 2031.
- 6.11 The "do nothing" option is not considered appropriate given national planning and strategic planning policy support for housing growth.

Figure 9. Ewyas Harold Policies Map (Ewyas Harold Group Parish Council Licence Number 100055482)



POLICY EH2 – NEW HOUSING DEVELOPMENT IN ROWLESTONE VILLAGE

New housing development to meet local needs will be supported within the village of Rowlestone when it is appropriate and proportionate to the size, role and function of the existing village. To ensure this is managed appropriately proposals must satisfy the following criteria:

- a. Be within or immediately adjacent to the existing main built-up area of the village;
- b. Be a small-scale development of 1 or 2 homes;
- c. Cumulatively such development does not lead to the erosion of the villages existing character and setting;
- d. Re-use previously developed land, where possible;
- e. It enhances the character of the area;
- f. It will not lead to isolated homes, detached from the main village in the open countryside;
- g. The proposed homes are of high quality sustainable design appropriate to their surrounding context; and
- h. They protect and enhance the surrounding environment and rural landscape.

Background/Justification

- 6.12 Rowlestone is identified in the Herefordshire Local Plan Core Strategy as a village where proportionate new housing development will be considered.
- 6.13 The Neighbourhood Development Plan brings together a number of parishes, under Policy RA2 of the Core Strategy. The closely linked settlements of Ewyas Harold and Pontrilas, with the Neighbourhood Area's main facilities and services, will be the main focus of proportionate housing development.
- 6.14 Rowlestone is identified in the Core Strategy under Policy RA2 "Housing in settlements outside Hereford and the market towns" as a settlement where proportionate new housing development is considered to be appropriate.
- 6.15 To support this strategic policy aim, the Neighbourhood Development Plan focusses development in Ewyas Harold and Pontrilas and seeks a lower level of growth in the smaller, dispersed settlements, such as Rowlestone, that have very limited facilities and services.

- 6.16 This approach is in line with the guidance contained in para. 4.8.21 of the Core Strategy, where, in parishes with more than one settlement, the Neighbourhood Development Plan should have the flexibility to apportion the indicative housing target between the various settlements concerned.
- 6.17 The criteria based Policy EH2 will, therefore, be used to manage planning applications for future housing growth in the village of Rowlestone.
- 6.18 This approach is considered to be the most appropriate: given the requirements of strategic planning policy to focus development in the larger settlements; the very limited nature of existing development; and the dispersed nature of built development in Rowlestone. This combination of strategic planning policy and physical form has also resulted in other options for management for future growth in Rowlestone being rejected. Primarily, these are definition of settlement boundaries or site allocations. Settlement boundaries for Rowlestone would be difficult to define and being so crude and inflexible could result in over-development that potentially reduces the character of the two villages and the area's landscape quality.
- 6.19 In terms of site allocations, no data is available from the Herefordshire Strategic Housing Land Availability Assessment (SHLAA) 2012 and the Site allocations Herefordshire Housing Land Assessments 2015.
- 6.20 The "do nothing" option is not considered appropriate given national planning and strategic planning policy support for housing growth.
- 6.21 The criteria based approach in Policy EH2 is, therefore, the best option for achieving sustainable development in Rowlestone whilst supporting the overall indicative housing target for the Neighbourhood Development Plan Area (Table 1).

Housing Design and Sustainability

POLICY EH3 - HOUSING DESIGN IN EWYAS HAROLD AND ROWLESTONE

Where housing development meets the key development principles in Policies EH1 and EH2 it will be supported when:

- a) It maintains the integrity and sustainability of the rural environment by safeguarding natural horizons, views and open spaces;
- b) Hard standing is kept to a minimum;
- c) Designs make use of local materials, respecting the Ewyas Harold Village Design Statement recommendation to support modern innovation that respects local character;
- d) Designs take account of existing roof lines, and respect existing buildings, and the historical development of the village;
- e) Designs use recycled old stone tiles as roofing material, to provide habitat for rare bryophyte, *Grimmia ovalis*, and other wildlife.
- f) Density and plot ratios respond to the different character areas of the village spacious at the village edges; more densely developed in the village centre;
- g) Housing development is on the village edge it should be suitably landscaped with native tree species and hedges;
- h) Developers can demonstrate that care has been taken to provide adequate lighting, using systems designed to prevent obtrusive lighting nuisance, control light pollution and reduce lighting energy consumption; and
- i) The proposal uses existing site features in a sympathetic manner, including trees, stone walls, watercourses and open spaces.

6.22 Policy EH3 seeks to promote quality design in Ewyas Harold and Rowlestone villages. It has been developed after assessing the key characteristics of what makes the village distinctive and develops from work undertaken previously on the Ewyas Harold Village Design Statement.

POLICY EH4 – DEVELOPMENT AFFECTING HIGHWAYS AND STREETSCAPES

- improve and enhance the highways and streetscapes in Ewyas Harold development proposals will be required, where appropriate, to:
 - a) Maintain and improve views and vistas within the village;
 - b) Maintain, improve and create high quality public spaces, semi-natural wild spaces and wildlife habitats;
 - c) Include footways and footpaths and by providing safe pedestrian road crossings where required;
 - d) Includes links to existing footways and footpaths;
 - e) Make provision for off-street car parking;
 - f) prove safety for all highway users;
 - g) Use appropriate local materials and planting to maintain village character;
 - h) Include measures to reduce speeding of vehicles;
 - i) Include suitable lighting; and
 - j) Where signage and street furniture is used, this should avoid unnecessary duplication, be of high quality and not lead to clutter.

6.23 Policy EH4 has been developed from earlier work in the Ewyas Harold Village Design Statement. This policy will allow new development proposals to be assessed for both their impact on traffic and highway safety but also for the contribution they will make to the quality of the built environment, and, in particular, for the way they include measures that seek to avoid the further urbanisation of that environment. Taken together, this approach will allow the plan to support the maintenance of an overwhelmingly rural environment.

POLICY EH5 - EWYAS HAROLD PRIMARY SCHOOL

Proposals for a new primary school in Ewyas Harold parish will be supported. To ensure such development is sustainable it should meet the following criteria, it is:

a) Of high quality and sustainable design;

- b) Within or on the edge of the settlement boundary;
- c) In close proximity to existing houses;
- d) Located so as to prevent vehicle congestion in the centre of the village and to permit safe movement of school traffic at all times;
- e) Designed to incorporate facilities for children, parents, staff and other users to walk and cycle to the site;
- f) Capable of incorporating safe, off-road (where possible) pick-up/drop-off space for cars;
- g) Of suitable access and turning facilities for buses and coaches;
- h) Well related to public transport services and facilities and the A465;
- i) Designed to include suitable car parking for staff and visitors:
- j) Suitable for wider community use;
- k) Not at risk of flooding and, where necessary, incorporates suitable mitigation measures; and
- Where relevant, any planning application includes an assessment of the impact on the Dulas Brook Special Wildlife Site, and, where necessary, includes suitable mitigation measures.

6.24 The Governors of Ewyas Harold Primary School have discussed moving the school to a larger, more appropriate site in meetings since 2013. A preferred site to the north of the Memorial Hall was identified. In a letter to the NDP Steering Group the Governors say:

"In identifying a preferred site for a new school building, the Governors considered several options and came to the conclusion that the field on the north side of the Memorial Hall (on the left when facing the front of the hall), was the best. It was decided that the site chosen offered outstanding advantages that could not be met by the others, specifically by reducing traffic congestion up through the village and alleviate the parking difficulties in and around the current site."

6.25 The owner of the site in a response on the Neighbourhood Development Plan has indicated that such a use may be acceptable to them on this site, possibly with some associated housing development.

- 6.26 The Regulation 14 consultation version of the NDP sought to help deliver this aspiration by including the preferred site as a site allocation. However, the impact of potential flooding on the site raised by the Environment Agency necessitated a further study of this issue. After considering the conclusions of this study it has been decided that the NDP will not allocate a specific school site but will use Policy EH5 and the criteria that it identifies to assess any planning application for a future school. In this way, the school will remain an integral part of local life.
- 6.27 The new school site should be sustainable, large enough to permit outdoor activities and to allow for growth in numbers of children. The school should cater for Nursery to Year 6 pupils and community use. Two form entry throughout the school to allow for growth will be needed.
- 6.28 The school site should be located so as to enable parents and children to walk and cycle safely to school. It should also be located with good access to transport links such as the A465 and local bus routes.
- 6.29 The site should permit generous temporary access/parking for parents to drop-off and pick-up children in safety, taking account of possible future growth factors. This should include access and turning for buses and coaches.
- 6.30 The new school site should be located so as to prevent vehicle congestion in the centre of the village, and to permit the safe movement of school traffic at all times.
- 6.31 The school site should provide ample parking for staff, and visitors taking growth factors into account.
- 6.32 Herefordshire Council is currently undertaking a *School Estates Review*. The approach outlined in this Neighbourhood Development Plan will be put forward as a key input into this Review and will be a key factor in the selection of any final site.

POLICY EH6 – EWYAS HAROLD LOCAL CENTRE

Ewyas Harold's role as a local centre will be enhanced by protecting valuable services and facilities. When considering proposals, the following criteria will be applied:

- a. The change of use of shop, pub, post office or other community facilities to residential uses will not be supported unless equivalent, or better, replacement provision for the facility to be lost is made elsewhere within the settlement boundary.
- b. Development proposals for new, expanded or improved retail, commercial and community facilities will be supported when:
 - i. They do not have a significant adverse impact on residential amenity;
 - ii. They enhance the character of the immediate surrounding area and wider village; and
 - iii. problems.

Ewyas Harold is a key local centre providing valuable local services to wide area.

To ensure that this important function is maintained and enhanced, where possible, existing facilities will be protected from inappropriate development; and proposals for new, expanded or enhanced facilities will be encouraged.

7

Kentchurch

7.1 This section of the Neighbourhood Development Plan sets out the Vision, Key Issues, Objectives and Policies for Kentchurch, including Pontrilas village.

Vision

7.2 The vision for Kentchurch in 2031 is to conserve the rural nature of the parish of Kentchurch. To that end all development should proceed in a way that minimises impact on the environment and adjoining parishes. Development will be encouraged that supports the local community, including suitable provision of housing, small-scale local business and the development of appropriate infrastructure to support these enterprises.



Pontrilas (Liz Overstall)

Key Issues

- 7.3 The following key issues have been identified for Kentchurch:
 - The need for suitable housing to allow local people to live locally.
 - The need to provide opportunities for small-scale local businesses, including tourism, to establish and thrive.
 - The need to ensure that all development takes place in such a way as to conserve the rural character of the parish.
 - The need to conserve buildings and sites of heritage importance, including but not restricted to Kentchurch Church, Kentchurch Court, Pontrilas Court and all open spaces and countryside.



Kentchurch Court Garden (Liz Overstall)

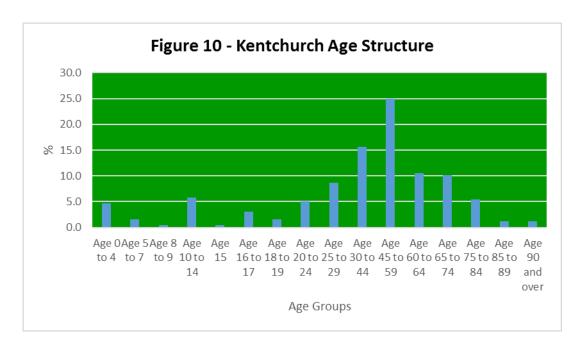
Objectives

- 7.4 To attain this Vision and address these key issues we have identified two objectives for Kentchurch:
 - **OBJECTIVE 1** To ensure that the housing and employment needs of the local community are met in such a way that minimises the impact of development on the rural nature of the parish.
 - **OBJECTIVE 2** To control and guide how new development is designed and integrated in accordance with the wishes of the local community and clearly highlight all areas where special consideration needs to be given.

Policies for Kentchurch

Housing

7.5 Pontrilas is identified in the Core Strategy as a "main focus of proportionate housing development". Unlike the other villages in the Neighbourhood Area, Pontrilas is classed in the Herefordshire Local Plan Core Strategy as being in the Ross-on-Wye Housing Market Area. This HMA has a 14% growth target 2011-2031.



7.8 The following policy will be used to manage this future development.

POLICY K1 – HOUSING DEVELOPMENT IN THE VILLAGE OF PONTRILAS

Within the village of Pontrilas new housing development proposals will be supported when they:

- a. Re-use previously developed land, where possible;
- b. Are appropriate to the size, role and function of the village;

- c. Provide a range and mix of house sizes, types and tenures;
- d. Enhance the character of the area, and are in line with Policy G2 of this plan;
- e. Do not increase traffic congestion, do not lead to additional on-car street parking, or jeopardise road safety.
- f. Do not lead to the loss, damage or detriment of existing community facilities, green space or assets listed on the National Heritage List for England and Herefordshire Council's Monuments Record;
- g. Do not lead to the loss of local employment opportunities, including tourism;
- h. Are not at significant risk of flooding and they can demonstrate they will not increase the risk of flooding elsewhere; and
- i. They provide appropriate affordable housing when assessed against Core Strategy Policy H1.

Proposals for development beyond the village will only be supported when:

- j. They adjoin the existing built-up area of the settlement;
- k. They can easily be integrated in to the wider village and rural environment:
- l. There are no allocated or brownfield sites within the settlement boundary; and
- m. They meet criteria b to i above.

Background/Justification

Pontrilas is identified in the Herefordshire Local Plan Core Strategy as falling within the Ross on Wye Rural Housing Market Area and is a settlement that will be considered a main focus suitable for proportionate housing development.

Policy K1 will be used to assess new housing development proposals in Pontrilas village. Various options were considered and consulted upon during the development of this Neighbourhood Development Plan: site allocations; settlement boundary; criteria based approach; and do nothing or leave matters to the Site Allocations Plan.

Given the nature of constraints in the village: the rail line to the south east; Pontrilas Court to the west; and much of the northern boundary of the village lying in Flood Zone 3. both site allocations, and settlement boundary options were considered to be inappropriate for Pontrilas. In both cases it is considered they would result in land being considered in principle suitable for development when more detailed work, more appropriate at planning application stage, should be undertaken before the principle of development is established.

Given the high level of commitments that already exist within the Neighbourhood Development Plan Area, more than 70% of the target met (Table 1), the approach set out in Policy K1 will provide sufficient flexibility to meet the Core Strategy's indicative growth target. With 14 years of the plan period remaining, 11 windfalls have already come forward in Pontrilas. Policy K1 will be used to manage future housing proposals as they come forward. The Policy provides a suitable framework to support housing growth to meet the indicative housing growth target for the Neighbourhood Development Plan Area.

In terms of site allocations, data from the Herefordshire Strategic Housing Land Availability Assessment (SHLAA) 2012 and the Site Allocations Herefordshire Housing Land Assessments 2015 show that most assessed sites adjoining the settlement boundary have no potential for housing development up to 2031.

The "do nothing" option is not considered appropriate given national planning and strategic planning policy support for housing growth.

8

How to comment on this document

8.1 This is the submission Draft of the Abbeydore and Bacton Group, Ewyas Harold Group and Kentchurch Neighbourhood Development Plan. The plan is being consulted on for six-weeks under Regulation 16 of the Neighbourhood Development Plan Regulations... [Note: rest to be inserted after agreeing timescales etc. with Herefordshire]

