2016

Wyeside Neighbourhood Plan



Wyeside Steering Group April 2016

Contents

1	Introduc	etion	5
	1.1	The Five Parishes of Wyeside	5
	1.2	Consultation and Development of Objectives and Policies	6
		Definition of a Policy	7
	1.3	Vision Statement	7
	1.4	Objectives	7
	1.5	Draft Plan Structure	8
2	Why is	a Neighbourhood Plan Important?	9
3	Plan Me	thodology	10
	3.1	Where are we in the Process?	
4	Employ	ment and Demographics	11
	4.1	Key Issues	11
	4.2	Wyeside and the Golden Valley Area	11
	4.3	Aging Population	
		Current Age Profile in the Wyeside Area	
	4.4	Current Employment Opportunities	
	4.5	Employment Growth Projections to 2031	
	4.6	Types of Employment Encouraged	
		Employment Objective 1 – Encourage all Types of Employment	14
		Policy WB01 – New Business Opportunities	14
		Policy WB02 – Retail Development	14
5	Housing	<u></u>	15
	5.1	Key Issues	15
	5.2	Market Overview	15
	5.3	Projected Housing Increase to 2031	15
	5.4	Village Development – Numbers of New Houses	16
		Housing Objective 1 – Involve local people in the decision making process	16
	5.5	Number of Houses on a Development Site	16
		Housing Objective 2 – Limit the number of houses per development site to maintain sca and feel of villages.	
	5.6	Spatial Strategy – Expansion of Village Centres Only	16
		Housing Objective 3 – Developments will be contiguous to the centre of each village	20
	5.7	Number of Bedrooms per House	20
		Current Housing Stock	21
		Housing Objective 4 – Encourage a suitable mix of houses, but mainly two and three bedrooms	21
		Housing Objective 5 – New developments relate directly to the existing built form	21
		Housing Objective 6 – Ensure that development is sensitive to residential amenity and trural environment.	

	5.8	Affordable Housing and Downsizing for Older/Less Able People	21
		Housing Objective 7 – Develop affordable housing where a local need is identified	22
		Housing Objective 8 – Develop retirement homes for older/less able people	22
	5.9	Housing Policies	22
		Policy WH01 – New Housing Development	22
		Policy WH02 – Ensuring an appropriate Range of Tenures, Types and Size of Houses .	23
		Policy WH03 – Affordable Housing	23
		Policy WH04 – Re-use of Rural Buildings	23
		Policy WH05 – Housing in Open Countryside	23
		Policy WHD01 – New Building Design	24
		Policy WHD02 – Change of Use	24
6	Environ	ment & Heritage	26
	6.1	Key Issues	26
	6.2	Introduction	26
		Environment Objective 1 – Comply with the Herefordshire Strategy for Green Infrastructure	27
		Environment Objective 2 – Maintain as an area free of chemicals, airborne noise and li pollution insofar as is practical.	27
	6.3	Heritage Assets	27
		Environment Objective 3 – Protect and enhance the traditional heritage and landscapes	28
	6.4	Natural Environment	28
		Environment Objective 4 – Development will not adversely affect views and vistas valby residents.	
		Environment Objective 5 – Protect green spaces	29
	6.5	River Wye Special Area of Conservation (SAC)	29
	A	Environment Objective 6 – New development should not be permitted within 100 metr the River Wye SAC	
	6.6	Flooding	30
		Environment Objective 7 – New development should not be permitted in Flood Zones 3.	
	6.7	Energy Conservation	32
		Environment Objective 8 – Solar panels farms will be permitted where they are in compliance with the environmental policies below	32
		Environment Objective 9 – Encourage and engage in both conserving and producing renewable energy, where environmental policies are met.	32
	6.8	Environment and Heritage Policies	32
		Policy WE01 – Environmental Restrictions on Development	32
		Policy WE02 – Landscape Design Principles	33
		Policy WE03 - Protecting Local Green Spaces and Important Views	34
		Policy WE04 – Renewable Energy.	34
7	Facilitie	s and Services	35

	7.1	Key Issues	33
	7.2	Introduction	35
	7.3	Finances	35
	7.4	Current Community and Recreational Facilities	35
		Churches and Village Halls	35
		Facilities Objective 1 – Protect Current Community Facilities	36
		Facilities Objective 2 – Protect Public Houses as a Vital Part of the Community	37
		Recreational facilities – Footpaths, Bridle Paths and Picnic Areas	37
		Facilities Objective 3 – Improve Footpaths.	37
		Facilities Objective 4 – Improve Public Access to the River Wye	38
		Facilities Objective 5 – Promote Wyeside as a Tourist Attraction	38
		Sports grounds and playgrounds	38
		Shops/Post Office	38
	7.5	Transport	38
		Public Transport	39
		Facilities Objective 6 – Protect Current Public Transport Facilities	
	7.6	Improvements in Facilities and Services	39
	7.7	Planning for New/Improved Facilities and Services	40
		Facilities Objective 7 – Provide Additional Community and Recreational Facilities	40
		Transport Services	40
		Facilities Objective 8 – Provide Additional Transport Facilities	40
		Speed Restrictions	40
	7.8	Facilities and Services Policies	41
		Community Register – Retention of Existing Community Facilities	41
		WF01 – Retention of Existing Recreational Facilities	41
		Retention of Existing Transport Facilities	41
		WF02 – Picnic Areas, Improving Footpaths and Access to the River Wye	41
		WF03 – Additional Community and Recreational Facilities	41
8	Conclus	sions	42
	8.1	Employment and Demographics	42
	8.2	Housing	42
	8.3	Environment and Heritage	42
	8.4	Facilities and Services	42

1 Introduction

1.1 The Five Parishes of Wyeside

The Wyeside Neighbourhood Plan incorporates the five rural parishes of Blakemere, Bredwardine, Moccas, Preston-on-Wye and Tyberton to the west of Hereford bound by the River Wye in the north, running east 6.25 miles and south 2.8 miles reference, Figure 1 – The Five Parishes within "Wyeside" showing the parish boundaries, below.

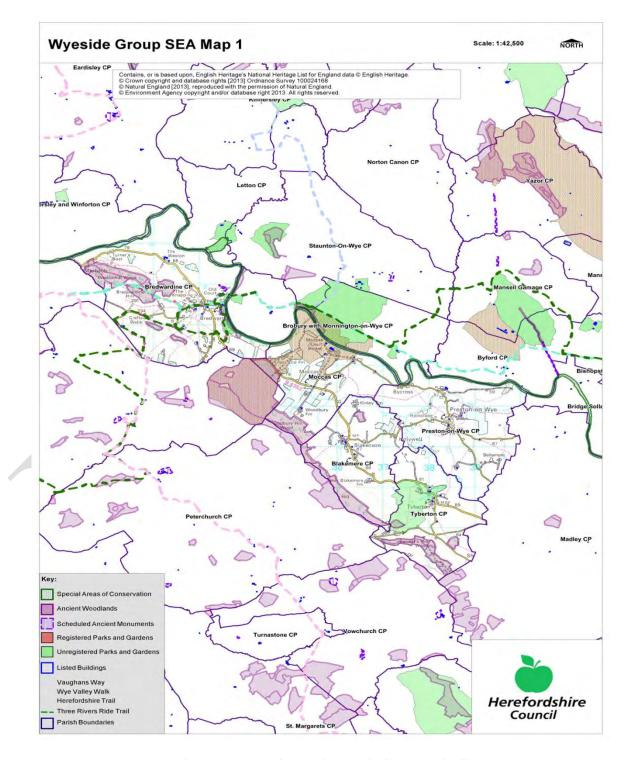


Figure 1 – The Five Parishes within "Wyeside"



The topography includes special areas of conservation, ancient woodlands, scheduled ancient monuments, registered and unregistered parks and gardens, listed buildings, the Wye Valley Walk, Vaughan's Way, the Three Rivers Trail and the Herefordshire Trail.

Herefordshire Council's survey of Estate Agents in 2009 showed property prices in this area to be among the highest in the County second only to Ledbury rural surrounds. These are likely to be factors in driving second home ownership and retirement moves; as is the proximity to the Powys town of Hay-on-Wye.

Wyeside, which for the purposes of housing market assessments is part of the Golden Valley area, enjoys some of the finest landscape in the county, *source* GL Hearn 2012/13.



1.2 Consultation and Development of Objectives and Policies

The objectives and policies set out in Sections 4 to 7 of this plan have been formulated to comply with feedback from public meetings and questionnaire responses to the consultation process, required under Regulation 14 of the Neighbourhood Planning Regulations. Developers should read all of the objectives and policies in each section to ensure that they fully understand the requirements of the plan.

Definition of a Policy

A policy in a neighbourhood plan should be evidence based, clear and unambiguous. It should be

when determining planning applications.

The questionnaire was issued to the residents of Wyeside October/November 2014 and produced a 70% response rate across the five parishes, following the enthusiasm generated by publicity events and workshops at local fetes and public meetings throughout the summer. The questionnaire responses – audit of results - % returns, are set out in Appendix 1. The responses are referenced where appropriate, to particular sections in the plan together with the level of support shown by residents.

A summary table of all the responses to the questionnaire is set out in Appendix 2.

1.3 **Vision Statement**

To ensure that the special characteristics of the villages within the five Parishes that residents know and love, including their rural feel, historic buildings and relationship with the surrounding countryside, are enhanced and protected.

- To promote and encourage small businesses and employment for local people.
- To recognise that modest change can be desirable when there is positive planning to support managed development of a type that is both sustainable and of an appropriate scale.

The term "sustainable" in the Wyeside vision statement has the following meaning;

"Places where people want to live and work, now and in the future. Communities that meet the needs of existing and future residents are financially viable, sensitive to their environment and contribute to a high quality of life".

1.4 **Objectives**

- To encourage and support local enterprise and the creation of job opportunities through appropriate economic development, reference Section 4 Employment and Demographics.
- To promote sustainable development in the five villages of Wyeside by encouraging young working families to live here, reference sections 5 Housing, and 7 Facilities and Services.
- To ensure that new housing provides a suitable range of tenures (owned and rented) which are, types and size of homes both for local people of all ages that wish to continue living here, for incomers and those seeking to downsize within the village centres and their immediate areas, reference Section 5 Housing.
- To ensure that all development is sensitive to residential amenity (protection from unneighbourly extensions that cause overshadowing/loss of light, dominance and loss of privacy) and the rural environment, reference sections 5 Housing, and 6 Environment and Heritage.
- To protect and sustain the rural services, social, recreational and sports facilities, and encourage additional provision where appropriate, reference Section 7 Facilities and Services.
- To involve local people on an ongoing basis in the decision making process for the development and delivery of housing, community and recreational facilities and services, reference sections 5 Housing and 7 Facilities and Services.

1.5 **Draft Plan Structure**

The Draft Neighbourhood Plan is described in the following sections:

Section 2 - Why is a Neighbourhood Plan Important? – This section provides the case for the communities of Wyeside supporting development of a neighbourhood plan.

Section 3 – Plan Methodology – This section sets out the approach used to develop the plan, involve local communities and ensure it reflects their needs and objectives for managed development of the increase in housing required by the Herefordshire County Council Core Strategy for Wyeside to 2031.

In the remaining sections we link predicted employment, housing needs, environment and heritage, facilities and services with the bottom up process of consultation with the residents of Wyeside. Residents' needs and objectives are recorded to ensure that all assumptions in the plan can be monitored and updated to reflect any changes up to 2031.

Section 4 - Employment and Demographics – This section sets out the age profile, current and predicted growth in employment, and economic characteristics of Wyeside.

Section 5 - Housing – This section reviews the current housing stock, the housing market, and the objectives and policies necessary to meet projected demand up to 2031.

Section 6 - Environment and Heritage – This section sets out the topography and natural features of Wyeside and provides an historical context, together with objectives and policies for managing the environment, housing development, heritage buildings and flood concerns.

Section 7 - Services and Facilities – This section identifies existing facilities and services across Wyeside, and sets out proposals for their protection, sustainability and future development.

Section 8 – Conclusion – This section provides an overall plan conclusion.

2 Why is a Neighbourhood Plan Important?

Neighbourhood Plans are a new part of the statutory development planning system. Just as local authorities, such as Herefordshire, can produce development plans to promote, guide and control development of houses, businesses, open spaces and other uses of land. Now so can parish councils by producing neighbourhood plans.

Neighbourhood plans, when complete, form part of the statutory development plan for the area. They will be used to promote and guide what goes where; and, importantly, will be used to help determine planning applications.

The parish councils think this is an important right to exercise, and consequently the parishes of Bredwardine, Blakemere, Moccas, Preston-on-Wye and Tyberton applied to be designated as the "Wyeside" neighbourhood planning body for the areas covered by the five parishes. Herefordshire County Council approved this application in early 2014.

Since designation the five parishes' Wyeside Steering Group has been preparing this Draft Neighbourhood Plan.

A plan that when finalised will give local people more say in the future development of the five parishes of Wyeside.



3 Plan Methodology

The process diagram in Figure 2 below illustrates the key stages for development of a neighbourhood plan.

Process Diagram

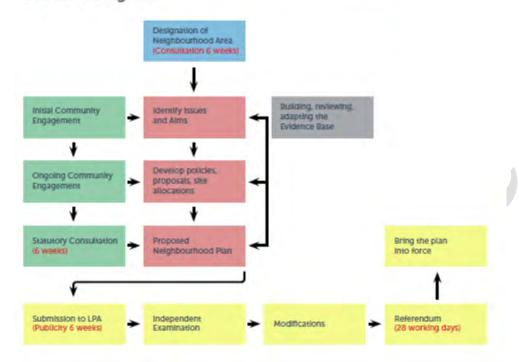


Figure 2 - Neighbourhood Plan Process Diagram

3.1 Where are we in the Process?

The "Designation of Neighbourhood Area" has been completed, as have the "Initial Community Engagement", and "Identify Issues and Aims" from fetes and public meetings. The "Ongoing Community Engagement" process has now ended with completion of the questionnaire phase of consultation.

The "Building, Reviewing and Adapting the Evidence Base" from the questionnaire and earlier identification of issues and aims is now completed and this document represents the latest draft objectives, policies and proposals for delivery of the "Proposed Neighbourhood Plan" from that process.

We are now seeking your comments on this draft plan to complete the "Statutory Consultation" period.

On receipt of your comments we will complete the "Proposed Neighbourhood Plan", submit the plan to the Local Planning Authority (LPA) in this case Herefordshire County Council for independent examination, and carryout any modifications as appropriate.

This will be followed by a referendum of the Wyeside Community to ascertain those in favour of the plan, preparatory to bringing the final plan into force. A "yes" vote in support of the plan from in excess of 50% of people that vote will be required for the plan to be accepted.

4 Employment and Demographics

4.1 **Key Issues**

How can we provide a sustainable future for Wyeside with an aging population?

How can we encourage young people and families to stay and move here as well as those choosing to retire to our beautiful area, ensuring a vibrant future for Wyeside?

4.2 Wyeside and the Golden Valley Area

The Herefordshire County Council commissioned "Local Housing Market Assessment (HMA) Areas Reported in 2012-2013 by GL Hearn. The purpose of the assessment was to produce employment projections, population statistics and housing data and analysis, preparatory to developing the Core Strategy for the County. The seven HMA areas are set out in Figure 3 below. Wyeside sits within the Golden Valley HMA area.



Figure 3 – Herefordshire Housing Market Assessment Areas

The Golden Valley is the most rural of the seven HMA areas to the west of the county bordering Wales, and the only one without a market town.



It has the smallest population of the 7 HMA's – its population was estimated at 6,000 in mid-2011.

4.3 **Aging Population**

In Figure 4 below, the age profile percentages of Wyeside is compared with the national average.

Current Age Profile in the Wyeside Area

Age Group	12	%	17	%	21	%	26	%	36	%	51	%	66	%	>	%	?	%	Total
	to		to		to		to		to		to		to		75		?		
	16		20		25		35		50		65		75						
Blakemere	4	8	1	2	0	0	3	6	7	14	9	18	16	33	9	18	0	0	49
Bredwardine	3	3	3	3	2	2	5	5	21	20	35	33	18	17	18	17	1	1	106
Moccas	3	4	0	0	4	5	1	1	18	23	31	40	9	12	11	14	0	0	77
Preston-on-	6	5	5	4	2	2	7	6	30	24	36	29	27	22	10	8	1	1	124
Wye																			
Tyberton	4	1	1	3	1	3	2	5	10	27	9	24	4	11	4	11	2	5	37
		1																	
Wyeside	20	5	10	3	9	2	18	5	86	22	120	31	74	19	52	13	4	1	393
National Av		6		5		7		13		21		18		8		7			
			_	_	_	_				_									

Source: Wyeside questionnaire data for age profile, based on a 70% response rate which is considered to be reasonably representative of the population.

Figure 4 – Comparison of the Age Profile in the Wyeside Area with National Averages

The Wyeside area percentage of people over 65, at 32% (assuming the questionnaire data is representative) is more than double the national average of 15% and significantly more than the 24.7% for the Golden valley as a whole. GL Hearn has projected an increase in the over 55's for the Golden Valley to 2031, of around 28%. If this increase is applied to Wyeside, over 65's will exceed 40% of the population by 2031.

4.4 Current Employment Opportunities

Historical employment opportunities in Wyeside have been mainly agriculture, food, trades, home based working and crafts and tourism with agriculture and food production being the dominant employers.



The current University of Hereford proposals for an innovation and employment hub, together with the creation of an improved broadband capability offers opportunities for high value knowledge based local employment, which is fundamental to ensuring the long term sustainability of the Wyeside community.

4.5 Employment Growth Projections to 2031

A housing growth target of 12% has been set within the Core Strategy for the Golden Valley HMA based on a predicted growth of 700 jobs up to 2031, representing a 17% growth in employment, which is above the County average of 13%. An analysis of the projected employment growth to 2031 is set out in Figure 5 below.

Considering the sectoral structure of employment, GL Hearn projected the following changes in the occupational profile of the Golden Valley HMA over the period 2011-31.

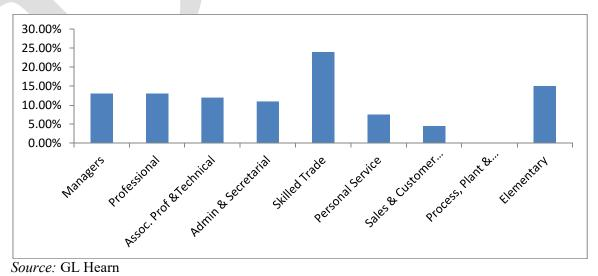


Figure 5 - Projected Change in Occupational Profile for the Golden Valley HMA, 2011-31

The profile overall of expected change in occupations for the Golden Valley, including Wyeside, is structured more towards managerial and professional occupations, as well as skilled trade and elementary occupations. This can be expected to support demand for housing over a range of levels from working-age households.

4.6 Types of Employment Encouraged

Employment activities to be encouraged include traditional and more recent knowledge based opportunities; i.e. agriculture, food production and diversification; tourism related (bed and breakfast/holiday accommodation), public houses, restaurants, shops/cafés and leisure related community services; health and social care; light industrial and/or manufacturing; transport, storage and distribution and knowledge based employment such as financial, technical and professional services; where they comply with employment policy WB01 and WB02 below.

Employment Objective 1 – Encourage all Types of Employment.

Policy WB01 – New Business Opportunities

Employment generating proposals which help diversify the economy in Wyeside will be permitted where they are of an appropriate scale for their location, and meet the following requirements:

- Support and strengthen local food and drink production;
- Support and/or protect the vitality and viability of commercial facilities of an appropriate type and scale such as village shops, garden centres and public houses;
- Support development of trades/crafts;
- Support development of high value knowledge based employment;
- Involve the small scale expansion or extension of existing businesses;
- Promote sustainable tourism (this is a significant earner for Herefordshire, and Wyeside needs to develop this area) proposals of an appropriate scale in accordance with Herefordshire Core Strategy, Employment Land Study 2012, Policy E3 Tourism, and;
- Ensure that the development is of a scale which would not threaten the vitality and viability of a nearby centre, and/or use of which does not adversely affect the amenity of nearby residents, and:
- Ensure that traffic generated by the proposal can be accommodated safely within the local road network which in many cases is single track, and does not result in the need to widen roads or the removal of hedgerows, and that access and parking standards are adequate, and;
- Complies with Wyeside policy WE01 Environmental Restrictions on Development, below.
- That the proposal is on a 'brown field' site or that any proposal for a green field development must:
 - 1. Provide employment for the local community, and;
 - 2. Be accessible by a choice of transport modes with pedestrian access within a reasonable walking distance from one of the Wyeside villages, and;
 - 3. Demonstrate that landscape, environmental and amenity impacts are acceptable.

Policy WB02 - Retail Development

Proposals for small retail development (Class A1under 80 sq. metres floor space) will be permitted subject to compliance with design policies WHD01&2 below, and it being demonstrated that adequate access and parking provision can be achieved.

5 Housing

5.1 **Key Issues**

What sizes of house should be built to facilitate local and young people getting their first house in Wyeside, and making their life here?

How do we encourage young people and families to move here, as well as those choosing to retire to our beautiful area, and ensure a vibrant future for Wyeside?

What types of housing is needed to achieve this and how do we protect the rural environment and maintain the scale and feel of our village centres?

How do we formulate policies in a plan that facilitates the introduction of innovative building materials whilst preserving the look and feel of a rural village?

5.2 Market Overview

The average price of all homes sold in the Golden Valley HMA between April – September 2012 (inclusive) was £220,400, which was 3% above the County average. In total 50% of sales in this period were of detached properties, with no sales of flats/ maisonettes. The HMA contains 2,771 properties representing a moderate 3% of total properties in Herefordshire. Herefordshire Council's survey of Estate Agents in 2009 showed property prices in the Golden Valley to be among the highest, second only to Ledbury rural surrounds, and commanding some of the highest prices in the County.

In 2001, 75.8% of households were owner occupiers, which was above average for the County (70.8%). While levels of private renting were above average (10.6% compared to 9.1% across Herefordshire), the levels of social housing ownership were low; the sector accommodating 7.6% of households compared to 15.2% across Herefordshire.

Second home ownership is significant, representing 3.0% of the housing stock in 2012 – the highest of any of the HMAs. This compares to an average of 0.9% across Herefordshire. In 2012 2.4% of the housing stock was vacant compared to 1.8% across Herefordshire.

5.3 Projected Housing Increase to 2031

The increase in number of houses for the Golden Valley HMA is estimated at 304 dwellings between 2011 and 2031 of which 39, 12% of current estimated housing stock, has been projected as the requirement in Figure 6 below, for Wyeside.

The Five Parishes of Wyeside	Number of Houses	% Growth in Local Plan Core Strategy	Number of New Houses Required to 2031	Housing Completions 2011-2014	Housing Commitments as of 1 April 2014	Balance of Houses to be Built
Blakemere Bredwardine Moccas Preston-on-Wye Tyberton	329*	12	39	0	6	33

^{*} Source: Estimate supplied by HCC from GIS data for the number of houses in Wyeside.

Figure 6 – Projected increase in the number of houses for Wyeside

Note: The Local Property Gazette GIS layer has been used to ascertain how many properties are within each parish at a certain date. This is for the specific purpose of undertaking the calculations to determine proportional growth figures in line with the Core Strategy rural policies. There is the potential for some small margin of error in the calculation as a judgement would need to be made regarding any properties in multi –occupation or sub-divided properties. Similarly there may have been properties counted which appear as dwellings but are not in residential use.

5.4 Village Development - Numbers of New Houses

The majority of responses to "What is the acceptable maximum number of new houses to be developed in each village?" reference Appendix 3 – The maximum number of new houses acceptable by each village to 2031 was:

- Ten new properties were acceptable by the majority in the villages of Bredwardine, and Preston-on-Wye.
- Eight new properties were acceptable by the majority in the village of Moccas.
- Five new properties were acceptable by the majority in each of the smaller villages of Blakemere and Tyberton.

This reasonably supports the Core Strategy requirement for thirty nine new houses of which six are already committed but not yet built for development in Wyeside up to 2031. This information is provided as a guide for those who may wish to consider making proposals for housing development in Wyeside, and their approach to involving local people in the decision making process.

Housing Objective 1 – Involve local people in the decision making process.

5.5 Number of Houses on a Development Site

The maximum size of any one development site (number of houses) acceptable by each village, based on questionnaire responses, is set out in Appendix 4 and summarised below:

- Five houses per development site in the larger villages of Bredwardine, Moccas and Prestonon-Wye.
- Two houses per development site in the smaller villages of Blakemere and Tyberton.

Individual houses maximum internal floor areas should be as follows:

1 and 2 bedrooms
3 bedrooms
4 bedrooms
100 sq metres

Housing Objective 2 – Limit the number of houses per development site to maintain scale and feel of villages.

5.6 **Spatial Strategy - Expansion of Village Centres Only**

The spatial strategy for new housing developments describes the type of locations that are acceptable, rather than identifying specific development sites, to enable a flexible approach to future requirements.

This spatial strategy requires that any new housing development will be contiguous to the centre of each village, or in the case of Preston-on-Wye to the two village centres.


This use of village centres only for the incremental management of new housing development is best understood by reference to current housing arrangements.

There are eighty three houses in Bredwardine with one centre and a wide scattering. For the purposes of housing development the Red Lion Hotel, set out below, represents the centre of the village for Bredwardine.



Preston-on-Wye has eighty two houses with two centres and a considerable scattering. For the purposes of housing development the two village centres of Preston-on-Wye are represented by the village hall and the church, both set out below:






Moccas has fifty six houses with one centre and a fair scattering. For the purposes of housing development the village hall, set out below, represents the centre of the village for Moccas.



Blakemere has thirty five houses located mainly but not exclusively around the church. For the purposes of housing development the church, set out below, represents the centre of the village for Blakemere.



Tyberton has thirty seven houses mainly centred round the church with some scattering. For the purposes of housing development the church, set out below, represents the centre of the village for Tyberton.



Requiring housing development to take place in a way that is contiguous to the centre of a village means; houses forming a line or ribbon of development either connected to or in close proximity to each other and to the centre of the village, reference the example diagram in Figure 7 below for a Phase I and II New Housing Development.

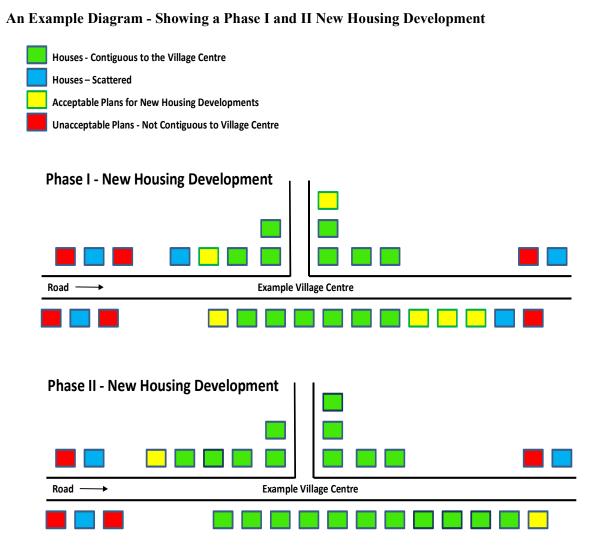


Figure 7 – Development Contiguous to a Village Centre

A spatial area of land with no development adjacent to a village centre; i.e. at the boundary of a contiguous number of houses from the village centre can be used for development as set out in the Phase I diagram above. Once this spatial area has been developed the village centre boundary moves to the next available spatial area adjacent to the village centre for possible development as set out in the Phase II diagram. But development of rural areas of the countryside away from these village centres which may have an existing scatter of houses but no contiguous housing connection to a centre will not be permitted.

Housing Objective 3 – Developments will be contiguous to the centre of each village.

5.7 Number of Bedrooms per House

A requirement of 32.2% 1 and 2 bedroom houses and 67.8% 3 and 4+ bedroom houses was predicted for the Golden Valley HMA Area. *Source:* GL Hearn Housing Market Model.

This conflicts with information on the ground in Wyeside. There was no demand for 1 bedroom houses or flats in the questionnaire responses. These questionnaire responses are also reasonably consistent with historical development of the housing stock set out in Figure 8, below.

Current Housing Stock

Village	1 Bed	2 Bed	3 Bed	4 Bed	5 Bed	6 Bed	7 Bed	8 Bed	Houses in Receipt of Questnre
Blakemere		5	14	12	1			1	33(+2)
Bredwardine	2	13	29	30	7				81(+2)
Moccas	1	14	26	9	5			1	56
Preston-on-Wye	5	14	36	13	7	6	1		82
Tyberton		3	12	18	4				37
Totals	8	49	117	82	24	6	1	2	293

Source: Wyeside Questionnaire, including 4 with unknown numbers of bedrooms bringing the total to 293 in receipt of questionnaires.

Figure 8 – Current Number and Size of Houses in Wyeside based on Number of Beds

Note: Questionnaires were issued to 293 houses. The sizes are based on the responses to the questionnaire and estimates for empty houses by those delivering and receiving completed questionnaires. There could be an error of plus or minus two on each size in each village. There are two houses in Blakemere and two in Bredwardine where we do not know the size bringing the total number of houses to 293. Most of the newer houses are in the larger villages of Bredwardine, Moccas and Preston-on-Wye.

There are only eight one bedroom properties out of the 293 that received questionnaires in the five villages representing 2.7% of the total. A survey of Estate Agents in 2009 for the Golden Valley HMA has also confirmed that no one bedroom flats or houses were bought or sold over the six months period analysed.

In addition, the historical distribution of numbers of bedrooms across all the current housing stock is inconsistent with the GL Hearn Market Model, projected requirement. There are far fewer one and two bedroom houses (57) 19.7% of the total, as compared with a projected requirement for one and two bedroom units of 32.2%. The current stock of 3 and 4+ bedroom houses (including the 4 unknown) is 80.3% as compared with a projected requirement of 67.8% above. Consequently, Wyeside has many larger properties, relatively high house prices, and an ageing population.

Recognising that a predictive model such as that used by GL Hearn cannot reflect all the nuances that occur on the ground, a suitable mix of homes in terms of size, type and tenure that reflects the information on the ground and is supported by the questionnaire responses will be encouraged.

It is anticipated that two and three bedroom houses will form the majority of new houses with one bedroom houses being developed where a local need has been identified, or four bedrooms and greater where is a perceived market demand.

Housing Objective 4 – Encourage a suitable mix of houses, but mainly two and three bedrooms.

Housing Objective 5 – New developments relate directly to the existing built form.

Housing Objective 6 – Ensure that development is sensitive to residential amenity and the rural environment.

5.8 Affordable Housing and Downsizing for Older/Less Able People

By encouraging diversity in future housing provision above, we can meet a number of different needs, for example;

- Those who live locally but cannot afford to buy.
- New young working families.
- Incomers seeking larger family homes.

• Those who may want to stay in Wyeside but in a different size or type of home because they are getting older or are less able, and want to downsize from a large family home to a smaller bungalow.

Housing Objective 7 – Develop affordable housing where a local need is identified.

Housing Objective 8 – Develop retirement homes for older/less able people.

5.9 **Housing Policies**

Housing policies comply with the following objectives:

- Objective 1 Involve local people in the decision making process for new developments.
- Objective 2 Limit the number of houses per development site to maintain scale and feel of villages.
- Objective 3 Developments will be contiguous to the centre of each village.
- Objective 4 Encourage a suitable mix of houses, but mainly two and three bedrooms.
- Objective 5 New developments relate directly to the existing built form.
- Objective 6 Ensure that development is sensitive to residential amenity and the rural environment.
- Objective 7 Develop affordable housing where there is evidence of local need.
- Objective 8 Develop retirement homes for older/less able people.

Policy WH01 – New Housing Development

Approval of applications for new housing will be, subject to their satisfying all of the following criteria and policy WH02:

- Demonstrates community support in accordance with the neighbourhood development plan and the requirement for local involvement in decision making, and;
- Ensures the proposal reflects the size, role and function of each village and is contiguous to the village centre(s) so as to not result in free standing, individual or groups of dwellings which are obviously detached from, or peripheral to, the village centres. For the avoidance of doubt, where land on the opposite side of the road from a building designated as the centre of a village is a green space (no houses having been built in that location) no housing development will be allowed in that area. By way of example, this means no development will be allowed in the orchard opposite the Red Lion Hotel in the Bredwardine village centre, east of the B4352, or the green spaces between the orchard and the west bank of the river Wye, and;
- That there should be a maximum of five dwellings per development site in the larger villages of Bredwardine, Moccas and Preston-on-Wye and a maximum of two dwellings per site in the smaller villages of Blakemere and Tyberton, to maintain the scale and feel of the village centres, and;
- That development provides a mix of predominately two, and three bedroom properties but not wholly to the exclusion of one bedroom homes, where a local need has been identified, or larger homes where a market has been identified, in accordance with policy WH02 below, and;
- That new housing is of a single plot depth and fronts directly onto the existing villages' road networks and reflects the character of the village and surrounding environment;
- Where the number of dwellings per site is three or more, up to the maximum of five, a slip road running parallel to the passing road and separated by a grass verge and/or hedge will be permitted to provide a single point of access and maintain the single plot depth above, and;
- Relates directly to the existing built form i.e. has the infill character of existing built up frontage, adjacent to or opposite the proposed development, and;
- That safe vehicular access and adequate off road parking can be achieved, and;
- That there is no adverse impact on the environment or privacy or amenity of neighbours, and;
- That design and materials are in accordance with policy WHD01 below, and;
- That gives priority to the development of suitable brownfield sites, and;

- By contributing to the delivery of an appropriate mix of dwelling types and sizes, including affordable housing, to meet the housing needs of all sectors within Wyeside.
- Complies with Wyeside policy WE01 Environmental Restrictions on Development, below.

Policy WH02 – Ensuring an appropriate Range of Tenures, Types and Size of Houses

- All proposals for new housing development will have to demonstrate how they contribute to achieving and maintaining an appropriate mix of tenures, types and size of houses. On sites of one and two houses the contribution such sites make to housing variety and mix will be monitored over time. Proposals that could cumulatively lead, over time, to an over provision of one tenure, type or size of house will not be permitted.
- On sites of three or more houses a mix of tenures, types and sizes must be provided. Sites of more than three homes that include affordable houses should integrate these houses and market houses across a site. Development that leads to concentrations of different types and tenures of houses in separate groups on a site will not be permitted.

Policy WH03 – Affordable Housing

Affordable Housing proposals will be permitted subject to compliance with policy WH01, WH02 and satisfaction of all the following criteria:

- The satisfaction of local occupancy criteria as defined by Herefordshire Council, and;
- The entering into a Section 106 agreement to ensure continuity of occupancy, and;
- In the first instance two to three bedroom dwellings are to be provided with a preference for the tenure to be in the form of shared equity/shared ownership units unless there is evidence of an alternative need demonstrated in surveys undertaken by the Local Authority or Parish Council, and;
- The design and use of materials is such that affordable units are visually indistinguishable from open market housing.

Policy WH04 – Re-use of Rural Buildings

Where planning permission is necessary the re-use of individual and groups of redundant or disused buildings, including farmsteads in rural areas, will be permitted where:

- Design proposals, respect the character and significance of any heritage assets affected, together with their settings, and;
- The proposal will make a positive contribution to rural businesses and enterprise and support the local economy, and;
- Design proposals make adequate provision for protected and priority species and associated habitats, and;
- The proposal is compatible with neighbouring uses, including any continued agricultural operations and does not cause undue environmental impacts, and;
- The buildings are of permanent and substantial construction capable of conversion without major or complete reconstruction, and;
- That safe vehicular access and adequate off road parking can be achieved, and;
- The building is capable of accommodating the proposed new use without the need for substantial alteration or extension, ancillary buildings, areas of hard standing or development which individually or taken together would adversely affect the character or appearance of the building or have a detrimental impact on its surroundings and landscape setting.
- Complies with Wyeside policy WE01 Environmental Restrictions on Development, below.

Policy WH05 – Housing in Open Countryside

Individual houses outside the five village centres will only be permitted in the following circumstances:

• Where it has been demonstrated that there is a functional and financial requirement for an agricultural worker's dwelling on an existing or proposed holding;

- Where it has been demonstrated that there is a viable rural enterprise which requires an onsite dwelling;
- In all the above cases the proposal will need to demonstrate safe access, neutral or positive environmental impact and compliance with policies WHD01 New Build Design and WE01 Environmental Restrictions on Development, below.

Policy WHD01 - New Building Design

Subject to compliance with the other policies in the Neighbourhood Plan the erection of new buildings will only be permitted if they comply with the following criteria:

New Houses and other Non-Agriculture/Business Buildings

- Unless it can be demonstrated that the design and use of materials will result in a building of exceptional and unique architectural merit the new building will be of one or two storeys and of a scale which matches its surroundings, and;
- The use of external material relates directly to the existing built form such that it blends in with surrounding buildings, and;
- Development should take account of local topography and should not break the skyline, and;
- Development should be of a small scale and new buildings or structures should be of a height, scale and massing appropriate to the rural character of Wyeside, and;
- The incorporation of renewable energy components will be encouraged and where they are to be incorporated in the roof these should, whenever possible, be of a low profile, and;
- All new development must incorporate sustainable urban drainage systems (SUDS) which as a minimum are fully compliant with the most recently adopted national and local standards and preferably exceed them.

Agricultural and Business Buildings

Where full planning permission is required the following will apply. If prior approval exists with permitted development the policy statements below should be applied insofar as is feasible within the limited controls available.

- The building/buildings will, unless function requires otherwise, be of low profile, and;
- The external materials will be of a colour and type that reduces visual impact and blend in with any surrounding buildings, and;
- Renewable energy installations are encouraged but, where visible in the landscape, they must be designed to reduce impact; e.g. avoiding sky lines, insertion in line with roof slopes, use of solar slating, minimisation of reflective materials, and;
- That safe vehicular access and adequate off road parking can be achieved, and;
- All new development must incorporate sustainable urban drainage systems (SUDS) which as a minimum are fully compliant with the most recently adopted national and local standards and preferably exceed them.
- Comply with Wyeside policy WE01 Environmental Restrictions on Development, below.

Policy WHD02 - Change of Use

Where planning permission is required the following statements will apply:

- In the case of traditional and heritage buildings proposals for change of use will be permitted where it can be demonstrated that the new use can be accommodated without substantial extension and that existing materials and features have been retained and enhanced, and;
- Design proposals, respect the character and significance of any heritage assets affected, together with their settings, and;
- Design proposals make adequate provision for protected and priority species and associated habitats, and;
- In the case of modern building, if alterations to features and material are proposed, their type and colour must ensure that there is no additional visual impact over and above that which exists, and;
- That safe vehicular access and adequate off road parking can be achieved, and;

- The incorporation of renewable energy components will be encouraged and where they are to be incorporated in the roof these should, whenever possible, be of a low profile, and;
- All new development must incorporate sustainable urban drainage systems (SUDS) which as a minimum are fully compliant with the most recently adopted national and local standards and preferably exceed them.
- Comply with Wyeside policy WE01 Environmental Restrictions on Development, below.



6 Environment & Heritage


6.1 **Key Issues**

The plan shall protect the existing character of the natural environment and heritage assets from development that would have an adverse impact, and comply with the European Community (EC) Habitats Directive (Council Directive 92/43/EEC on the conservation of natural habitats and of wild flora and fauna) for the River Wye Special Area of Conservation (SAC).

The plan shall protect the existing trees, hedgerows, orchards, woodland and habitat, from loss through development proposals and support the prudent use of natural resources.

6.2 Introduction

Wyeside is situated within the Herefordshire Green Infrastructure Strategy 2010, District Strategic Corridor (DSC) 7, where development needs to be sensitive to its unique character and, wherever possible, enhance and protect against habitat and indigenous species loss and the likelihood of flooding. It is bound by the River Wye in the north, running east 6.25 miles and south 2.8 miles. It is serviced by two bridge crossings, Bredwardine Bridge in the north, set out below, and Bridge Sollers in the south.




These bridges are two of only three crossings over the Wye for 21 road miles between Hereford and Hay-on-Wye. The river is also a Site of Special Scientific Interest (SSSI) and a Special Area of Conservation (SAC). Wyeside has five villages which are surrounded by rural countryside with some of the finest landscape in the county. This is likely to be a factor in driving second home ownership and retirement moves; as is the proximity to the Powys town of Hay-on-Wye. Wyeside has two National Nature Reserves, "Moccas Deer Park" which is one of the largest and most diverse examples of woodland pasture remaining in Britain, and "The Flits" situated between Blakemere and Preston-on-Wye. Moccas Court Park and gardens is also designated as a Grade II listed site. In addition, there are many ancient woodlands and orchards.

Environment Objective 1 – Comply with the Herefordshire Strategy for Green Infrastructure.

Environment Objective 2 – Maintain as an area free of chemicals, airborne noise and light pollution insofar as is practical.

6.3 Heritage Assets

There are some 71 Grade II statutorily listed buildings and structures in Wyeside. Preston-on-Wye, Blakemere and Tyberton churches are set out in Section 5 above, Bredwardine is set out below.



There are two Grade I listed buildings Moccas Court, Moccas Church, set out below, and a Grade I listed cross in Tyberton churchyard.



A full list of heritage assets is set out in Appendix 5 - listed buildings, structures and churches.

Developments that protect these historic buildings within Wyeside for future generations will be encouraged.


In addition any developments that enhance heritage assets through the use of designs and building materials that respect local tradition but at the same time embrace innovation and ecological designs will be permitted.

Any change of use must comply with Policy WHD02 above.

Environment Objective 3 – Protect and enhance the traditional heritage and landscapes.

6.4 Natural Environment

All development proposals will be expected to demonstrate how they will protect and promote the natural beauty of the Wyeside environment, landscape, sense of tranquillity and enhance the distinctive rural characteristics of the surrounding area.



The ancient trees, orchards, hedgerows and associated habitats occurring across the parish must be protected during any development and areas of natural/wildflower planting should be considered.

Development should not adversely affect views and vistas valued by residents.



Environment Objective 4 – Development will not adversely affect views and vistas valued by residents.

Environment Objective 5 – Protect green spaces

6.5 River Wye Special Area of Conservation (SAC)

The River Wye and parts of the River Lugg are designated as a Special Area of Conservation (SAC) reference number River Wye SAC UK0012642, registered 14 June 2005, under the European Community (EC) Habitats Directive (Council Directive 92/43/EEC on the conservation of natural habitats and of wild flora and fauna, adopted May 21st 1992).

This requires the River Wye to be managed as an ecosystem (A community of living organisms in conjunction with the nonliving components of their environment (things like air, water and soil) interacting as a system) for the species identified in the SAC register. These are; Allis Shad, Atlantic Salmon, Brook Lamprey, Bullhead, Otter, River Lamprey, Sea Lamprey, Twaite Shad and White-clawed (or Atlantic stream) Crayfish, their habitats and all supporting flora and species on which they depend.

This means there is a legal requirement to maintain or restore protected habitats and species at "Favourable Conservation Status" and therefore to avoid deterioration or disturbance of the qualifying natural habitats and species for which the site is designated. Furthermore, there is a requirement to ensure that the integrity of the site is maintained and to ensure that the site makes a full contribution to achieving "Favourable Conservation Status" of each of the qualifying features. Regulation 61 of The Conservation of Habitats and Species Regulations 2010 sets out provisions to ensure that this requirement is met in the context of new plans and projects.

A particular concern is the level of phosphates entering the river as a consequence of catchment run-off from agricultural use of pesticides, livestock and human waste products which above

certain levels are harmful to the River Wye ecosystem and the species identified above. The Environment Agency and Natural England, as the Competent Authority for EC Habitats Directive sites, commissioned a report "River Wye SAC Nutrient Management Plan, 14 May 2014" which states:

"The River Wye upstream of the confluence with the River Lugg is currently meeting the phosphate target (0.03 mg/l phosphate) and therefore fulfilling the conservation objectives set out by Natural England. However, the lower end of this reach (below Hay-on-Wye, which includes Wyeside) is quite near to the target and so there is a risk to future compliance that needs addressing."

Consequently, agriculture use of pesticides and livestock waste products needs to be carefully managed in conjunction with farmers and/or landowners.

Welsh Water will need to increase capacity and improve current waste water management systems if housing development targets set out in the Core Strategy are to be achieved whilst complying with these requirements for minimising phosphates entering the river.

Any plans for development within the catchment area, in our case the whole of Wyeside, that has the potential to affect the achievement of these phosphate targets needs to be fully investigated and, where required, mitigated before the development is permitted.

This approach applies to the proposed development strategies both within the River Wye SAC catchment and also to areas outside of the immediate catchment, where there may be impacts from upstream contributing sources.

Environment Objective 6 – New development should not be permitted within 100 metres of the River Wye SAC

6.6 Flooding

Wyeside falls within the Lower Middle Wye catchment and this is regarded as one of the highest areas at risk of fluvial flooding, reference Figure 9 - Map of the 5 parishes within Wyeside showing flood zones, below.

All villages within Wyeside are affected by flooding to some extent from the River Wye and its tributaries and from long term drainage issues and field run-off.

Any development proposals should not increase the likelihood of flooding in the surrounding land and ensure that appropriate flood mitigation or alleviation measures are undertaken.

New development should not be permitted in Flood Zones 2 and 3, in compliance with Environment Agency requirements.

Up to date flood risk information should be sought from the Environment Agency to ensure any flood risks are considered. In the event of flooding all villages aim to have a passable exit route and any development must support this requirement.

Environment Objective 7 – New development should not be permitted in Flood Zones 2 or 3.

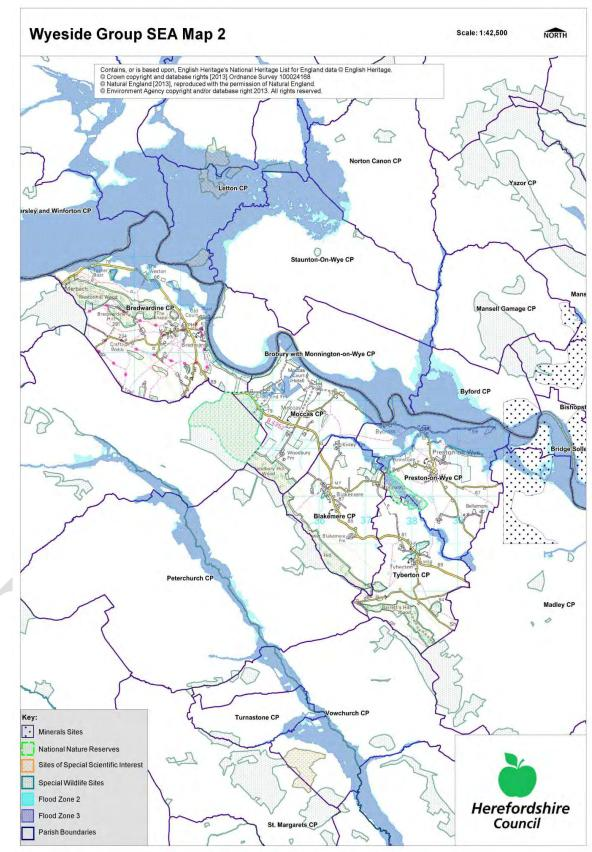


Figure 9 – Map of the 5 Parishes within Wyeside Showing Flood Zones

6.7 **Energy Conservation**

In terms of attitude to sustainable energy throughout Wyeside, only roof-mounted solar panels were acceptable to most participants in plan consultations. Utility size wind power installations, other than small stand alone wind turbines, were only acceptable to a fairly small minority and are therefore not permitted.

Around half of questionnaire responses were against planning applications for solar panel farms due to the consequential loss of good agricultural land, and possible adverse impact on the landscape. Any planning application for solar panel farms is therefore likely to be controversial.

Environment Objective 8 – Solar panels farms will be permitted where they are in compliance with the environmental policies below.

Whilst roof solar panels will be permitted for houses and business premises, they are not permitted for the roofs of historical buildings. However, ground based solar panels will be permitted for historical buildings where there location is sympathetic to the character of the property.

Wyeside will encourage and proactively engage in both conserving and producing renewable energy, including small stand alone wind turbines where wind speed allows and environmental policies are met. Consequently, development proposals should include high levels of energy conservation to minimize the carbon footprint.

Environment Objective 9 – Encourage and engage in both conserving and producing renewable energy, where environmental policies are met.

6.8 Environment and Heritage Policies

Environment and heritage policies comply with the following objectives:

- Objective 1 Comply with the Herefordshire Strategy for Green Infrastructure.
- Objective 2 Maintain as an area free of chemicals, airborne noise and light pollution insofar as is practical.
- Objective 3 Protect and enhance the traditional heritage and landscapes.
- Objective 4 Development will not adversely affect views and vistas valued by residents.
- Objective 5 Protect green spaces.
- Objective 6 New development should not be permitted within 100 metres of the River Wye SAC.
- Objective 7 New development should not be permitted in Flood Zones 2 or 3.
- Objective 8 Solar panels farms will be permitted where they are in compliance with the environmental policies below.
- Objective 9 Encourage and engage in both conserving and producing renewable energy, where environmental policies are met.

Policy WE01 – Environmental Restrictions on Development

This policy has been designed to restrict development adjacent to the River Wye SAC and flood zones in compliance with the objectives above. In each case we have adopted the National Planning Policy "Sequential and Exceptions Test" which assesses the risks associated with any proposed development and questions whether it is absolutely necessary. If it is necessary, consideration is given to constructing it elsewhere. However, there are exceptions that have to be allowed for when framing the policy. Examples include construction of new road bridges over the river and the laying of pipelines, and electricity cables for connecting communities either side of the river. The four sections of the policy dealing with the SAC, flood zones and any exceptions are set out below:

1. The River Wye is a Site of Special Scientific Interest (SSSI) and a Special Area of Conservation (SAC). It connects with Wyeside in the north and forms a boundary running east

6.25 miles and south 2.8 miles. New developments should not be permitted within 100 metres of the boundary of the River Wye SAC. Exceptions to this policy will need to pass the "Sequential and Exceptions Test, as set out in the National Planning Policy Framework, March 2012, ISBN: 978-1-4098-3413-7 and provide evidence to Natural England that adverse affects can be avoided or mitigated and don't compromise the ability of the nutrient management plan to deliver the necessary overall nutrient targets and reductions along those stretches of the River Wye SAC, which are already exceeding water quality targets. The evidence to be provided shall include an independent assessment report from a Suitably Qualified and Experienced Person (SQEP) or Authority.

- 2. New built development should not be permitted in the medium and high risk Flood Zones 2 and 3. Exceptions to this policy will need to pass the "Sequential and Exceptions Test, as set out in the National Planning Policy Framework, March 2012 and made safe without increasing flood risk elsewhere.
- 3. Any developments in the low risk flood Zone 1 must be in accordance with the National Planning Policy Framework, March 2012 and Herefordshire Council's Core Strategy including the Strategic Flooding Risk Assessment (SFRA) and the Waste Core Strategy (WCS).
- 4. Development must comply with Herefordshire Local Plan policies "SD3 Sustainable water management and water resources" and "SD4 Wastewater treatment and river water quality".

Policy WE02 – Landscape Design Principles

All new development proposals will be required to demonstrate consideration of the following landscape design principles:

- Development proposals should seek to preserve or enhance the character of the hamlets and farmsteads especially those with buildings of statutory and non-statutory heritage value, and;
- All development proposals will be expected to provide detailed landscape impact analysis and to demonstrate how proposals have been designed to enhance local landscape character and reduce urbanisation of this sensitive rural area, whilst minimising risk of fluvial flooding;
- Demolition of buildings and structures that contribute to the character and appearance of these areas will be resisted;
- Local habitats and wildlife should be preserved and enhanced, and;
- Veteran, mature and established trees should be protected and incorporated into landscaping schemes wherever possible, and;
- The planting of local species will be encouraged. Species should be appropriate to the location and setting in terms of type, height, density and need for ongoing good management, and;
- When constructing boundaries native tree species should be used, and;
- Existing hedgerows should be retained and the establishment of new native hedges is encouraged;
- Development which involves the removal of existing local orchards will be resisted unless developers can demonstrate that the loss of the orchard will not reduce the environmental biodiversity or be detrimental by causing loss of wildlife habitat. Where orchards are lost as a result of new development proposals, developers will be expected to include an equivalent range of varietal fruit species traditional to the local area in landscaping schemes of at least the equivalent size to that which has been lost;
- New development must take account of known surface and sub-surface archaeology and ensure
 unknown and potentially significant deposits are identified and appropriately considered during
 development. Lack of current evidence of sub-surface archaeology must not be taken as proof
 of absence.

Policy WE03 - Protecting Local Green Spaces and Important Views

Proposals for all new development will be required to demonstrate that they have regard to the Herefordshire Strategy for Green Infrastructure by:

- Protecting and enhancing priority habitats, species, ancient woodlands and archaeological, historical and cultural features, the River Wye as a landscape feature, designated and nondesignated heritage assets, traditional orchards, hedges, the low density dispersed settlement pattern, and rural views, and;
- Retain existing open spaces, trees, hedgerows, woodlands, water courses, parks and gardens, and;
- Where appropriate providing facilities for recreation and leisure, and;
- Incorporating sustainable drainage solutions to reduce risk of flooding, and;
- Incorporating landscaping utilising indigenous species.

In addition, green spaces, views and vistas valued by residents are protected insofar as is reasonably practical by policies, WH01 – New Housing Development, in particular that any development "is contiguous to the village centre(s) so as to not result in free standing, individual or groups of dwellings which are obviously detached from, or peripheral to, the village centres", and WE01 – Environmental Restrictions on Development, near the river Wye and associated flood zones.÷

Policy WE04 – Renewable Energy

- Conserving and producing renewable energy will be encouraged where they are in compliance with WHD01 or WHD02 above.
- Solar panels are not permitted on roofs of historical buildings. However, ground based solar panels will be permitted where their location is sympathetic to the character of the historical building.
- Solar panels farms will only be permitted where they comply with policies WE01 –
 Environmental Restrictions on Development, WE03 Protecting Local Green Spaces and Important Views.
- Wind speeds in Wyeside average 3.5 to 5.0 metres/second which is insufficient for utility size
 wind farms, although borderline acceptable for single small wind turbines, which will be
 encouraged where they comply with WE01 Environmental Restrictions on Development,
 WE03 Protecting Local Green Spaces and Important Views.

7 Facilities and Services

7.1 **Key Issues**

What services and facilities are needed to support our current ageing population who wish to stay within this area that they love, and younger working families that are critical to the long term sustainability of Wyeside?

What transport services and facilities are needed to support our current ageing population who wish to stay within this area that they love?

What policies should go in the plan and how can facilities and services be funded?

7.2 Introduction

This section considers the current facilities and services within the five parishes, the opinions of the residents as to their sufficiency, recommendations for what may be needed in the future for the anticipated population growth, and the likely/desired demographic.

The 'facilities' being considered here are primarily linked to social and leisure-type activities whilst those linked to housing or business are looked at elsewhere in this document. Transport services, however, will be considered in this section.

Although each of the five parishes has a slightly different breakdown of population by age, they are all similar in having a strong bias towards older residents and it seems likely that the parishes' current facility and amenity needs will therefore be similar. It should be noted that the percentages used below can only be based on returned questionnaires meaning that non-returnees' data is missing as is information on the number of children under the age of 12. A very rough guide, however, may be made from the number of residents between the ages of 21 to 35 who amount to just 7% of the population (compared to a national average of 20%); it is highly likely, therefore, that the number of children in Wyeside is similarly below the national average.

7.3 Finances

One of the major industries in Herefordshire is tourism, producing £416 million for the local economy in 2009 compared to £239 million from Agriculture, Forestry and Fishing in the same year. Accordingly, the Wyeside Neighbourhood Plan needs to carefully consider the needs of tourism and whether the current leisure facilities are adequate or require additions and improvements to attract the tourist pound; and at the same time, balancing this with the possible impact on the residents' way of life.

The worth of the neighbourhood plan lies in its gathering of the needs and opinions of its residents. It does not have any financial resources with which to change the current situation. Any recommendations would need to be financed through donations, grants or awards from sources external to the Wyeside Neighbourhood Planning Steering Committee. Consequently, this section of the report makes recommendations that increase awareness for other decision making bodies to address such as Parish and Local Councils.

7.4 Current Community and Recreational Facilities Churches and Village Halls

The three principal hubs around which village life rotates are the local church, the village hall and the local pub. Each of the parishes has, by definition, a local church. Each is of medieval origin which, while meaning that they are expensive to heat and maintain, also means that they are attractive to tourists. Bredwardine church also has the distinction of being associated with the Rev. Francis Kilvert, the renowned 19th century diarist, who was rector there for a short period and who is buried at the church, which adds to its tourist appeal.

Three of the villages within Wyeside have a village hall: Bredwardine, Preston-on-Wye and Moccas, the latter being meant also to serve the needs of the residents of Blakemere and Tyberton. Moccas village hall was built with the aid of lottery funding and hosts a wide range of activities from Morris Dancing to Feldenkrais lessons (a way of exploring movement, posture and breathing

rehabilitating from a range of illnesses and injuries). It also hosts Flicks-in-the sticks (films), yoga and offers meeting space for the W.I., young farmers and the Brownies. Preston-on-Wye village Hall was refurbished with the aid of lottery funds and similarly hosts a wide range of activities and groups using its facilities for meetings. Both these halls are of brick or block construction; are insulated; have adequate parking facilities and offer a number of spaces for different activities. Bredwardine Village Hall was built in the 1940s as a former workers' bunk house and is located in a field behind the Red Lion Hotel. It is of timber construction, is well maintained, and has a single hall space for activities. The kitchen and toilets were recently renovated with help of a lottery grant and solar panels on the roof now provide free electricity and a small but steady source of income with which to fund community projects. It has recently had a defibrillator attached in an external housing on the front of the hall. Like the other two village halls, it hosts various meetings and activities including the monthly market/coffee morning, Tai Chi and table-tennis. It has no parking facilities.

Publication of events throughout the five parishes can be found in the monthly Village Pump and Link magazines as well as the village notice boards.

Facilities Objective 1 – Protect Current Community Facilities.

There are two public houses within Wyeside, the Red Lion Hotel in Bredwardine, set out in Section 5 - Housing above, and the Yew Tree Inn at Preston-on-Wye, below.



Both offer real ales and home-cooked food and accommodation with B&B, although the Yew Tree only has bunk-bed accommodation. There was almost unanimous support for the protection of

public houses as a vital part of our community. This reflects a widely held view that public houses form a central part of local communities. However without tourist revenue both the Red Lion in Bredwardine and the Yew Tree in Preston-on-Wye would be at risk of closure/change of use.

Facilities Objective 2 – Protect Public Houses as a Vital Part of the Community.

Recreational facilities – Footpaths, Bridle Paths and Picnic Areas

The area is criss-crossed by a myriad of footpaths and bridleways, though their upkeep appears to be irregular and varied. One of the joys of living in the area is the potential access to walking in the countryside. Most of the land is private and footpath signage and/or stiles are not always maintained. It is not always evident where the tax-payer does have the right to roam, such as Moccas deer park, the Flits or the mere at Blakemere, due to a general lack of information. It was suggested that new paths should be introduced to allow access to currently inaccessible sites such as Stockley Hill ridge and Tyberton woods and that perhaps footpaths to Madley and Peterchurch would enhance communication with those villages, presumably for locals and tourists alike. The general state of current paths was commented on principally to the effect that they were poorly maintained, if at all.

Villagers were keen on rerouting footpaths and bridleways around field edges and away from both private gardens and farmyards. The purpose would be to improve accessibility and so encourage walking as a recreational activity with all its associated health benefits. Similarly, it would encourage horse riding and, at the same time, stimulate tourism. Power to re-route rather than abandoning footpaths and bridlepaths could perhaps be vested with the Parish Councils. It is, however, extremely difficult to obtain permission to re-route public paths, even when the landowners are willing, due to public pressure outside of the parishes concerned. All five parishes were in agreement that public footpaths and bridleways in Wyeside need to be better maintained.

Facilities Objective 3 – Improve Footpaths.

Despite its beautiful landscapes and proximity to the river Wye, there are no designated picnic sites or public access directly to the river where a canoe or kayak can be off-loaded or picked up. All current access is on private land with various levels of permission to cross it, most of which are un-signed. Two canoeing campsites are available to holiday makers, one at Bycross set out below, and another Preston Campsite on a farm adjacent to Preston-on-Wye Church.



Residents generally, were neither for nor against the creation of picnic/recreation areas for locals and tourists. It needs to be remembered that tourism is a major source of income for Herefordshire and that meeting this periodic need is of vital importance to the future of Wyeside's five villages if they are to become and remain sustainable communities.

Facilities Objective 4 – Improve Public Access to the River Wye.

Facilities Objective 5 – Promote Wyeside as a Tourist Attraction.

Sports grounds and playgrounds

Other than two tennis courts in Preston-on-Wye which, although on private land, are available to the public via fee paying membership of the tennis club, there are no public recreational facilities whatsoever: no open spaces; no pitches nor goal posts; no children's' playgrounds, with the exception of a play area adjacent to Old Thatch Close in Preston-on-Wye which is only available to children in that part of the village. Other village children have no access to it and no alternative facility, which can be a cause of friction. For youth clubs, the Young Farmers Group meets every week in Moccas Village Hall and there is a youth club run at the Jubilee Christian Centre in Preston-on-Wye on Fridays.

Shops/Post Office

There are no shops, nor a Post Office in Wyeside. The nearest Post Office for residents of Bredwardine is Eardisley at 4.8 miles, and Madley provides the nearest Post Office for residents of Moccas and Preston-on-Wye at 5.8 miles and 3.4 miles respectively. Blakemere and Tyberton are closer still to Madley. Mobile post office facilities would therefore be appreciated. The nearest shop to Bredwardine is 3.1 miles and Moccas, 5.5 miles, closing at 5.30pm (4.30pm on Sundays.)

7.5 **Transport**

Private transport is the main carrier of people and goods in Wyeside. It has to cope with narrow and twisty lanes and roads with poor visibility and road surfaces. Other than the B4352, set out below, during a cycle race, most of the network is single track.



The width of these single track roads make dedicated cycle tracks unfeasible so local cyclists are hindered both by the nature of these country roads and by the distances to the main towns. The

occasional electric bike (useful for people who are no longer able to drive a car due, for example, to disability) is seen but they encounter the same problems on single track roads as the cyclists.

Public Transport

A limited subsidised public bus service is provided by Yeoman's PLC. This is a lifeline for people without cars or for those who wish to travel into Hereford but avoid the awkward and sometimes expensive parking arrangements. Current bus services are mostly used by pensioners. There are twice weekly services to Hereford (Tuesday and Thursday) from Preston-on-Wye.



The other villages have a daily early morning service to Hereford; returning early evening. The Wyeside residents agreed that this modest public transport service for the area should be protected and that it could be developed through the use of Community Buses and car sharing. Residents of Wyeside can call up Community Wheels (Leominster) or Dore Transport who use voluntary drivers to take people on journeys for Daycare, Medical Appointments, bus and train connections, interviews, social visits or shopping. Subsidy by Herefordshire Council for this service has been reduced in line with expenditure cuts. Parish Councils can be approached to help with subsidising the service.

The annual figures of use are as follows:

Community Bus Services Usage
• Dore Transport 81.

• Community Wheels 57 (mostly female of which 50% have a walking aid).

Facilities Objective 6 – Protect Current Public Transport Facilities.

7.6 Improvements in Facilities and Services

Blakemere was the only village to 'agree' with their local church becoming dual-use; i.e. church and village hall/community centre. Although the village hall in Moccas is their 'official' village hall, Blakemere residents expressed, overall, the desire to have some secular community hub at their church.

Moccas and Preston-on-Wye residents were the least in favour of dual-use presumably because they have new and thriving village halls. Bredwardine and Tyberton residents were neither for nor against dual-use. Bredwardine has a village hall but isn't open all hours so this may be the reason why some residents perceived a need for dual-use of the church. Only Bredwardine residents agreed that their village hall (buildings) needed expansion/improvement which is not surprising considering its age.

The need for a local/community shop and/or post-office is generally supported across all five parishes although the setting-up of such facilities is outside the remit of the Neighbourhood Plan unless it is linked with a significant housing increase.

An analysis of responses by age shows that the 12 to 16 year old respondents were in agreement that youth centres should be created. This is despite the existence of the Young Farmers club (it may *seem* to be exclusive due to its name) and the youth club run at the Jubilee Christian Centre. It may be that either those responding to the questionnaire were unaware of these facilities or they may prefer to have a secular club.

Overall, Wyeside residents neither agreed nor disagreed whether better recreational or sports facilities were needed, though the idea of more 'sports' orientated amenities received less support than that for general recreational amenities, particularly so for Tyberton, despite its younger age distribution. The most positive group for better general recreational facilities was the 12 to 16 age group. The 21 to 25 age group agreed with the need for improved sports facilities. This overall response probably reflects the lack of young working families within Wyeside in comparison to the rest of Herefordshire and the country as a whole.

7.7 Planning for New/Improved Facilities and Services

We need to ensure our young people do not leave the area due to a lack of work or accommodation, as well as to attract new, young working families to offset the increasing proportion of older people. This is necessary to ensure a sustainable rural community into the future. If, as a community, we are to be successful then the basic amenities for recreation; for sport, including walking, running, cycling, riding and river based activities; for a playground; for one or more picnic areas as well as for transport have to be addressed; complacency never has an eye to the future. People living in an area do not make a community; meeting, working and playing together does. Consequently, new and additional recreational opportunities are required in Wyeside.

Facilities Objective 7 – Provide Additional Community and Recreational Facilities.

Transport Services

A bus on request service might help the situation. People without access to cars can access hospitals and surgeries and other engagements calling up Dore Transport and Community Wheels. The fare for using such services is about £14 to Hereford and back. Councils may need to consider subsidising the service to make sure people use it. Cycle racks on buses could also be considered and bike hire stations could stimulate tourism. A source of electric bikes in the area might also be helpful to people visiting this area particularly with Hay-on-Wye being reasonably accessible using this mode of transport.

Facilities Objective 8 – Provide Additional Transport Facilities.

Speed Restrictions

There is a general feeling across all villages that speed restrictions are a good idea. The hazard is that speed restrictions tend to go hand in hand with street lighting which is something generally not wanted in the five villages. The village keenest to have speed restrictions was Tyberton as a consequence of a number of dangerous bends in close proximity to the village centre. However, it

is recommended that speed limits should only be introduced if supported by residents, following an appropriate consultation process.

7.8 Facilities and Services Policies

Facilities and Services policies comply with the following objectives:

Objective 1 – Protect Current Community Facilities.

Objective 2 – Protect Public Houses as a vital part of the Community.

Objective 3 – Improve Footpaths.

Objective 4 – Improve Public Access to the River Wye and introduce Picnic Sites.

Objective 5 – Promote Wyeside as a Tourist Attraction.

Objective 6 – Protect Current Public Transport Facilities.

Objective 7 – Provide Additional Community and Recreational Facilities.

Objective 8 – Provide Additional Transport Facilities.

Community Register – Retention of Existing Community Facilities

Proposals for change of use for the following facilities in the community register is subject to review by the Parish Council or other recognised community organisation who may want to consider purchase, in order to retain their use:

- Bredwardine Village Hall.
- Moccas Village Hall.
- Preston-on-Wye Village Hall.
- Blakemere Church.
- Bredwardine Church.
- Moccas Church.
- Preston-on-Wye Church.
- Tyberton Church.
- The Yew Tree Inn, Preston-on-Wye.
- The Red Lion Hotel, Bredwardine.

WF01 – Retention of Existing Recreational Facilities

Any development proposal likely to negatively affect the existing recreational facilities will not be permitted.

Retention of Existing Transport Facilities

The Neighbourhood Planning Steering Committee will work with the community and the parish councils of Wyeside to protect current transport services.

WF02 - Picnic Areas, Improving Footpaths and Access to the River Wye

Applications for picnic areas, improvements to footpaths and access to the river Wye, as a basis for promoting a healthy life style and tourism in Wyeside will be encouraged subject to Policy WE01 – Environmental Restrictions on Development.

WF03 – Additional Community and Recreational Facilities

Applications to improve and support community and recreational facilities will be encouraged, subject to Policy WE01 – Environmental Restrictions on Development.

April 2016 Page 41

.

8 Conclusions

8.1 **Employment and Demographics**

The current over 65's group representing 32% of the population and a projected increase of 28% to this group by 2031 for the Golden Valley, and possibly greater for Wyeside, is both a concern and an employment opportunity. This represents a significant increase in health and social care costs to the community whilst offering potential new job opportunities for local people, if funding is made available.

New employment opportunities for young working families and new residents seeking rural retirement will be necessary to fund the projected increase in demand for health and social care for older people to 2031, and to sustain the financial viability of Wyeside as a community.

Fundamental to success is the need to encourage and support local enterprise, develop home working using broadband facilities, create job opportunities through appropriate economic development, and promote sustainable development in the five villages by encouraging young working families to live here.

8.2 **Housing**

All proposals for new housing development will have to demonstrate how they contribute to achieving and maintaining an appropriate mix of tenures, types and size of houses to meet local needs. On sites of one and two houses the contribution such sites make to housing variety and mix will be monitored over time. Proposals that could cumulatively lead, over time, to an over provision of one tenure, type or size of house will not be permitted.

Housing developments should provide a mix of predominately two and three bedroom properties but not wholly to the exclusion of one bedroom homes, where a local need has been identified, or larger homes where a market has been identified.

8.3 **Environment and Heritage**

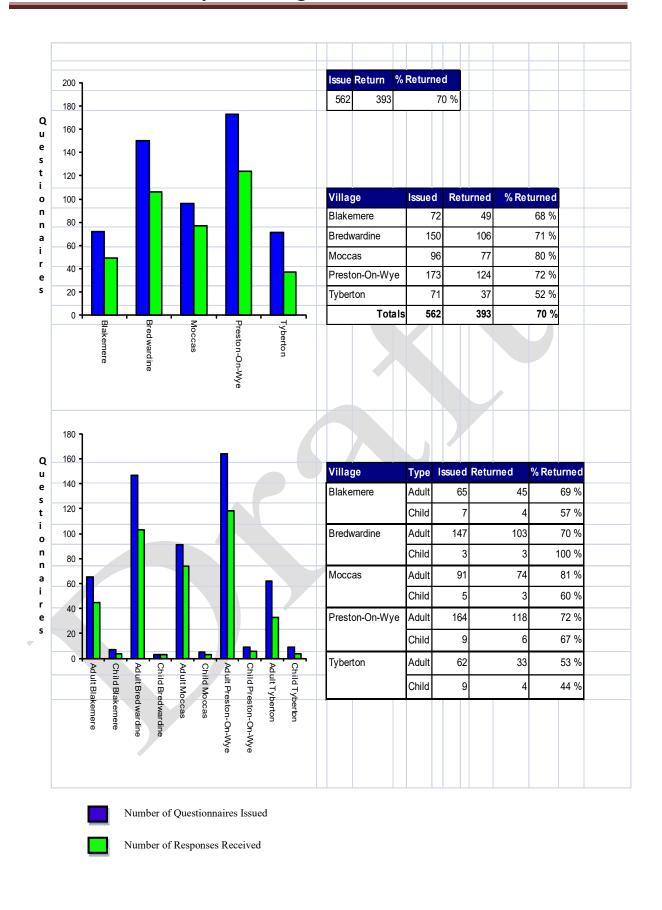
The intention is to protect and enhance the traditional heritage and landscapes, reduce risk of flooding and encourage and engage in both conserving and producing renewable energy.

8.4 Facilities and Services

Better recreational facilities are more likely to attract working families with children which, the area needs, and to attract tourists who will bring money into the area. The population demographic is spiralling ever older, this is not 'sustainable' and it seems imperative that the parishes must collectively look to changing this pattern. The younger respondents were in agreement that a youth club and better recreational facilities were needed and it is perhaps to this group we should be looking in planning for the future.

It is clear that the residents will wish to fight for the bus services which are in place and indeed to make use of the Community Bus and Car Services if they are to survive. Road surfaces must be repaired as soon as possible after damage has occurred. There is a link between cleaning out gullies and protecting road surfaces and volunteers may need to be sought to help out with the work. Adaptation of buses to take more than folding bikes may need to be put in place.







Appendix 2 – Summary of Responses to the Questionnaire

Appendix 2 Reports the average result for each question on the questionnaire.

The table below sets out the overall average for each of the questions in the questionnaire.

Calculation Methods used

For opinion questions that ranged from Strongly Disagree to Strongly Agree Each answer was assigned a number from 1 to 5 where

- 1 = Strongly Disagree
- 2 = Disagree
- 3 = Neither Agree or Disagree
- 4 = Agree
- 5 = Strongly Agree

The average response was then calculated as follows

Multiply the number of respondents for each answer by the number assigned to that answer. e.g If 23 people ticked Agree for that question calculate that as $23 \times 4 = 92$.

Now add together these totals for each opinion and divide by the total number of people who responded to that question.

e.g. If 5 Strongly disagreed, 17 Disagreed, 94 Neither agree nor disagree, 23 Agree, 14 Strongly Agree

Average =
$$(5 \times 1) + (17 \times 2) + (94 \times 3) + (23 \times 4) + (14 \times 5)/(5 + 17 + 94 + 23 + 14)$$

Average = (5 + 34 + 282 + 92 + 70)/153

Average = 483/153

Average = 3.16 This example result means that on average people neither agree nor disagree.

The average scores are then colour coded to show whether people agree or disagree on average as follows (No colours were assigned not strongly agree or strongly disagree as average results only came into these categories.)

Red Disagree with a score <= 2.5

Blue Neither agree nor disagree with a score between 2.5 and 3.5

Green Agree with a score \geq = 3.5

ld	Opinion Questions	No of	Average	Agreement
Iu		Answers	Answer	
E1	The overall environment and landscape must be considered with all planning requests	381	4.53	Agree
E2	Ancient trees, orchards and hedgerows must be protected during any development.	381		Agree
E3	Areas of natural/wild flower planting are needed within Wyeside.	379		Agree
E4	Solar panel farms must be encouraged.	379	2.97	Not Sure
E5	In the event of flooding, all villages must have a fully protected, passable exit route.	376	4.06	Agree
E6	Flooding in this area is inevitable and should be accepted in our rural environment.	374	3.29	Not Sure
F1	My local church should be dual-use (church and village hall.)	385	3.13	Not Sure
F2	(Better) recreational facilities are needed.	380		Not Sure
F3	Public footpaths and bridleways in Wyeside need to be better maintained.	387	3.75	Agree
F4	My local village hall (buildings) needs expansion/improvement.	371	2.71	Not Sure
F5	A community shop and Post Office is needed in Wyeside.	386	3.67	Agree
F6	A youth centre/club is needed.	384	3.14	Not Sure
F7	Pubs are a vital part of our community and must be protected.	384	4.16	Agree
F8	Picnic/recreation areas for locals and tourists need to be created in my neighbourhood	380	2.92	Not Sure
F9	New/improved* sports or recreation facilities are needed in my village.	369	2.91	Not Sure
Н3а	starter homes.	354	4.01	Agree
H3b	supported housing/retirement homes.	338	3.33	Not Sure
Н3с	family homes.	357	4.07	Agree
H3d	links to new businesses.	337	3.33	Not Sure
НЗе	homes with live and work potential.	350	3.77	Agree
H3f	provision for local people with local connections.	351	4.10	Agree
H3g	encouragement of new blood into our communities.	348	3.50	Agree
H4a	1-bedroomed flats/apartments.	309		Disagree
H4b	2 bedroomed.	335	3.68	Agree
H4c	3 bedroomed.	345		Agree
H4d	4 bedroomed.	302		Not Sure
H4e	unrestricted in terms of size.	322	2.16	Disagree
H5	Local people (within Wyeside) should have priority for any available social/affordable ho	384		Agree
	be widely distributed within the parish, not just concentrated in the village centres.	382		Agree
	reflect current local buildings in style.	381		Agree
Н6с	use traditional local building materials.	379		Agree
H6d	include high levels of energy conservation in their design.	381		Agree
H6e	be unrestricted in terms of style.	375		Disagree
H6f	utilize innovative, modern and eco-friendly building materials.	368		Agree
	be preferentially built on brownfield sites.	369		Agree
	only be built where public utilities (e.g. water, electricity, sewerage) are accessible.	376		Agree
T1	Speed restrictions should be put in place in my village.	389		Agree
T2	Re-routing of footpaths and bridle-paths should be considered in order to benefit users			Agree
T3	Footpaths are important for both locals and tourism.	385		Agree
T4	Public transport between Wyeside and the main towns is vital to community sustainabil			Agree
T5	Public transport is adequate in my village.	385		Disagree
T6	Any increase in village expansion should be met with a proportionate increase in safety			Agree
W1	Small business developments that can promise potential job opportunities for local pe			Agree
	Business developments which are in balance with the size of the village should be enc			Agree
	New business premises must be as ecologically efficient as possible.	356		Agree
	Farms must be allowed/encouraged to diversify in order to remain profitable.	362		Agree
	Industrial units that will generate noise or similar pollution must be located such that ar			Agree
	live-and-Work Units	337		Not Sure
	business Startup Units	335		Not Sure
	community workspace provision	330		Not Sure
	workshops			
	small offices	335		Not Sure Not Sure
		332		
TOVV	warehouse/factory	329	1.99	Disagree

For each question that asked for a numeric answer, such as the number of houses that should be built over 20 years, a simple average of the results was taken.

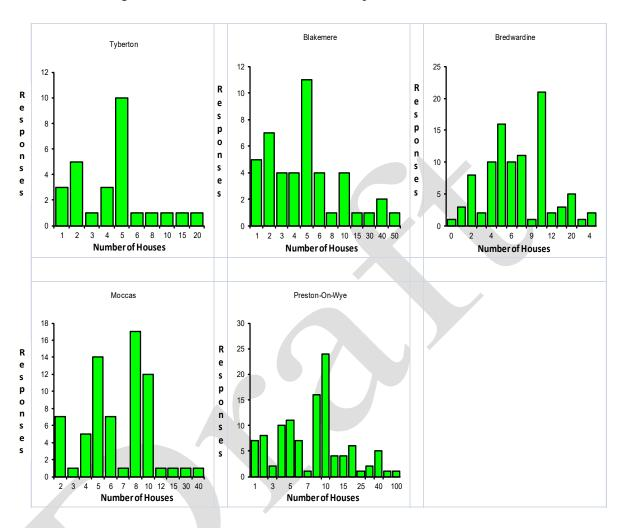
If the question asked for a number in a band, such as the number of houses for each development, the highest value for each band was assigned to the answer. The average of these values was then taken.

For questions prefixed "H" and "W" that asked the user to rank the results the ranking number assigned by the user was taken and the numerical average across all responses calculated.

ld	Other numeric answer Questions	No of Answers	Average Answer		
H1	How many houses do you think your village should grow by in this period?	346	8.70		
H2	What is the maximum number of houses you think any one development should in	363	5.53		
W7c	If you are an employer, how many people do you employ in Wyeside?	34	2.85		
Y3a	How many bedrooms are in this house?	380	3.47		
Y3b	How many people live in this house (including children)	377	2.62		
Y4	How many years have you lived in Wyeside?	382	21.20		
ld	Derived Ranking Questions	No of Answers	Average Answer		
H8b	Family homes to encourage the long-term viability of our community.	364	2.82		
H8f	Affordable housing for young, local people.	366	2.98		
H8c	Homes for local people.	365	3.04		
Н8ј	Homes with live and work potential.	348	4.97		
H8h	Supported/retirement homes for our elderly and/or disabled.	353	5.16		
H8d	Homes linked to businesses to allow workers to move in to the area.	343	5.30		
H8e	Homes for any (local or not) buyers.	346	5.49		
H8g	Affordable housing for non-locals to encourage new blood in to our communities.	342	5.96		
Н8а	Homes for housing associations to let.	345	7.37		
H8i	Single bedroom flats.	344	7.87		
W8a	Agriculture and food production related	342			
W8b	B and B / holiday accommodation related	334	3.53		
W8f	Pubs, restaurants and cafés related	336	3.77		
W8g	Tourism and leisure related	331	4.06		
W8c	Community services related	328	4.42		
W8e	Light industrial and/or manufacturing related	321	6.11		
W8d	Financial and professional services related	317	6.41		
W8h	Transport, storage and distribution related	316	7.15		

Appendix 3 – The Maximum Number of New Houses Acceptable by each Village

If the question asked for a number in a band, such as the maximum number of houses acceptable in each village these are set out below in histogram format showing the number of responses that were received against the number of houses that are acceptable.



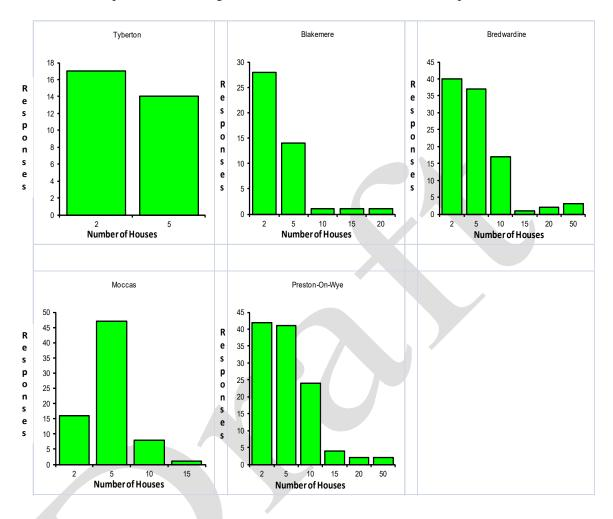
The growth in number of houses that received the most support in each village is:

- Tyberton 5
- Blakmere 5
- Bredwardine 10
- Moccas 8
- Preston-on-Wye 10

The total of 38 houses across the five parishes is consistent with the requirement set out in the HCC core strategy to 2031.

Appendix 4 – The Maximum Size (Number of Houses) of any one Development Site Acceptable by each Village

If the question asked for a number in a band, such as the number of houses that were considered acceptable for each development site, these are set out below in histogram format showing the number of responses received against the number of houses that are acceptable.



Appendix 5 – Listed Buildings within Wyeside Source: Historic England Natural Heritage List

There are a total of 71 Listed Buildings in Wyeside:

Blakemere - 8 Listed Buildings

Cherry Orchard Cottage

Grade II

B4352, Blakemere, County of Herefordshire

Church House Farmhouse

Grade II

B4352, Blakemere, County of Herefordshire

Church of St Leonard

Grade II

B4352, Blakemere, County of Herefordshire

Churchyard Cross Blakemere Green

Grade II

B4352, Blakemere, County of Herefordshire

The Old Vicarage

Grade II

B4352, Blakemere, County of Herefordshire

The Plough

Grade II

B4352, Blakemere, County of Herefordshire

Wells Cottage

Grade II

B4352, Blakemere, County of Herefordshire

Woodlands View

Grade II

B4352, Blakemere, County of Herefordshire

Bredwardine – 28 Listed Buildings

Barn about 100 Metres West of New Weston Farmhouse

Grade II

B4352, Bredwardine, County of Herefordshire

Barn about 250 Metres South West of Town House Farmhouse

Grade II

The Dell, Bredwardine, County of Herefordshire

Barn and Cow House about 10 Metres North West of Fine Street Farmhouse

Grade II

Bredwardine, County of Herefordshire

Barn and Cowhouses about 30 Metres North of Oldhouse

Grade II

Bredwardine, County of Herefordshire

Barn, Cartshed and Cattle Stalls about 20 Metres North East of New Farmhouse

Grade II

Bredwardine, County of Herefordshire

Barn, Cowhouse and Hay Loft about 50 Metres West of Old Court

Grade II

Bredwardine, County of Herefordshire

Bredwardine Lodge

Grade II

Bredwardine Hill, Bredwardine, County of Herefordshire

Bredwardine Bridge

Grade II

Bredwardine Bredwardine, County of Herefordshire

Bredwardine Cottage

Grade II

Bredwardine, Bredwardine, County of Herefordshire

Church of St Andrew

Grade II

Church Lane, Bredwardine, County of Herefordshire

Churchyard Cross

Grade II

Church Lane, Bredwardine, County of Herefordshire

Cowhouse about 75 Metres North West of New Weston Farmhouse

Grade II

B4352, Bredwardine, County of Herefordshire

Davies Memorial about 14 Metres South East of South Porch of Church of St Andrew

Grade II

Church Lane, Bredwardine, County of Herefordshire

New Weston Farmhouse

Grade II

B4352, Bredwardine, County of Herefordshire

Old Court

Grade II

Bredwardine, County of Herefordshire

Old Western Farmhouse

Grade II

Bredwardine, County of Herefordshire

Oldhouse

Grade II

Bredwardine, County of Herefordshire

Outbuilding about 10 Metres South of Town House Farmhouse

Grade II

B4352, Bredwardine, County of Herefordshire

Parry Memorial about 11 Metres South Of South Porch of Church of St Andrew

Grade II

Church Lane, Bredwardine, County of Herefordshire

Parry Memorial about 12 Metres South of South Porch of Church of St Andrew

Grade II

Bredwardine

Parry Memorial about 9 Metres South of Chancel of Church of St Andrew

Grade II

Church Lane, Bredwardine, County of Herefordshire

Powell Memorial about 10 Metres South of Nave of Church of St Andrew

Grade II

Church Lane, Bredwardine, County of Herefordshire

Red Lion Hotel

Grade II

Bredwardine Hill, Bredwardine, County of Herefordshire

Tallat about 100 Metres North West of New Weston Farmhouse

Grade II

B4352, Bredwardine, County of Herefordshire

The Old Vicarage

Grade II

Bredwardine, County of Herefordshire

Thomas Memorial about 11 Metres South East of South Porch of Church of St Andrew

Grade II

Church Lane, Bredwardine, County of Herefordshire

Town House Farmhouse

Grade II

B4352, Bredwardine, County of Herefordshire

Woodhill Memorial About 2 Metres West of Church of St Andrew

Grade II

Church Lane, Bredwardine, County of Herefordshire

Moccas – 15 Listed Buildings

Barn about 20 Metres North of Woodbury Farmhouse

Grade II

Woodbury Lane, Moccas, County of Herefordshire

Barn at Home Farmhouse

Grade II

Moccas, County of Herefordshire

Bridge Lodge

Grade II

Moccas, County of Herefordshire

Church of St Michael and All Angels

Grade I

Moccas, County of Herefordshire

Dawe Lodge

Grade II

Moccas, County of Herefordshire

Estate Building, Home Farmhouse

Grade II

Moccas, County of Herefordshire

Home Farmhouse

Grade II

Moccas, County of Herefordshire

Jimane

Grade II

Moccas, County of Herefordshire

Lower Moccas Farmhouse

Grade II

Moccas, County of Herefordshire

Moccas Court

Grade I

Moccas, County of Herefordshire

Newhouse Farmhouse

Grade II

B4352, Moccas, County of Herefordshire

Round House

Grade II

B4352, Moccas, County of Herefordshire

The Smithy

Grade II

Woodbury Lane, Moccas, County of Herefordshire

Woodbury Farmhouse

Grade II

Woodbury Lane, Moccas, County of Herefordshire

Yew Tree Cottage

Grade II

Preston-on-Wye – 11 Listed Buildings

Church of St Laurence

Grade II

Preston Court, Preston-on-Wye, County of Herefordshire

Churchyard Cross

Grade II

Preston Court, Preston-on-Wye, County of Herefordshire

Cottage at So 391412

Grade II

Preston-on-Wye, County of Herefordshire

Derelict Pair of Cottages about 160 Metres East North East of Lower House Farmhouse

Grade II

Hacton Lane, Preston-on-Wye, County of Herefordshire

Green Farmhouse

Grade II

Old Thatch Close, Preston-on-Wye, County of Herefordshire

Hacton

Grade II

Hacton Lane, Preston-on-Wye, County of Herefordshire

Huntley Court

Grade II

Preston-on-Wye, County of Herefordshire

Lower Bellamore Farmhouse

Grade II

Preston-on-Wye, County of Herefordshire

Preston Court

Grade II

Preston Court, Preston-on-Wye, County of Herefordshire

Stables about 5 Metres South of Green Farmhouse

Grade II

Old Thatch Close, Preston-on-Wye, County of Herefordshire

Upper House

Grade II

Preston-on-Wye, County of Herefordshire

Tyberton – 9 Listed Buildings

Church House Farmhouse

Grade II

B4352, Tyberton, County of Herefordshire

Church of St Mary

Grade II

B4352, Tyberton, County of Herefordshire

Churchyard Cross about 8 Yards South of the Chancel of the Church of St Mary

Grade I

B4352, Tyberton, County of Herefordshire

Fewtrell Monument about 12 Yards South-East of the South Porch of the Church of St Mary

Grade II

B4352, Tyberton, County of Herefordshire

Lower House Farmhouse

Grade II

B4352, Tyberton, County of Herefordshire

Portal about 100 Yards West of Woodfield Farmhouse

Grade II

B4352, Tyberton, County of Herefordshire

The Grove

Grade II

B4352, Tyberton, County of Herefordshire

Titley Cottage

Grade II

Tyberton, County of Herefordshire

Woodfield Farmhouse

Grade II

B4352, Tyberton, County of Herefordshire.

