## Environmental Report



## Peterchurch Neighbourhood Area

August 2017

Herefordshire Council

#### Contents

Non-technical summary

- 1.0 Introduction
- 2.0 Methodology
- 3.0 The SEA Framework
- 4.0 Appraisal of Objectives
- 5.0 Appraisal of Options
- 6.0 Appraisal of Policies
- 7.0 Implementation and monitoring
- 8.0 Next steps
- Appendix 1: Initial SEA Screening Report
- Appendix 2: SEA Scoping Report incorporating Tasks A1, A2, A3 and A4 (July 2014)
- Appendix 3: Consultation responses from Natural England and English Heritage
- Appendix 4: SEA Stage B incorporating Tasks B1, B2, B3 and B4 (October 2015)
- Appendix 5: Options considered
- Appendix 6: Consultation responses to Draft Plan
- Appendix 7: SEA Stage D following reg14 (July 2014)
- Appendix 8: Consultation responses following submission
- Appendix 9: Modification following the examination
- Appendix 10: SEA Stage D assessment of modified policies following examination
- Appendix 11: Environmental Report checklist

#### Non-technical summary

Strategic Environmental Assessment (SEA) is an important part of the evidence base which underpins Neighbourhood Development Plans (NDP), as it is a systematic decision support process, aiming to ensure that environmental assets, including those whose importance transcends local, regional and national interests, are considered effectively in plan making.

Peterchurch Parish Council have undertaken to prepare an NDP and this process has been subject to environmental appraisal pursuant to the SEA Directive. The neighbourhood area comprises the whole administrative parish of Peterchurch and lies approximately 20km to the west of Hereford City and 15km to the east of the Welsh border

The Draft Peterchurch NDP includes seven objectives which underpin an overarching vision and it is intended that these objectives will be delivered by 13 criteria based planning policies include four allocation policies. Four alternative options have been tested.

The environmental appraisal of the Peterchurch NDP has been undertaken in line with the Environmental Assessment of Plan and Programmes Regulations 2004. Stage A of the SEA process involved Scoping and Stage B provides a review and analysis of the NDP. Stage C involved preparing an Environmental Report and Stage D comprises a formal consultation on both this environmental report and the Draft and Submission Plans together with the reassessment of the subsequent modification made during the examination.

The Peterchuch NDP was subject to an independent examination commencing in January 2017, with a Hearing held in July 2017. Modifications were suggested to add clarify to the policies and aid their implementation. No further changes to the NDP are recommended as a result of the reassessment of the SEA.

Following the reassessment, the conclusions set out in the draft Environment Reports are still valid. That is that the Peterchurch NDP is in general conformity with both national planning policy and the strategic policies set out within the adopted Herefordshire Core Strategy.

Habitat Regulations Assessment (HRA) screening showed that a full HRA assessment was required due to parts of the area being within the River Wye SAC hydrological catchment. A separate report has been produced with this regard.

Once made (adopted) by Herefordshire Council, the effects of the policies within the Peterchurch NPD will be monitored annually via the Council's Annual Monitoring Report (AMR).

#### 1.0 Introduction

- 1.1 This report forms the final Strategic Environmental Assessment (SEA) of the Peterchurch Neighbourhood Plan (NDP).
- 1.2 The Peterchurch NDP has been produced by Peterchurch Parish Council. It consists of generic policies for the whole of the neighbourhood area and specific policies for housing, employment and community uses in Peterchurch village.

#### Purpose of the SEA

- 1.3 SEA is a requirement of EC Directive 2001/42/EC (the SEA Directive) which requires the assessment of the effects of certain plans and programmes on the environment to ensure that the proposals in that plan or programme contribute to the achievement of sustainable development.
- 1.4 The Directive was transposed into domestic legislation through the Environmental Assessment of Plans and Programmes Regulations 2004 and which applies to plans with significant environmental effects.
- 1.5. A screening opinion was carried out on the Peterchurch NDP and it concluded that due to the range of environmental designations in and around the parish, there may be significant environmental effects and consequently an SEA would be required.

#### **Neighbourhood Plan Context**

- 1.6 The neighbourhood area comprises the whole administrative area of Peterchurch parish and lies approximately 20km to the west of Hereford City and 15km from the Welsh border.
- 1.7 The neighbourhood area is within the Golden Valley, an area known for its landscape and covers appropriately 2000 hectares. Peterchurch is the principal settlement within the parish. The village comprises of a primary and secondary school, pre-school, GP surgery, Post Officer and Stores, village hall, Police and Fire Station, St Peters church and centre including a library, 2 pubs, restaurant and hairdresser. Local employment units are also present. The neighbourhood area also has two smaller settlements of Hinton and Snodhill and a number of isolated farms and dwellings.
- 1.8 The neighbourhood area boasts many natural features, including 2 Special Wildlife sites and 14 ancient woodlands. There are numerous built heritage assets, too, including 31 listed buildings, 2 Scheduled Monuments and non-designated assets. The neighbourhood area border a National Nature Reserve and site of Special Scientific Interest located at Moccas.
- 1.9 The vision for the neighbourhood area in 2031 outline within the Neighbourhood Plan is;

'Peterchurch should proposer to the benefit of people of all ages. This prosperity will be achieved by ensuring any new development is sustainable development – achieving economic, environment and social progress of this and future generations.'

- 1.10 The NDP objectives are as follows:
  - Objective 1 to promote a level of housing growth that is proportionate to the size of Peterchurch village.
  - Objective 2 to ensure that new housing in Peterchurch village, and parish, is
    provided in a suitable range of tenure, types and sizes so that local people of all ages
    can continue to live in the village and parish, in a suitable home, families are attracted
    to the area, and local housing needs are met.
  - Objective 3 to enhance Peterchurch village's role as a local centre by protecting and improving existing facilities and services.

- Objective 4 to promote local employment and tourism.
- Objective 5 to ensure that the Peterchurch Neighbourhood Plan promotes sustainable development for this and future generations by protecting key environmental assets (eg green spaces and landscapes) and taking account of constraints (eg flooding).
- Objective 6 to ensure that the Peterchurch Neighbourhood Plan helps to tackle traffic and transport issues.
- Objective 7 to ensure the Peterchuch Neighbourhood Plan has widespread community support and takes account of any cross boundary issues emerging from adjoining neighbourhood plans.

#### **Context of Neighbourhood Plans**

- 1.11 NDPs are a relatively new type of planning document that form a key part of the Government's localism agenda. They enable local communities to develop plans that reflect local aspirations, in accordance with strategic policies.
- 1.12 The Peterchurch NDP must therefore conform to national planning policy set within the NPPF and strategic level local policy including the Herefordshire Local Plan (Core Strategy).
- 1.13 The Herefordshire Local Plan (Core Strategy) was adopted on 16 October 2016.
- 1.14 Paragraph 216 of the NPPF and Planning Practice Guidance set out the weight that may be given to relevant policies in emerging plans, including NDPs, and indicated that weight may be given to relevant policies in emerging NDPs according to:
  - The stage of preparation of the emerging plan (the more advanced the preparation, the greater the weight that may be given);
  - The extent to which there are unresolved objections to relevant policies (the less significant the unresolved objections, the greater the weight that may be given); and
  - The degree of consistency of the relevant policies in the emerging plan to the policies in this Framework (the closer the policies in the emerging plan to the policies in the Framework, the greater the weight that may be given).
- 1.15 The Peterchurch NDP has been subject to an independent examination and is seen to hold significant weight in terms of paragraph 126 of the NPPF.
- 1.16 Table 4.14 of the Local Plan (Core Strategy) lists Peterchurch among the settlements which it considers to be sustainable locations for proportional growth in line with the provisions of Policy RA2. Other areas within the neighbourhood areas are considered open countryside under the provision of Policy RA3.
- 1.18 Once made (adopted) by Herefordshire Council, the NDP will have a role in guiding future development proposals within the Peterchurch parish area, by setting out setting out policies against which planning applications will be determined.

#### Structure of SEA

- 1.19 The structure of the document is as follows:
  - Section 2 Explains the SEA methodology and summarises the comments received in respect of the SEA Scoping Report
  - Section 3 Introduces the Peterchurch Neighbourhood Plan objectives and the SEA framework
  - Section 4 Appraises the objectives contained within the Neighbourhood Plan against the SEA framework
  - Section 5 Appraises the options considered within the Neighbourhood Plan against the SEA framework
  - Section 6 Appraises the policies contained within the Neighbourhood Plan against the SEA framework
  - Section 7 Discusses the implementation and monitoring of the Neighbourhood Plan
  - Section 8 Concludes the SEA report by outlining next steps

#### 2.0 Methodology

- 2.1 The SEA process comprised several stages and which are summarised, in some detail, below.
- 2.2 Stage A involved 4 tasks and culminated in a Scoping Report:
  - *Task A1:* Identified and reviewed relevant policies, plans and programmes and environmental protection objectives from European, National and Local sources.
  - *Task A2:* Collected baseline information to provide a picture of past, present and likely future conditions within the area. This helped to establish indicators which will be used to monitor the effects and performance of the Peterchurch NDP.
  - *Task A3:* Focused on the environmental issues identified from the baseline, highlighting key issues and problems within the neighbourhood area.
  - *Task A4:* Used the information gathered from Tasks A1-A3 to develop a set of SEA objectives, sometimes referred to as the 'sustainability framework'.
  - *Task A5:* Collated the results of Tasks A1-A4 within a Scoping Report, a document which was subject to a statutory 5 week consultation.
- 2.3 Stage B involved 4 tasks and assessed the effects of the NDP.
  - Task B1: Tested NDP Objectives against the SEA Objectives
  - *Task B2:* Tested alternative options and developed and refined the NDP policies.
  - Task B3/B4: Predicted and evaluated the significant effects of the NDP
- 2.4 Stage C involved preparing an Environmental Report. This report presents information compiled during Stage B and Stage D of the SEA process and constitutes the Environmental Appraisal of the NDP. It accompanies the Submission Plan during its formal Regulation 16 consultation with people who live, work and carry out businesses in the neighbourhood area, as well as statutory bodies listed in the Neighbourhood Planning (General) Regulations 2012.

2.5 Following the consultation, changes made to the plan for submission have been assessed within task D2 which reassessed the amendments and task D3 which reassesses the cumulative effects of the policies. A further stage D has been undertaken following the modifications. Producing an Environmental Report was therefore a legal requirement and this final Environmental Report represents the last stage of the SEA process and accompanies the post examination version of the plan.

#### **Scoping Report Consultation**

- 2.6 With regard to the SEA scoping assessments, documents A1 to A4 were completed by a Herefordshire Council Planning Officer and sent to the Parish Council for comment, in readiness for a 5 week consultation with statutory bodies, pursuant to the Environmental Assessment of Plans and Programmes Regulations 2004.
- 2.7 After the document was approved by the Parish Council, the Peterchurch SEA Scoping Report was available to four<sup>1</sup> statutory bodies for consultation from 18 June to 23 July 2014.

#### **Consultation outcomes from Statutory Consultees**

- 2.8 The consultation resulted in 2 responses, both of which are attached at Appendix 3.
- 2.9 Both responses were collated and incorporated within this document where relevant.

**Natural England:** List six further documents which should be reviewed as part of SEA Task A1. Also recommend that additional baseline data be sourced in respect of SSSIs, wildlife habitats, landscape character and the quality of agricultural land. It was also suggested that reference to the Historic Landscape Characterisation was made. Natural England agrees that a full Habitat Regulation Assessment was not required.

Response: The six documents referred to have been added to A1 and further baseline data has been incorporated at A2.

**English Heritage:** Made general comments in relation to a range of Scoping Reports which were consulted on at the same time. Suggested that 'heritage assets' be defined and given greater coverage, as opposed to focusing solely on designated assets. Several changes to the wording of certain targets and indicators are suggested, too.

Response: Changes to the wording of relevant indicators and targets have been incorporated into A2 and A4.

Environment Agency: No comments received

Natural Resources Wales: No comments received

Response: N/A

This document is copyright of Herefordshire Council. Please contact the Neighbourhood Planning team if you wish to reuse it in whole or part

<sup>&</sup>lt;sup>1</sup> Statutory consultation bodies: Natural England; English Heritage; Environment Agency Natural Resources Wales

#### 3.0 The SEA Framework

- 3.1 As mentioned previously, Stage A of the SEA identifies and reviews relevant policies, plans and programmes and environmental protection objectives from European, National and Local sources (refer to Table A1 in Appendix 2 for details of those documents that were reviewed in completing Stage A of SEA on the Peterchurch NDP).
- 3.2 The requirement to undertake this 'context review' is contained in Annexes 1(a) and (e) of the SEA Directive which states that an Environmental Report should include:

"...an outline of the contents, main objectives of the plan or programme and relationship with other relevant plans and programmes" and

"...the environmental protection objectives, established at international, Community or Member State level, which are relevant to the plan or programme and the way those objectives and any environmental considerations have been taken into account during its preparation"

#### **Policy context**

- 3.3 The Peterchurch NDP will deliver the Local Plan (Core Strategy) at parish level by adding locally specific detail to strategic policies. As a consequence, the Scoping Report for the NDP was based on the context review Herefordshire Council undertook for its Local Plan (Core Strategy).
- 3.4 The results of this assessment (context review) provide the source of the local baseline data and have been incorporated into the SEA framework. It should be noted that:
  - No list of policies, plans and programmes can ever be exhaustive and that Herefordshire Council has selected those considered to be of particular relevance to the planning system;
  - New or revised plans and policies can emerge during the SEA process
- 3.5 The following strategies and plans have been reviewed and, where appropriate, incorporated within the SA Framework objectives:
  - The EC Conservation of Habitats and Species Regulations (2010) These regulations transpose the Habitats Directive in England, Wales and to a limited extent Scotland by ensuring that activities are carried out in accordance with the Habitats Directive, which is to protect biodiversity through the conservation of natural habitats and species of wild flora and fauna.
  - The EC Water Framework Directive (2000) Commits all EU member states to achieve good qualitative and quantitative status of all water courses by 2015
  - The Wildlife and Countryside Act (1981) The major legal instrument for wildlife protection in Britain, although other significant acts have been passed since. It has numerous parts and supplementary lists and schedules many of which have been amended since publication.
  - Biodiversity 2020: A strategy for England's wildlife and ecosystem services (2011) -Forms part of the UK's Post-2010 Biodiversity Framework by setting out England's contribution towards the UK's commitments under the United Nations Convention of Biological Diversity.
  - The Countryside and Right of Way Act (2000) Creates a statutory right of access on foot to certain types of open land, to modernise the public rights of way system, to

strengthen nature conservation legislation, and to facilitate better management of  $\ensuremath{\mathsf{AONBs}}$ 

- The Natural Environment and Rural Communities Act (2006) Designed to help achieve a rich and diverse natural environment and thriving rural communities through modernised and simplified arrangements for delivering Government policy.
- *Revised EU Sustainable Development strategy* (2009) Sets out a single strategy on how the EU will more effectively meet its long-standing commitment to meet the challenges of sustainable development.
- National Planning Policy Framework (NPPF) (2012) Consolidates the suite of PPG/PPS into one succinct planning policy document.
- *Planning Practice Guidance (2013)* Sets out the vision, objectives and policies for the Herefordshire Local Plan (Core Strategy), which will guide development across the county up to 2031.
- Herefordshire Local Transport Plan 3 (LTP) 2013-2015 Sets out the Council's strategy for supporting economic growth, social inclusion and reducing the environmental impacts of transport, as well as the program of investment for the period April 2013 to April 2015.
- Understanding Herefordshire Report (2014) Important to understand the place such as the local economy natural and built environment in which people live, learn and work as part of understanding their quality of life. Enable development for economy and housing to required levels and growth should be supported by sustainable transport measures.
- *Malvern Hills AONB Management Plan 2014-2018 (2014)* Identifies the issues and challenges facing the special features of the area and contains 24 guiding principles and 46 strategic objectives which will help address them.
- Wye Valley AONB management Plan 2014-2018 (2014) The Management Plan is the prime document which sets out the vision for the area and the priorities for its management.
- *Herefordshire Economic Development Strategy 2011-2016* Aims to increase the economic wealth of Herefordshire by setting out proposals and to support business growth up to 2016.
- Herefordshire Employment Land Study (2012) Includes employment land assessments for the plan period 2011-2031. The study includes Quantitative and Qualitative assessments of employment land, assessment of market demand and need, as well as providing forecasts and recommendations for future employment need over the plan period.
- Herefordshire Strategic Housing Land Availability Assessment (SHLAA) (2009) The SHLAA aims to justify site allocations in plans by:
  - o Identifying sites which are capable of delivering housing development
  - Assessing sites for their housing potential; and
  - Predicting when a site could be developed for housing.
- Herefordshire Local Housing Market Assessment (LHMA) (2013) Builds on an earlier Strategic Housing Market Assessment (SHMA) developed for Herefordshire and Shropshire. Its purpose is to inform the Local Plan's policies regarding housing need and demand (for market and affordable housing) within

each of the 7 Housing Market Areas (HMAs) in Herefordshire between 2011 and 2031.

- Herefordshire Local Housing Requirements Study (2012) Technical assessment of the housing market and potential future local housing requirements which supports planning policy regarding the amount of growth, housing tenure and housing type needed within Herefordshire up to 2031.
- Herefordshire Rural Housing Background Report (2013) Provides the justification for the proportional housing growth targets outlined in the Core Strategy
- *Herefordshire Draft Gypsies and Travellers Assessment (2013)* Assesses the accommodation needs of Gypsies and Travellers across Herefordshire.
- *Herefordshire Local Biodiversity Action Plan (2007)* Focuses conservation efforts on the areas within Herefordshire that will result in the greatest benefit for ecological networks, habitats and species.
- *Building Biodiversity into the LDF (2009)* Provides the Council's Local Plan (Core Strategy) with evidence in respect of biodiversity and geodiversity, identifying both opportunities and constraints across Herefordshire.
- *Herefordshire Green Infrastructure Strategy (2010)* Develops a framework of natural and culturally important features and functions so that planning for a sustainable future is at the heart of planning within Herefordshire.
- *Renewable Energy Study (2010)* Assesses the energy demand within Herefordshire and the ability for the county to accommodate renewable and low carbon energy technologies.
- Herefordshire Playing Pitch Assessment (2012) Produces a strategic framework, audit and assessment and needs analysis of outdoor sports pitches and facilities for Herefordshire. The document arises as a result of a recommendation in the Herefordshire and Worcestershire Sports Facilities Framework to develop local standards for playing fields and sports pitches throughout Herefordshire.
- Open Spaces Study (2006) The 2006 space audit and assessment of need is a snap shot of the quality, quantity and distribution of open space across Herefordshire.
- *Play Facilities Study (2012)* The Play Facilities Study 2012 updates the previous play facilities analysis under the Open Spaces Study 2006 and provides guidance and a framework for the development, delivery and continued sustainability of providing new and improved play facilities for children and young people in Herefordshire to 2031.
- Strategic Flood Risk Assessment (SFRA) and Water Cycle Study (2009) The Strategic Flood Risk Assessment (SFRA) provides a summary of flood risk in Herefordshire to inform the location of future development. The Water Cycle Study examines how water resources and water supply infrastructure, wastewater treatment, water quality, sewerage and flood risk could constrain growth across Herefordshire.
- 3.6 Appendix 1 of the Peterchurch Neighbourhood Plan Scoping Report provides additional detail on the Plans, Policies and Programmes mentioned above and identifies the implications for the SEA and NDP.

#### SEA Objectives and baseline characteristics

3.7 The SEA objectives that were used at Stages A and B of the process are listed in the following table.

SEA C	Dbjective
1	To maintain or enhance nature conservation (biodiversity, flora and fauna)
2	To maintain or enhance the quality of landscapes and townscapes
3	To improve the quality of surroundings
4	To conserver or where appropriate enhance the historic environment and culture heritage
5	To improve air quality
6	To reduce the effect of traffic on the environment
7	To reduce contributions to climate change
8	To reduce vulnerability to climate change
9	To improve water quality
10	To provide for sustainable sources of water supply
11	To avoid, reduce and manage flood risk
12	To conserve soil resources and quality
13	To minimise the production of waste
14	To improve the health of the population
15	To reduce crime and nuisance
16	To conserve natural and manmade resources

- 3.8 The SEA objectives detailed above conform to the SEA Directive, and are derived from the Sustainability Appraisal undertaken for the Herefordshire Local Plan Core Strategy 2011-2031.
- 3.9 Baseline information gathered during Stage A of the SEA process provided details of the current environmental characteristics of the neighbourhood area and the status of its natural assets and features (refer to Appendix 2). This information was analysed as part of Task B2 of SEA, which looked at the extent to which the emerging NDP policies will help or obstruct these characteristics.
- 3.10 Following the completion of Task B2 of SEA it was apparent that the largest environmental issue within the Parish Council have is the impact of any development of flooding associated with the River Dore.
- 3.11 The NDP propose a site for the expansion of an employment area and a proposed car park for the local high school. The plan also reflects a current planning application for housing within its policy. All other policies are criteria-based. On this basis, the delivery of the NDP should need to ensure that sufficient criteria and mitigation in place to support the delivery of any development or proposal without increasing the risk of flooding and its associated issues.
- 3.12 Baseline characteristics within the SEA detail the current environmental status of environmental characteristics in the neighbourhood plan area from different sources. The source of Baseline Information used in Table A2 in Appendix 3, and analysed in Table B2 can be found in Appendix 3 Baseline characteristics in relation to the neighbourhood area for the Peterchurch Neighbourhood Plan SEA objectives are listed below.

SEA	Papalina Data / Characteristic	Euture Deceline transfe				
Objective	Baseline Data / Characteristic	Future Baseline trends				
	The 2011-2013 AMR does not contain updated conservation data. 2010/11: 27% of Herefordshire's SSSI land was in favourable condition.	% of SSSI land in favourable condition (Increase) % of SSSI land in unfavourable condition but recovering (Increase)				
To maintain and enhance nature	2010/11: 17 Habitat Action Plans and 14 Species Action Plans are currently in operation across Herefordshire.	% of SSSI land in unfavourable condition and declining (Decrease)				
conservation (biodiversity, flora and fauna)	04/08/14 – status of the one bordering SSSI (Moccas Park) is favourable. The existing status of the Wye SAC between Hay and the Lugg confluence is currently meeting its phosphate target and is meeting the conservation targets.	To capitalise on opportunities to enhance the areas of value to nature conservation as much as possible.				
	Peterchurch Parish has: 1 SSSI, 2 SWS, and 14 ancient woodlands The River Wye SAC borders the Parish. There are no NNRs and SINCs within the Parish.					
To maintain and enhance the quality of landscapes and townscapes	There are no outstanding enforcement actions or appeals concerning local loss of heritage assets and locally important buildings within the neighbourhood area at present.	To wherever possible improve upon or otherwise maintain current status.				
To improve quality of surroundings	In terms of Peterchurch itself, the study reveals that parking space is inadequate. In addition there is currently inadequate provision of public open space in the village.	No specific targets identified				
To conserve and where appropriate enhance the historic environment and cultural heritage	There are numerous listed buildings within the parish and two SAMs (Snodhill and Urishay castle sites) both of which are on the Buildings at Risk Register, There are no outstanding enforcement actions or appeals concerning locally important buildings within the parish at present.	To conserve and where possible enhance historic assets				
To improve air quality	Between 2005 and 2010 Herefordshire's total and per capita carbon emission reduced by 7% and 8% respectively; while UK's total and per capita carbon emission reduced by 8% and 12% respectively within the same period. This suggests that air quality is improving.	To reduce the overall carbon emissions.				
To reduce the effect of traffic on the environment	% of Herefordshire residents who travel to work by: Car: 70.1%, Foot: 14.7:,Bicycle: 4.3%,Bus: 2%, Train: 0.8%,Motorbike: 0.8%,Taxi: 0.3%,Other: 7%.	To encourage the take up of lesser polluting modes of transport.				
To reduce contributions to climate change	Herefordshire latest figure of C02 emissions per capita-dates back to 2010: 1.61 million tonnes (mtCO <sup>2</sup> )	To reduce the overall carbon emissions.				

To reduce vulnerability to climate change	Reduce the risk of flooding-There have been no approvals contrary to EA advice since reporting began in 2004.The 2011-2013 AMR does not contain updated conservation data. Some areas of the village are subject to flooding from the River Dore.	To have no applications permitted contrary to EA advice.
To improve water quality	Percentage of river length assessed as good or very good chemical quality and ecological quality as required by the Water Framework Directive. Latest figure dates back to 2005: 84% The River Lugg section of the SAC is currently exceeding phosphate targets. Some parts of the northern and eastern parts of the neighbourhood area is within the River Wye catchment.	To ensure that rivers meet their conservation objectives and do not fall below the required standard of quality.
To provide for sustainable sources of water supply	Peterchurch parish falls into the Herefordshire Conjunctive Use Water Resource Zones (WRZs), one of 6 zones covering Herefordshire. 39% of demand is from non-household use.	No specific targets identified
To avoid, reduce and manage flood risk	Number of planning permissions granted contrary to the advice of the Environment Agency on flood defence grounds. The 2011-2013 AMR does not contain updated conservation data.	To have no applications permitted contrary to EA advice.
To conserve	Around the village of Peterchurch the soil classification is Grades 2 to 3. Around the remainder of the parish it is mainly Grades 3 and 4.	Measure the number of hectares of best and most versatile soil lost through development
soil resources and quality	Percentage of all new development completed on previously developed land.2010/11: 67%2011-13: 57%.	To increase the number of homes built on PDL in line with the provisions of
	The Parish Area has the following landscape types: wooded hills and farmlands; principal settled farmlands.	national planning policy
To minimise the production of waste	No baseline data available	No specific targets identified.
To improve health of the population	There is a GP surgery within the village however, medical provision is effectively out of the parish	No specific targets identified.
To reduce crime and nuisance	No baseline data available	No specific targets identified.
	The Parish Area has the following landscape types: wooded hills and farmlands; principal settled farmlands.	
To conserve natural and manmade resources	There are 31 listed buildings within the parish and two SAMs (Snodhill and Urishay castle sites) both of which are on the Buildings at Risk Register, There are no outstanding enforcement actions or appeals concerning locally important buildings within the parish at present.	

3.13 There are three objectives for which there is no local baseline data available and therefore this provides a limitation on the baseline data and whether the NDP policies are able to more towards or away from this data, this also means that there are no future trends to link the SEA objective too.

#### 4.0 Assessing the NDP Objectives

- 4.1 The objectives listed in the NDP aim to realise the vision for Peterchurch. There are a total of seven objectives, these are listed in para 1.10 above.
- 4.2 The table below tests these NDP objectives against the SEA objectives, providing a summary of the results of Task B1 of SEA. The full results are available at Appendix 4 of this report.
- 4.3 The majority of those NDP objectives which have a relationship with the SEA framework are positively compatible with it or further clarification is required to fully assess the effects.
- 4.4 Task B1 of the SEA identified that the seven NDP objectives were compatible with the SEA framework.
- 4.5 Task B1 also required objectives to be SMART assessed. These too were seen as compatible

Key:	
+	Compatible
-	Possible conflict
0	Neutral
х	No relationship between objectives
?	Unclear, more information needed

NDP Options	SE	SEA Objectives														
	1	2	3	4	5	6	7	8	9	10	11	12	13	14	15	16
Objective 1	?	?	?	?	+	+	?	+	?	+	?	+	+	+	x	?
Objective 2	X	X	Х	+	Х	х	Х	X	X	X	X	х	X	+	x	х
Objective 3	+	+	+	+	+	+	+	+	X	Х	+	Х	Х	+	+	+
Objective 4	?	?	0	+	0	-	-	?	?	0	?	0	0	+	+	X
Objective 5	+	+	+	+	+	+	+	+	+	+	+	+	+	+	+	+
Objective 6	+	+	+	Х	0	+	+	X	Х	Х	х	x	+	+	+	?
Objective 7	+	+	+	+	+	+	+	+	+	+	+	+	+	+	+	+

#### 5.0 Assessing the NDP Options

- 5.1 The options that were considered during the development of the Peterchurch Neighbourhood Plan were supplied by the parish council and have been assessed as part of the SEA. These options were predominately concerning the method of managing the proportional growth of Peterchurch village, no options were supplied regarding the whole plan area. The summary matrix of the assessment can be found in Table B2 options these tables are in Appendix 4.
- 5.2 The options covered were are followed;
  - Do nothing.
  - Manage future housing using a settlement boundary
  - Allocate sites and identify a settlement boundary.

- 5.3 A 'do nothing' option was also considered by Peterchurch Parish Council, i.e. not undertaking a Neighbourhood Development Plan, however this was disregarded at an early stage by the Parish Council as it was considered the majority of the community would support the work undertaken for a Neighbourhood Plan.
- 5.4 The second option of allocation sites for housing was considered. Pursuing this 2<sup>nd</sup> option would have given greater certainty over future development within the area particularly within Peterchurch, where proportional growth is expected. If required mitigation criteria can be added to site allocations policies to ensure all SEA objectives are achieved. However, this was not seen as the favoured option by the community as an existing planning application has been made within the village.
- 5.5 The third option of designating settlement boundaries would also have seen a positive effect on the baseline. The designation of a settlement boundary will give additional certainty and help define those areas considered as the built form and open countryside. This can aid the direction of further growth to maintain the quality of the landscape and surroundings. There is less certainty over the positive effects on the baseline as any growth with be adjudged by criteria based policy. Within the draft plan, a settlement boundary has been drawn for Peterchurch.

NDP Options	SEA	SEA Objectives														
	1	2	3	4	5	6	7	8	9	10	11	12	13	14	15	16
Option 1	Х	X	Х	Х	Х	X	X	Х	X	Х	Х	Х				X
Option 2	++	++	++	++	++	+	++	++	++	+	++	+				++
Option 3	+	+	+	+	+	+	+	+	+	+	+	+				+

#### 6.0 Appraisal of the policies

- 6.1 A key part of developing a plan such as the Peterchurch NDP is developing a range of options and testing these, so that a preferred way forward can be selected.
- 6.2 The plan has been organised with a set of general overarching policies for the whole neighbourhood area and four specific allocation proposals. These emerging set of draft policies have been appraised for the purposes of Stage B of the SEA:
  - Policy P1 New housing development in Peterchurch village
  - Policy P1/1 Land adjoining Hawthorne Rise
  - Policy P2 New housing development in the countryside
  - Policy P3 Rural exception housing
  - Policy P4 Ensuring an appropriate range of tenure, types and sizes of houses
  - Policy P5 Peterchurch village centre
  - Policy P6 Peterchurch schools
  - Policy P6/1 Improved school car parking
  - Policy P7 Promoting local employment and tourism
  - Policy P8 Old Forge Industrial area
  - Policy P8/1 Extension of Old Forge Industrial Estate
  - Policy P9 Landscape
  - Policy P10 Green spaces and infrastructure
  - Policy P10/1 Land off Bazeley Lane

- Policy P11 Heritage assets
- Policy P12 Dark Skies
- Policy P13 Traffic and Transport

#### Stage B of SEA

- 6.3 In the context of Task B1 of SEA, the previous section of this report identified that many of the NDP objectives were compatible with the SEA framework, while others had either a neutral impact, no relationship with the SEA objectives or if needed; further information such as location of development. Additional policy safeguards within the NDP and Local Plan (Core Strategy) would help mitigate any possible conflicts.
- 6.4 With regard to Task B2 of SEA, the NDP policies were measured against both the SEA framework and the baseline characteristics identified during Stage A of the process; here, there was no baseline data available in respect of SEA Objectives 3 and 9. Full details of this appraisal are attached at Appendix 3.
- 6.5 The policies largely score as positive against the SEA objectives and will not, therefore, have an adverse impact on the baseline characteristics or immediate environmental impacts. This is because they are criteria based policies which only consider schemes on their own merits, as and when planning applications are submitted to the local planning authority. It was suggested within the Draft Environmental Report that some policies would benefit from additional criteria in order to strengthen them against any risk to environmental assets or highlight mitigation measures, this is particularly relevant to Policy P6 and P6/1 and Policy P8 and P8/1.
- 6.6 There are some unknown factors, particularly where the location of specific piece of development is not yet known.
- 6.7 Two policies were considered to not be fully compatible with the SEA objectives as written within the Draft NDP (September 2015). Policy P6 and P8 both proposed development within the Flood Zone 3 according to the Environment Agency flood maps. The site is also adjacent to the River Dore. The policy did not include any reference mitigation relating to these issues but no further details are included or explanation to whether any detailed assessment or investigation with the Environment Agency has been undertaken. It was considered an assessment needs to be undertaken regarding the flooding aspects of this site and the potential impact on the watercourse. Therefore the policy was considered not in conformity with the Core Strategy as details of a sequential test and flooding issues have not been included in accordance with Policy SD3. Therefore was not fully compatible with the objective of the SEA.

	SE	SEA Objectives														
NDP Options	1	2	3	4	5	6	7	8	9	10	11	12	13	14	15	16
Policy P1	+	+	+	+	х	Х	х	х	+	+	+	+	+	+	+	х
Policy P1/1	+	0	+	+	0	+	+	?	+	+	?	0	+	+	+	+
Policy P2	?	0	0	0	0	0	х	х	?	?	?	+	+	+	+	+
Policy P3	х	0	0	0	0	0	х	х	?	?	х	х	х	+	+	+
Policy P4	?	+	+	0	0	0	х	?	Х	Х	х	0	0	+	+	+
Policy P5	0	+	+	?	0	+	Х	?	?	Х	?	?	0	+	+	+
Policy P6 P6/1	+	+	+	Х	+	++	+	?	Х	+	0	+	Х	+	+	Х
Policy P7	+	+	+	0	0	+	0	0	Х	Х	+	+	+	+	+	+
Policy P8 P8/1	0	+	+	Х	+	+	0	0	0	Х	?	Х	+	+	+	+
Policy P9	+	+	+	+	0	Х	Х	+	+	+	+	+	+	+	+	+

Policy P10	+	+	+	+	+	+	Х	Х	Х	Х	+	Х	Х	+	Х	+
Policy P11	0	+	+	+	0	Х	х	Х	х	Х	Х	Х	+	+	+	+
Policy P12	+	+	+	+	+	Х	+	+	х	Х	Х	Х	+	+	+	+
Policy P13	?	0	+	0	0	+	+	+	х	Х	Х	Х	+	+	+	+

- 6.9 The results of Task B3, as shown at Appendix 3, demonstrate that the cumulative impact of the NDP policies over the course of the plan period is generally positive. Although some policies may have a neutral or uncertain impact during the first 5 years of the plan period, there is no reason why they cannot have a positive effect in the medium to long-term due to policy safeguards included in the Local Plan (Core Strategy); these safeguards should avoid or mitigate against unacceptable adverse impacts.
- 6.10 Task B4 of SEA brings together the results of earlier tasks and thus identifies the cumulative impact of the entire of the NDP. This task, which is also attached at Appendix 3, reveals that the objectives and policies contained in the NDP are by and large in general conformity with the Local Plan (Core Strategy), save those specific mentions as needed a review in further drafts of the plan. If these amendments are made it is considered that the cumulative effect of the plan will contribute to the achievement of the SEA objectives.

#### Stage D – assessment of amended policies within the Submission NDP (July 2016)

- 6.11 As mentioned previously, 9 policies were refined following the Draft Plan consultation which took place from the 9 November to 21 December 2015. These changes were necessitated by comments received during the consultation period rather than specifically to the Environmental Report.
- 6.12 Two policies have additional criteria reflect recommendations within the Draft Environmental Report. This has strengthen policies in relation to flood risk within the hydrological catchment. Other policies have received minor amendments to help clarify the policy criteria.
- 6.13 Two additional policies have been added to protect areas of land as Local Green Space.
- 6.14 The results of this further assessment can been seen in detail within Appendix 6. They reveal that the outcomes of the Stage B process mentioned above were largely unaffected or strengthened by the refinements to these policies

#### Stage D – assessment of the modification post examination (July 2017)

- 6.15 Following the draft plan consultation at regulation 14 and the submission NDP consultation at reg16, the plan has now been subject to an independent examination including a hearing during July 2017 by Robert Bryan. He has reported that the NDP has met the Basic Conditions subject to a number of minor modifications to the policies. These can be seen in Appendix 9.
- 6.16 The policies which have been modified during the examination and subsequently reassessed are listed below. Many of these modifications were connected with a recent planning permission and appeal decision or to add clarify to the text to aid the implementation rather than major changes in policy directions or stance.
  - Policy P1
  - Policy P5
  - Policy P8
  - Policy P9
  - Policy P10/1
  - Policy P10
  - Policy P11
  - Policy P13

- 6.17 Some policies have been deleted as a result of the examination; namely Policy P2, Policy P3, and Policy P7. Policy P4 was only subject to a minor amendment and therefore has not been reassessed.
- 6.18 The modification have been accepted by Herefordshire Council and have been made to the plan. A reassessment of the policies with their modifications has been undertaken, the results of which are contained within appendix 10.
- 6.19 It has been concluded that the modification made will not have a significant adverse impact on the SEA objectives and therefore the conclusions of the SEA remain the same as previously reported.

#### 7.0 Implementation and monitoring

- 7.1 Herefordshire Council as the Local Planning Authority should make arrangements to monitor the significant effects of implementing a neighbourhood plan.
- 7.2 Indeed, Regulation 17 of the Environmental Assessment of Plans and Programmes Regulations 2004 requires the Local Planning Authority to monitor the significant environmental effects of the implementation of any NDP that was subject to SEA, in order to identify unforeseen adverse effects at an early stage and to enable appropriate remedial actions.
- 7.3 Accordingly, Herefordshire Council will monitor outcomes from the NDP policies and the results of these will be reported in the Council's Annual Monitoring Report (AMR).
- 7.4 The AMR runs from 1 April to 31 March each year and the topics covered therein include the following:
  - Housing delivery;
  - Previously developed land
  - Housing completions
  - Affordable housing conditions
  - Employment land delivery.

#### 8.0 Next steps

- 8.1 This report will accompany the post examination version of the Peterchurch NDP. The plan will move to referendum and subject to a successful outcome, final adoption towards the end of 2017.
- 8.2 Any changes made to the NDP as a result of a future review will trigger the need to undertake a further SEA.

# Appendix 1



#### Initial Habitat Regulations Assessment and Strategic Environmental Assessment Screening Notification

#### The Neighbourhood Planning (General) Regulation 2012 (Reg. 32)

**Conservation of Habitats and Species Regulations 2010 (d)** 

Neighbourhood Area:	Peterchurch Neighbourhood Area					
Parish Council:	Peterchurch Parish Council					
Neighbourhood Area Designation Date:	06/12/2012					

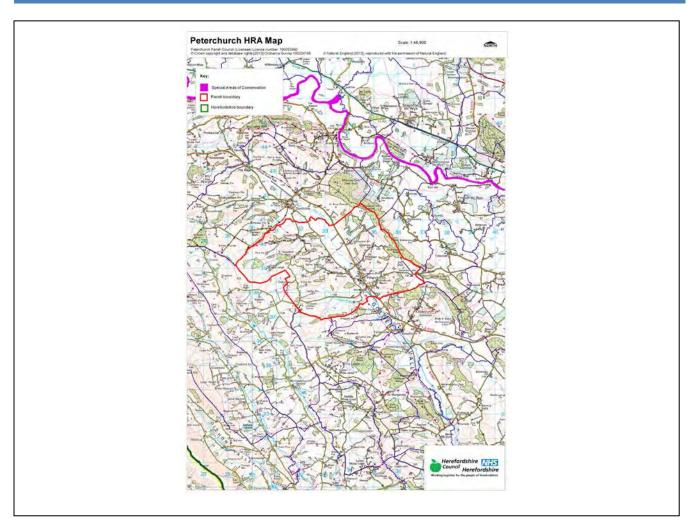
#### Introduction

This Initial Habitat Regulations Assessment (HRA) and Strategic Environmental Assessment (SEA) Screening has been undertaken to assesses whether any European sites exist within or in proximity to the neighbourhood area which could be affected by any future proposals or policies.

Through continual engagement the outcomes of any required assessments will help to ensure that proposed developments will not lead to Likely Significant Effects upon a European Site or cause adverse impacts upon other environmental assets, such as the built historic or local natural environment.

This document is copyright of Herefordshire Council, please contact the Neighbourhood Planning team if you wish to reuse it in whole or part

### HRA Initial Screening: Map showing relationship of Neighbourhood Area with European Sites (not to scale)



#### **Initial HRA Screening**

#### River Wye (including the River Lugg) SAC:

Does the Neighbourhood Area have the River Wye (including the River Lugg) in or next to its boundary?	N	The River Wye is 1.87km away from the Parish border
Is the Neighbourhood Area in the hydrological catchment of the River Wye (including the River Lugg) SAC?	Y	The east of the Parish is within the River Wye hydrological catchment area.
If yes above, does the Neighbourhood Area have mains drainage to deal with foul sewage?	Y	There is mains drainage at Peterchurch

#### Downton Gorge SAC:

Is the Neighbourhood Area within 10km of	Ν	Downton Gorge is 32.49km away from
Downton Gorge SAC?		the Parish

#### **River Clun SAC:**

Does the Neighbourhood Area include: Border Group Parish Council or Leintwardine Group Parish Council?	N	River Clun does not border the Parish	
--	---	---------------------------------------	--

#### **Usk Bat Sites SAC:**

Is the Neighbourhood Area within 10km of the SAC boundary?	N	Usk Bat Sites are 24.5km away from the Parish

#### Wye Valley & Forest of Dean Bat Sites SAC:

th	s the Neighbourhood Area within 10km of any of he individual sites that make up the Wye Valley & Forest of Dean Bat Sites?		The Group Parish is 33.5km away from Wye Valley and Forest of Dean Bat Sites
----	--	--	---

#### Wye Valley Woodlands SAC:

Is the Neighbourhood Area within 10km of any of the individual sites that make up the Wye Valley	N The Parish is 29.25km away from the Wye Valley Woodlands
Woodlands Site?	

#### HRA Conclusion:

The assessment above highlights that the following European Sites will need to be taken into account in the future Neighbourhood Development Plan for the Peterchurch Neighbourhood Area and a Full HRA Screening will be required.

#### **European Site**

(List only those which are relevant from above)

River Wye (including the River Lugg) SAC

#### Strategic Environmental Assessment Initial Screening for nature conservation landscape and heritage features

The following environmental features are within or in general proximity to the Peterchurch Neighbourhood Area and would need to be taken into account within a Strategic Environmental Assessment. In addition, the NDP will also need to consider the other SEA topics set out in Guidance Note 9a to ensure that the plan does not cause adverse impacts.

SEA features	Total	Explanation	SEA
			required
Air Quality Management Areas	0	There are no AQMA's within the Parish	Ν
Ancient Woodland	14	Woodbury Hill Wood, Crick Dee Wood, Ton Wood, Mount Sill Wood, Birchypark Wood (border), Barnetts Hill Wood (border), Lower Park Wood (border), Hinton Wood, Greens Wood (border), Hom Brow, Wallstone Wood, Park Wood, Twyn Coed, Sawpit Wood	Ŷ
Areas of Archaeological Interest	0	There are no AAI's within the Parish	Ν
Areas of Outstanding Natural Beauty	0	There are no AONB's within the Parish	N
Conservation Areas	0	There are no Conservation Areas within the Parish	Ν
European Sites	0	There are no SACs within the Parish	Ν
Flood Areas		Flood Zones 2 and 3 follow the River Dore through the Parish	Y
Listed Buildings	Numerous	There are numerous listed buildings scattered throughout the Parish	Y
Local Nature Trails	2	The Herefordshire Trail, Three Rivers Ride	Y
Local Sites (SWS/SINCs/RIGS)	2 (SWS)	Moccas Park & adjoining woodlands, Greens & Wallstone Woods and Whitehall Coppice	Y
Long distance footpaths/trails (e.g. Herefordshire Trail)	2	See Local Nature Trails above	Y
Mineral Reserves	0	There are no Minerals Reserves sites within the Parish	Ν
National Nature Reserve	1	Moccas Park (border)	Y
Registered & unregistered parks and gardens	1 Registered 1 Unregistered	Registered: Moccas Court (border) Unregistered: Tyberton Court (border)	Y
Scheduled Ancient Monuments	2	Shell Keep Castle and associated fishponds at Snodhill; Motte Castle, Post Medieval House and Garden remains east of Urishay Castle Farm	Y
Sites of Special Scientific Interest	1	Moccas Court (Favourable (part) Unfavourable Recovering (part)) (border)	Y

#### **Decision Notification:**

The initial screening highlights that the Neighbourhood Development Plan for the Peterchurch Neighbourhood Area:

a) Will require further environmental assessment for Habitat Regulations Assessment and Strategic Environmental Assessment.

Assessment date: 24/05/2013

Assessed by: James Latham

#### **Appendix 1: European Sites**

The table below provides the name of each European Site, which has been screened in for the purposes of neighbourhood planning in Herefordshire; includes their site features of integrity; and vulnerability data. This is based on the sites individual features of integrity and their vulnerabilities, which could include distance criteria. This has been used in identifying which parishes are likely to require a full HRA Screening of their future Neighbourhood Development Plan, to establish if their plan might have Likely Significant Effects on a European Site.

#### **Downton Gorge**

Site Features: Tilio-Acerion forests of slopes, screes and ravines

Vulnerability data: 10km for air quality associated with poultry units or other intensive agricultural practices.

**River Clun** 

Site Features: Freshwater pearl mussel Margaritifera margaritifera

Vulnerability data: Water quality is important to maintain the site feature. Parishes either side of the River Clun will be affected.

#### **River Wye**

**Site Features:** Water courses of plain to montane levels with the *Ranunculion fluitantis* and *Callitricho-Batrachion* vegetation. Transition mires and quaking bogs. White-clawed (or Atlantic Stream) crayfish *Austropotamobius pallipes.* Sea lamprey *Petromyzon marinus.* Brook lamprey *Lampetra planeri.* River lamprey *Lampetra fluviatilis.* Twaite shad *Alosa fallax.* Atlantic salmon *Salmo salar.* Bullhead *Cottus gobio.* Otter *Lutra lutra.* Allis shad *Alosa alosa* 

**Vulnerability data:** Proximity: Developments should not be within 100m of the designated bank. Some developments beyond 100m may also have impacts based on proximity and these issues should be addressed where possible when developing NDP policy and choosing site allocations.

Water Quality: Within the whole catchment of the River Wye, which includes the River Lugg, mains drainage issues with regards to water quality are being resolved through the Core Strategy / Local Plan and development of a Nutrient Management Plan. Welsh Water should be consulted to ensure that the proposed growth will be within the limit of their consents.

Otters: "An otter will occupy a 'home range', which on fresh waters usually includes a stretch of river as well as associated tributary streams, ditches, ponds, lakes and woodland. The size of a home range depends largely on the availability of food and shelter, and the presence of neighbouring otters. On rivers, a male's home range may be up to 40km or more of watercourse and associated areas; females have smaller ranges (roughly half the size) and favour quieter locations for breeding, such as tributary streams.

Otters without an established home range are known as 'transients'. They are mostly juveniles looking for a territory of their own, or adults that have been pushed out of their territories. Transient otters may use an area for a short while, but they will move on if conditions are not suitable or if they are driven away by resident otters. Transients will have been important in extending the range of otters, but they are very difficult to identify from field signs.

Within a home range an otter may use many resting sites. These include above-ground shelters, such as stands of scrub or areas of rank grass, and underground 'holts' – for example, cavities under tree roots and dry drainage pipes."

(Source: EA website: http://www.environmentagency.gov.uk/static/documents/Business/Otters the facts.pdf accessed 09/04/2013)

#### **Usk Bat Site**

**Site Features:** Annex I habitats present as a qualifying feature, but not a primary reason for site selection: European dry heaths, Degraded raised bogs still capable of natural regeneration, Blanket bogs, Calcareous rocky slopes with chasmophytic vegetation, Caves not open to the public, *Tilio-Acerion* forests of slopes, screes and ravines. Annex II species of primary reason for site selection: Lesser horseshoe bat *Rhinolophus hipposideros*, UK population 5%, although it is suggested this is an underestimate.

**Vulnerability data:** Lesser Horseshoe bats are known to migrate between 5km and 10km between their summer and winter roosts. The Lesser Horseshoe Bat is vulnerable to disturbance; light pollution; and habitat loss. Check with the planning ecologist for other issues.

#### Wye Valley and Forest of Dean Bat Sites

**Site Features:** Annex II species that are a primary reason for site selection: Lesser horseshoe bat *Rhinolophus hipposideros*. Greater horseshoe bat *Rhinolophus ferrumequinum* 

**Vulnerability data:** Lesser Horseshoe bats are known to migrate between 5km and 10km between their summer and winter roosts. The Lesser Horseshoe Bat is vulnerable to disturbance; light pollution; and habitat loss. Check with the planning ecologist for other issues.

Greater Horseshoe bats are known to migrate between 20-30km between their summer and winter roosts.

NDPs closest to the European Site will need to consider:

Woodland habitat buffer.

Lesser Horseshoe Bat: Old buildings; woodland locations; sheltered valleys, extensive deciduous woods or dense scrub, close to roost sites. In areas of fragmented habitats, linear habitats such as hedgerows are important corridors. Vulnerable to loss or disturbance of both summer and winter roosts and removal of linear habitat.

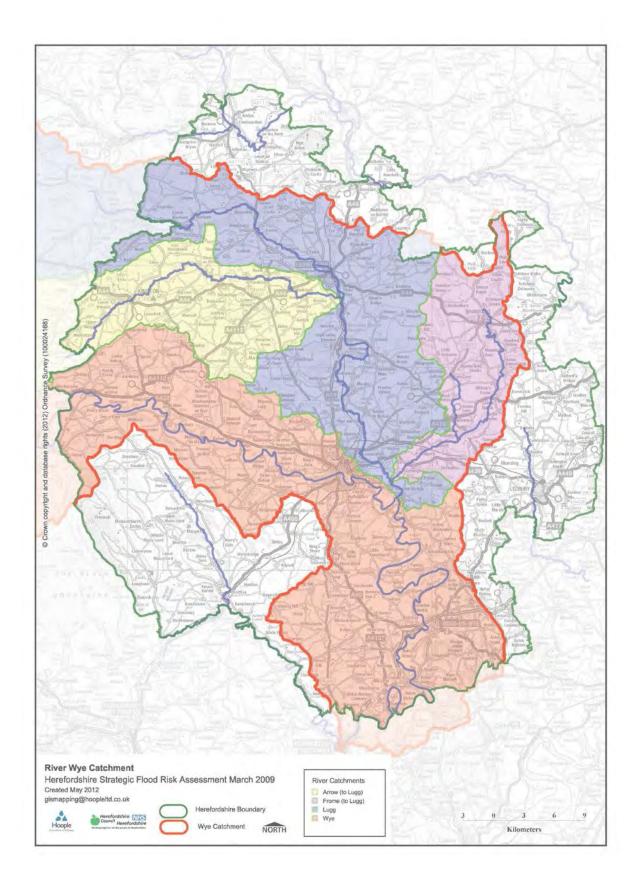
Greater Horseshoe Bat: Large buildings, pasture, edge of mixed deciduous woodland and hedgerows. Mixed land-use especially south-facing slopes, favours beetles, moths and insects they feed on. During the winter they depend on caves, abandoned mines and other underground sites for undisturbed hibernation. A system/series of sites required. Vulnerable to loss of insect food supply, due to insecticide use, changing farming practices and loss of broad-leaved tree-cover and loss / disturbance of underground roosts sites.

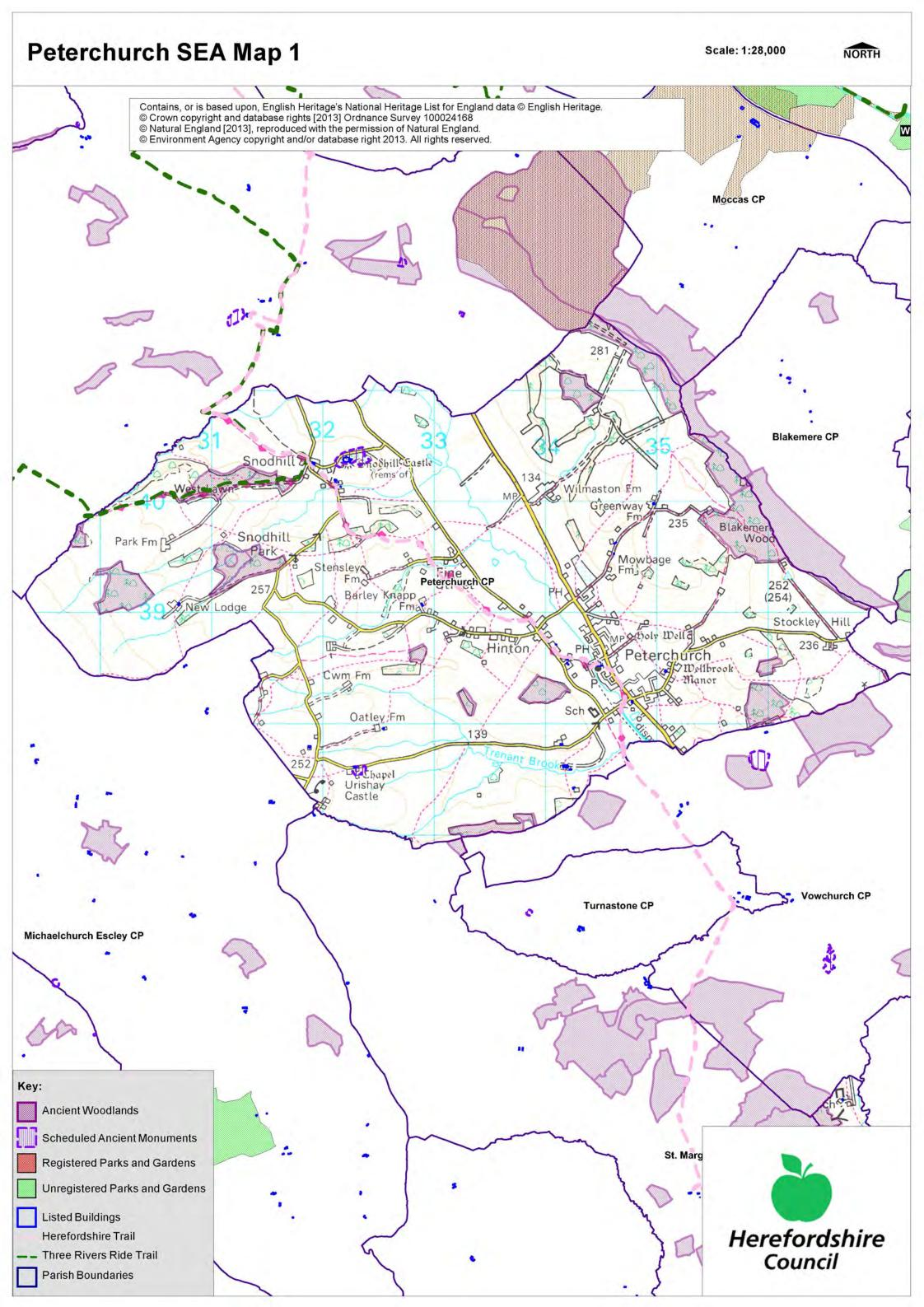
#### Wye Valley Woodlands

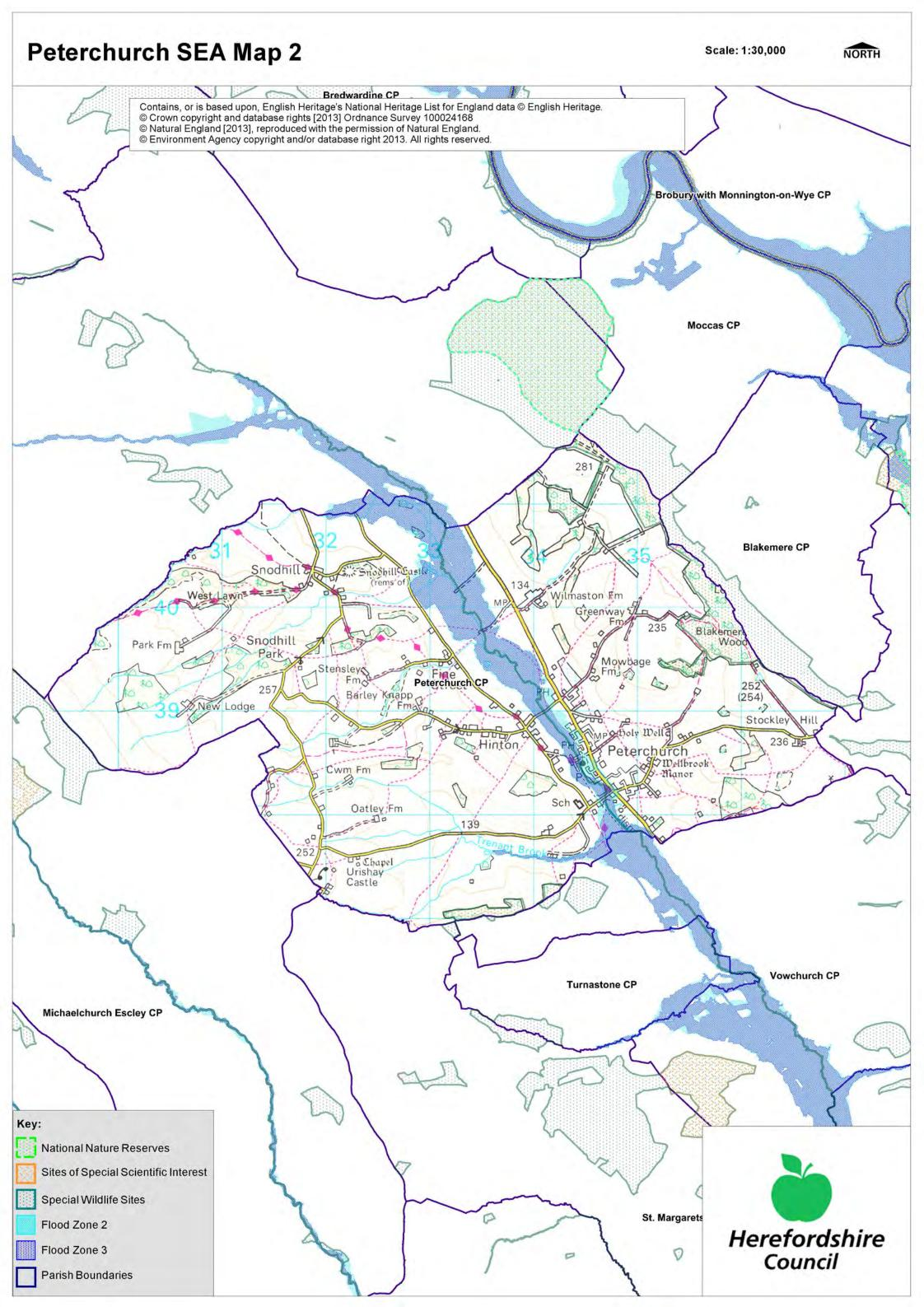
**Site Features:** Annex I habitats that are a primary reason for site selection: Beech forests *Asperulo-Fagetum, Tilio-Acerion* forests of slopes, screes and ravines, *Taxus baccata* woods of the British Isles. Annex II species present as a qualifying feature, but not a primary reason for site selection: Lesser horseshoe bat *Rhinolophus hipposideros*, 51-100 residents

**Vulnerability data:** Lesser Horseshoe bats are known to migrate between 5km and 10km between their summer and winter roosts. The Lesser Horseshoe Bat is vulnerable to disturbance; light pollution; and habitat loss. Check with the planning ecologist for other issues. NDPs closest to the European Site will need to consider: Woodland habitat buffer. Lesser Horseshoe Bat: Old buildings; woodland locations; sheltered valleys, extensive deciduous woods or dense scrub, close to roost sites. In areas of fragmented habitats, linear habitats such as hedgerows are important corridors. Vulnerable to loss or disturbance of both summer and winter roosts and removal of linear habitat.

#### Appendix 2: Wye Catchment Map







# Appendix 2

## Strategic Environmental Assessment



### Peterchurch Neighbourhood Area

### **Scoping Report**

October 2014



#### **Consultation on the Scoping Report**

The aim of the consultation process is to involve and engage with statutory consultees and other relevant bodies on the scope of the appraisal. In particular, it seeks to:

- Ensure the SEA is both comprehensive and sufficiently robust to support the Neighbourhood Development Plan during the later stages of full public consultation;
- Seek advice on the completeness of the plan review and baseline data and gain further information where appropriate;
- Seek advice on the suitability of key sustainability issues;
- Seek advice on the suitability of the sustainability objectives.

Comments on this Scoping Report have been invited from the three consultation bodies as required by the SEA regulations, together with the Natural Resources Wales.

The three consultation bodies are as follows:

- 1. Natural England;
- 2. English Heritage;
- 3. Environment Agency.



#### Template A1: Identification and review of local Neighbourhood Area relevant plans, policies and programmes

Parish Council Name: Peterchurch

#### Neighbourhood Development Plan Name: Peterchurch Neighbourhood Plan

#### Date completed: May 2014

Plans and Programmes	Type of document	Date	Overview	Key message, target/objective/indicator	SEA topic(s) <sup>1</sup>	Implications for the NDP and SEA
The EC Conservation of Habitats and Species Regulations	European Union Legislation	2010	These regulations transpose the Habitats Directive in England, Wales and to a limited extent Scotland by ensuring that activities are carried out in accordance with the Habitats Directive, which is to protect biodiversity through the conservation of natural habitats and species of wild flora and fauna.	The Regulations make it an offence (subject to exceptions) to deliberately capture, kill, disturb, or trade in the animals listed in Schedule 2, or pick, collect, cut, uproot, destroy, or trade in the plants listed in Schedule 4. However, these actions can be made lawful through the granting of licenses by the appropriate authorities.	<ul> <li>Biodiversity</li> <li>Cultural heritage and the landscape</li> </ul>	The Neighbourhood Plan should be compliant with all the relevant legislation and regulations.
The EC Water Framework	European Union	2000	Commits all EU member states to achieve good	Aims for 'good status' for all ground and surface waters (rivers, lakes,	Water	The Neighbourhood Plan should be compliant with all the relevant legislation

<sup>&</sup>lt;sup>1</sup> Derived from the LDF General Scoping Report (June 2007) This document is copyright of Herefordshire Council, please contact the Neighbourhood Planning team if you wish to reuse it in whole or part.

Plans and Programmes	Type of document	Date	Overview	Key message, target/objective/indicator	SEA topic(s) <sup>1</sup>	Implications for the NDP and SEA
Directive			qualitative and quantitative status of all water courses by 2015	transitional waters, and coastal waters) in the EU		and regulations.
The Wildlife and Countryside Act (1981)	Domestic Legislation	1981	The major legal instrument for wildlife protection in Britain, although other significant acts have been passed since. It has numerous parts and supplementary lists and schedules many of which have been amended since publication.	The principle mechanism for the legislative protection of wildlife in Great Britain.	<ul> <li>Biodiversity</li> <li>Cultural heritage and the landscape</li> <li>Flora and fauna</li> <li>Material assets</li> <li>Soil</li> </ul>	The Neighbourhood Plan should be compliant with all the relevant legislation and regulations.
The Countryside and Right of Way Act (2000)	Domestic Legislation	2000	Creates a statutory right of access on foot to certain types of open land, to modernise the public rights of way system, to strengthen nature conservation legislation, and to facilitate better management of	The Act provides for a new right of access on foot to areas of open land comprising: Mountain (land over 600 metres); Moorland; Heath; Downland; Registered common land. There are provisions to consider extending the right in the future to coastal land, but not woodland	<ul> <li>Biodiversity</li> <li>Cultural heritage and the landscape</li> <li>Flora and fauna</li> <li>Material assets</li> <li>Soil</li> </ul>	The Neighbourhood Plan should be compliant with all the relevant legislation and regulations.

This document is copyright of Herefordshire Council, please contact the Neighbourhood Planning team if you wish to reuse it in whole or part.

Plans and Programmes	Type of document	Date	Overview	Key message, target/objective/indicator	SEA topic(s) <sup>1</sup>	Implications for the NDP and SEA
The Natural Environment and Rural Communities Act (2006)	Domestic Legislation	2006	AONBs. Designed to help achieve a rich and diverse natural environment and thriving rural communities	despite some early publicity suggesting this. Provides that any public body or statutory undertaker in England and Wales must have regard to the purpose of conservation of biological diversity in the exercise of	<ul> <li>Biodiversity</li> <li>Cultural heritage and the landscape</li> <li>Flora and fauna</li> <li>Material assets</li> </ul>	The Neighbourhood Plan should be compliant with all the relevant legislation and regulations.
			through modernised and simplified arrangements for delivering Government policy.	their functions.	• Soil	
Revised EU Sustainable Development strategy	European Union Strategy	2009	Sets out a single strategy on how the EU will more effectively meet its long-standing commitment to meet the challenges of sustainable development.	Recognises the need to gradually change current unsustainable consumption and production patterns and move towards a better integrated approach to policy making. The Strategy sets overall objectives, targets and concrete actions for seven key priority challenges, predominantly environmental: • Climate change and clean energy; • Sustainable transport	<ul> <li>Air</li> <li>Climate factors</li> <li>Cultural heritage and the landscape</li> <li>Population and human health</li> </ul>	The Neighbourhood Plans should take into account the objectives of the strategy. The aim of sustainable development should be implicit in its approach.

This document is copyright of Herefordshire Council, please contact the Neighbourhood Planning team if you wish to reuse it in whole or part.

Plans and Programmes	Type of document	Date	Overview	Key message, target/objective/indicator	SEA topic(s) <sup>1</sup>	Implications for the NDP and SEA
				<ul> <li>Sustainable production and consumption;</li> <li>Public health threats;</li> <li>Better management of natural resources;</li> <li>Social inclusion, demography and migration;</li> <li>Fighting global poverty.</li> </ul>		
Biodiversity 2020: A strategy for England's wildlife and ecosystem services	National Strategy	2011	Forms part of the UK's Post-2010 Biodiversity Framework by setting out England's contribution towards the UK's commitments under the United Nations Convention of Biological Diversity.	Sets out to halt overall biodiversity loss, support healthy well-functioning ecosystems and establish coherent ecological networks, with more and better places for nature for the benefit of wildlife and people.	Biodiversity	The NDP should take account of the provisions of the strategy, making the most of opportunities to enhance wildlife habitats or restore degraded ecosystems in the process.
National Planning Policy Framework	National planning policy.	2012	Consolidates the suite of PPG/PPS into one succinct planning policy		<ul> <li>Air</li> <li>Biodiversity</li> <li>Climate factors</li> <li>Cultural heritage</li> </ul>	The NDP should take into account the relevant policies set within the NPPF.

This document is copyright of Herefordshire Council, please contact the Neighbourhood Planning team if you wish to reuse it in whole or part.

Plans and Programmes	Type of document	Date	Overview	Key message, target/objective/indicator	SEA topic(s) <sup>1</sup>	Implications for the NDP and SEA
(NPPF)			document.		<ul> <li>and the landscape</li> <li>Flora and fauna</li> <li>Material assets</li> <li>Population and human health</li> <li>Soil</li> <li>Water</li> </ul>	
Planning Practice Guidance	Government Guidance	2014	Provides guidance to local planning authorities and others on the operation of the planning system.		<ul> <li>Air</li> <li>Biodiversity</li> <li>Climate factors</li> <li>Cultural heritage and the landscape</li> <li>Flora and fauna</li> <li>Material assets</li> <li>Population and human health</li> <li>Soil</li> <li>Water</li> </ul>	The NDP should take into account the planning guidance provided within these documents.
Pre- submission Herefordshire Core Strategy 2011-2031	Development Plan Document (DPD)	2014	Sets out the vision, objectives and policies for the Herefordshire Local Plan (Core Strategy), which will guide development across the county up to 2031.	Outlines the emerging suite of countywide planning policies relating to housing, economic development and the environment, which the NDP will need to be in conformity with where relevant. The Pre-submission Core Strategy includes a range of objectives, five of which directly relate to rural	<ul> <li>Air</li> <li>Biodiversity</li> <li>Climate factors</li> <li>Cultural heritage and the landscape</li> <li>Flora and fauna</li> <li>Material assets</li> <li>Population and human health</li> <li>Soil</li> <li>Water</li> </ul>	The NDP should take account of relevant policies set within in the Core Strategy. Where necessary, the NDP should provide services, facilities and employment opportunities that are accessible to both local and neighbouring communities.

Plans and Programmes	Type of document	Date	Overview	Key message, target/objective/indicator	SEA topic(s) <sup>1</sup>	Implications for the NDP and SEA
				<ul> <li>areas:</li> <li>To meet the housing needs of all sections of the community</li> <li>To improve access to services in rural areas</li> <li>To strengthen the economic viability of the villages and their rural hinterlands</li> <li>To achieve sustainable communities and protect the environment</li> <li>To conserve, promote, utilise and enjoy our natural, built, historic and cultural assets for the fullest benefit of the whole community</li> </ul>		The Core Strategy highlights that Peterchurch should accommodate 12 % growth by 2031. This is approximately 41 dwellings in accordance with the Rural Housing Background Paper March 2013, unless there is robust and sound evidence to demonstrate a more accurate existing built form figure or the existence of unavoidable constraints on site delivery.
				To achieve a thriving rural Herefordshire, the Core Strategy seeks to enhance the role the villages have traditionally played in as accessible, sustainable centres for their rural catchments. Seeks proportional growth of up to 12% in		

Plans and Programmes	Type of document	Date	Overview	Key message, target/objective/indicator	SEA topic(s) <sup>1</sup>	Implications for the NDP and SEA
				Peterchurch (Golden Valley HMA) over the plan period.		
Herefordshire Local Transport Plan 3 (LTP) 2013-2015	Corporate	2013	Sets out the Council's strategy for supporting economic growth, social inclusion and reducing the environmental impacts of transport, as well as the program of investment for the period April 2013 to April 2015.	The document includes three key objectives, one which seeks to maintain access for rural residents and people without access to a car. Intrinsic to this is the retention of a 'core network' of bus services which focus on journeys between Hereford and the market towns, along with main transport corridors close to larger rural settlements. To this end, the strategy aims to increase the number of bus users by 1.3% (4,700 journeys) by 2015.	<ul> <li>Air</li> <li>Climate factors</li> <li>Population and human health</li> </ul>	The LTP does not explore current transport issues in the Peterchurch Neighbourhood Area, but any new development proposed through the NDP should seek to reduce the environmental impacts of transport.

Plans and Programmes	Type of document	Date	Overview	Key message, target/objective/indicator	SEA topic(s) <sup>1</sup>	Implications for the NDP and SEA
Malvern Hills AONB Management Plan 2009- 2014	Corporate	2009	Identifies the issues and challenges facing the special features of the area and contains 24 guiding principles and 46 strategic objectives which will help address them.		<ul> <li>Air</li> <li>Biodiversity</li> <li>Climate factors</li> <li>Cultural heritage and the landscape</li> <li>Flora and fauna</li> <li>Material assets</li> <li>Population and human health</li> <li>Soil</li> <li>Water</li> </ul>	The Peterchurch Neighbourhood Area is not within or adjacent to the Malvern Hills AONB.
Wye Valley AONB management Plan 2009- 2014	Corporate	2009	The Management Plan is the prime document which sets out the vision for the area and the priorities for its management.		<ul> <li>Air</li> <li>Biodiversity</li> <li>Climate factors</li> <li>Cultural heritage and the landscape</li> <li>Flora and fauna</li> <li>Material assets</li> <li>Population and human health</li> <li>Soil</li> <li>Water</li> </ul>	The Peterchurch Neighbourhood Area is not within or adjacent to the Wye Valley AONB.

Plans and Programmes	Type of document	Date	Overview	Key message, target/objective/indicator	SEA topic(s) <sup>1</sup>	Implications for the NDP and SEA
Herefordshire Economic Development Strategy 2011-2016	Corporate	2011	Aims to increase the economic wealth of Herefordshire by setting out proposals and to support business growth up to 2016.	<ul> <li>The document outlines the path and direction to foster economic vitality within Herefordshire. Key objectives therefore include:</li> <li>Sustaining business survival and growth</li> <li>Increasing wage levels, range and quality of jobs</li> <li>Having a skilled population to meet future work needs</li> <li>Developing the county's built infrastructure so enterprise can flourish.</li> </ul>	<ul> <li>Cultural heritage and the landscape</li> <li>Material assets</li> <li>Population and human health</li> </ul>	None of merit.

Plans and Programmes	Type of document	Date	Overview	Key message, target/objective/indicator	SEA topic(s) <sup>1</sup>	Implications for the NDP and SEA
Programmes Herefordshire Employment Land Study	document Evidence	2012	Includes employment land assessments for the plan period 2011-2031. The study includes Quantitative and Qualitative assessments of employment land, assessment of market demand and need, as well as providing forecasts and recommendations for future employment need	target/objective/indicator This study covers existing employment sites in Hereford, the five market towns and their rural hinterlands. This study does not make reference to any employment sites within the neighbourhood area. The study does not make any recommendations in respect of employment need within the neighbourhood area.	<ul> <li>Material assets</li> <li>Population and human health</li> </ul>	NDP and SEA The NDP process may want to explore whether there is any additional employment need locally and if so whether there is any scope for providing employment land and premises.
			over the plan period.			

Plans and Programmes	Type of document	Date	Overview	Key message, target/objective/indicator	SEA topic(s) <sup>1</sup>	Implications for the NDP and SEA
Herefordshire Strategic Housing Land Availability Assessment (SHLAA)	Evidence	2009	<ul> <li>The SHLAA aims to justify site allocations in plans by:</li> <li>Identifying sites which are capable of delivering housing development</li> <li>Assessing sites for their housing potential; and</li> <li>Predicting when a site could be developed for housing.</li> </ul>	<ul> <li>In terms of Peterchurch, previous SHLAA identifies that:</li> <li>10 sites have been considered but it indicates that three of these could be developable within the plan period.</li> <li>This would equate to 130 dwellings in the first 10 years and 63 in the second half of the plan period.</li> <li>SHLAA is only an indication of possible developable sites.</li> </ul>	<ul> <li>Air</li> <li>Biodiversity</li> <li>Climate factors</li> <li>Cultural heritage and the landscape</li> <li>Flora and fauna</li> <li>Population and human health</li> <li>Soil</li> <li>Water</li> </ul>	The SHLAA assesses the potential availability of land for housing in Peterchurch. The Peterchurch NDP should be informed by the findings of the SHLAA or undertake its own locally site search assessments.

Plans and Programmes	Type of document	Date	Overview	Key message, target/objective/indicator	SEA topic(s) <sup>1</sup>	Implications for the NDP and SEA
Herefordshire Local Housing Market Assessment (LHMA)	Evidence	2013	Builds on an earlier Strategic Housing Market Assessment (SHMA) developed for Herefordshire and Shropshire. Its purpose is to inform the Local Plan's policies regarding housing need and demand (for market and affordable housing) within each of the 7 Housing Market Areas (HMAs) in Herefordshire between 2011 and 2031.	<ul> <li>Peterchurch falls within the Golden Valley HMA. Here, the study reveals that:</li> <li>56.3% of households are unable to afford market housing.</li> <li>There is an annual requirement for 16 affordable dwellings between 2012 and 2017.</li> <li>The study identifies that, in rural parts of the HMA, there is a need for: <ul> <li>198 market houses</li> <li>106 affordable houses.</li> </ul> </li> <li>The study highlights that within the Golden Valley HMA the overall estimated housing need by size 2012-2017 is as follows: <ul> <li>Bed - 62%, 2 bed -a small surplus, 3 bed - 38%, 4 bed or more - 6%</li> </ul> </li> </ul>	<ul> <li>Air</li> <li>Biodiversity</li> <li>Climate factors</li> <li>Cultural heritage and the landscape</li> <li>Flora and fauna</li> <li>Population and human health</li> <li>Soil</li> <li>Water</li> </ul>	The LHMA provides an indication of housing needs and affordability within the Golden Valley HMA. It provides evidence that could be used to inform policies or market and affordable housing requirements in the NDP.
Herefordshire	Evidence	2012	Technical	The delivery of 5,300	• Air	This study provides an

Plans and Programmes	Type of document	Date	Overview	Key message, target/objective/indicator	SEA topic(s) <sup>1</sup>	Implications for the NDP and SEA
Local Housing Requirements Study			assessment of the housing market and potential future local housing requirements which supports planning policy regarding the amount of growth, housing tenure and housing type needed within Herefordshire up to 2031.	<ul> <li>homes in the rural areas would:</li> <li>Support growth in the rural population by 6%</li> <li>Increase the number of households by 14.5%</li> <li>Forecasts also predict that growth in the population of the rural areas is likely to be primarily through an increase in those aged over 75.</li> <li>Moderate growth is expected in the 30-44 and 60-74 age brackets.</li> <li>The Local Housing Requirements Study therefore anticipates continuing improvements in life expectancy; significant growth is expected of those in their 80s, with the existing population in their 40s and 50s moving into retirement. As a consequence, the rural areas will face an increasing urgency to provide more 3 bedroom</li> </ul>	<ul> <li>Biodiversity</li> <li>Climate factors</li> <li>Cultural heritage and the landscape</li> <li>Flora and fauna</li> <li>Material assets</li> <li>Population and human health</li> <li>Soil</li> <li>Water</li> </ul>	indication of housing requirements in the rural areas and the Golden Valley HMA. This evidence can be used to inform the content of the Peterchurch NDP, which could include policies to facilitate the provision of the right types of homes in the right places.

Plans and Programmes	Type of document	Date	Overview	Key message, target/objective/indicator	SEA topic(s) <sup>1</sup>	Implications for the NDP and SEA
				homes, with more 1 and 2 bed homes required in the affordable sector.		
Herefordshire Rural Housing Background Report	Evidence	2013	Provides the justification for the proportional housing growth targets outlined in the Core Strategy	The village of Peterchurch is listed as RA1 settlements, which means they are considered a sustainable location for proportional growth of up to 12%.	<ul> <li>Air</li> <li>Biodiversity</li> <li>Climate factors</li> <li>Cultural heritage and the landscape</li> <li>Flora and fauna</li> <li>Material assets</li> <li>Population and human health</li> <li>Soil</li> <li>Water</li> </ul>	The Peterchurch NDP will need to be in conformity with the provisions of Policy RA1.

Plans and Programmes	Type of document	Date	Overview	Key message, target/objective/indicator	SEA topic(s) <sup>1</sup>	Implications for the NDP and SEA
Herefordshire Draft Gypsies and Travellers Assessment	Evidence	2013	Assesses the accommodation needs of Gypsies and Travellers across Herefordshire.	<ul> <li>Key findings from the survey of Gypsy and Traveller households in 2012 found that:</li> <li>31% of households surveyed have some sort of accommodation need</li> <li>Of the 17 households with an accommodation need, 7 had a requirement for at least one additional pitch</li> <li>10 households had a requirement for bricks and mortar housing</li> <li>There is an additional requirement for 7 pitches and 9 units of Registered Social Landlord accommodation within Herefordshire.</li> </ul>	<ul> <li>Air</li> <li>Biodiversity</li> <li>Climate factors</li> <li>Cultural heritage and the landscape</li> <li>Flora and fauna</li> <li>Material assets</li> <li>Population and human health</li> <li>Soil</li> <li>Water</li> </ul>	The Peterchurch NDP must establish whether any of the need identified in this assessment falls within the neighbourhood area and make appropriate provisions for it.

Plans and Programmes	Type of document	Date	Overview	Key message, target/objective/indicator	SEA topic(s) <sup>1</sup>	Implications for the NDP and SEA
Herefordshire Local Biodiversity Action Plan	Evidence	2007	Focuses conservation efforts on the areas within Herefordshire that will result in the greatest benefit for ecological networks, habitats and species.	Integrating biodiversity objectives with other environmental, social and economic needs can provide a sustainable living and working environment that benefits both people and nature.	Biodiversity	The NDP can help to achieve the LBAP priorities.
Building Biodiversity into the LDF	Evidence	2009	Provides the Council's Local Plan (Core Strategy) with evidence in respect of biodiversity and geodiversity, identifying both opportunities and constraints across Herefordshire.	This document provides useful information in respect of Hereford and the market towns only.	<ul> <li>Air</li> <li>Biodiversity</li> <li>Climate factors</li> <li>Cultural heritage and the landscape</li> <li>Flora and fauna</li> <li>Material assets</li> <li>Population and human health</li> <li>Soil</li> <li>Water</li> </ul>	There is a serious lack of information about rural areas which means it will be necessary to gather and assess existing biodiversity and geodiversity data, in order to ensure that the Peterchurch NDP can overcome any existing constraints and capitalise on opportunities to enhance habitats and their networks.

Plans and Programmes	Type of document	Date	Overview	Key message, target/objective/indicator	SEA topic(s) <sup>1</sup>	Implications for the NDP and SEA
Herefordshire Green Infrastructure Strategy	Evidence	2010	Develops a framework of natural and culturally important features and functions so that planning for a sustainable future is at the heart of planning within Herefordshire.	Establishes policies and principles for the protection and enhancement of those features and functions that contributes to the environment of Herefordshire across a range of scales.	<ul> <li>Air</li> <li>Biodiversity</li> <li>Climate factors</li> <li>Cultural heritage and the landscape</li> <li>Flora and fauna</li> <li>Material assets</li> <li>Population and human health</li> <li>Soil</li> <li>Water</li> </ul>	The study provides evidence that could be taken into account when preparing policies for the Peterchurch NDP.
Renewable Energy Study	Evidence	2010	Assesses the energy demand within Herefordshire and the ability for the county to accommodate renewable and low carbon energy technologies.	<ul> <li>The total energy demand excluding transport for Herefordshire, at that point in time, was calculated as being:</li> <li>Electrical: 731 GWh/yr</li> <li>Heat: 1,810 GWh/yr</li> <li>Total: 2,541 GWh/yr</li> <li>There is scope for all types of renewable energy production.</li> </ul>	<ul> <li>Air</li> <li>Biodiversity</li> <li>Climate factors</li> <li>Cultural heritage and the landscape</li> <li>Flora and fauna</li> <li>Material assets</li> <li>Population and human health</li> <li>Soil</li> <li>Water</li> </ul>	The study provides evidence that could be taken into account when preparing policies for the Peterchurch NDP.

Plans and Programmes	Type of document	Date	Overview	Key message, target/objective/indicator	SEA topic(s) <sup>1</sup>	Implications for the NDP and SEA
Herefordshire Playing Pitch Assessment	Evidence	2012	Produces a strategic framework, audit and assessment and needs analysis of outdoor sports pitches and facilities for Herefordshire. The document arises as a result of a recommendation in the Herefordshire and Worcestershire Sports Facilities Framework to develop local standards for playing fields and sports pitches throughout Herefordshire.	The study updates components of the Herefordshire and Worcestershire Sports Facilities Framework 2010 such as updating population forecasts, setting local standards for synthetic turf pitches and grass playing fields within Herefordshire. It identifies any current gaps in provision, and looks forward to 2031 to assess what facilities are likely to be required by that date. In terms of Peterchurch parish itself, the study reveals that there is: • 1.07ha of play pitch at Peterchurch Primary School (junior football pitch) but is not in open community use	<ul> <li>Biodiversity</li> <li>Cultural heritage and the landscape</li> <li>Flora and fauna</li> <li>Material assets</li> <li>Population and human health</li> </ul>	The study provides evidence that could be taken into account when preparing policies for the Peterchurch NDP.

Plans and Programmes	Type of document	Date	Overview	Key message, target/objective/indicator	SEA topic(s) <sup>1</sup>	Implications for the NDP and SEA
Open Spaces Study	Evidence	2006	The 2006 space audit and assessment of need is a snap shot of the quality, quantity and distribution of open space across Herefordshire.	<ul> <li>The study reveals that within the Golden Valley North Area, there is:</li> <li>Extensive under provision of parks and gardens</li> <li>Extensive over provision of natural and semi-natural green space</li> <li>Under provision of amenity green space and extensive under provision for outdoor sport</li> <li>Average provision for children and young people.</li> </ul>	<ul> <li>Biodiversity</li> <li>Climate factors</li> <li>Cultural heritage and the landscape</li> <li>Flora and fauna</li> <li>Material assets</li> <li>Population and human health</li> </ul>	The open space audit and assessment of does not give a specific indication of open space shortfalls and surpluses in Peterchurch Parish.

Plans and Programmes	Type of document	Date	Overview	Key message, target/objective/indicator	SEA topic(s) <sup>1</sup>	Implications for the NDP and SEA
Play Facilities Study	Evidence	2012	The Play Facilities Study 2012 updates the previous play facilities analysis under the Open Spaces Study 2006 and provides guidance and a framework for the development, delivery and continued sustainability of providing new and improved play facilities for children and young people in Herefordshire to 2031.	In terms of Peterchurch itself, the study reveals that Peterchurch Recreation Ground is of high value and recently created to serve larger population	<ul> <li>Biodiversity</li> <li>Climate factors</li> <li>Cultural heritage and the landscape</li> <li>Flora and fauna</li> <li>Material assets</li> <li>Population and human health</li> </ul>	The study provides evidence that could be taken into account when preparing policies for the Peterchurch NDP.

Plans and Programmes	Type of document	Date	Overview	Key message, target/objective/indicator	SEA topic(s) <sup>1</sup>	Implications for the NDP and SEA
Strategic Flood Risk Assessment (SFRA) and Water Cycle Study	Evidence	2009	The Strategic Flood Risk Assessment (SFRA) provides a summary of flood risk in Herefordshire to inform the location of future development. The Water Cycle Study examines how water resources and water supply infrastructure, wastewater treatment, water quality, sewerage and flood risk could constrain growth across Herefordshire.	Peterchurch is classified within the five highest general flood hazard catchments due to the River Dore. Peterchurch would benefit from upstream attenuation installations. Peterchurch is highlighted at high risk of general surface flooding. The Vowchurch water resources zone had a current deficit of 0.2 Ml/d. This has been resolved by leakage and pressure reduction and water efficiency schemes totalling £0.2m. Upsizing truck main from Hereford will be required which Welsh Water have funding for. Once complete will deliver a maximum of 0.32 ml/d by 2028/9.	<ul> <li>Biodiversity</li> <li>Climate factors</li> <li>Material assets</li> <li>Population and human health</li> <li>Water</li> </ul>	New development proposed through the Peterchurch NDP should be assessed against the capacity of local infrastructure. Up-to-date flood risk information should be gathered from the Environment Agency, in order to ensure that any flood risks are considered when preparing the Peterchurch NDP.

## Appendix A2 – Baseline information for Peterchurch

N.B. This is based on countywide baseline information with some additions relevant to Peterchurch (in red). Where no locally specific data is available for current status, trends and targets, only countywide data is reported. Any gaps in data may be filled following additional research.

------

SA Objective <sup>1</sup>	SA Theme	Proposed indicator	Current status	Trends	Targets	Issues and constraints	Baseline (information) source
SEA Topic cover	ed by objective: B	iodiversity, flora an	d fauna				
13. Value, maintain, restore and expand county biodiversity.	Natural environment	Net change in condition of SSSIs across Herefordshire.	The 2014 AMR does not contain up to date environmental data. The initial HRA/SEA screening reports contain details of quantity but not quality. 2010/11: 27% of Herefordshire's SSSI land was in favourable condition. <i>Within Peterchurch there is one SSSI.</i> 05.08.14-Moccas Park (border)- favourable.	2006: 22% 2007: 22% 2008: 22% 2010: 24 % Proportion of SSSI land that was in unfavourable condition but recovering increased between 2010 and 2012 going from 41% to 65%. Proportion in unfavourable and declining condition had also decreased from 4% to 1%.	% of SSSI land in favourable condition (Increase) % of SSSI land in unfavourable condition but recovering (Increase) % of SSSI land in unfavourable condition and declining (Decrease)	Herefordshire's SSSIs are in extremely poor condition relative to England as whole, where 96.1% of all SSSI land was in favourable condition in April 2014. The proportion of SSSI in unfavourable condition but recovering is greater than England as a whole, where the figure currently stands at 58.6%.	Understanding Herefordshire: An integrated needs assessment (June 2013).

<sup>&</sup>lt;sup>1</sup> Derived from the Draft Core Strategy Sustainability Appraisal Assessment (May 2014)

This document is copyright of Herefordshire Council. Please contact the Neighbourhood Planning team if you wish to reuse it in whole or part.

\_\_\_\_\_

SA Objective <sup>1</sup>	SA Theme	Proposed indicator	Current status	Trends	Targets	Issues and constraints	Baseline (information) source
13. Value, maintain, restore and expand county biodiversity.	Natural environment	After use of mineral sites especially wildlife habitat creation	There is no countywide or locally specific data available at present.	-	Percentage of opportunities taken	Should be monitored through AMR following the adoption of the Core Strategy, in line with SA recommendations.	-
13. Value, maintain, restore and expand county biodiversity.	Natural environment	Phosphate levels within the River Wye SAC and adjoining tributaries that receive increased phosphates from proportional growth.	Countywide data is available. The existing status of the Wye SAC between Hay and the Lugg confluence is currently meeting its phosphate target and is meeting the conservation targets.	N/A	Successful completion of the Nutrient Management Plan will provide future targets	New development within the area could lead to the water quality failing the phosphate levels and conservation objectives.	Nutrient Management Plan (2014)

\_\_\_\_\_

SA Objective <sup>1</sup>	SA Theme	Proposed indicator	Current status	Trends	Targets	Issues and constraints	Baseline (information) source
13. Value, maintain, restore and expand county biodiversity.	Natural environment	Changes to protected habitats and impacts of species within the Herefordshire Local Biodiversity Action Plan.	The 2014 AMR does not contain up to date environmental data. The initial HRA/SEA screening reports contain details of quantity but not quality. 2010/11: 17 Habitat Action Plans and 14 Species Action Plans are currently in operation across Herefordshire. <i>There is no locally</i> <i>specific data</i> <i>available at</i> <i>present.</i>	There are no formal records of any unacceptable adverse impacts on habitats or protected species. Originally 156 Priority Species were identified for inclusion in Herefordshire's LBAP. Similarly Herefordshire's LBAP covered 23 habitats with Action Plans.	To protect and where possible enhance the habitats of protected species identified. No net losses.	Herefordshire Biological Records Centre (HBRC) holds limited data on some individual sites.	Herefordshire Council AMR (2010/11)

SA Objective <sup>1</sup>	SA Theme	Proposed indicator	Current status	Trends	Targets	Issues and constraints	Baseline (information) source
13. Value, maintain, restore and expand county biodiversity.	Natural environment	Changes in the areas of designated nature conservation sites as a consequence of planning permission.	The 2014 AMR does not contain up to date environmental data. The initial HRA/SEA screening reports contain details of quantity but not quality. Peterchurch has: SSSI: 1 SWS: 2 Ancient woodlands:14 The River Wye SAC runs about 1.87km from the parish border but the parish is within the River Wye hydrological catchment area. There are no NNRs and SINCs within the parish but Moccas Park (a National Nature Reserve and Registered Park and Garden) is adjacent to the parish.	As of 2012, there had been no change in the areas of designated nature conservation sites as a consequence of the planning permissions granted.	To capitalise on opportunities to enhance the areas of value to nature conservation as much as possible.	Herefordshire Biological Records Centre (HBRC) holds limited data on some individual sites.	Herefordshire Council AMR (2010/11)

\_\_\_\_\_

SA Objective <sup>1</sup>	SA Theme	Proposed indicator	Current status	Trends	Targets	Issues and constraints	Baseline (information) source
13. Value, maintain, restore and expand county biodiversity.	Natural environment	Proportion of local sites where positive conservation management has or is being implemented.	The Parish Area has the following landscape types: Wooded Hills and farmlands Principle settled farmlands.	-	No specific targets identified.	Should be monitored through AMR following the adoption of the Core Strategy, in line with SA recommendations.	Herefordshire Landscape Character Assessment (2004 updated 2009)
SEA TOPIC COVER	ed by objectives: <i>N</i>	laterial assets					
14. Use natural resources and energy more efficiently.	Resource consumption and climate change	Maintaining Herefordshire Council's County Site and Monuments Register.	Countywide data would be too large to incorporate into this template. Whilst there is no qualitative, locally specific data available at present, there are 2 Scheduled Ancient Monuments in Peterchurch Parish according to the latest version of the	-	No specific targets identified, but need to ensure that the register is kept up to date.	Should be monitored through AMR following the adoption of the Core Strategy, in line with SA recommendations.	Herefordshire Environmental Records Register (search April 2014).

This document is copyright of Herefordshire Council. Please contact the Neighbourhood Planning team if you wish to reuse it in whole or part.

		indicator				constraints	(information) source
4. Use natural esources and nergy more fficiently.	Resource consumption and climate change	Monitoring changes to historic landscapes.	register. Historic Landscape Character assessments have only been undertaken for Hereford City.	-	No specific targets identified.	Should be monitored through AMR following the adoption of the Core Strategy, in line with SA	Historic Landscape Character Assessment for Hereford. Rapid townscape
			Rapid townscape Assessments (2010) were only undertaken for Hereford, Ledbury and Ross.			recommendations.	Assessments (2010)

SA Objective <sup>1</sup>	SA Theme	Proposed indicator	Current status	Trends	Targets	Issues and constraints	Baseline (information) source
15. Value, protect, enhance and restore the landscape quality of Herefordshire, including its rural areas and open spaces.	Natural environment	Number of developments meeting and surpassing national design standards.	There is no countywide or locally specific data available at present.	-	No specific targets identified.	Should be monitored through AMR following the adoption of the Core Strategy, in line with SA recommendations.	-
15. Value, protect, enhance and restore the landscape quality of Herefordshire, including its rural areas and open spaces.	Natural environment	The need for, frequency and outcomes of planning enforcement investigations/ planning appeals concerning the aspects of local loss of heritage assets and locally important buildings particularly within a conservation area	Countywide data would be too large to incorporate into this template. There are no outstanding enforcement actions or appeals concerning local loss of heritage assets and locally important buildings within buildings within Peterchurch at present.	No historic records of any planning enforcement action or appeals concerning locally important buildings.	To wherever possible improve upon or otherwise maintain current status.	Current status must be verified by Development Management and Enforcement Officers, but the NDP can help to avoid enforcement action and appeals during the plan period.	Council Dvt Mgt records (searched April 2014)
SEA Topic cover	ed by objective: <i>Cl</i>	imatic Factors					

This document is copyright of Herefordshire Council. Please contact the Neighbourhood Planning team if you wish to reuse it in whole or part.

\_\_\_\_\_

SA Objective <sup>1</sup>	SA Theme	Proposed indicator	Current status	Trends	Targets	Issues and constraints	Baseline (information) source
16. Reduce Herefordshire's vulnerability to the impacts of climate change as well as its contribution to the problem.	Resource consumption and climate change.	Transport patronage by mode	% of Herefordshire residents who travel to work by: Car: 70.1% Foot: 14.7: Bicycle: 4.3% Bus: 2% Train: 0.8% Motorbike: 0.8% Taxi: 0.3% Other: 7% <i>There is no locally</i> <i>specific data</i> <i>available at present</i>	The number of people cycling or travelling by bus as the main form transport to get to work declined between 2001 and 2011 – across England and Wales there was little change in either. Walking or driving a car or van on the other hand increased.	To increase the take up of alternative modes to the private car.	There are a lack of transport options for many rural communities and therefore high car ownership and dependency – the last decade has seen a 15 per cent increase in household car ownership, although this is not reflected in traffic flows of recent years with volumes in Hereford City and wider county having decreased. The proportion of people working from home increased over the decade from 15 per cent in 2001 to 17 per cent in 2011.	2011 Census

-------

SA Objective <sup>1</sup>	SA Theme	Proposed indicator	Current status	Trends	Targets	Issues and constraints	Baseline (information) source
16. Reduce Herefordshire's vulnerability to the impacts of climate change as well as its contribution to the problem.	Resource consumption and climate change.	Number of decentralised energy schemes granted permission.	There is no countywide or locally specific data available at present.	-	To contribute towards the national target.	Should be monitored through AMR following the adoption of the Core Strategy, in line with SA recommendations.	-

SA Objective <sup>1</sup>	SA Theme	Proposed indicator	Current status	Trends	Targets	Issues and constraints	Baseline (information) source
16. Reduce Herefordshire's vulnerability to the impacts of climate change as well as its contribution to the problem.	Resource consumption and climate	Total CO2 emissions per capita	Latest figure dates back to 2010: 1.61 million tonnes (mtCO <sup>2</sup> ) There is no locally specific data available at present.	Between 2005 and 2010 Herefordshire's total and per capita carbon emission reduced by 7% and 8% respectively; while UK's total and per capita carbon emission reduced by 8% and 12% respectively within the same period. This trend hides an increase in emissions between 2009 and 2010 when total emissions in the county increased by 5% the same as across the UK (+5%).	To reduce the overall carbon emissions.	CO <sup>2</sup> emissions produced are decreasing.	Understanding Herefordshire: An integrated needs assessment (June 2013).

\_\_\_\_\_

SA Objective <sup>1</sup>	SA Theme	Proposed indicator	Current status	Trends	Targets	Issues and constraints	Baseline (information) source
SEA Topic cover	ed by objective: W	ater				•	
17. Reduce the risk of flooding and the resulting detriment to public wellbeing, the economy and the environment.	Natural environment	Number of planning permissions granted contrary to the advice of the Environment Agency on flood defence grounds.	The current 2014 AMR does not include this information. Agency. Therefore data is used from the 2010/11 AMR 2010/11: None There is no locally specific data available at present.	There have been no approvals contrary to EA advice since reporting began in 2004.	To have no applications permitted contrary to EA advice.	None identified.	Herefordshire Council AMR (2010/11)
SEA Topic cover	ed by objective: W	ater, air, soil, matei	rial assets				
18. Minimise local and global pollution and protect or enhance environmental resources.	Natural environment	Agricultural land usage by quality. LA to monitor the number of hectares of the best and most versatile agricultural land (grades 3a and higher) lost to development.	The agricultural land classification around Peterchurch is mainly Grade 2 and 3 (Very good to moderate).The southern boundary of the parish has Grade 4 land (Poor).	-	Measure the number of hectares of best and most versatile soil lost through development.	Should be monitored through AMR following the adoption of the Core Strategy, in line with SA recommendations.	DEFRA 'Magic' website for land classification

\_\_\_\_\_

SA Objective <sup>1</sup>	SA Theme	Proposed indicator	Current status	Trends	Targets	Issues and constraints	Baseline (information) source
18. Minimise local and global pollution and protect or enhance environmental resources	Built and natural environment	Important to understand the place such as the local economy natural and built environment in which people live, learn and work as part of understanding their quality of life Enable development for economy and housing to required levels. Growth should be supported by sustainable transport measures.	County has low levels of air pollution and has decreased since 2011. But emissions per head of population in the county (8.0 tonnes of CO2) remained above those nationally (6.9).	An air quality management plan is in place to tackle this. Destination Hereford project is in place to give locals more sustainable transport options.	Improve air quality. Have a more diverse range of transport options.	None identified.	Understanding Herfordshire Report (2014)
SEA Topic cover	ed by objective: So	bil			I		
19. Ensure integrated, efficient and balanced land use.	Built environment	Percentage of all new development completed on previously developed land.	Current AMR contains this information. 2013: 67% There is no locally specific data available at	Completions on PDL had risen to 71% by 2005.	To increase the number of homes built on PDL in line with the provisions of national planning policy.	The number of brownfield completions has fallen slightly in recent years, though this is probably the offshoot of tough	Herefordshire Council AMR (2010/11)

Page 12 of 15

SA Objective <sup>1</sup>	SA Theme	Proposed indicator	Current status	Trends	Targets	Issues and constraints	Baseline (information) source
			present.			market conditions.	
19. Ensure integrated, efficient and balanced land use.	Built environment	Housing densities in urban and rural areas	There is no countywide or locally specific data available at present.	-	No specific targets identified.	Should be monitored through AMR following the adoption of the Core Strategy, in line with SA recommendations.	-
19. Ensure integrated, efficient and balanced land use.	Built environment	Level of development in urban areas compared to rural.	There is no countywide or locally specific data available at present. This indicator would not be applicable to rural NDPs.	N/A	N/A	N/A	N/A

SA Objective <sup>1</sup>	SA Theme	Proposed indicator	Current status	Trends	Targets	Issues and constraints	Baseline (information) source
20. Value, protect and enhance the character and built quality of settlements and neighbourhoods and the county's heritage assets, including conservation areas, historic environment and cultural heritage.	Built environment	Number and percentage of listed buildings and Scheduled Ancient Monuments on Buildings at Risk Register (English Heritage).	The 2014 AMR does not contain up to date environmental data. The 2010 AMR is used here. However, this data would be too large to incorporate into this template. There are numerous listed buildings within the parish and 2 SAMs. There are current 3 entries on the Building at Risk register.	There were 58 heritage assets in Herefordshire that were considered to be at high risk and included in the Heritage at Risk Register 2011.	To maintain current status.	The Shell Keep at Snodhill Snodhill Castle Urhishay Castle The above are all on English Heritage's Building at Risk Register. Improve upon current status and promote opportunities to achieve the removal of heritage assets from the at risk register.	Buildings at Risk Register (English Heritage; search April 2014)

SA Objective <sup>1</sup>	SA Theme	Proposed indicator	Current status	Trends	Targets	Issues and constraints	Baseline (information) source
20. Value, protect and enhance the character and built quality of settlements and neighbourhoods and the county's heritage assets, including conservation areas, historic environment and cultural heritage.	Built environment	The need for, frequency and outcomes of planning enforcement investigations/ planning appeals concerning aspects of local loss of heritage assets, locally important buildings within the parish and particularly within a conservation area.	Countywide data would be too large to incorporate into this template. There are no outstanding enforcement actions or appeals concerning local loss of heritage assets and locally important buildings particularly within a conservation area in Peterchurch.	No historic records of any planning enforcement action or appeals concerning locally important buildings within the group parish	To wherever possible improve upon or otherwise maintain current status	Current status must be verified by Development Management and Enforcement Officers, but the NDP can help to avoid enforcement action and appeals during the plan period.	Council Dvt Mgt records (searched April 2014)

This document is copyright of Herefordshire Council. Please contact the Neighbourhood Planning team if you wish to reuse it in whole or part. Page 15 of 15

## Appendix A3 – Environmental issues identified from the Peterchurch Neighbourhood Plan baseline

These environmental issues are the same as most of those identified for the Herefordshire Core Strategy<sup>1</sup>

SE	А Торіс	Environmental issue	SA objectives
1	Air	High reliance upon the private car causing high levels of air pollution and in Hereford in particular	Objective 16
1	Air	Need to reduce carbon emissions by encouraging alternative modes of travel.	Objective 16
		Habitats and species of national, regional and local importance are under pressure from the adaptation and diversification of farming and forestry employment.	
2	Biodiversity	Habitats and species of national, regional and local importance are under pressure from development.	Objectives 13 &15
		Minimise loss of biodiversity and expand opportunities for wildlife everywhere.	
3	Climatic factors	Reduce greenhouse gas emissions through planning, design and build.	Objective 16
4	Cultural heritage	ultural heritage Peterchurch has numerous Scheduled Ancient Monuments and listed buildings, all of which require ongoing protection and many in need of high levels of maintenance.	
5	Flora and fauna	Conserve and enhance the character and quality of historic landscapes, including all types of natural flora and fauna.	Objective 15
6	Material assets	How the countryside can continue to be managed in an economically, socially and environmentally beneficial way in the face of continuing pressures on traditional farming.	Objectives 14 & 18
7	Population	Minimise energy waste through good designs, which help to reduce energy consumption and maximise efficiency.	
'		Need to avoid enforcement investigations/action concerning locally important buildings and those within conservation areas in particular.	
8	Soil	Promoting development of previously developed land and buildings as opposed to greenfield sites or agricultural land of the highest quality.	Objectives 18 & 19

\_\_\_\_\_

<sup>&</sup>lt;sup>1</sup> Derived from the Pre-submission Core Strategy Sustainability Appraisal Assessment (May 2014) and LDF General Scoping Report (June 2007)

This document is copyright of Herefordshire Council. Please contact the Neighbourhood Planning team if you wish to reuse it in whole or part. Page 1 of 1

9	Water	Issues relating to availability of resources, foul drainage, pollution, and abstraction in a county which supports water dependent biodiversity of international and national importance, given the predicted climate change consequences for water availability and demanding projections for new housing.	Objectives 17 & 18
		Steady decline in the chemical quality of rivers over the last 10 years.	

\_\_\_\_\_

\_\_\_\_\_

SEA Scoping: Task A4 (Peterchurch)

Appendix A4 – SEA framework (objectives, indicators and targets)

Parish Council Name: Peterchurch

## Neighbourhood Development Plan Name: Peterchurch Neighbourhood Plan

## Date completed: August 2014

SEA Topics	SA Objective	SEA Objective	Sub-objectives / Appraisal Questions (Will the option/proposal/site…)	Indicators	Targets
Nature Conservation (Biodiversity, flora and fauna)	Value, maintain, restore or expand county biodiversity. Value, protect, enhance or restore the landscape quality of Herefordshire, including its rural areas and open spaces.	To maintain and enhance nature conservation (biodiversity, flora and fauna)	<ul> <li>Protect or enhance habitats of international, national, regional or local importance.</li> <li>Protect international, national, regional or locally important terrestrial or aquatic species.</li> <li>Maintain wildlife corridors and minimise fragmentation of ecological areas and green spaces.</li> <li>Manage access to sites in a sustainable way that protects or enhances their nature conservation value.</li> <li>Create new appropriate habitats.</li> <li>Value, enhance and protect natural environmental assets including AONB's, historic landscapes, open spaces, parks and gardens and their settings</li> </ul>	Net change in condition of SSSIs across Herefordshire. After use of mineral sites especially wildlife habitat creation Changes to protected habitats and impacts of species within the Herefordshire Local Biodiversity Action Plan.	% of SSSI land in favourable condition (Increase) % of SSSI land in unfavourable condition but recovering (Increase) % of SSSI land in unfavourable condition and declining (Decrease) Percentage of opportunities taken To protect and where possible enhance the habitats of protected species identified. No net losses

SEA Topics	SA Objective	SEA Objective	Sub-objectives / Appraisal Questions (Will the option/proposal/site)	Indicators	Targets
			<ul> <li>Encourage local stewardship of local environments, for example by promoting best practices in agricultural management</li> </ul>		
			<ul> <li>Ensure that environmental impacts caused by mineral operations and the transport of minerals are minimised.</li> </ul>		
			<ul> <li>Promote the use of rural areas and open space by all, encourage easy non-car based access, and accommodate the needs of disabled users.</li> </ul>		
Landscape	Not covered in SA	To maintain and enhance the quality of landscapes and townscapes To improve quality of	<ul> <li>Protect and enhance the landscape everywhere and particularly in designated areas</li> <li>Value and protect</li> </ul>	Changes in the areas of designated nature conservation sites as a consequence of planning permission.	To capitalise on opportunities to enhance the areas of value to nature conservation as much as possible.
		surroundings	<ul> <li>Value and protect diversity and local distinctiveness</li> <li>Improve landscape and ecological quality and character of the</li> </ul>	Proportion of local sites where positive conservation management has or is being implemented.	No specific targets identified.
			<ul> <li>Improve the quantity and quality of publicly accessible open space</li> </ul>	Monitoring changes to historic landscapes. Area resulting in a loss of open space as a result of planning	No specific targets identified.
			<ul> <li>Improve satisfaction of people with their</li> </ul>	permission	No specific targets identified

			neighbourhoods as		
			<ul> <li>places to live</li> <li>Decrease litter and graffiti in towns and countryside</li> <li>Result in the loss of open space</li> </ul>		
e ()   	Value, protect or enhance the character and built quality of settlements and neighbourhoods and the county's heritage assets, historic environment and cultural heritage.	To conserve and where appropriate enhance the historic environment , heritage assets and culture heritage	<ul> <li>Preserve, protect and enhance heritage assets including conservation areas, listed buildings, archaeological sites and other culturally important features in both urban and rural settings.</li> <li>Prevent development which is inappropriate in scale, form or design to its setting or to its function or local area.</li> <li>Encourage development that creates and sustains well-designed, high quality built environments that incorporate green space, encourage biodiversity and promote local distinctiveness and sense of place.</li> <li>Encourage</li> </ul>	The need for, frequency and outcomes of planning enforcement investigations/ planning appeals concerning the aspects of local loss of locally important buildings within a conservation area. Number and percentage of listed buildings and Scheduled Ancient Monuments on Buildings at Risk Register (English Heritage). Ensure that Herefordshire Council's Sites and Monuments Register is kept up to date.	To improve upon or otherwise maintain current status. To improve upon or otherwise maintain current status. No specific targets identified, but need to ensure that the register is kept up to date.

SEA Topics	SA Objective	SEA Objective	Sub-objectives / Appraisal Questions (Will the option/proposal/site)	Indicators	Targets
			cleanliness and/or improve the general appearance of the area.		

#### SEA Scoping: Task A4 (Peterchurch)

SEA Topics	SA Objective	SEA Objective	Sub-objectives / Appraisal Questions (Will the option/proposal/site)	Indicators	Targets
Air and Climate	Minimise local and global pollution and protect or enhance environmental resources. Reduce Herefordshire's vulnerability to the impacts of climate change as well as its contribution to the problem.	To improve air quality To reduce the effect of traffic on the environment To reduce contributions to climate change To reduce vulnerability to climate change	<ul> <li>Minimise water, air, soil, groundwater, noise and light pollution from current activities and the potential for such pollution.</li> <li>Protect or enhance the quality of watercourses.</li> <li>Provide opportunities to improve soil quality or reduce contaminated land.</li> <li>Reduce the county's contribution to climate change by reducing greenhouse gas emissions from transport, domestic, commercial and industrial sources.</li> <li>Increase the proportion of energy generated from renewable and low carbon sources including by microgeneration, Combined Heat and Power (CHP), district heating and in transportation.</li> </ul>	Transport patronage by mode Number of decentralised energy schemes granted permission. Total CO2 emissions per capita	To increase the take up of alternative modes to the private car. To contribute towards the national target. To reduce the overall carbon emissions.

SEA Topics	SA Objective	SEA Objective	Sub-objectives / Appraisal Questions (Will the option/proposal/site)	Indicators	Targets
Water	Reduce the risk of flooding and the resulting detriment to public well-being, the economy and the environment. Minimise local and global pollution and protect or enhance environmental resources.	To improve water quality To provide for sustainable sources of water supply To avoid, reduce and manage flood risk	<ul> <li>Reduce flood risk both presently and taking into account climate change.</li> <li>Prevent inappropriate development of the floodplain, and include flood protection systems.</li> <li>Include sustainable urban drainage systems where appropriate.</li> <li>Minimise water, air, soil, groundwater, noise and light pollution from current activities and the potential for such pollution.</li> <li>Protect or enhance the quality of watercourses.</li> </ul>	Number of planning permissions granted contrary to the advice of the Environment Agency on flood defence grounds. Percentage of river length assessed as good or very good chemical quality and ecological quality Phosphate levels within the River Wye SAC and adjoining tributaries that receive increased phosphates from proportional growth.	To have no applications permitted contrary to EA advice. To ensure that rivers meet their conservation objectives and do not fall below the required standard of quality as set out in the Water Framework Directive. To meet the targets set out in the Nutrient Management Plan (2014)
Soil	Minimise local and global pollution and protect or enhance environmental	To conserve soil resources and quality Ensure integrated, efficient and balanced land use.	<ul> <li>Minimise water, air, soil, groundwater, noise and light pollution from current activities and the potential for such pollution.</li> <li>Provide opportunities to</li> </ul>	Percentage of all new development completed on previously developed land.	To increase the number of homes built on PDL in line with the provisions of national planning policy. Measure the number of

SEA Topics	SA Objective	SEA Objective	Sub-objectives / Appraisal Questions (Will the option/proposal/site…)	Indicators	Targets
	resources. Ensure integrated, efficient and balanced land use.		<ul> <li>improve soil quality or reduce contaminated land.</li> <li>Ensure new developments are in appropriate locations, optimising the use of previously developed land and buildings, primarily focussed on the urban areas and are accessible by walking, cycling or sustainable transport and/or will increase the share of these transport modes, thereby reducing the need to travel.</li> </ul>	Amount of land identified as best and most versatile agricultural land lost to development.	hectares of best and most versatile soil lost through development.
Population and Human Health	Value, protect, enhance or restore the landscape quality of Herefordshire, including its rural areas and open spaces.	To improve health of the population To reduce crime and nuisance	<ul> <li>Value, enhance and protect natural environmental assets including AONB's, historic landscapes, open spaces, parks and gardens and their settings.</li> <li>Encourage local stewardship of local environments, for example by promoting best practices in agricultural management.</li> <li>Ensure that environmental impacts caused by mineral operations</li> </ul>	Number of developments meeting and surpassing national design	No specific targets identified.

SEA Topics	SA Objective	SEA Objective	Sub-objectives / Appraisal Questions (Will the option/proposal/site)	Indicators	Targets
			and the transport of minerals are minimised.		
			• Promote the use of rural areas and open space by all, encourage easy non-car based access, and accommodate the needs of disabled users.		
Material Assets	Use natural resources and energy more efficiently. Minimise local and global pollution and protect or enhance environmental resources.	To conserve natural and manmade resources	<ul> <li>Maximise energy efficiency and minimise the consumption of non- renewable energy i.e. from fossil fuels.</li> <li>Minimise the consumption of water, land, soil, minerals, aggregates and other raw materials by all?</li> <li>E.g. through integrated transport, sustainable resource-efficient design, local sourcing of food, goods, materials.</li> <li>Encourage the re- use/enhancement (to high standards of sustainable resource-efficient design) of existing buildings and minimise the need for new build.</li> <li>Encourage the use of clean</li> </ul>	The need for, frequency and outcomes of planning enforcement investigations/ planning appeals concerning the aspects of local loss of locally important buildings within a conservation area. Maintaining Herefordshire Council's County Site and Monuments Register. Monitoring changes to historic landscapes. Agricultural land usage by quality	Measure the number of hectares of best and most versatile soil lost through development. No specific targets identified. No specific targets identified, but need to ensure that the register is kept up to date. No specific targets identified. Measure the number of hectares of best and most versatile soil lost through development.
			technologies and water minimisation techniques.		

# Appendix 3

Date: 23 July 2014 Our ref: 126877 Your ref: None

James Latham Technical Support Officer Neighbourhood Planning, Strategic Planning & Conservation teams Herefordshire Council

BY EMAIL ONLY neighbourhoodplanning@herefordshire.gov.uk



Customer Services Hornbeam House Crewe Business Park Electra Way Crewe Cheshire CW1 6GJ

T 0300 060 3900

Dear Mr Latham

### Peterchurch Neighbourhood Area Neighbourhood Plan Strategic Environmental Assessment Scoping and Habitat Regulations Assessment Screening

Thank you for your consultation on the above dated 20 June 2014 which was received by Natural England on the same date.

Natural England is a non-departmental public body. Our statutory purpose is to ensure that the natural environment is conserved, enhanced, and managed for the benefit of present and future generations, thereby contributing to sustainable development.

Where Neighbourhood Plans could have significant environmental effects, they may require a Strategic Environmental Assessment (SEA) under the Environment Assessment of Plans and Programmes Regulations 2004.

Further guidance on deciding whether the proposals are likely to have significant environmental effects and the requirements for consulting Natural England on SEA are set out in the National Planning Practice Guidance at:

http://planningguidance.planningportal.gov.uk/blog/guidance/strategic-environmental-assessmentand-sustainability-appraisal/does-a-neighbourhood-plan-require-a-sustainability-appraisal/

We welcome the production of this SEA Scoping report. The following comments are intended to further improve the SEA and its usefulness in assessing the Neighbourhood Plan.

#### Appendix A1 – Plans, policies and programmes

In addition to the plans, policies and programmes listed, we suggest that the following are relevant and should be added:

- The EC Conservation of Habitats and Species Regulations 2010
- The EC Water Framework Directive 2000
- The Wildlife and Countryside Act 1981
- The Countryside and Rights of Way Act 2000
- The Natural Environment and Rural Communities Act 2006
- Herefordshire Local Biodiversity Action Plan



Page 1 of 3

#### Appendix A2 – Baseline information for Peterchurch

#### Biodiversity, flora and fauna

Against the proposed indicator *"Net change in condition of SSSIs across Herefordshire"*, Natural England is able to provide up to date information on the condition of SSSI's. Please contact us for this information as and when required.

Under the proposed indicator *"Changes to protected habitats and impacts of species within the Herefordshire Local Biodiversity Action Plan"*, we note that data will be sourced from the 2014 Annual Monitoring Report. In addition, maps of priority habitats and species are available on *Magic*, Defra's GIS package for environmental assets (www.natureonthemap.naturalengland.org.uk).

According to our internal data there is are areas of lowland meadows and pastures, semi-improved grassland and deciduous woodland in Peterchurch CP. We would welcome it if these priority habitats were recognised in the SEA, with information provided in the baseline information and targets included for their protection and enhancement (NPPF paragraph 117).

We note that the baseline information identifies 1 Site of Special Scientific Interest in Peterchurch CP. However, according to our internal data there are none within the parish boundaries.

#### Population, flora and fauna

Baseline information on the landscape and open spaces needs to be included under SA objective 15: *"Value, protect, enhance and restore the landscape quality of Herefordshire, including its rural areas and open spaces"*. Reference could be made to the county Landscape Character Assessment and Landscape Characterisation studies including Historic Landscape Characterisation if this has been carried out.

#### Water, air, soil and material assets

This section (or suitable alternative) should include information on geodiversity. The baseline and assessment should make reference to geological conservation and the need to conserve, interpret and manage geological sites and features, both in the wider environment and in relation to designated features. The Herefordshire & Worcestershire Earth Heritage Trust may be of assistance.

The proposed indicator *"Agricultural land usage by quality"* has no countywide data identified. Agricultural land classification maps are available via Magic (website above). We suggest as an indicator that the Local Planning Authority could monitor and report on the number of hectares of best and most versatile agricultural land (grades 3a and higher) lost to development. This indicator might be more appropriately included under the SEA topic *"Soil"*.

The indicator *"Percentage of river length assessed as good or very good chemical quality"* should also refer to ecological quality. Reference could be made to the Water Framework Directive.

#### Soil

We note that the best and most versatile agricultural land has not been considered. We suggest including an indicator to monitor the hectares of the best and most versatile agricultural land lost to development.

#### Appendix A3 – Environmental issues identified from the Peterchurch baseline



Page 2 of 3

We note that soil and geodiversity are not covered. These environmental issues need to be added to the SEA baseline information, so that environmental issues can be identified and significant impacts on these aspects of the environment can be given appropriate consideration.

Under the SEA topic "Biodiversity", we suggest that development should be noted as an additional pressure.

#### Appendix A4 – SEA framework (objectives, indicators and targets)

Under the SEA topic "*Air*", not all of the sub-objectives/indicators are relevant, i.e. water quality, soil and contaminated land are covered.

Under the SEA topic *"Biodiversity, flora and fauna"* and the SEA objective *"Value, protect, enhance and restore the landscape quality of Herefordshire, including its rural areas and open spaces"*, landscape quality and open spaces have not been covered in the indicators. Relevant indicators should be added, or will not be possible to monitor the impacts of the plan on the landscape and open space. Reference could be made to the county Landscape Character Assessment and Landscape Characterisation studies including Historic Landscape Characterisation if this has been carried out. Applications resulting in the loss of open space could be monitored.

We would also welcome the inclusion of an indicator/target around the impact/benefit to ecological networks (NPPF paragraph 109, 113 and 117). We note that no targets have been identified against the indicator *"After use of mineral sites especially wildlife habitat creation"*; we suggest that perhaps the percentage of opportunities taken could be monitored.

Under the SEA topic "Soils", we note that the best and most versatile agricultural land has not been considered. We suggest including an indicator to monitor the hectares of the best and most versatile agricultural land lost to development.

Under the SEA topic *"water"*, the indicator *"Percentage of river length assessed as good or very good chemical quality"* should also refer to ecological quality. Reference could be made to the Water Framework Directive.

#### Habitats Regulations Assessment Screening

We note the recommendation that a full Habitat Regulations Assessment Screening is undertaken due to proximity to the River Wye Special Area of Conservation (SAC).

We would be happy to comment further should the need arise but if in the meantime you have any queries please do not hesitate to contact us.

For any queries relating to the specific advice in this letter <u>only</u> please contact Hayley Fleming on 0300 060 1594. For any new consultations, or to provide further information on this consultation please send your correspondences to <u>consultations@naturalengland.org.uk</u>.

We really value your feedback to help us improve the service we offer. We have attached a feedback form to this letter and welcome any comments you might have about our service.

Yours sincerely

Hayley Fleming South Mercia area team



Page 3 of 3



WEST MIDLANDS REGION

Neighbourhood Planning Team Herefordshire Council Planning Services PO Box 230 Blueschool House Blueschool Street Hereford HRI 2ZB. Our ref: Your ref:

Telephone0121 625 6887Fax0121 625 6820

15 August 2014

Dear Sir or Madam

## CONSULTATION ON SEA SCOPING REPORTS FOR NEIGHBOURHOOD PLANS IN:

#### (Bartestree & Lugwardine; Breinton; Brimfield little Hereford; Callow & Haywood; Dorstone; Eardisley; Lyonshall; Peterchurch; Staunton on Wye; Stretton Sugwas; Sutton St. Nicholas; Wellington; Whitbourne; Withington).

Thank you for your e-mails and the invitation to comment on the SEA Scoping Reports for the Neighbourhood Plans listed above. We have no substantive objection to the contents of the documents but have the following comments and recommendations which we urge you to consider before finalizing the reports.

Firstly, as regards terminology there appears to be very little reference made to "heritage assets" generally which leaves a perhaps undue emphasis upon designated assets such as conservation areas, listed buildings and SAMs. This is at variance with the Government's objective, expressed as a core planning principle in the National Planning Policy Framework (NPPF) to "conserve heritage assets in a manner appropriate to their significance, so that they can be enjoyed for their contribution to the quality of life of this and future generations". No distinction is made here between designated and undesignated assets. The accompanying Planning Practice Guidance also states (inter alia) that local planning authorities should identify specific opportunities within their area for the conservation and enhancement of heritage assets and equally this applies to all such assets.

We strongly encourage you, therefore, to weave the term "heritage assets" into the SEA templates wherever reference is made to the cultural heritage. It is difficult to be more specific as there is a degree of variation in the template content across the range of

Neighbourhood Plans covered, presumably due to differing authorships. Nevertheless in English Heritage's view some templates are more successful at reflecting historic environment concerns than others. In this regard we would particularly endorse the approach taken in relation to Dorstone, Breinton, Stretton Sugwas, Peterchurch, Brimfield and Whitbourne and suggest similar wording is applied to the other NP templates. That said, however, we would also suggest slight rewording and additions to those preferred templates.

Taking the Dorstone "Task 4" template (page 3 of 7) and the Cultural heritage SA Objective as an example, we would suggest "Value protect and enhance the character and built quality of settlements and neighbourhoods and the county's *heritage assets*, historic environment and cultural heritage". Similarly under Sub-objectives consider "Preserve, protect and enhance *heritage assets*, including Conservation Areas......" Under Indicators please consider ".....aspects of local loss of *heritage assets and* locally important buildings across the Parish *and particularly* within a conservation area. Under Targets we would suggest "To wherever possible improve upon or otherwise maintain current status...". This reflects (inter alia) the repeated statement for each Parish under Environmental Issues that many listed buildings are in need of high levels of maintenance and there may eg be the potential for grant schemes. In the same vein, where applicable (eg Lyonshall) it should we believe be a target to "Promote opportunities to achieve the removal of heritage assets from the *At Risk Register*".

A further Indicator and Target that features in some templates (eg Staunton on Wye, Brimfield and Withington and we suggest should apply to all is "Maintaining Herefordshire Council's Sites and Monuments Register" with a target of "Ensure that the Herefordshire Council Sites and Monuments Register is kept up to date". It should in fact be possible to use the Register as an effective monitoring tool in relation to the changing status of heritage assets and the effectiveness of planning tools in achieving their conservation and enhancement. We would strongly suggest that you hold detailed discussions in this respect with your own Council historic environment specialists in order to achieve an effective indicator for the wider historic environment beyond designated heritage assets.

A final minor comment is that there are apparently stray references to "Huntingdon and Broomy Hill" that appear in the templates for Breinton and Stretton Sugwas and presumably these need editing out.

I hope you find this advice helpful.

Yours faithfully

Pete Boland Historic Places Adviser E-mail: peter.boland@english-heritage.org.uk

# Appendix 4

#### Template B1: Peterchurch NDP Objectives review against SEA objectives

Parish Council Name: Peterchurch Parish Council

#### Neighbourhood Development Plan Name: Peterchurch Neighbourhood Plan (Reg14 Consultation draft – September 2015)

#### Date completed: September 2015

Objectives verses SEA Objectives (SMART and Compatibility Test)			
SEA Stage B1	Key:	SMART criteria:	
+ =/++	Compatible/ Very comp	S – Specific:	NDP objectives should specify what is intended to be done in detail and should not be open to a wide range of misinterpretations
- =	Possible conflict	M – Measurable:	It should be possible to monitor NDP objectives in a quantifiable way, by the use of indicators. Indicators should be measurable with limited resource im
0 =	Neutral	A – Attainable/achievable:	NDP objectives should be achievable and deliverable, related to the scale of growth proposed
X =	No relationship between objectives	R – Realistic:	NDP objectives should relate to the overall vision of the plan. Likewise, chosen indicators should relate to objectives and their outcomes.
? =	Unclear, more information needed	T – Time-Bound:	Objectives should be specific to the NDP period or another specified time-frame. Objectives should be associated with a target and indicators should sp the target should be achieved.

#### SEA Objectives

- 1- To maintain and enhance nature conservation (biodiversity, flora and fauna)
- 2- To maintain and enhance the quality of landscapes and townscapes
- 3- To improve quality of surroundings
- 4- To conserve and where appropriate enhance the historic environment and culture heritage
- 5- To improve air quality
- 6- To reduce the effect of traffic on the environment
- 7- To reduce contributions to climate change
- 8- To reduce vulnerability to climate change
- 9- To improve water quality
- 10- To provide for sustainable sources of water supply
- 11- To avoid, reduce and manage flood risk
- 12- To conserve soil resources and quality
- 13- To minimise the production of waste
- 14- To improve health of the population
- 15- To reduce crime and nuisance
- 16- To conserve natural and manmade resources

implications.	The following matrix appraises the emerging Peterchurch NDP Objectives in terms of their SMART criteria and their compatibility with the SEA Objectives. These have been developed from Government guidance on
	SEA and from the local evidence base gathered for identifying the NDP issues.
specify when	

NDP objectives							SE	EA OI	bjectiv	/es										
	1	2	3	4	5	6	7	8	9	10	11	12	13	14	15	16	Conclusions	Recommendations	SMART Test of NDP objective	After SMART objectives
Objective 1: to promote a level of housing growth that is proportionate to the size of Peterchurch village.	?	?	?	?	+	+	?	+	?	+	?	+	+	+	x	?	More details are required to assess the impact however policies in conformity with the Core Strategy will ensure compatibility with the SEA objectives.	Any specific locational policies for future development should take into account the SEA objectives. However, further development of the planning policies will move the objective towards a compatible outcome.	This objective is specific and compatible with policy RA1 of the Core Strategy. Growth within the parish will continue to be monitored within the Annual Monitoring Report, therefore the objective will be measurable. The Strategic Housing Land Availability Assessment has demonstrated that the objective is achievable and deliverable. The objective is related to the overall vision.	To promote a level of housing growth that is proportionate to the size of Peterchurch village.
Objective 2: to ensure that new housing in Peterchurch village, and parish, is provided in a suitable range of tenures, types and sizes so that local people of all ages can continue to live in the village and parish in a suitable homes, families are attached to the area, and local housing need are met.	X	X	x	+	x	x	x	X	X	x	x	X	X	+	x	x	This objective is not locational, it is encouraging a suitable range and mix of housing types on development sites. Therefore does not directly negatively affect any of the SEA objectives	Generally a positive or no direct effect from this plan objective to the SEA objectives.	This objective is specific and relates to Core Strategy policies. It has the ability to be monitored and is achievable and deliverable. The timeframe is not specifically indicated but will be for the lifetime of the plan.	To ensure that new housing in Peterchurch village, and parish, is provided in a suitable range of tenures, types and sizes so that local people of all ages can continue to live in the village and parish in a suitable homes, families are attached to the area, and local housing need are met.
Objective 3: to enhance Peterchurch village's role as a local centre by protecting and improving existing facilities and services	+	+	+	+	+	+	+	+	x	x	+	x	X	+	+	+	This objective is seeking to protect and retain existing facilities within the village rather than create new. Therefore the objective does not have any negative effect the SEA objectives.	Generally shows a compatibility between this plan objective and the SEA objectives	This objective has the ability to be monitored and is achievable. It related to the overall vision. The timeframe is not indicated but will be for the lifetime of the plan. Some consideration should be given to the specific wording of the objective as to whether it is just improvements to existing facilities or services or should also extend to the provision of new.	To promote local employment and tourism
Objective 4: to promote local employment and tourism	?	?	0	+	0	-	-	?	?	0	?	0	0	+	+	x	This location, design and size of these development could have an impact on the SEA objectives. However, if all these	Any specific locational policies for future development should take into account the SEA objectives. However,	This objective is specific and relates to Core Strategy policies. It has the ability to be monitored and is achievable and deliverable. The timeframe is not specifically indicated but will be	To promote local employment and tourism

																	aspects are considered and assessed during the specific policy assessment, this should meet all the requirements.	further development of the planning policies will move the objective towards a compatible outcome.	for the lifetime of the plan.	
Objective 5: to ensure that the Peterchurch Neighbourhood Plan promotes sustainable development for this and future generations by protecting key environmental assets (eg green space and landscapes) and taking account of constraints (eg flooding)	+	+	+	+	+	+	+	+	+	+	+	+	+	+	+	+	This objective covers the aspects of protecting environmental assets and addressing any issues concerning environmental constraints. Its aim is to protect and enhance the environment of the parish.	No recommendations	This objective reflects the vision, it also has the ability to be monitored and some aspects of this will be monitoring in the countywide Annual Monitoring Report. Future policies developed from this objective should aim to make this achievable and deliverable. The timeframe is not specifically indicated but will be for the lifetime of the plan.	To ensure that the Peterchurch Neighbourhood Plan promotes sustainable development for this and future generations by protecting key environmental assets (eg green space and landscapes) and taking account of constraints (eg flooding)
Objective 6: to ensure that the Peterchurch Neighbourhood Plan helps to tackle traffic and transport issues.	÷	+	+	x	0	+	+	x	x	x	x	x	+	+	+	?	This objective ensures traffic and transport issues are dealt with, car parking in the village centre may increase amount of traffic in city centre however improved cycle ways, footpaths and bridleways and local transport services may counteract this.	Generally shows compatibility between this plan objective and the SEA objectives. However you will need to be more specific with point C- Improved bus and community transport services.	This objective generally meets the SEA objectives However the improvement of bus and transport services is it achievable and realistic? There is no timeframe is specifically indicated but will be for the lifetime of the plan.	To ensure that the Peterchurch Neighbourhood Plan helps to tackle traffic and transport issues
Objective 7: to ensure the Peterchurch Neighbourhood Plan has widespread community support and takes account of any cross boundary issues emerging form the neighbouring neighbourhood plans	÷	+	+	+	Ŧ	+	Ŧ	-	÷	÷	Ŧ	÷	Ŧ	+	÷	÷	This objective is to ensure that adequate consultation have been undertaken in both the parish and with its near neighbourhoods. Specific cross boundary issues and policies will be assessed if required in later stages of this SEA.	No recommendations	This objective is achievable and deliverable. Monitoring will be undertaken by the production of a Consultation Report and testing at the examination.	To ensure the Peterchurch Neighbourhood Plan has widespread community support and takes account of any cross boundary issues emerging form the neighbouring neighbourhood plans

Template B2: Develop and Refinement of NDP options and alternatives – Reg14 Consultation Draft Peterchurch Neighbourhood Plan (September 2015) options and alternatives review against SEA objectives

Parish Council Name: Peterchurch Parish Council

Neighbourhood Development Plan Name: Reg14 Consultation Draft Peterchurch Neighbourhood Plan (September 2015)

**Date completed:** September 2015

Objectives verses SEA Objectives (SMART and Compatibility Test)			
SEA Stage B1	Key:	SMART criteria:	
+ =/++	Compatible/very comp	S – Specific:	NDP objectives should specify what is intended to be done in detail and should not be open to a wide range of misinterpretations
- =	Possible conflict	M – Measurable:	It should be possible to monitor NDP objectives in a quantifiable way, by the use of indicators. Indicators should be measurable with limited resource imp
0 =	Neutral	A – Attainable/achievable:	NDP objectives should be achievable and deliverable, related to the scale of growth proposed
X =	No relationship between objectives	R – Realistic:	NDP objectives should relate to the overall vision of the plan. Likewise, chosen indicators should relate to objectives and their outcomes.
? =	Unclear, more information needed	T – Time-Bound:	Objectives should be specific to the NDP period or another specified time-frame. Objectives should be associated with a target and indicators should specified the target should be achieved.

	-
SEA Objectives	Baseline carried over from Stage A
1- To maintain and enhance nature conservation (biodiversity, flora and fauna)	1-The 2014 AMR does not contain updated conservation data.2010/11: 27% of Herefordshire's SSSI land was in favourable condition. 04/08/14 – status favourable. The existing status of the Wye SAC between Hay and the Lugg confluence is currently meeting its phosphate target and is meeting the corruptated conservation data. 2010/11: 17 Habitat Action Plans and 14 Species Action Plans are currently in operation across Herefordshire. Peterchurch
2- To maintain and enhance the quality of landscapes and townscapes	woodlands The River Wye SAC borders the Parish. There are no NNRs and SINCs within the parish.
3- To improve quality of surroundings	2-There are no outstanding enforcement actions or appeals concerning locally important buildings within the parish at present. And no conservation are
4- To conserve and where appropriate enhance the historic	3-In terms of Peterchurch itself, the study reveals that the parking space is inadequate . In addition there is currently inadequate provision of public oper
environment and culture heritage	4-Whilst there is no qualitative, locally specific data available at present, there are two scheduled monuments in Peterchurch parish according to the lat
5- To improve air quality	5-Between 2005 and 2010 Herefordshire's total and per capita carbon emission reduced by 7% and 8% respectively; while UK's total and per capita car within the same period. This suggests that air quality is improving.
6- To reduce the effect of traffic on the environment	6-% of Herefordshire residents who travel to work by: Car: 70.1%, Foot: 14.7:,Bicycle: 4.3%,Bus: 2%, Train: 0.8%,Motorbike: 0.8%,Taxi: 0.3%,Other: 7%
7- To reduce contributions to climate change	7-Herefordshire latest figure of C02 emissions per capita-dates back to 2010: 1.61 million tonnes (mtCO <sup>2</sup> )
8- To reduce vulnerability to climate change	8-Reduce the risk of flooding-There have been no approvals contrary to EA advice since reporting began in 2004. The 2011-2013 AMR does not contain
9- To improve water quality	9-Percentage of river length assessed as good or very good chemical quality and ecological quality y as required by the Water Framework Directive. La
10- To provide for sustainable sources of water supply	10-Peterchurch parish falls into the Herefordshire Conjunctive Use Water Resource Zones (WRZs), one of 6 zones covering Herefordshire. 39% of dem
11- To avoid, reduce and manage flood risk	11-Number of planning permissions granted contrary to the advice of the Environment Agency on flood defence grounds. The 2014 AMR does not contrary
12- To conserve soil resources and quality	12-Around the village of Peterchurch the soil classification is Grades 2 to 3. Around the remainder of the parish it is mainly Grades 3 and 4.
13- To minimise the production of waste	13-There are 31 listed buildings within the parish and two SAMs (Snodhill and Urishay castle sites) both of which are on the Buildings at Risk Register appeals concerning locally important buildings within the parish at present. 3. The Parish Area has the following landscape types: wooded hills and farmle
14- To improve health of the population	14- GP surgery within the village but most medical provision is effectively out of the parish (ie at Hereford).
15- To reduce crime and nuisance	15- Peterchurch has its own police station and is well served.
16- To conserve natural and manmade resources	16- New refuse collection arrangement are aiding conservation of resources.

	The following matrix appraises the emerging Peterchurch Neighbourhood Plan options
implications.	and alternatives in terms of their SMART criteria and their compatibility with the SEA Objectives.
	These have been developed from Government guidance on SEA and from the local evidence base gathered for identifying
	the NDP issues.
specify when	

atus of the one bordering SSSI (Moccas Park) is conservation targets. The 2014 AMR does not contain urch Parish has: 1 SSSI, 2 SWS, and 14 ancient

area issues.

- pen space in the village.
- e latest version of the register.
- carbon emission reduced by 8% and 12% respectively

: 7%.

tain updated conservation data.

- Latest figure dates back to 2005: 84%.
- lemand is from non-household use.
- ontain updated conservation data.

ister, There are no outstanding enforcement actions or irmlands; principal settled farmlands.

NDP Options and							SEA	object	tives										
alternatives	1	2	3	4	5	6	7	8	9	10	11	12	13	14	15	16	Summary in relation to baseline	Overall commentary and any initial cumulative effects/ Recommendations	Conformity with Core Strategy in terms of SEA
Baseline	1	2	3	4	5	6	7	8	9	10	11	12	NA	NA	NA	13			
Option 1 Do nothing	x	x	x	x	x	x	x	x	x	x	x	x				×	Do nothing option is essential not to produce a neighbourhood plan and rely on the criteria policies within the Core Strategy to guide further development. Specific policies and proposals for the parishes would not exist.	All developments would need to be in conformity with the Core Strategy. The Core Strategy has been subject to a Sustainability Appraisal and policies met the SEA objectives.	n/a
Option 2 Allocate sites for housing with a settlement boundary	++	++	++	++	++	+	++	++	++	+	++	+				++	Allocation of sites for housing or other uses would give certainty to future development. Specific environmental issues could be investigated during the site search and be positively addressed within the policy wording. The designation of a settlement boundary will give additional certainty and help define those areas considered as the built form and open countryside This option could have a positive effect on the baseline.	Pursuing this option would give greater certainty over future development within the area particularly within Peterchurch village, where proportional growth is expected. If required mitigation criteria can be added to site allocations policies to ensure all SEA objectives are achieved.	This option would meet the Core Strategy requirements in terms of the SEA.
Option 3 Manage future housing using a settlement boundary with no site allocations	+	+	+	+	+	+	+	+	+	+	+	+				+	The designation of a settlement boundary will give additional certainty and help define those areas considered as the built form and open countryside. This can aid the direction of further growth to maintain the quality of the landscape and surroundings. There is less certainty over the positive effects on the baseline as any growth with be adjudged by criteria based policy.	Any settlement boundary would need to be designated to ensure that sufficient capacity was included to permit the proportional growth requirements within Policy RA2 of the Core Strategy. Criteria would need to be included within the policy to safeguard against effects on any SEA objectives.	This option would meet the Core Strategy requirements in terms of the SEA.

#### Template B2: Develop and Refinement of NDP policies

Parish Council Name: Peterchurch Parish Council

**Neighbourhood Development Plan Name:** Reg 14 Consultation Draft Peterchurch Neighbourhood Development Plan (September 2015)

Date (assessment) completed: September 2015

Objectives verses SEA Objectives (SMART and Compatibility Test)			
SEA Stage B1	Key:	SMART criteria:	
+ =/++	Compatible/very comp	S – Specific:	NDP objectives should specify what is intended to be done in detail and should not be open to a wide range of misinterpretations
-=	Possible conflict	M – Measurable:	It should be possible to monitor NDP objectives in a quantifiable way, by the use of indicators. Indicators should be measurable with limited resource im
0 =	Neutral	A – Attainable/achievable:	NDP objectives should be achievable and deliverable, related to the scale of growth proposed
X =	No relationship between objectives	R – Realistic:	NDP objectives should relate to the overall vision of the plan. Likewise, chosen indicators should relate to objectives and their outcomes.
? =	Unclear, more information needed	T – Time-Bound:	Objectives should be specific to the NDP period or another specified time-frame. Objectives should be associated with a target and indicators should sp the target should be achieved.

SEA Objectives	Baseline carried over from Stage A
1- To maintain and enhance nature conservation (biodiversity, flora and fauna)	1-The 2014 AMR does not contain updated conservation data.2010/11: 27% of Herefordshire's SSSI land was in favourable condition. 04/08/14 – status favourable. The existing status of the Wye SAC between Hay and the Lugg confluence is currently meeting its phosphate target and is meeting the con updated conservation data. 2010/11: 17 Habitat Action Plans and 14 Species Action Plans are currently in operation across Herefordshire. Peterchurch
2- To maintain and enhance the quality of landscapes and townscapes	woodlands The River Wye SAC borders the Parish. There are no NNRs and SINCs within the parish.
3- To improve quality of surroundings	2-There are no outstanding enforcement actions or appeals concerning locally important buildings within the parish at present. And no conservation are
4- To conserve and where appropriate enhance the historic	3-In terms of Peterchurch itself, the study reveals that the parking space is inadequate . In addition there is currently inadequate provision of public oper
environment and culture heritage	4-Whilst there is no qualitative, locally specific data available at present, there are two scheduled monuments in Peterchurch parish according to the lat
5- To improve air quality	5-Between 2005 and 2010 Herefordshire's total and per capita carbon emission reduced by 7% and 8% respectively; while UK's total and per capita car within the same period. This suggests that air quality is improving.
6- To reduce the effect of traffic on the environment	6-% of Herefordshire residents who travel to work by: Car: 70.1%, Foot: 14.7:,Bicycle: 4.3%,Bus: 2%, Train: 0.8%,Motorbike: 0.8%,Taxi: 0.3%,Other: 7%
7- To reduce contributions to climate change	7-Herefordshire latest figure of C02 emissions per capita-dates back to 2010: 1.61 million tonnes (mtCO <sup>2</sup> )
8- To reduce vulnerability to climate change	8-Reduce the risk of flooding-There have been no approvals contrary to EA advice since reporting began in 2004. The 2011-2013 AMR does not contain
9- To improve water quality	9-Percentage of river length assessed as good or very good chemical quality and ecological quality y as required by the Water Framework Directive. La
10- To provide for sustainable sources of water supply	10-Peterchurch parish falls into the Herefordshire Conjunctive Use Water Resource Zones (WRZs), one of 6 zones covering Herefordshire. 39% of dem
11- To avoid, reduce and manage flood risk	11-Number of planning permissions granted contrary to the advice of the Environment Agency on flood defence grounds. The 2014 AMR does not contrary
12- To conserve soil resources and quality	12-Around the village of Peterchurch the soil classification is Grades 2 to 3. Around the remainder of the parish it is mainly Grades 3 and 4.
13- To minimise the production of waste	13-There are numerous listed buildings within the parish and two SAMs (Snodhill and Urishay castle sites) both of which are on the Buildings at Risk F or appeals concerning locally important buildings within the parish at present. 3.The Parish Area has the following landscape types: wooded hills and farmlands
14- To improve health of the population	14- Most medical provision is effectively out of the parish (ie at Hereford); some local cover.
15- To reduce crime and nuisance	15- Peterchurch has its own police station and is well served.
16- To conserve natural and manmade resources	16- New refuse collection arrangement are aiding conservation of resources.

mplications.	The following matrix appraises the emerging Peterchurch NDP policies in terms of their compatibility with the SEA baseline. These have been developed from Government guidance on SEA and from the local
	evidence base gathered for identifying the NDP issues.
specify when	

atus of the one bordering SSSI (Moccas Park) is conservation targets. The 2014 AMR does not contain urch Parish has: 1 SSSI, 2 SWS, and 14 ancient

area issues.

pen space in the village.

e latest version of the register.

carbon emission reduced by 8% and 12% respectively

: 7%.

tain updated conservation data.

Latest figure dates back to 2005: 84%.

lemand is from non-household use.

ontain updated conservation data.

sk Register, There are no outstanding enforcement actions unds; principal settled farmlands.

NDP     SEA objectives       Policies																			
Folicies	1	2	3	4	5	6	7	8	9	10	11	12	13	14	15	16	Summary in relation to baseline	Overall commentary and any initial cumulative effects/ Recommendations	Conformity with Core Strategy
Baseline	1	2	3	4	5	6	7	8	9	10	11	12	NA	NA	NA	13			
Policy P1- New housing developme nt in Peterchurc h village	+	+	+	+	x	x	x	x	+	+	+	+	+	+	+	x	Overall this policy has a positive impact on the SEA baseline data. This policy is clearly relevant. This policy will permit small scale growth in line with the Core Strategy RA1/RA2.	The location of the development will determine effects however, criteria is in place to ensure no negative effects on the baseline. Overall this policy meets the SEA baseline.	This policy meets the Core Strategy requirements for the purposes of the SEA.
Policy P1/1 Land at Hawthrone Rise	+	ο	+	+	ο	+	+	?	+	+	?	ο	+	+	+	+	Detailed work regarding the flooding and drainage issues on site will be investigated as part of the currently planning application.	Overall this policy meets the SEA baseline and the land is current subject to a planning application.	This policy meets the Core Strategy requirements for the purposes of the SEA.
Policy P2- New housing developme nt in the countryside	?	0	0	0	0	0	x	x	?	?	?	+	+	+	+	+	Overall this policy has a neutral impact on the SEA baseline data. Policy will lead to some very small scale development in line with Policy RA3/4/5.	Some of the effects will be locational dependant however other criteria policy exist to safeguard the baseline. Overall this policy meets the SEA baseline.	This policy meets the Core Strategy requirements for the purposes of the SEA.
Policy P3- Rural exception housing	X	0	0	0	0	0	x	X	?	?	X	X	X	+	+	+	Overall this policy has a neutral impact on the SEA baseline data. This policy would permit small affordable housing schemes and supports Policy H2.	Additional criteria policies within both the NDP and the Core Strategy will help to safeguard the baseline. Overall this policy meets the SEA baseline.	This policy meets the Core Strategy requirements for the purposes of the SEA.
Policy P4- Ensuring an appropriate range of tenures, types and sizes of houses	?	+	+	0	0	0	x	?	x	x	X	0	0	+	+	+	Overall this policy has a positive impact on the SEA baseline data. This policy would not directly lead to development but provides the criteria for schemes.	Overall this policy meets the SEA baseline.	This policy meets the Core Strategy requirements for the purposes of the SEA.
Policy P5- Peterchurc h village centre	0	+	+	?	0	+	x	?	?	x	?	?	0	+	+	+	Overall this policy has a positive impact on the SEA baseline data. It is uncertain how much impact future hub development on water resources and flood alleviation measures, this will depend on what is developed and be measured on a case by case basis.	The effects on the baseline will depend on the chosen location of additional facilities, however additional criteria exists both within the N DP and the Core Strategy to address any issues surrounding flooding related to the River Dore. Overall this policy meets the SEA baseline.	This policy meets the Core Strategy requirements for the purposes of the SEA.
Policy P6- and P6/1 Peterchurc h schools.	+	+	+	X	÷	++	+	?	X	+	0	÷	X	+	÷	X	This policy will lead to additional school car parking within the flood plain of the River Dore. However, criteria are included within the policy to highlight the need for measures to prevent flash flooding. Additional work	Criteria policies for existing within both the Core Strategy and the NDP to safeguard the baseline. However, it is suggested that additional work is undertaken to investigate the impact of the proposed car parking within the River Dore flood	This policy meets the Core Strategy requirements for the purposes of the SEA,if the

																	maybe required to confirm the effect on the baseline with regard to climate change and flooding.	plain.	issue can be confirmed regarding potential flood risk measures.
Policy P7- Promoting local employme nt and tourism.	+	+	+	0	0	+	0	0	X	x	+	+	+	+	+	+	Overall this policy has a positive impact on the SEA baseline data. This policy is clearly relevant ; it would have a number of environmental impacts, but generally of a positive nature.	The policy emphasises the importance of aspects of the environment. Overall this policy meets the SEA baseline.	This policy meets the Core Strategy requirements for the purposes of the SEA.
Policy P8 and P8/1- Old forge industrial area.	0	+	+	x	+	÷	0	0	0	x	?	X	+	+	+	÷	Overall this policy has a positive impact on the SEA baseline data as it is continuing the provision of employment locally on an existing employment area. However, the proposed expansion area is within land liable to flood from the River Dore. The policy refers to the need for mitigation measures but further work would be required to assess the impact on the baseline within regard to climate change and flooding.	Criteria policies exist both within the Core Strategy and the NDP to protect the baseline. However, further work would be required to confirm that the mitigation measures associated with the proposed expansion would not affect the baseline.	This policy would need to confirm that mitigation measures would not effect the baseline and the proposal conformed to Policy SD3
Policy P9- Landscape	+	+	+	÷	0	X	X	+	+	+	+	+	÷	+	+	÷	This policy seeks to protect the landscape features within the parish and overall has a positive effect on the baseline.	Overall this policy meets the SEA baseline.	This policy meets the Core Strategy requirements for the purposes of the SEA.
Policy P10 and P10/1 Green spaces and infrastruct ure.	+	+	+	+	+	+	x	X	X	x	+	X	X	+	x	÷	Overall this policy has a positive impact on the SEA baseline data. This policy seeks to protect and provide green spaces and infrastructure within the parish.	Overall this policy meets the SEA baseline.	This policy meets the Core Strategy requirements for the purposes of the SEA.
Policy P11- Heritage Assets	0	+	+	+	0	X	x	X	X	X	X	X	+	+	+	+	Overall this policy has a positive impact on the SEA baseline data. It is seeking to conserve heritage assets and their settings.	Overall this policy meets the SEA baseline.	This policy meets the Core Strategy requirements for the purposes of the SEA.
Policy P12- Dark Skies	+	+	+	+	+	X	+	+	X	X	X	X	÷	+	+	÷	Overall this policy has a positive impact on the SEA baseline data. This policy is seeking to reduce light pollution associated with new developments.	Overall this policy meets the SEA baseline.	This policy meets the Core Strategy requirements for the purposes of the SEA.
Policy P13-Traffic and Transport	?	0	+	0	0	+	+	+	X	X	X	X	+	+	+	+	Overall this policy has a positive impact on the SEA baseline data. This policy is seeking to reduce the impacts of traffic on the environment and encourage alterative sustainable modes	Overall this policy meets the SEA baseline.	This policy meets the Core Strategy requirements for the purposes of the SEA.

#### Predict and evaluate the effects of the policies and sites within the Neighbourhood Development Plan

Parish Council Name: Peterchurch Parish Council

Neighbourhood Development Plan Name: Reg 14 Consultation Draft Peterchurch Neighbourhood Development Plan (September 2015)

Date completed: September 2015

#### Key:

++ Move	e + Move towards	Move away significantly	- Move away	0 Neutral	? Uncertain	N/A No relationship
signi	ficantly Marginally		marginally			

towards

Policy P1-To promote a level of housing growth that is proportionate to the size of Peterchurch village.

SEA Objective	cumulative effect and n	nt of effect (con effects, significat nagnitude of the e three time peric	nce of the effect in	Summary Explanation	Enhancement and mitigation opportunities
	Short term (1 – 5 years)	Medium term (6 – 10 years)	Long term (11 years +)		
To maintain and enhance nature conservation (biodiversity, flora and fauna)	+	+	+	This Policy is not over and above the Core Strategy in terms of SEA objectives and would only lead to small scale development in line with the proportional growth within the	-

				Core Strategy.	
To maintain and enhance the quality of landscapes and townscapes	+	++	++	This Policy is not over and above the Core Strategy in terms of SEA objectives and would only lead to small scale development in line with the proportional growth within the Core Strategy.	-
To improve quality of surroundings	++	+	+	This Policy is not over and above the Core Strategy in terms of SEA objectives and would only lead to small scale development in line with the proportional growth within the Core Strategy.	-
To conserve and where appropriate enhance the historic environment and cultural heritage	+	+	+	This Policy is not over and above the Core Strategy in terms of SEA objectives and would only lead to small scale development in line with the proportional growth within the Core Strategy.	-
To improve air quality	X	X	X	No relationship.	-
To reduce the effect of traffic on the	X	X	X	No relationship.	-

environment					
To reduce contributions to climate change	X	X	X	No relationship.	-
To reduce vulnerability to climate change	X	X	X	No relationship.	-
To improve water quality	+	0	0	This Policy is not over and above the Core Strategy in terms of SEA objectives and would only lead to small scale development in line with the proportional growth within the Core Strategy.	-
To provide for sustainable sources of water supply	?	+	?	This Policy is not over and above the Core Strategy in terms of SEA objectives and would only lead to small scale development in line with the proportional growth within the Core Strategy.	-
To avoid, reduce and manage flood risk	+	+	+	This Policy is not over and above the Core Strategy in terms of SEA objectives and would only lead to small scale development in line with the proportional growth within the Core Strategy.	-

To conserve soil resources and quality	++	+	+	This Policy is not over and above the Core Strategy in terms of SEA objectives and would only lead to small scale development in line with the proportional growth within the Core Strategy.	-
To minimise the production of waste	+	+	+	This Policy is not over and above the Core Strategy in terms of SEA objectives and would only lead to small scale development in line with the proportional growth within the Core Strategy.	-
To improve health of the population	++	+	+	This Policy is not over and above the Core Strategy in terms of SEA objectives and would only lead to small scale development in line with the proportional growth within the Core Strategy.	-
To reduce crime and nuisance	+	+	+	This Policy is not over and above the Core Strategy in terms of SEA objectives and would only lead to small scale development in line with the proportional growth within the Core Strategy.	-

To conserve natural and manmade resources	+	+	+	This Policy is not over and above the Core Strategy in terms of SEA objectives and would only lead to small scale development in line with the proportional growth within the Core Strategy.	-
Overall commentary and any cumulative effects	produce a s	mall increase of	traffic within th	pment it may have a minimal impace e village. However this policy has i surrounding built and natural enviro	included safeguards

Policy P2- New housing development in the countryside.

SEA Objective	cumulative effect and r	nt of effect (con effects, significa nagnitude of the e three time perio	nce of the effect in	Summary Explanation	Enhancement and mitigation opportunities
	Short term (1 – 5 years)	Medium term (6 – 10 years)	Long term (11 years +)		
To maintain and enhance nature conservation (biodiversity, flora and fauna)	?	?	?	This Policy is not over and above the Core Strategy in terms of SEA objectives and would only lead to small scale development in line with Policy	Ensure construction noise and disruption is kept to a minimum.

				RA3, RA4 and RA5 within the Core Strategy. It is uncertain what impact new development with have on local biodiversity but can be measured on a case by case basis.	
To maintain and enhance the quality of landscapes and townscapes	0	0	+	This Policy is not over and above the Core Strategy in terms of SEA objectives.	-
To improve quality of surroundings	0	+	+	This Policy is not over and above the Core Strategy in terms of SEA objectives and would only lead to small scale development in line with Policy RA3, RA4 and RA5 within the Core Strategy.	-
To conserve and where appropriate enhance the historic environment and cultural heritage	0	0	0	This Policy is not over and above the Core Strategy in terms of SEA objectives and would only lead to small scale development in line with Policy RA3, RA4 and RA5 within the Core Strategy.	-
To improve air quality	0	0	0	This Policy is not over and above the Core Strategy in terms of SEA objectives and would only lead to small scale	-

To reduce the effect of traffic on the environment	0	0	0	development in line with Policy RA3, RA4 and RA5 within the Core Strategy.This Policy is not over and above the Core Strategy in terms of SEA objectives and would only lead to small scale	-
				development in line with Policy RA3, RA4 and RA5 within the Core Strategy.	
To reduce contributions to climate change	X	X	X	No relationship. This Policy is not over and above the Core Strategy in terms of SEA objectives.	-
To reduce vulnerability to climate change	X	X	X	No relationship. This Policy is not over and above the Core Strategy in terms of SEA objectives.	-
To improve water quality	?	?	?	This Policy is not over and above the Core Strategy in terms of SEA objectives and would only lead to small scale development in line with Policy RA3, RA4 and RA5 within the Core Strategy. This can be measured on a case by case basis.	-

To provide for sustainable sources of water supply	?	?	?	This Policy is not over and above the Core Strategy in terms of SEA objectives and would only lead to small scale development in line with Policy RA3, RA4 and RA5 within the Core Strategy. This can be measured on a case by case basis.	-
To avoid, reduce and manage flood risk	?	?	?	This Policy is not over and above the Core Strategy in terms of SEA objectives and would only lead to small scale development in line with Policy RA3, RA4 and RA5 within the Core Strategy. This can be measured on a case by case basis.	-
To conserve soil resources and quality	+	+	+	This Policy is not over and above the Core Strategy in terms of SEA objectives and would only lead to small scale development in line with Policy RA3, RA4 and RA5 within the Core Strategy. This can be measured on a case by case basis.	-

To minimise the production of waste	+	+	+	This Policy is not over and above the Core Strategy in terms of SEA objectives and would only lead to small scale development in line with Policy RA3, RA4 and RA5 within the Core Strategy. This can be measured on a case by case basis.	-
To improve health of the population	+	+	+	This Policy is not over and above the Core Strategy in terms of SEA objectives and would only lead to small scale development in line with Policy RA3, RA4 and RA5 within the Core Strategy.	-
To reduce crime and nuisance	+	+	+	This Policy is not over and above the Core Strategy in terms of SEA objectives and would only lead to very small scale development in line with Policy RA3, RA4 and RA5 within the Core Strategy.	-
To conserve natural and manmade resources	++	+	+	This Policy is not over and above the Core Strategy in terms of SEA objectives and would only lead to small scale development in line with Policy	-

		RA3, RA4 and RA5 within the Core Strategy.	
Overall commentary and any cumulative effects		Strategy and housing developmen with Policy RA3, RA4 and RA5 with	•
enects	rces and quality n a case by case	I waste production from new develo	opment impact will be

### Policy P3- Rural exception housing

SEA Objective	Assessment of effect (consider cumulative effects, significance of the effect and magnitude of the effect in terms of the three time periods)			Summary Explanation	Enhancement and mitigation opportunities
	Short term (1 – 5 years)	Medium term (6 – 10 years)	Long term (11 years +)		
To maintain and enhance nature conservation (biodiversity, flora and fauna)	X	X	X	No relationship. This Policy is not over and above the Core Strategy in terms of SEA objectives.	-
To maintain and enhance the quality of landscapes and	+	0	0	This Policy is not over and above the Core Strategy in terms of SEA objectives and would only lead to small scale	-

townscapes				development in line with Policy H2 within the Core Strategy.	
To improve quality of surroundings	+	0	0	This Policy is not over and above the Core Strategy in terms of SEA objectives and would only lead to small scale development in line with Policy H2 within the Core Strategy.	-
To conserve and where appropriate enhance the historic environment and cultural heritage	0	0	0	This Policy is not over and above the Core Strategy in terms of SEA objectives and would only lead to small scale development in line with Policy H2 within the Core Strategy.	-
To improve air quality	0	0	0	This Policy is not over and above the Core Strategy in terms of SEA objectives and would only lead to small scale development in line with Policy H2 within the Core Strategy.	-
To reduce the effect of traffic on the environment	0	0	0	This Policy is not over and above the Core Strategy in terms of SEA objectives and would only lead to small scale development in line with Policy H2 within the Core Strategy.	-

To reduce contributions to climate change	X	X	X	No relationship. This Policy is not over and above the Core Strategy in terms of SEA objectives.	-
To reduce vulnerability to climate change	X	X	X	No relationship. This Policy is not over and above the Core Strategy in terms of SEA objectives.	-
To improve water quality	?	?	?	This Policy is not over and above the Core Strategy in terms of SEA objectives and would only lead to small scale development in line with Policy H2 within the Core Strategy. This can be measured on a case by case basis.	-
To provide for sustainable sources of water supply	?	?	?	This Policy is not over and above the Core Strategy in terms of SEA objectives and would only lead to small scale development in line with Policy H2 within the Core Strategy. This can be measured on a case by case basis.	-
To avoid, reduce and manage flood risk	X	X	X	No relationship. This Policy is not over and above the Core Strategy in terms of SEA	-

				objectives.	
To conserve soil resources and quality	X	X	X	No relationship. This Policy is not over and above the Core Strategy in terms of SEA objectives.	-
To minimise the production of waste	X	X	X	No relationship. This Policy is not over and above the Core Strategy in terms of SEA objectives.	-
To improve health of the population	+	+	+	This Policy is not over and above the Core Strategy in terms of SEA objectives and would only lead to small scale development in line with Policy H2 within the Core Strategy. This can be measured on a case by case basis.	-
To reduce crime and nuisance	+	+	+	This Policy is not over and above the Core Strategy in terms of SEA objectives and would only lead to small scale development in line with Policy H2 within the Core Strategy. This can be measured on a case by case basis.	-

To conserve natural	+	+	+	This Policy is not over and	-
and manmade	-	-	-	above the Core Strategy in	
resources				terms of SEA objectives and	
				would only lead to small scale	
				development in line with Policy	
				H2 within the Core Strategy.	
				This can be measured on a	
				case by case basis.	
Overall commentary and any cumulative	In terms of v case by cas		d supply to und	erstand their environmental impact	will be measured on a
effects		0 00313.			

### *P4-* Ensuring an appropriate range of tenures, types and sizes of houses

SEA Objective	Assessment of effect (consider cumulative effects, significance of the effect and magnitude of the effect in terms of the three time periods)			Summary Explanation	Enhancement and mitigation opportunities
	Short term (1 – 5 years)	Medium term (6 – 10 years)	Long term (11 years +)		

To maintain and enhance nature conservation (biodiversity, flora and fauna)	?	?	?	This Policy is not over and above the Core Strategy in terms of SEA objectives. The effect on biodiversity flora and fauna can be measured on a case by case basis.	-
To maintain and enhance the quality of landscapes and townscapes	+	+	++	This Policy is not over and above the Core Strategy in terms of SEA objectives.	-
To improve quality of surroundings	+	+	++	This Policy is not over and above the Core Strategy in terms of SEA objectives.	-
To conserve and where appropriate enhance the historic environment and cultural heritage	0	0	0	This Policy is not over and above the Core Strategy in terms of SEA objectives.	-
To improve air quality	0	0	0	This Policy is not over and above the Core Strategy in terms of SEA objectives.	-
To reduce the effect of traffic on the environment	0	0	0	This Policy is not over and above the Core Strategy in terms of SEA objectives.	-

To reduce contributions to climate change	X	X	X	No relationship. This Policy is not over and above the Core Strategy in terms of SEA objectives.	-
To reduce vulnerability to climate change	?	?	?	This Policy is not over and above the Core Strategy in terms of SEA objectives. This can be measured on a case by case basis.	-
To improve water quality	X	X	X	No relationship. This Policy is not over and above the Core Strategy in terms of SEA objectives.	-
To provide for sustainable sources of water supply	X	X	X	No relationship. This Policy is not over and above the Core Strategy in terms of SEA objectives.	-
To avoid, reduce and manage flood risk	X	X	X	No relationship. This Policy is not over and above the Core Strategy in terms of SEA objectives.	-
To conserve soil resources and quality	0	0	0	This Policy is not over and above the Core Strategy in terms of SEA objectives.	-

To minimise the production of waste	0	0	0	This Policy is not over and above the Core Strategy in terms of SEA objectives.	-
To improve health of the population	+	+	+	This Policy is not over and above the Core Strategy in terms of SEA objectives.	-
To reduce crime and nuisance	+	+	+	This Policy is not over and above the Core Strategy in terms of SEA objectives.	-
To conserve natural and manmade resources	+	+	+	This Policy is not over and above the Core Strategy in terms of SEA objectives.	-
Overall commentary and any cumulative effects		•	-	ge of houses may enhance and imp nly diverse in character over a perio	• •

#### P5- Peterchurch village centre

SEA Objective	cumulative effects, significance of the effect and magnitude of the effect in terms of the three time periods)			Summary Explanation	Enhancement and mitigation opportunities
	Short term (1 – 5 years)	Medium term (6 – 10	Long term (11 years +)		

		years)			
To maintain and enhance nature conservation (biodiversity, flora and fauna)	0	0	0	This Policy is not over and above the Core Strategy in terms of SEA objectives.	-
To maintain and enhance the quality of landscapes and townscapes	+	+	+	This Policy is not over and above the Core Strategy in terms of SEA objectives.	-
To improve quality of surroundings	+	+	++	This Policy is not over and above the Core Strategy in terms of SEA objectives.	-
To conserve and where appropriate enhance the historic environment and cultural heritage	?	?	?	This Policy is not over and above the Core Strategy in terms of SEA objectives. This can be measured on a case by case basis.	-
To improve air quality	0	0	0	This Policy is not over and above the Core Strategy in terms of SEA objectives.	-
To reduce the effect of traffic on the environment	0	0	+	This Policy is not over and above the Core Strategy in terms of SEA objectives.	-

To reduce contributions to climate change	X	X	X	No relationship. This Policy is not over and above the Core Strategy in terms of SEA objectives.	-
To reduce vulnerability to climate change	?	?	?	This Policy is not over and above the Core Strategy in terms of SEA objectives. This can be measured on a case by case basis.	-
To improve water quality	?	?	?	This Policy is not over and above the Core Strategy in terms of SEA objectives. This can be measured on a case by case basis.	-
To provide for sustainable sources of water supply	X	X	X	No relationship. This Policy is not over and above the Core Strategy in terms of SEA objectives.	-
To avoid, reduce and manage flood risk	?	?	?	This Policy is not over and above the Core Strategy in terms of SEA objectives. This can be measured on a case by case basis.	-
To conserve soil resources and quality	?	?	?	This Policy is not over and above the Core Strategy in terms of SEA objectives. This can be measured on a case by	-

				case basis.			
To minimise the production of waste	0	0	0	This Policy is not over and above the Core Strategy in terms of SEA objectives.	-		
To improve health of the population	+	+	+	This Policy is not over and above the Core Strategy in terms of SEA objectives.	-		
To reduce crime and nuisance	+	++	++	This Policy is not over and above the Core Strategy in terms of SEA objectives.	-		
To conserve natural and manmade resources	+	+	+	This Policy is not over and above the Core Strategy in terms of SEA objectives.	-		
Overall commentary and any cumulative effects	objectives s	Overall this policy is not over and above the Core Strategy; however cumulative impact to some SEA objectives such as water quality and soil conservation will be tested on a case by case basis. The encouragement of use of permeable surfaces will help to reduce risk of flooding.					

#### P6 and P6/1 -Peterchurch schools.

SEA Objective	cumulative effect and r	nt of effect (c effects, signifi nagnitude of t e three time pe	cance of the he effect in	Summary Explanation	Enhancement and mitigation opportunities
	Short term (1 –	Medium term	Long term (11 years +)		

	5 years)	(6 – 10 years)			
To maintain and enhance nature conservation (biodiversity, flora and fauna)	+	+	+	This Policy is not over and above the Core Strategy in terms of SEA objectives.	-
To maintain and enhance the quality of landscapes and townscapes	++	+	+	This Policy is not over and above the Core Strategy in terms of SEA objectives.	-
To improve quality of surroundings	++	+	+	This Policy is not over and above the Core Strategy in terms of SEA objectives.	-
To conserve and where appropriate enhance the historic environment and cultural heritage	X	X	X	No relationship. This Policy is not over and above the Core Strategy in terms of SEA objectives.	-
To improve air quality	+	+	++	This Policy is not over and above the Core Strategy in terms of SEA objectives.	-
To reduce the effect of traffic on the environment	++	++	++	This Policy is not over and above the Core Strategy in terms of SEA objectives.	-

To reduce contributions to climate change	+	+	+	This Policy is not over and above the Core Strategy in terms of SEA objectives.	-
To reduce vulnerability to climate change	?	?	+	The proposal for additional car parking is within the River Dore flood plain, this could have an effect on the ability to adapt to climate change.	Appropriate mitigation measures will reduce the effects of the proposal within the flood plain and potential improve the flash flooding occurrences in this locations over time.
To improve water quality	X	X	X	No relationship. This Policy is not over and above the Core Strategy in terms of SEA objectives.	-
To provide for sustainable sources of water supply	+	+	+	This Policy is not over and above the Core Strategy in terms of SEA objectives.	-
To avoid, reduce and manage flood risk	?	0	+	The proposal for additional car parking is within the River Dore flood plain, this could have an effect on the ability to adapt to climate change.	Appropriate mitigation measures will reduce the effects of the proposal within the flood plain and potential improve the flash flooding occurrences in this

					locations over time.
To conserve soil resources and quality	+	+	+	This Policy is not over and above the Core Strategy in terms of SEA objectives.	-
To minimise the production of waste	X	X	X	No relationship. This Policy is not over and above the Core Strategy in terms of SEA objectives.	-
To improve health of the population	++	+	+	This Policy is not over and above the Core Strategy in terms of SEA objectives.	-
To reduce crime and nuisance	+	+	+	This Policy is not over and above the Core Strategy in terms of SEA objectives.	-
To conserve natural and manmade resources	X	X	X	No relationship. This Policy is not over and above the Core Strategy in terms of SEA objectives.	-
Overall commentary and any cumulative effects	quality of reduction	landscape ar and air quali	nd townscape a ty. The main co	ve the Core Strategy, it is likely to have s well as having a small impact on put ncern is regarding the provision of app the risks of flooding associated with th	olic health, traffic propriate mitigation

Policy P7-Promoting local employment and tourism.

SEA Objective	cumulative effect and r	nt of effect (con effects, significa nagnitude of the e three time peri	ance of the e effect in	Summary Explanation	Enhancement and mitigation opportunities
	Short term (1 – 5 years)	Medium term (6 – 10 years)	Long term (11 years +)		
To maintain and enhance nature conservation (biodiversity, flora and fauna)	+	+	+	This Policy is not over and above the Core Strategy in terms of SEA objectives.	-
To maintain and enhance the quality of landscapes and townscapes	++	+	+	This Policy is not over and above the Core Strategy in terms of SEA objectives.	-
To improve quality of surroundings	++	+	+	This Policy is not over and above the Core Strategy in terms of SEA objectives.	-
To conserve and where appropriate enhance the historic environment and	0	0	0	This Policy is not over and above the Core Strategy in terms of SEA objectives.	-

cultural heritage					
To improve air quality	0	0	0	This Policy is not over and above the Core Strategy in terms of SEA objectives.	-
To reduce the effect of traffic on the environment	+	+	+	This Policy is not over and above the Core Strategy in terms of SEA objectives.	-
To reduce contributions to climate change	0	0	0	This Policy is not over and above the Core Strategy in terms of SEA objectives.	-
To reduce vulnerability to climate change	0	0	0	This Policy is not over and above the Core Strategy in terms of SEA objectives.	-
To improve water quality	X	X	X	No relationship. This Policy is not over and above the Core Strategy in terms of SEA objectives.	-
To provide for sustainable sources of water supply	X	X	X	No relationship. This Policy is not over and above the Core Strategy in terms of SEA objectives.	-
To avoid, reduce and manage flood risk	+	+	+	This Policy is not over and above the Core Strategy in terms of SEA objectives.	-

To conserve soil resources and quality	+	+	+	This Policy is not over and above the Core Strategy in terms of SEA objectives.	-		
To minimise the production of waste	++	+	+	This Policy is not over and above the Core Strategy in terms of SEA objectives.	-		
To improve health of the population	++	+	+	This Policy is not over and above the Core Strategy in terms of SEA objectives.	-		
To reduce crime and nuisance	+	+	++	This Policy is not over and above the Core Strategy in terms of SEA objectives.	-		
To conserve natural and manmade resources	+	+	+	This Policy is not over and above the Core Strategy in terms of SEA objectives.	-		
Overall commentary and any cumulative effects	Overall this policy encourages sustainable development in line with policy RA5 and encourages development to be in keeping with village's character.						
	Enhancement and introduction of new cycle paths, footpaths and greenways will have an overall positive impact on the surrounding environment. This may also have a beneficial impact on local nature, wildlife and biodiversity.						

Policy P8 and P8/1 -Old forge industrial area.

SEA Objective	cumulative effect and n	nt of effect (cor effects, significa nagnitude of the e three time peri	ance of the effect in	Summary Explanation	Enhancement and mitigation opportunities
	Short term (1 – 5 years)	Medium term (6 – 10 years)	Long term (11 years +)		
To maintain and enhance nature conservation (biodiversity, flora and fauna)	0	0	0	This Policy is not over and above the Core Strategy in terms of SEA objectives.	-
To maintain and enhance the quality of landscapes and townscapes	+	+	+	This Policy is not over and above the Core Strategy in terms of SEA objectives.	-
To improve quality of surroundings	+	+	+	This Policy is not over and above the Core Strategy in terms of SEA objectives.	-
To conserve and where appropriate enhance the historic environment and	X	X	X	No relationship. This Policy is not over and above the Core Strategy in terms of SEA objectives.	-

cultural heritage					
To improve air quality	+	+	0	This Policy is not over and above the Core Strategy in terms of SEA objectives.	-
To reduce the effect of traffic on the environment	+	0	0	This Policy is not over and above the Core Strategy in terms of SEA objectives.	-
To reduce contributions to climate change	0	0	0	This Policy is not over and above the Core Strategy in terms of SEA objectives.	-
To reduce vulnerability to climate change	0	0	0	This Policy is not over and above the Core Strategy in terms of SEA objectives.	-
To improve water quality	0	0	0	This Policy is not over and above the Core Strategy in terms of SEA objectives.	-
To provide for sustainable sources of water supply	X	X	X	No relationship. This Policy is not over and above the Core Strategy in terms of SEA objectives.	-
To avoid, reduce and manage flood risk	+	?	?	This Policy is proposes an extension to the existing employment area within the flood zone 3 of the River Dore. Further investigation is required	Flood risk assessment will be required and more detail should be included within the policy explanation

				and consultation with the Environment Agency regarding the appropriate mitigation measures required.	with regards to the appropriate mitigation measures.
To conserve soil resources and quality	X	X	X	No relationship. This Policy is not over and above the Core Strategy in terms of SEA objectives.	-
To minimise the production of waste	0	+	+	This Policy is not over and above the Core Strategy in terms of SEA objectives. Re use of existing buildings will help to minimise waste production.	-
To improve health of the population	+	+	+	This Policy is not over and above the Core Strategy in terms of SEA objectives.	-
To reduce crime and nuisance	++	+	+	This Policy is not over and above the Core Strategy in terms of SEA objectives.	-
To conserve natural and manmade resources	0	+	+	This Policy is not over and above the Core Strategy in terms of SEA objectives.	-
Overall commentary and any cumulative effects	positive cur		urther flood ris	e Core Strategy in terms of SEA of k assessment work maybe required ood risk.	-

#### Policy P9-Landscape.

SEA Objective	cumulative effect and r	nt of effect (cor effects, significa nagnitude of the e three time perio	ance of the effect in	Summary Explanation	Enhancement and mitigation opportunities
	Short term (1 – 5 years)	Medium term (6 – 10 years)	Long term (11 years +)		
To maintain and enhance nature conservation (biodiversity, flora and fauna)	+	+	++	This Policy is not over and above the Core Strategy in terms of SEA objectives.	-
To maintain and enhance the quality of landscapes and townscapes	+	+	++	This Policy is not over and above the Core Strategy in terms of SEA objectives.	-
To improve quality of surroundings	+	+	++	This Policy is not over and above the Core Strategy in terms of SEA objectives.	-
To conserve and where appropriate enhance the historic environment and	+	++	++	This Policy is not over and above the Core Strategy in terms of SEA objectives.	-

cultural heritage					
To improve air quality	0	0	+	No relationship. This Policy is not over and above the Core Strategy in terms of SEA objectives.	-
To reduce the effect of traffic on the environment	X	X	X	No relationship. This Policy is not over and above the Core Strategy in terms of SEA objectives.	-
To reduce contributions to climate change	X	X	X	No relationship. This Policy is not over and above the Core Strategy in terms of SEA objectives.	-
To reduce vulnerability to climate change	+	+	+	This Policy is not over and above the Core Strategy in terms of SEA objectives. This can be measured on a case by case basis	-
To improve water quality	+	+	+	This Policy is not over and above the Core Strategy in terms of SEA objectives. This can be measured on a case by case basis	-
To provide for sustainable sources of	+	+	+	This Policy is not over and above the Core Strategy in terms of SEA objectives. This	-

water supply				can be measured on a case by case basis	
To avoid, reduce and manage flood risk	+	+	+	This Policy is not over and above the Core Strategy in terms of SEA objectives. This can be measured on a case by case basis.	-
To conserve soil resources and quality	+	+	+	This Policy is not over and above the Core Strategy in terms of SEA objectives. To assess the environmental impact can be measured on a case by case basis	-
To minimise the production of waste	?	+	+	This Policy is not over and above the Core Strategy in terms of SEA objectives. To assess the environmental impact it can be measured on a case by case basis	-
To improve health of the population	+	+	+	This Policy is not over and above the Core Strategy in terms of SEA objectives. To assess the environmental impact can be measured on a case by case basis	-

To reduce crime and nuisance	+	+	+	This Policy is not over and above the Core Strategy in terms of SEA objectives.	-		
To conserve natural and manmade resources	+	+	+	This Policy is not over and above the Core Strategy in terms of SEA objectives.	-		
Overall commentary and any cumulative effects	have a posi	Overall this policy is not over and above the Core Strategy in terms of SEA objectives and is likely to have a positive effect on the surrounding environment. This policy will help to safeguard Peterchurch's landscape and townscape character as well as enhancing it.					

#### Policy P10- Green spaces and infrastructure.

SEA Objective	cumulative effects, significance of the effect and magnitude of the effect in terms of the three time periods)			Summary Explanation	Enhancement and mitigation opportunities
	Short term (1 – 5 years)	Medium term (6 – 10 years)	Long term (11 years +)		

To maintain and enhance nature conservation (biodiversity, flora and fauna)	+	++	++	This Policy is not over and above the Core Strategy in terms of SEA objectives.	-
To maintain and enhance the quality of landscapes and townscapes	+	+	++	This Policy is not over and above the Core Strategy in terms of SEA objectives.	-
To improve quality of surroundings	+	+	++	This Policy is not over and above the Core Strategy in terms of SEA objectives.	-
To conserve and where appropriate enhance the historic environment and cultural heritage	+	+	+	This Policy is not over and above the Core Strategy in terms of SEA objectives.	-
To improve air quality	+	+	++	This Policy is not over and above the Core Strategy in terms of SEA objectives.	-
To reduce the effect of traffic on the environment	0	+	+	This Policy is not over and above the Core Strategy in terms of SEA objectives.	-
To reduce contributions to climate change	X	X	X	No relationship. This Policy is not over and above the Core Strategy in terms of SEA	-

				objectives.	
To reduce vulnerability to climate change	X	X	X	No relationship. This Policy is not over and above the Core Strategy in terms of SEA objectives.	-
To improve water quality	X	X	X	No relationship. This Policy is not over and above the Core Strategy in terms of SEA objectives.	-
To provide for sustainable sources of water supply	X	X	X	No relationship. This Policy is not over and above the Core Strategy in terms of SEA objectives.	-
To avoid, reduce and manage flood risk	+	+	+	This Policy is not over and above the Core Strategy in terms of SEA objectives.	-
To conserve soil resources and quality	X	X	X	No relationship. This Policy is not over and above the Core Strategy in terms of SEA objectives.	-
To minimise the production of waste	X	X	X	No relationship. This Policy is not over and above the Core Strategy in terms of SEA objectives.	-

To improve health of the population	+	+	+	This Policy is not over and above the Core Strategy in terms of SEA objectives.	-
To reduce crime and nuisance	X	X	X	No relationship. This Policy is not over and above the Core Strategy in terms of SEA objectives.	-
To conserve natural and manmade resources	+	+	+	This Policy is not over and above the Core Strategy in terms of SEA objectives.	-
Overall commentary and any cumulative effects				e Core Strategy in terms of SEA ol nfrastructure against inappropriate	

#### P11- Heritage Assets

SEA Objective	cumulative effect and r	nt of effect (co effects, significa nagnitude of the e three time per	ance of the e effect in	Summary Explanation	Enhancement and mitigation opportunities
	Short term (1 – 5 years)	<b>Medium</b> term (6 – 10	Long term (11 years +)		

		years)			
To maintain and enhance nature conservation (biodiversity, flora and fauna)	0	0	0	This Policy is not over and above the Core Strategy in terms of SEA objectives.	-
To maintain and enhance the quality of landscapes and townscapes	+	++	++	This Policy is not over and above the Core Strategy in terms of SEA objectives.	-
To improve quality of surroundings	+	+	++	This Policy is not over and above the Core Strategy in terms of SEA objectives.	-
To conserve and where appropriate enhance the historic environment and cultural heritage	+	++	++	This Policy is not over and above the Core Strategy in terms of SEA objectives.	-
To improve air quality	0	0	+	This Policy is not over and above the Core Strategy in terms of SEA objectives.	-
To reduce the effect of traffic on the environment	X	X	X	No relationship. This Policy is not over and above the Core Strategy in terms of SEA objectives.	-

To reduce contributions to climate change	+	+	++	This Policy is not over and above the Core Strategy in terms of SEA objectives.	-
To reduce vulnerability to climate change	+	+	+	This Policy is not over and above the Core Strategy in terms of SEA objectives.	-
To improve water quality	X	X	X	No relationship. This Policy is not over and above the Core Strategy in terms of SEA objectives.	-
To provide for sustainable sources of water supply	X	X	X	No relationship. This Policy is not over and above the Core Strategy in terms of SEA objectives.	-
To avoid, reduce and manage flood risk	X	X	X	No relationship. This Policy is not over and above the Core Strategy in terms of SEA objectives.	-
To conserve soil resources and quality	X	X	X	No relationship. This Policy is not over and above the Core Strategy in terms of SEA objectives.	-
To minimise the production of waste	++	+	+	This Policy is not over and above the Core Strategy in terms of SEA objectives.	-

To improve health of the population	+	+	+	No relationship. This Policy is not over and above the Core Strategy in terms of SEA objectives.	-
To reduce crime and nuisance	+	+	+	No relationship. This Policy is not over and above the Core Strategy in terms of SEA objectives.	-
To conserve natural and manmade resources	++	+	+	This Policy is not over and above the Core Strategy in terms of SEA objectives.	-
Overall commentary and any cumulative effects	positive imp	•	environment. 1	e Core Strategy in terms of SEA ot his policy ensures development pr	-

#### Policy P12-Dark Skies

SEA Objective	cumulative effects, significance of the effect and magnitude of the effect in terms of the three time periods)			Summary Explanation	Enhancement and mitigation opportunities
	Short term (1 – 5 years)	Medium term (6 – 10	Long term (11 years +)		

		years)			
To maintain and enhance nature conservation (biodiversity, flora and fauna)	+	+	+	This Policy is not over and above the Core Strategy in terms of SEA objectives.	-
To maintain and enhance the quality of landscapes and townscapes	+	+	++	This Policy is not over and above the Core Strategy in terms of SEA objectives.	-
To improve quality of surroundings	+	+	++	This Policy is not over and above the Core Strategy in terms of SEA objectives.	-
To conserve and where appropriate enhance the historic environment and cultural heritage	+	+	+	This Policy is not over and above the Core Strategy in terms of SEA objectives.	-
To improve air quality	+	+	++	This Policy is not over and above the Core Strategy in terms of SEA objectives.	-
To reduce the effect of traffic on the environment	X	X	X	No relationship. This Policy is not over and above the Core Strategy in terms of SEA objectives.	-

To reduce contributions to climate change	+	+	++	This Policy is not over and above the Core Strategy in terms of SEA objectives.	-
To reduce vulnerability to climate change	+	+	+	This Policy is not over and above the Core Strategy in terms of SEA objectives.	-
To improve water quality	X	X	X	No relationship. This Policy is not over and above the Core Strategy in terms of SEA objectives.	-
To provide for sustainable sources of water supply	X	X	X	No relationship. This Policy is not over and above the Core Strategy in terms of SEA objectives.	-
To avoid, reduce and manage flood risk	X	X	X	No relationship. This Policy is not over and above the Core Strategy in terms of SEA objectives.	-
To conserve soil resources and quality	X	X	X	No relationship. This Policy is not over and above the Core Strategy in terms of SEA objectives.	-
To minimise the production of waste	+	+	+	This Policy is not over and above the Core Strategy in terms of SEA objectives.	-

To improve health of the population To reduce crime and	+	+	+	This Policy is not over and above the Core Strategy in terms of SEA objectives. This Policy is not over and	-
	•	•	•	above the Core Strategy in terms of SEA objectives.	
To conserve natural and manmade resources	+	+	+	This Policy is not over and above the Core Strategy in terms of SEA objectives.	-
Overall commentary and any cumulative effects		policy is not ove act towards the		e Core Strategy in terms of SEA o	bjectives and has a

#### Policy P13 - Traffic and Transport

SEA Objective	cumulative of effect and m	nt of effect (con effects, significat nagnitude of the three time perio	nce of the effect in	Summary Explanation	Enhancement and mitigation opportunities
	Short term (1 – 5 years)	Medium term (6 – 10 years)	Long term (11 years +)		

To maintain and enhance nature conservation (biodiversity, flora and fauna)	?	?	?	This Policy is not over and above the Core Strategy in terms of SEA objectives. To assess the environmental impact can be measured on a case by case basis	-
To maintain and enhance the quality of landscapes and townscapes	0	0	+	This Policy is not over and above the Core Strategy in terms of SEA objectives.	-
To improve quality of surroundings	+	+	+	This Policy is not over and above the Core Strategy in terms of SEA objectives.	-
To conserve and where appropriate enhance the historic environment and cultural heritage	0	0	0	This Policy is not over and above the Core Strategy in terms of SEA objectives.	-
To improve air quality	0	0	+	This Policy is not over and above the Core Strategy in terms of SEA objectives.	-
To reduce the effect of traffic on the environment	+	+	+	This Policy is not over and above the Core Strategy in terms of SEA objectives.	-

To reduce contributions to climate change	+	+	+	This Policy is not over and above the Core Strategy in terms of SEA objectives.	-
To reduce vulnerability to climate change	+	+	+	This Policy is not over and above the Core Strategy in terms of SEA objectives.	-
To improve water quality	X	X	X	No relationship. This Policy is not over and above the Core Strategy in terms of SEA objectives.	-
To provide for sustainable sources of water supply	X	X	X	No relationship. This Policy is not over and above the Core Strategy in terms of SEA objectives.	-
To avoid, reduce and manage flood risk	X	X	X	No relationship. This Policy is not over and above the Core Strategy in terms of SEA objectives.	-
To conserve soil resources and quality	X	X	X	No relationship. This Policy is not over and above the Core Strategy in terms of SEA objectives.	-
To minimise the production of waste	0	+	+	This Policy is not over and above the Core Strategy in terms of SEA objectives.	-

To reduce crime and nuisance To conserve natural and manmade	++	+	++	This Policy is not over and above the Core Strategy in terms of SEA objectives. This Policy is not over and above the Core Strategy in	-
overall commentary and any cumulative effects		policy is not ove act towards the		terms of SEA objectives. e Core Strategy in terms of SEA o	objectives and has a

#### Template B4: Assessment of cumulative impacts of the Neighbourhood Development Plan

Parish Council Name: Peterchurch Parish Council

Neighbourhood Development Plan Name: Consultation Draft Peterchurch Neighbourhood Development Plan (September 2015)

Date completed: September 2015

Key:

+ + Move significantl towards		towards	Move : Significantly	ma	Move away arginally	0 Ne	utral	? Uncertain		X No relationship						
SEA Objective Objective / Policy	1. To maintain and enhance nature conservation (biodiversity, flora and fauna)	2. To maintain and enhance the quality of landscapes and townscapes	3. To improve quality of surroundings	4. To conserve and where appropriate enhance the historic environment and culture heritage	5. To improve air quality	6. To reduce the effect of traffic on the environment	7. To reduce contributions to climate change	8. To reduce vulnerability to climate change	9. To improve water quality	10. To provide for sustainable sources of water supply	11. To avoid, reduce and manage flood risk	12. To conserve soil resources and quality	13. To minimise the production	14. To improve health of the population	15. To reduce crime and nuisance	16. To conserve natural and manmade resources
<b>Objective 1</b> : promoting proportionate growth in Peterchurch village.	?	?	?	?	+	+	?	+	?	+	?	+	+	+	x	?
<b>Objective 2:</b> Suitable tenure, type and size of houses	X	X	x	+	x	X	x	x	x	x	X	x	x	+	x	x
<b>Objective 3</b> : enhance Peterchurch as local centre	+	+	+	+	+	+	+	+	x	x	+	x	x	+	+	+
<b>Objective 4:</b> Employment and tourism	?	?	0	+	0	-	-	?	?	0	?	0	0	+	+	x
<b>Objective 5:</b> sustainable development, protecting environmental assets	+	+	+	+	+	+	+	+	+	+	+	+	+	+	+	+

<b>Objective 6:</b> traffic and transport issues.	+	+	+	X	0	+	+	X	X	X	X	X	+	+	+	?
<b>Objective 7</b> Cross boundary issues	+	+	+	+	+	+	+	+	+	+	+	+	+	+	+	+
Policy P1- new housing development in Peterchurch village	+	+	+	+	X	X	X	X	+	+	+	+	+	+	+	x
<b>Policy P1/1 –</b> Land at Hawthrone Rise	+	ο	+	+	Ο	+	+	?	+	+	?	Ο	+	+	+	+
Policy P2-New housing development in the countryside	?	0	0	0	0	0	X	X	?	?	?	+	+	+	+	+
Policy P3-Rural exception housing	X	0	0	0	0	0	X	X	?	?	X	X	X	+	+	+
Policy P4- Ensuring an appropriate range of tenures, types and sizes of houses	?	+	+	0	0	0	X	?	X	X	X	0	0	+	+	+
Policy P5- Peterchurch village centre	0	+	+	?	0	+	X	?	?	X	?	?	0	+	+	+
Policy P6 & P6/1- Peterchurch schools.	+	+	+	X	+	++	+	?	X	+	0	+	X	+	+	X
Policy P7- Promoting local employment and tourism.	+	+	+	0	0	+	0	0	X	X	+	+	+	+	+	+
Policy P8 & P8/1- Old forge industrial area.	0	+	+	?	+	+	0	0	0	X	?	X	+	+	+	+

Policy P9- Landscape	+	+	+	+	0	X	X	+	+	+	+	+	+	+	+	+
Policy P10- Green spaces and infrastructure.	+	+	+	+	+	+	X	X	X	X	+	x	x	+	x	+
Policy P11- Heritage Assets	0	+	+	+	0	X	X	X	X	X	X	X	+	+	+	+
Policy P12- Dark Skies	+	+	+	+	+	X	+	+	X	X	X	X	+	+	+	+
Policy P13- Traffic and Transport	?	0	+	0	0	+	+	+	X	X	X	X	+	+	+	+
Summary of effects of whole plan on each SEA Objective			H The plan     does not go     over and     above the     Core     Strategy,     and     generally     has a     positive     impact upon     this SEA     objective	H The plan     does not go     over and     above the     Core     Strategy,     and     generally     has a     positive     impact upon     this SEA     objective	<b>O</b> The plan does not go over and above the Core Strategy, and generally has a neutral impact upon this SEA objective				<b>X</b> No relationship	<b>X</b> <sub>No</sub> relationship						
Cumulative effects of whole plan (1 + 2 + 3)	and there are contain many	polices which policy safegua	tion Draft Peterc have a neutral ir ards to ensure th	mpact in relation at the effects on	n to the SEA ba	aseline with the al assets can be	Neighbourhood avoided or miti	Plan Polices. F gated against. I	lowever the ma None of the pol	ajority of the Po icies are over a	olicies have be and above thos	en drafted in g	general conform	ity with the Core		
Commentary for significant cumulative effects	There are son	ne queries rega	a positive effect arding the poten on to highlight the	tial effects on cl	imate change	vulnerability and	d flooding basel	ine as a result c	of two proposed	l allocation pol	icies within the	•			uld be included	within the

## Appendix 5

## Peterchurch Neighbourhood Development Plan

## **Options considered**

Option 1
Do nothing
Option 2
Allocate sites for housing
Option 3
Manage future housing using a settlement boundary
Option 4
Allocate sites and identify a settlement boundary.

# Appendix 6

### Consultation date: 9 November - 21 December 2015

# **Consultation title:** SEA Environmental Report Peterchurch Neighbourhood Plan Regulation 16

N.B. This consultation feedback is **only** for comments received on the SEA of the draft Neighbourhood Development Plan (January 2016)

Consultee	Summary of Comments	Re
Natural England	Agree with the conclusion that the Peterchurch NDP will not have a likely significant effect on the River Wye SAC	No
Heritage England	Comments received to policy text but not specifically regarding the HRA	
Environment Agency	Comments received to policy text but not specifically regarding the HRA	
Natural Resources Wales	No comments received	

### Response to Comments

loted

# Appendix 7

### Predict and evaluate the effects of the policies and sites within the Neighbourhood Development Plan

Parish Council Name: Peterchurch Parish Council

Neighbourhood Development Plan Name: Reg 16 Submission Peterchurch Neighbourhood Development Plan (July 2015)

### Date completed: July 2016

**Note:** There have been no amendments to the objectives of the Peterchurch Neighbourhood Plan between draft (Reg14) and Submission (Reg16), therefore table D2 is not required.

# Key:

++ Move	+ Move towards	Move away	- Move away	0 Neutral	? Uncertain	N/A No relationship
significantly	Marginally	significantly	marginally			relationship

towards

# Policy P1-To promote a level of housing growth that is proportionate to the size of Peterchurch village.

Additional criteria regarding environmental value and local distinctiveness. Delete reference to affordable housing

SEA Objective	Assessment of effect (consider cumulative effects, significance of the effect and magnitude of the effect in terms of the three time periods)			Summary Explanation	Enhancement and mitigation opportunities
	Short term (1 – 5 years)	Medium term (6 – 10 years)	Long term (11 years +)		
To maintain and enhance nature conservation (biodiversity, flora and fauna)	+	++	++	This Policy is not over and above the Core Strategy in terms of SEA objectives and would only lead to small scale development in line with the proportional growth within the	-

				Core Strategy. Additional criteria has been added to the policy to ensure that high environmental value is preserved	
To maintain and enhance the quality of landscapes and townscapes	++	++	++	This Policy is not over and above the Core Strategy in terms of SEA objectives and would only lead to small scale development in line with the proportional growth within the Core Strategy. Additional criteria has been added to ensure that local distinctiveness is enhanced	-
To improve quality of surroundings	++	++	++	This Policy is not over and above the Core Strategy in terms of SEA objectives and would only lead to small scale development in line with the proportional growth within the Core Strategy. Additional criteria has been added	-
				to ensure that local distinctiveness is enhanced which will have a positive effect on the quality of the surroundings.	
To conserve and where appropriate enhance the historic environment and cultural heritage	+	+	+	This Policy is not over and above the Core Strategy in terms of SEA objectives and would only lead to small scale development in line with the proportional growth within the	-

				Core Strategy.	
To improve air quality	x	X	x	No relationship.	-
To reduce the effect of traffic on the environment	x	X	x	No relationship.	-
To reduce contributions to climate change	x	X	X	No relationship.	-
To reduce vulnerability to climate change	x	X	x	No relationship.	-
To improve water quality	+	+	+	This Policy is not over and above the Core Strategy in terms of SEA objectives and would only lead to small scale development in line with the proportional growth within the Core Strategy.	-
To provide for sustainable sources of water supply	?	+	+	This Policy is not over and above the Core Strategy in terms of SEA objectives and would only lead to small scale development in line with the proportional growth within the Core Strategy.	-
To avoid, reduce and manage flood risk	+	+	+	This Policy is not over and above the Core Strategy in terms of SEA objectives and would only lead to small scale development in line with the proportional growth within the Core Strategy.	-

To conserve soil resources and quality	++	+	+	This Policy is not over and above the Core Strategy in terms of SEA objectives and would only lead to small scale development in line with the proportional growth within the Core Strategy.	-
To minimise the production of waste	+	+	+	This Policy is not over and above the Core Strategy in terms of SEA objectives and would only lead to small scale development in line with the proportional growth within the Core Strategy.	-
To improve health of the population	++	+	+	This Policy is not over and above the Core Strategy in terms of SEA objectives and would only lead to small scale development in line with the proportional growth within the Core Strategy.	-
To reduce crime and nuisance	+	+	+	This Policy is not over and above the Core Strategy in terms of SEA objectives and would only lead to small scale development in line with the proportional growth within the Core Strategy.	-
To conserve natural and manmade resources	+	+	+	This Policy is not over and above the Core Strategy in terms of SEA objectives and would only lead to small scale development in line with the proportional growth within the Core Strategy	-

Overall commentary	As this policy relates to small scale development it may have a minimal impact on air quality and may produce
and any cumulative	a small increase of traffic within the village. However this policy has included safeguards against any significant
effects	impact towards the surrounding built and natural environment. Additional policy safeguard have been included
	regarding local distinctiveness and environmental value.

# Policy P3- Rural exception housing

# Additional criteria requiring sites to be in walking distance of the village

SEA Objective	Assessment of effect (consider cumulative effects, significance of the effect and magnitude of the effect in terms of the three time periods)			Summary Explanation	Enhancement and mitigation opportunities
	Short term (1 – 5 years)	Medium term (6 – 10 years)	Long term (11 years +)	-	
To maintain and enhance nature conservation (biodiversity, flora and fauna)	x	x	x	No relationship. This Policy is not over and above the Core Strategy in terms of SEA objectives.	-
To maintain and enhance the quality of landscapes and townscapes	+	0	0	This Policy is not over and above the Core Strategy in terms of SEA objectives and would only lead to small scale development in line with Policy H2 within the Core Strategy.	-
To improve quality of	+	0	0	This Policy is not over and above the Core Strategy in terms of SEA	-

surroundings				objectives and would only lead to small scale development in line with Policy H2 within the Core Strategy.	
To conserve and where	0	0	0	This Policy is not over and above	-
appropriate enhance the	0	0	0	the Core Strategy in terms of SEA	
historic environment and				objectives and would only lead to	
cultural heritage				small scale development in line with	
				Policy H2 within the Core Strategy.	
To improve air quality	0	+	+	This Policy is not over and above	-
				the Core Strategy in terms of SEA	
				objectives and would only lead to	
				small scale development in line with Policy H2 within the Core Strategy.	
				Policy Hz within the Core Strategy.	
				Additional promotion of active travel	
				has been included within the policy	
To reduce the effect of	0	+	+	This Policy is not over and above	-
traffic on the environment				the Core Strategy in terms of SEA	
				objectives and would only lead to	
				small scale development in line with	
				Policy H2 within the Core Strategy.	
				Additional promotion of active travel	
				has been included within the policy	
To reduce contributions to	X	X	X	No relationship. This Policy is not	-
climate change				over and above the Core Strategy	
				in terms of SEA objectives.	
To reduce vulnerability to	X	x	X	No relationship. This Policy is not	-
climate change				over and above the Core Strategy	

				in terms of SEA objectives.	
To improve water quality	?	+	+	This Policy is not over and above the Core Strategy in terms of SEA objectives and would only lead to small scale development in line with Policy H2 within the Core Strategy. This can be measured on a case by case basis.	-
To provide for sustainable sources of water supply	?	+	+	This Policy is not over and above the Core Strategy in terms of SEA objectives and would only lead to small scale development in line with Policy H2 within the Core Strategy. This can be measured on a case by case basis.	-
To avoid, reduce and manage flood risk	x	X	x	No relationship. This Policy is not over and above the Core Strategy in terms of SEA objectives.	-
To conserve soil resources and quality	x	x	x	No relationship. This Policy is not over and above the Core Strategy in terms of SEA objectives.	-
To minimise the production of waste	x	X	X	No relationship. This Policy is not over and above the Core Strategy in terms of SEA objectives.	-
To improve health of the population	+	+	+	This Policy is not over and above the Core Strategy in terms of SEA objectives and would only lead to small scale development in line with Policy H2 within the Core Strategy.	-

				This can be measured on a case by case basis.	
To reduce crime and nuisance	+	+	+	This Policy is not over and above the Core Strategy in terms of SEA objectives and would only lead to small scale development in line with Policy H2 within the Core Strategy. This can be measured on a case by case basis.	-
To conserve natural and manmade resources	+	+	+	This Policy is not over and above the Core Strategy in terms of SEA objectives and would only lead to small scale development in line with Policy H2 within the Core Strategy. This can be measured on a case by case basis.	-
Overall commentary and any cumulative effects	In terms of water quality and supply to understand their environmental impact will be measured on a case by case basis. Additional policy criteria has been added to the policy to encourage active travel which will reduce the need to travel by private car for short journeys and have a positive impact on air quality.				

### P5- Peterchurch village centre

# Additional criteria regarding viability of the facility and encouragement of active travel

SEA Objective	Assessment of effect (consider cumulative effects, significance of the effect and magnitude of the effect in terms of the three time periods)			Summary Explanation	Enhancement and mitigation opportunities
	Short term (1 – 5 years)	Medium term (6 – 10 years)	Long term (11 years +)		
To maintain and enhance nature conservation (biodiversity, flora and fauna)	0	0	0	This Policy is not over and above the Core Strategy in terms of SEA objectives.	-
To maintain and enhance the quality of landscapes and townscapes	+	+	+	This Policy is not over and above the Core Strategy in terms of SEA objectives.	-
To improve quality of surroundings	+	+	++	This Policy is not over and above the Core Strategy in terms of SEA objectives.	-
To conserve and where appropriate enhance the historic environment and cultural heritage	?	?	?	This Policy is not over and above the Core Strategy in terms of SEA objectives. This can be measured on a case by case basis.	-
To improve air quality	+	+	+	This Policy is not over and above the Core Strategy in terms of SEA objectives. Active travel criteria has	-

				been added to the policy to help encourage people to use facilities without the use of a private car for short journeys.	
To reduce the effect of traffic on the environment	+	+	+	This Policy is not over and above the Core Strategy in terms of SEA objectives. Active travel criteria has been added to the policy to help encourage people to use facilities without the use of a private car for short journeys.	-
To reduce contributions to climate change	x	x	x	No relationship. This Policy is not over and above the Core Strategy in terms of SEA objectives.	-
To reduce vulnerability to climate change	?	?	?	This Policy is not over and above the Core Strategy in terms of SEA objectives. This can be measured on a case by case basis.	-
To improve water quality	?	+	+	This Policy is not over and above the Core Strategy in terms of SEA objectives. This can be measured on a case by case basis.	-
To provide for sustainable sources of water supply	X	x	X	No relationship. This Policy is not over and above the Core Strategy in terms of SEA objectives.	-
To avoid, reduce and manage flood risk	?	?	?	This Policy is not over and above the Core Strategy in terms of SEA objectives. This can be measured	-

				on a case by case basis.		
To conserve soil resources and quality	?	?	?	This Policy is not over and above the Core Strategy in terms of SEA objectives. This can be measured on a case by case basis.	-	
To minimise the production of waste	0	0	0	This Policy is not over and above the Core Strategy in terms of SEA objectives.	-	
To improve health of the population	+	+	+	This Policy is not over and above the Core Strategy in terms of SEA objectives.	-	
To reduce crime and nuisance	+	++	++	This Policy is not over and above the Core Strategy in terms of SEA objectives.	-	
To conserve natural and manmade resources	+	+	+	This Policy is not over and above the Core Strategy in terms of SEA objectives.	-	
Overall commentary and any cumulative effects	Overall this policy is not over and above the Core Strategy; however cumulative impact to some SEA objectives such as water quality and soil conservation will be tested on a case by case basis. The encouragement of use of permeable surfaces will help to reduce risk of flooding. The encouragement of active travel has been added to the policy to help reduce the need to travel by private car on short journeys, this will also help to contribute to an improvement in air quality.					

P6 and P6/1 -Peterchurch schools.

# Additional criteria referencing flooding sequential test

SEA Objective	Assessment of effect (consider cumulative effects, significance of the effect and magnitude of the effect in terms of the three time periods)			Summary Explanation	Enhancement and mitigation opportunities
	Short term (1 – 5 years)	Medium term (6 – 10 years)	Long term (11 years +)		
To maintain and enhance nature conservation (biodiversity, flora and fauna)	+	+	+	This Policy is not over and above the Core Strategy in terms of SEA objectives.	-
To maintain and enhance the quality of landscapes and townscapes	++	+	+	This Policy is not over and above the Core Strategy in terms of SEA objectives.	-
To improve quality of surroundings	++	+	+	This Policy is not over and above the Core Strategy in terms of SEA objectives.	-
To conserve and where appropriate enhance the historic environment and cultural heritage	x	x	x	No relationship. This Policy is not over and above the Core Strategy in terms of SEA objectives.	-
To improve air quality	+	+	++	This Policy is not over and above the Core Strategy in terms of SEA	-

				objectives.	
To reduce the effect of traffic on the environment	++	++	++	This Policy is not over and above the Core Strategy in terms of SEA objectives.	-
To reduce contributions to climate change	+	+	+	This Policy is not over and above the Core Strategy in terms of SEA objectives.	-
To reduce vulnerability to climate change	?	+	+	The proposal for additional car parking is within the River Dore flood plain, this could have an effect on the ability to adapt to climate change. Additional policy criteria has been added to require the necessary sequential tests are undertaken.	Appropriate mitigation measures will reduce the effects of the proposal within the flood plain and potential improve the flash flooding occurrences in this locations over time. Additional policy criteria has been added to require the necessary sequential tests are undertaken.
To improve water quality	x	X	x	No relationship. This Policy is not over and above the Core Strategy in terms of SEA objectives.	-
To provide for sustainable sources of water supply	+	+	+	This Policy is not over and above the Core Strategy in terms of SEA objectives.	-
To avoid, reduce and	?	+	+	The proposal for additional car parking is within the River Dore	Appropriate mitigation measures will reduce

manage flood risk				flood plain, this could have an effect on the ability to adapt to climate change. Additional policy criteria has been added to require the necessary sequential tests are undertaken.	the effects of the proposal within the flood plain and potential improve the flash flooding occurrences in this locations over time. Additional policy criteria has been added to require the necessary sequential tests are undertaken.
To conserve soil resources and quality	+	+	+	This Policy is not over and above the Core Strategy in terms of SEA objectives.	-
To minimise the production of waste	X	X	x	No relationship. This Policy is not over and above the Core Strategy in terms of SEA objectives.	-
To improve health of the population	++	+	+	This Policy is not over and above the Core Strategy in terms of SEA objectives.	-
To reduce crime and nuisance	+	+	+	This Policy is not over and above the Core Strategy in terms of SEA objectives.	-
To conserve natural and manmade resources	X	x	x	No relationship. This Policy is not over and above the Core Strategy in terms of SEA objectives.	-
Overall commentary and any cumulative				D pre Strategy, it is likely to have a positiv small impact on public health, traffic re	

effects	The main concern is regarding the provision of appropriate mitigation measures to reduce and not increase the
	risks of flooding associated with the River Dore. Additional criteria has been added to the policy to ensure that
	the necessary sequential and exception tests have been undertaken prior to the development taking place.

### Policy P7-Promoting local employment and tourism.

# Additional criteria referencing environmental value and residential amenity

SEA ObjectiveAssessment of effect effects, significance of t magnitude of the effect time periods)Short term (1 - 5Medium Medium		ficance of the effe the effect in term Medium term	ct and	Summary Explanation	Enhancement and mitigation opportunities
To maintain and enhance nature conservation (biodiversity, flora and fauna)	years) +	(6 – 10 years) ++	++	This Policy is not over and above the Core Strategy in terms of SEA objectives.	-
To maintain and enhance	++	++	++	to ensure that regard is had to environmental value.	-
the quality of landscapes and townscapes				the Core Strategy in terms of SEA objectives. Additional criteria has been added to ensure that impact on residential amenity is taken into account.	

To improve quality of surroundings	++	++	++	This Policy is not over and above the Core Strategy in terms of SEA objectives. Additional criteria has been added to ensure that impact on residential amenity is taken into account.	-
To conserve and where appropriate enhance the historic environment and cultural heritage	0	0	0	This Policy is not over and above the Core Strategy in terms of SEA objectives.	-
To improve air quality	0	+	+	This Policy is not over and above the Core Strategy in terms of SEA objectives.	-
To reduce the effect of traffic on the environment	+	+	+	This Policy is not over and above the Core Strategy in terms of SEA objectives.	-
To reduce contributions to climate change	0	0	0	This Policy is not over and above the Core Strategy in terms of SEA objectives.	-
To reduce vulnerability to climate change	0	0	0	This Policy is not over and above the Core Strategy in terms of SEA objectives.	-
To improve water quality	X	X	x	No relationship. This Policy is not over and above the Core Strategy in terms of SEA objectives.	-
To provide for sustainable	X	x	X	No relationship. This Policy is not over and above the Core Strategy	-

sources of water supply				in terms of SEA objectives.		
To avoid, reduce and manage flood risk	+	+	+	This Policy is not over and above the Core Strategy in terms of SEA objectives.	-	
To conserve soil resources and quality	+	+	+	This Policy is not over and above the Core Strategy in terms of SEA objectives.	-	
To minimise the production of waste	++	+	+	This Policy is not over and above the Core Strategy in terms of SEA objectives.	-	
To improve health of the population	++	+	+	This Policy is not over and above the Core Strategy in terms of SEA objectives.	-	
To reduce crime and nuisance	+	+	++	This Policy is not over and above the Core Strategy in terms of SEA objectives.	-	
To conserve natural and manmade resources	+	+	+	This Policy is not over and above the Core Strategy in terms of SEA objectives.	-	
Overall commentary and any cumulative effects	Overall this policy encourages sustainable development in line with policy RA5 and encourages development to be in keeping with village's character. Additional policy criteria has been added to ensure that environmental quality and residential amenity has been taken into account in proposals. This will have an additional positive effect on the surroundings and townscape. Enhancement and introduction of new cycle paths, footpaths and greenways will have an overall positive impact on the surrounding environment. This may also have a beneficial impact on local nature, wildlife and biodiversity.					

Policy P8 and P8/1 -Old forge industrial area.

Additional criteria referencing flooding sequential test

SEA Objective	Assessment of effect (consider cumulative effects, significance of the effect and magnitude of the effect in terms of the three time periods)			Summary Explanation	Enhancement and mitigation opportunities
	Short term (1 – 5 years)	Medium term (6 – 10 years)	Long term (11 years +)	_	
To maintain and enhance nature conservation (biodiversity, flora and fauna)	0	0	+	This Policy is not over and above the Core Strategy in terms of SEA objectives.	-
To maintain and enhance the quality of landscapes and townscapes	+	+	+	This Policy is not over and above the Core Strategy in terms of SEA objectives.	-
To improve quality of surroundings	+	+	+	This Policy is not over and above the Core Strategy in terms of SEA objectives.	-
To conserve and where appropriate enhance the historic environment and cultural heritage	x	x	x	No relationship. This Policy is not over and above the Core Strategy in terms of SEA objectives.	-

To improve air quality	+	+	0	This Policy is not over and above the Core Strategy in terms of SEA objectives.	-
To reduce the effect of traffic on the environment	+	0	0	This Policy is not over and above the Core Strategy in terms of SEA objectives.	-
To reduce contributions to climate change	0	0	0	This Policy is not over and above the Core Strategy in terms of SEA objectives.	-
To reduce vulnerability to climate change	0	++	++	This Policy is not over and above the Core Strategy in terms of SEA objectives.	-
To improve water quality	0	+	+	This Policy is not over and above the Core Strategy in terms of SEA objectives.	-
To provide for sustainable sources of water supply	X	x	X	No relationship. This Policy is not over and above the Core Strategy in terms of SEA objectives.	-
To avoid, reduce and manage flood risk	+	+	+	This Policy is proposes an extension to the existing employment area within the flood zone 3 of the River Dore. Further investigation is required and consultation with the Environment Agency regarding the appropriate mitigation measures required.	Flood risk assessment will be required and more detail should be included within the policy explanation with regards to the appropriate mitigation measures. Additional policy criteria has been included

					requiring a sequential and exceptions test to have been undertaken prior to the development being supported.	
To conserve soil resources and quality	X	x	x	No relationship. This Policy is not over and above the Core Strategy in terms of SEA objectives.	-	
To minimise the production of waste	0	+	+	This Policy is not over and above the Core Strategy in terms of SEA objectives. Re use of existing buildings will help to minimise waste production.	-	
To improve health of the population	+	+	+	This Policy is not over and above the Core Strategy in terms of SEA objectives.	-	
To reduce crime and nuisance	++	+	+	This Policy is not over and above the Core Strategy in terms of SEA objectives.	-	
To conserve natural and manmade resources	0	+	+	This Policy is not over and above the Core Strategy in terms of SEA objectives.	-	
Overall commentary and any cumulative effects	Overall this policy is not over and above the Core Strategy in terms of SEA objectives and will have a positive cumulative effect. Further flood risk assessment work maybe required in order to ensure that the proposal does not lead to additional flood risk. Additional criteria has been added to ensure that sequential and exception test are undertaken when required.					

# Policy P9-Landscape.

Minor amendment to delete criteria which was not planning policy

SEA Objective	Assessment of effect (consider cumulative effects, significance of the effect and magnitude of the effect in terms of the three time periods)			Summary Explanation	Enhancement and mitigation opportunities
	Short term (1 – 5 years)	Medium term (6 – 10 years)	Long term (11 years +)		
To maintain and enhance nature conservation (biodiversity, flora and fauna)	+	+	++	This Policy is not over and above the Core Strategy in terms of SEA objectives.	-
To maintain and enhance the quality of landscapes and townscapes	+	+	++	This Policy is not over and above the Core Strategy in terms of SEA objectives.	-
To improve quality of surroundings	+	+	++	This Policy is not over and above the Core Strategy in terms of SEA objectives.	-
To conserve and where appropriate enhance the historic environment and cultural heritage	+	++	++	This Policy is not over and above the Core Strategy in terms of SEA objectives.	-

To improve air quality	0	0	+	No relationship. This Policy is not over and above the Core Strategy in terms of SEA objectives.	-
To reduce the effect of traffic on the environment	X	x	x	No relationship. This Policy is not over and above the Core Strategy in terms of SEA objectives.	-
To reduce contributions to climate change	X	x	X	No relationship. This Policy is not over and above the Core Strategy in terms of SEA objectives.	-
To reduce vulnerability to climate change	+	+	+	This Policy is not over and above the Core Strategy in terms of SEA objectives. This can be measured on a case by case basis	-
To improve water quality	+	+	+	This Policy is not over and above the Core Strategy in terms of SEA objectives. This can be measured on a case by case basis	-
To provide for sustainable sources of water supply	+	+	+	This Policy is not over and above the Core Strategy in terms of SEA objectives. This can be measured on a case by case basis	-
To avoid, reduce and manage flood risk	+	+	+	This Policy is not over and above the Core Strategy in terms of SEA objectives. This can be measured on a case by case basis.	-
To conserve soil resources and quality	+	+	+	This Policy is not over and above the Core Strategy in terms of SEA objectives. To assess the	-

				environmental impact can be measured on a case by case basis			
To minimise the production of waste	?	+	+	This Policy is not over and above the Core Strategy in terms of SEA objectives. To assess the environmental impact it can be measured on a case by case basis	-		
To improve health of the population	+	+	+	This Policy is not over and above the Core Strategy in terms of SEA objectives. To assess the environmental impact can be measured on a case by case basis	-		
To reduce crime and nuisance	+	+	+	This Policy is not over and above the Core Strategy in terms of SEA objectives.	-		
To conserve natural and manmade resources	+	+	+	This Policy is not over and above the Core Strategy in terms of SEA objectives.	-		
Overall commentary and any cumulative effects	positive effect townscape ch The amendm	Overall this policy is not over and above the Core Strategy in terms of SEA objectives and is likely to have a positive effect on the surrounding environment. This policy will help to safeguard Peterchurch's landscape and townscape character as well as enhancing it.           The amendment deleted reference to traditional farming methods which is not a planning policy issue and therefore does not affect the SEA outcome.					

# Policy P10/1 - Green spaces and infrastructure. – Land off Bazeley Lane

# Additional criteria to encourage active travel

SEA Objective	Assessment of effect (consider cumulative effects, significance of the effect and magnitude of the effect in terms of the three time periods)			Summary Explanation	Enhancement and mitigation opportunities
	Short term (1 – 5 years)	Medium term (6 – 10 years)	Long term (11 years +)		
To maintain and enhance nature conservation (biodiversity, flora and fauna)	+	++	++	This Policy is not over and above the Core Strategy in terms of SEA objectives.	-
To maintain and enhance the quality of landscapes and townscapes	+	+	++	This Policy is not over and above the Core Strategy in terms of SEA objectives.	-
To improve quality of surroundings	+	+	++	This Policy is not over and above the Core Strategy in terms of SEA objectives.	-
To conserve and where appropriate enhance the historic environment and cultural heritage	+	+	+	This Policy is not over and above the Core Strategy in terms of SEA objectives.	-
To improve air quality	+	+	++	This Policy is not over and above the Core Strategy in terms of SEA	-

				objectives.	
To reduce the effect of traffic on the environment	+	+	+	This Policy is not over and above the Core Strategy in terms of SEA objectives. Additional criteria has been added to encourage more active travel and reduce the use of the private car for shorter journeys.	-
To reduce contributions to climate change	X	x	X	No relationship. This Policy is not over and above the Core Strategy in terms of SEA objectives.	-
To reduce vulnerability to climate change	X	x	X	No relationship. This Policy is not over and above the Core Strategy in terms of SEA objectives.	-
To improve water quality	X	x	X	No relationship. This Policy is not over and above the Core Strategy in terms of SEA objectives.	-
To provide for sustainable sources of water supply	X	x	X	No relationship. This Policy is not over and above the Core Strategy in terms of SEA objectives.	-
To avoid, reduce and manage flood risk	+	+	+	This Policy is not over and above the Core Strategy in terms of SEA objectives.	-
To conserve soil resources and quality	X	X	X	No relationship. This Policy is not over and above the Core Strategy in terms of SEA objectives.	-

To minimise the production of waste	X	X	X	No relationship. This Policy is not over and above the Core Strategy in terms of SEA objectives.	-		
To improve health of the population	+	+	+	This Policy is not over and above the Core Strategy in terms of SEA objectives.	-		
To reduce crime and nuisance	X	x	X	No relationship. This Policy is not over and above the Core Strategy in terms of SEA objectives.	-		
To conserve natural and manmade resources	+	+	+	This Policy is not over and above the Core Strategy in terms of SEA objectives.	-		
Overall commentary and any cumulative effects	safeguard gr	Dverall this policy is not over and above the Core Strategy in terms of SEA objectives. This policy will help safeguard green space and existing infrastructure against inappropriate development. The policy criteria has been amended to include reference to active travel to access the development thus reducing the use of the private car and its impacts on traffic in the area.					

# P10/2 – Local Green Space (Peterchurch)

# New designation

SEA Objective	Assessment of effect (consider cumulative effects, significance of the effect and magnitude of the effect in terms of the three time periods)			Summary Explanation	Enhancement and mitigation opportunities
	Short term (1 – 5 years)	Medium term (6 – 10 years)	Long term (11 years +)		

To maintain and enhance nature conservation (biodiversity, flora and fauna)	+	+	+	This Policy is not over and above the Core Strategy in terms of SEA objectives.	-
To maintain and enhance the quality of landscapes and townscapes	++	++	++	This Policy is not over and above the Core Strategy in terms of SEA objectives.	-
To improve quality of surroundings	++	++	++	This Policy is not over and above the Core Strategy in terms of SEA objectives.	-
To conserve and where appropriate enhance the historic environment and cultural heritage	x	x	x	This Policy is not over and above the Core Strategy in terms of SEA objectives.	-
To improve air quality	+	+	+	This Policy is not over and above the Core Strategy in terms of SEA objectives.	-
To reduce the effect of traffic on the environment	X	x	x	This Policy is not over and above the Core Strategy in terms of SEA objectives.	-
To reduce contributions to climate change	x	x	x	No relationship. This Policy is not over and above the Core Strategy in terms of SEA objectives.	-
To reduce vulnerability to climate change	+	+	+	No relationship. This Policy is not over and above the Core Strategy in terms of SEA objectives.	-

To improve water quality	x	X	x	No relationship. This Policy is not over and above the Core Strategy in terms of SEA objectives.	-
To provide for sustainable sources of water supply	x	x	X	No relationship. This Policy is not over and above the Core Strategy in terms of SEA objectives.	-
To avoid, reduce and manage flood risk	+	+	+	This Policy is not over and above the Core Strategy in terms of SEA objectives.	-
To conserve soil resources and quality	+	+	+	No relationship. This Policy is not over and above the Core Strategy in terms of SEA objectives.	-
To minimise the production of waste	x	x	X	No relationship. This Policy is not over and above the Core Strategy in terms of SEA objectives.	-
To improve health of the population	+	+	+	This Policy is not over and above the Core Strategy in terms of SEA objectives.	-
To reduce crime and nuisance	x	x	X	No relationship. This Policy is not over and above the Core Strategy in terms of SEA objectives.	-
To conserve natural and manmade resources	+	+	+	This Policy is not over and above the Core Strategy in terms of SEA objectives.	-
Overall commentary and any cumulative	-	l policy is not over a cal green space	nd above the Co	l ore Strategy in terms of SEA objective:	s. This policy will help

<b>66</b> 4	
ottorte	
Checks	

# P10/3 – Local Green Space (Hinton)

SEA Objective	Assessment of effect (consider cumulative effects, significance of the effect and magnitude of the effect in terms of the three time periods)			Summary Explanation	Enhancement and mitigation opportunities
	Short term (1 – 5 years)	Medium term (6 – 10 years)	Long term (11 years +)		
To maintain and enhance nature conservation (biodiversity, flora and fauna)	+	+	+	This Policy is not over and above the Core Strategy in terms of SEA objectives.	-
To maintain and enhance the quality of landscapes and townscapes	++	++	++	This Policy is not over and above the Core Strategy in terms of SEA objectives.	-
To improve quality of surroundings	++	++	++	This Policy is not over and above the Core Strategy in terms of SEA objectives.	-
To conserve and where appropriate enhance the historic environment and cultural heritage	x	X	X	This Policy is not over and above the Core Strategy in terms of SEA objectives.	-
To improve air quality	+	+	+	This Policy is not over and above the Core Strategy in terms of SEA	-

				objectives.	
To reduce the effect of traffic on the environment	x	x	x	This Policy is not over and above the Core Strategy in terms of SEA objectives.	-
To reduce contributions to climate change	x	x	x	No relationship. This Policy is not over and above the Core Strategy in terms of SEA objectives.	-
To reduce vulnerability to climate change	+	+	+	No relationship. This Policy is not over and above the Core Strategy in terms of SEA objectives.	-
To improve water quality	x	x	x	No relationship. This Policy is not over and above the Core Strategy in terms of SEA objectives.	-
To provide for sustainable sources of water supply	x	x	x	No relationship. This Policy is not over and above the Core Strategy in terms of SEA objectives.	-
To avoid, reduce and manage flood risk	+	+	+	This Policy is not over and above the Core Strategy in terms of SEA objectives.	-
To conserve soil resources and quality	+	+	+	No relationship. This Policy is not over and above the Core Strategy in terms of SEA objectives.	-
To minimise the production of waste	x	x	x	No relationship. This Policy is not over and above the Core Strategy in terms of SEA objectives.	-
To improve health of the	+	+	+	This Policy is not over and above	-

population				the Core Strategy in terms of SEA objectives.	
To reduce crime and nuisance	x	x	x	No relationship. This Policy is not over and above the Core Strategy in terms of SEA objectives.	-
To conserve natural and manmade resources	+	+	+	This Policy is not over and above the Core Strategy in terms of SEA objectives.	-
Overall commentary and any cumulative effects	Overall this policy is not over and above the Core Strategy in terms of SEA objectives. This policy will help safeguard local green space.				

# P11- Heritage Assets

# Identification of non-designated heritage assets

SEA Objective	Assessment of effect (consider cumulative effects, significance of the effect and magnitude of the effect in terms of the three time periods)			Summary Explanation	Enhancement and mitigation opportunities
	Short term (1 – 5 years)	Medium term (6 – 10 years)	Long term (11 years +)		

To maintain and enhance nature conservation (biodiversity, flora and fauna)	+	+	+	This Policy is not over and above the Core Strategy in terms of SEA objectives.	-
To maintain and enhance the quality of landscapes and townscapes	+	++	++	This Policy is not over and above the Core Strategy in terms of SEA objectives.	-
To improve quality of surroundings	+	+	++	This Policy is not over and above the Core Strategy in terms of SEA objectives.	-
To conserve and where appropriate enhance the historic environment and cultural heritage	+	++	++	This Policy is not over and above the Core Strategy in terms of SEA objectives.	-
To improve air quality	0	0	+	This Policy is not over and above the Core Strategy in terms of SEA objectives.	-
To reduce the effect of traffic on the environment	X	X	X	No relationship. This Policy is not over and above the Core Strategy in terms of SEA objectives.	-
To reduce contributions to climate change	+	+	++	This Policy is not over and above the Core Strategy in terms of SEA objectives.	-
To reduce vulnerability to climate change	+	+	+	This Policy is not over and above the Core Strategy in terms of SEA objectives.	-

To improve water quality	X	X	X	No relationship. This Policy is not over and above the Core Strategy in terms of SEA objectives.	-
To provide for sustainable sources of water supply	X	x	X	No relationship. This Policy is not over and above the Core Strategy in terms of SEA objectives.	-
To avoid, reduce and manage flood risk	x	x	x	No relationship. This Policy is not over and above the Core Strategy in terms of SEA objectives.	-
To conserve soil resources and quality	X	x	x	No relationship. This Policy is not over and above the Core Strategy in terms of SEA objectives.	-
To minimise the production of waste	++	+	+	This Policy is not over and above the Core Strategy in terms of SEA objectives.	-
To improve health of the population	+	+	+	No relationship. This Policy is not over and above the Core Strategy in terms of SEA objectives.	-
To reduce crime and nuisance	+	+	+	No relationship. This Policy is not over and above the Core Strategy in terms of SEA objectives.	-
To conserve natural and manmade resources	++	+	+	This Policy is not over and above the Core Strategy in terms of SEA objectives.	-
Overall commentary and any cumulative		•		ore Strategy in terms of SEA objectives nsures development proposals are in k	•

effects	historical context. List of heritage assets has been added to the policy.

### Appendix 8

#### Consultation date: 5 October to 16 November 2016

Consultation title: Peterchurch Neighbourhood Plan Regulation 16

N.B. This consultation feedback is **only** for comments received on the SEA of the draft Neighbourhood Development Plan

Consultee	Summary of Comments	Res
Natural England	Comments received to the NDP but no specific comments to the SEA	No
English Heritage /	No comments received	
Heritage England		
Environment	No comments received	
Agency		
Natural Resources	No comments received	
Wales		

### Response to Comments

Noted

### Appendix 9

### Appendix 9 – Modifications following the Peterchurch NDP examination

Policy	Modification recommended	Justification
Modification 1	Inset a glossary of main technical terms	In the instead of clarity and understanding
Glossary Modification 2	Delete the proposals map on page 24	To remove
woull cation 2	Delete the proposals map on page 24	inconsistency
Proposal maps	Incorporate the amended village policies maps	moonolotonoy
	as appendices to the plan. The separate sheets	
	depicting various designations and Local green	
	Space policies map should also be incorporated	
	as appendices.	
Modification 3	Reword the section 'How long will it take to	To update the text to
	prepare the Neighbourhood Plan' as appropriate	past tense
	in the past tense	
Modification 4	Amend the first sentence in 4.8 as follows;	For clarification
Dara 4.0	(Thomsfore a loss inclusion for the Determination)	
Para 4.8	'Therefore a key issue for the Peterchurch Neighbourhood Plan is to identify how the village	
	can meet, at least, the minimum target of 54	
	dwellings'	
		<b>T</b>
Modification 5	Amend the settlement boundary to include the appeal site and the properties and their	To ensure a consistently drawn
Settlement	curtilages at Dorefield House, the Old Rectory	settlement boundary
boundary	and Crossways House.	and reflect of a recent
		appeal decision.
	The recommended boundary is drawn on the attached appendix 1 as a red line	
Modification 6	Delete Policy P1 as written and insert the	To ensure the plan
	following text;	reflects the recent
Policy P1	'New housing will be allowed within the	planning permission
	settlement boundary shown in the Peterchurch	
	Village Policies Map in Appendix 1.	
	The site a Hawthorne Rise is allocated for	
	residential and associated recreation space as	
	identified in the Policies Maps.'	
Modification 7	Amend the background /justification supporting	To provide clarification
Dealansural	text as follows:	with regards to the
Background to Policy P1	Delete para 2 and 3 (including the table)	settlement boundary and Policy RA2 and
		RA3
	'The minimum growth target for the village is 54	
	dwellings as explained above on page 11, which	To avoid repetition
	explains the Herefordshire Core Strategy policy regarding rural housing and how this applies to	
	Peterchurch.	
	It is considered that with the allocated site and	
	scope for development within the settlement	

		1
	boundary there is a reasonable prospect that this figure will be met and possible exceeded. Planning policies in the NPPF encourage brownfield development wherever possible and this Plan wishes to underline this objective. This policy establishes that the principle of housing development is acceptable in the settlement boundary. All development will, however, need to comply with policies in this Plan, the Core Strategy and any relevant policies regarding the detail. In particular, there is a need to ensure development does not result in the loss of viable community facilities and sites providing sustainable employment opportunities in accordance with plan policies P5 and P7. It is important that schemes are designed to enhance the character and local distinctiveness of the area and do not create flooding issues.'	
Modification 8	Delete the Policy P2 and the title 'Background	To avoid duplication
Policy P2	/Justification'	and to add clarity To ensure supporting
	Retain the first paragraph in the Background ./Justification section as part of the background to Policy 1	content is within the background and not the policy
	Delete the last paragraph on page 23 and replace with the following:	
	'The Core Strategy allows scope for development outside the settlement boundaries under the terms of the following policies:	
	RA3 Herefordshire's Countryside –allows residential development exceptionally where it meets criteria including meeting an agricultural /forestry need (subject to policy RA4), it is necessary to serve a rural enterprise, replacement dwelling, sustainable re-use of a building (subject to RA5), rural exception affordable housing to serve local needs (subject to Policy H2), development which is of exceptional quality and innovative design and development that provides for the needs of gypsies and travellers'	
Modification 9 Policy P3	Delete title 'Policy P3 Rural Exception Housing' and replace with the title 'Rural Exception Housing'	To remove repeat policy with the Core Strategy
	Delete the policy text and the title 'Background/Justification, retain the remainder.	
Modification 10 Policy P4	In the first paragraph of the policy delete the word 'All'. Insert at the end of the first sentence 'in accordance with the latest local housing needs survey.'	To ensure reference to required survey To ensure consistency within the policy

	Delete second paragraph of the policy Insert in Background/Justification as the last sentence: 'The latest Local Housing Market Assessment will provide evidence of the need for an appropriate mix and range of housing types and sizes'	
Modification 11 Policy P5	Amend the title of the policy to 'Development relating to Social and Community Facilities' Amend criteria a as follows: 'The loss of social and community facilities to other uses will not be supported) include the remainder of the wording in criteria a In criteria b add the following as an extra criteria ; 'iv. New development should be within the settlement boundary, conform to Core Strategy policy E5 Town Centres and does not have a significant adverse effect on the vitality and viability of other centres' In point ii of criteria b. reword as follows: 'Their design enhances the character of the immediate surroundings and is sympathetic to the locally distinctive nature of traditional design in the village' In criteria c add the following sentence 'Any development should conform to the criteria in b above In Background/justification Add a new first para 'This policy is aimed at facilities such as shops, the pub, post office and other community facilities' Add a new second sentence to the existing paragraph. 'The Core Strategy policy E5 Town centres establishes a hierarchy of town centres to ensue these types of uses are of an appropriate scale and function to the area that they serve. Development in the village has to respect this policy'	To ensure title is relevant. To ensure conformity with Policy SC1 To ensure cross reference with Policy E5 and the retail hierarchy To ensure consistency
Modification 12 Policy P7	Alter title to 'Promoting Local Employment and Tourism' Delete the policy wording and the title 'Background/Justification'	Policy does not add to that of RA6

	Retain the existing paragraph in the Background/Justification' section and amend as follows; 'At the end of the second sentence delete 'Policy P7' and insert 'Core Strategy policies RA6 Rural economy and E5 Town Centres' Add an extra paragraphs, as follow; 'The parish council is keen to support new foot/cycle paths, bridleways and enhancements to the Herefordshire trail. In addition, proposals to create a shared footpath, cycleway and bridleway along the former railway line will be supported. The Parish council will work with adjoining parishes, Herefordshire Council and others to implement this proposal.	
		_
Modification 13 Policy P8	Add a further criterion, as follows: d) Conform to other adopted policies in this plan, other development plan policies and adopted supplementary planning documents'	To ensure all the planning considerations are encompassed
Modification 14	Delete criteria g from the Policy	Text does not conform
Policy P9	Insert a final sentence in the Background/Justification section: 'This policy should be read in conjunction with policy LD1 Landscape and Townscape in the Core Strategy'	to NPPG guidance with regards to concise, precise and supported by appropriate evidence.
Modification 15 Policy P10/1	Amend the boundary of the site in accordance with the plan and refer in the policy that the vehicular access to the area shall be via the adjacent housing site.	For clarification following Hearing
Modification 16 Policy P10	Amend the policy as follows: 'The local green spaces shown on the policies maps will be protected from development unless such development is ancillary and necessary for the enhancement of the open space or there are very special circumstances which justify such development including the need for utility infrastructure where there are not alternatives' Include within the plan a short justification in accordance with NPPF criteria in paragraph 77, which explains the particular merits and value to the community of each of the open spaces.	To ensure the policy is explicit and references para 78 of the NPPF
Modification 17 Policy P11	Amend the policy as follows: 'Development affecting non-designated heritage assets listed below will be considered in relation to policy LD4 Historic Environment and Heritage in the Core Strategy. Where other non- designated heritage assets, which are not	To ensure consistency with Policy LD4 and provide further clarification

	<ul> <li>identified, are affected by development proposals, such proposals will also be assessed in relation to this policy.</li> <li>Insert the list of identified non-designated heritage assets'</li> <li>Insert a new paragraph at the end of the Background/justification section, as follows: 'This policy is in accordance with guidance in the NPPF and the Core Strategy policy LD4 Historic Environment and Heritage. It identifies sites which merit the status on non-designated heritage assets and allows for other sites to be considered under the terms of this policy when they are also considered of appropriate status.'</li> <li>Identify location of all non-designated heritage assets on the policies maps. It may be necessary to create a separate policies map for this purpose.</li> </ul>	
Modification 18 Policy P13	Amend the policy as follows: 'In the interest of traffic and highway issues, improved car parking in the village centre, particularly at St Peter's Church will be supported. In the background/justification section amend the second para as follow: 'The policy identifies that extra car parking is required in the village centre. Priorities, which have been identified, include improved footpaths, cycleways and bridleways and improved bus and community transport services. A Parish Council working group will identify future priorities and projects.	To ensure clarity for decision maker

# Appendix 10

Objectives verses SEA Objectives (SMART and Compatibility Test)			
SEA Stage B1	Key:	SMART criteria:	
+ =/++	Compatible/very comp	S – Specific:	NDP objectives should specify what is intended to be done in detail and should not be open to a wide range of misinterpretations
- =	Possible conflict	M – Measurable:	It should be possible to monitor NDP objectives in a quantifiable way, by the use of indicators. Indicators should be measurable with limited resource imp
0 =	Neutral	A – Attainable/achievable:	NDP objectives should be achievable and deliverable, related to the scale of growth proposed
X =	No relationship between objectives	R – Realistic:	NDP objectives should relate to the overall vision of the plan. Likewise, chosen indicators should relate to objectives and their outcomes.
? =	Unclear, more information needed	T – Time-Bound:	Objectives should be specific to the NDP period or another specified time-frame. Objectives should be associated with a target and indicators should specifie the target should be achieved.

NDP							SE	EA o	bjecti	ves									
Policies	1	2	3	4	5	6	7	8	9	10	11	12	13	14	15	16	Summary in relation to baseline	Overall commentary and any initial cumulative effects/ Recommendations	Conformity with Core Strategy
Baseline	1	2	3	4	5	6	7	8	9	10	11	12	NA	NA	NA	13			
Policy P1	+	+	+	+	×	x	x	x	+	+	+	+	+	+	+	x	Overall this policy has a positive impact on the SEA baseline data. This policy is clearly relevant. This policy will permit small scale growth in line with the Core Strategy RA1/RA2 and reflects current planning permissions	Overall this policy meets the SEA baseline.	This policy meets the Core Strategy requirements for the purposes of the SEA.
Policy P1/1																	This site now has planning permission and the NDP has been amended to reflect this.		
Policy P5	+	+	+	+	+	+	x	+	+	x	?	+	+	+	+	+	Overall this policy has a positive impact on the SEA baseline data	The effects on the baseline will depend on the chosen location of additional facilities, however additional criteria exists both within the N DP and the Core Strategy to address any issues surrounding flooding related to the River Dore. Overall this policy meets the SEA baseline.	This policy meets the Core Strategy requirements for the purposes of the SEA.
Policy P8 and P8/1	0	+	+	x	+	+	0	0	0	x	?	x	+	+	+	+	Overall this policy has a positive impact on the SEA baseline data as it is continuing the provision of employment locally on an existing employment area. However, the proposed expansion area is within land liable to flood from the River Dore. Mitigation measures may be required within regard to climate change and flooding. This approach has been confirmed by the Environment Agency during the Hearing.	Criteria policies exist both within the Core Strategy and the NDP to protect the baseline. However, further work would be required to confirm that the mitigation measures associated with the proposed expansion would not affect the baseline. Environment Agency have confirmed this approach.	This policy would need to confirm that mitigation measures would not effect the baseline and the proposal conformed to Policy SD3
Policy P9	+	+	+	+	0	x	x	+	+	+	+	+	+	+	+	+	This policy seeks to protect the landscape features within the parish and overall has a positive effect on the baseline.	Overall this policy meets the SEA baseline.	This policy meets the Core Strategy requirements for the purposes of

implications.	The following matrix appraises the final
	Peterchurch NDP policies in terms of their compatibility with the SEA baseline.
specify when	

																		the SEA.
Policy P10 and P10/1 Green spaces and infrastruct ure.	+	+	+	+	+	+	x	x	x	x	+	x	x	+	x	+	Overall this policy has a positive impact on the SEA baseline data. This policy seeks to protect and provide green spaces and infrastructure within the parish.	This policy meets the Core Strategy requirements for the purposes of the SEA.
Policy P11- Heritage Assets	+	+	+	+	+	х	x	x	x	x	x	x	+	+	+	+	Overall this policy has a positive impact on the SEA baseline data. It is seeking to conserve heritage assets and their settings.	This policy meets the Core Strategy requirements for the purposes of the SEA.
Policy P13-Traffic and Transport	?	0	+	0	+	+	+	+	x	x	x	x	+	+	+	+	Overall this policy has a positive impact on the SEA baseline data. This policy is seeking to reduce the impacts of traffic on the environment and encourage alterative sustainable modes	This policy meets the Core Strategy requirements for the purposes of the SEA.

(July 2017)

#### Key:

++	Move	+ Move towards	Move away	- Move away	0 Neutral	? Uncertain	N/A No
			significantly				relationship
	significantly	Marginally		marginally			

towards

Policy P1-To promote a level of housing growth that is proportionate to the size of Peterchurch village.

SEA Objective	effects, signit	t <b>of effect</b> (consid ficance of the effe the effect in term	ct and	Summary Explanation	Enhancement and mitigation opportunities		
	Short term (1 – 5 years)	Medium term (6 – 10 years)	Long term (11 years +)				
To maintain and enhance nature conservation (biodiversity, flora and fauna)	+	++	++	This Policy is not over and above the Core Strategy in terms of SEA objectives and would only lead to small scale development in line with the proportional growth within the Core Strategy.	-		
To maintain and enhance the quality of landscapes and townscapes	++	++	++	This Policy is not over and above the Core Strategy in terms of SEA objectives and would only lead to small scale development in line with the proportional growth within the Core Strategy.	-		
To improve quality of surroundings	++	++	++	This Policy is not over and above the Core Strategy in terms of SEA	-		

				objectives and would only lead to small scale development in line with the proportional growth within the Core Strategy.	
To conserve and where appropriate enhance the historic environment and cultural heritage	+	+	+	This Policy is not over and above the Core Strategy in terms of SEA objectives and would only lead to small scale development in line with the proportional growth within the Core Strategy.	-
To improve air quality	x	X	X	No relationship.	-
To reduce the effect of traffic on the environment	x	x	x	No relationship.	-
To reduce contributions to climate change	X	X	x	No relationship.	-
To reduce vulnerability to climate change	x	x	x	No relationship.	-
To improve water quality	+	+	+	This Policy is not over and above the Core Strategy in terms of SEA objectives and would only lead to small scale development in line with the proportional growth within the Core Strategy.	-
To provide for sustainable sources of water supply	?	+	+	This Policy is not over and above the Core Strategy in terms of SEA objectives and would only lead to small scale development in line with the proportional growth within the	-

				Core Strategy.	
To avoid, reduce and manage flood risk	+	+	+	This Policy is not over and above the Core Strategy in terms of SEA objectives and would only lead to small scale development in line with the proportional growth within the Core Strategy.	-
To conserve soil resources and quality	++	+	+	This Policy is not over and above the Core Strategy in terms of SEA objectives and would only lead to small scale development in line with the proportional growth within the Core Strategy.	-
To minimise the production of waste	+	+	+	This Policy is not over and above the Core Strategy in terms of SEA objectives and would only lead to small scale development in line with the proportional growth within the Core Strategy.	-
To improve health of the population	++	+	+	This Policy is not over and above the Core Strategy in terms of SEA objectives and would only lead to small scale development in line with the proportional growth within the Core Strategy.	-
To reduce crime and nuisance	+	+	+	This Policy is not over and above the Core Strategy in terms of SEA objectives and would only lead to small scale development in line with the proportional growth within the	-

				Core Strategy.		
To conserve natural and manmade resources	+	+	+	This Policy is not over and above the Core Strategy in terms of SEA objectives and would only lead to small scale development in line with the proportional growth within the Core Strategy.	-	
Overall commentary and any cumulative effects	As this policy relates to small scale development it may have a minimal impact on air quality and may produce a small increase of traffic within the village. However this policy has included safeguards against any significant impact towards the surrounding built and natural environment. The policy is now reflecting the recent planning permission					

#### P5- Peterchurch village centre

SEA Objective	Assessment of effect (consider cumulative effects, significance of the effect and magnitude of the effect in terms of the three time periods)			Summary Explanation	Enhancement and mitigation opportunities
	Short term (1 – 5 years)	Medium term (6 – 10 years)	Long term (11 years +)		

To maintain and enhance nature conservation (biodiversity, flora and fauna)	+	+	+	This Policy is not over and above the Core Strategy in terms of SEA objectives.	-
To maintain and enhance the quality of landscapes and townscapes	+	+	+	This Policy is not over and above the Core Strategy in terms of SEA objectives.	-
To improve quality of surroundings	+	+	++	This Policy is not over and above the Core Strategy in terms of SEA objectives.	-
To conserve and where appropriate enhance the historic environment and cultural heritage	+	+	+	This Policy is not over and above the Core Strategy in terms of SEA objectives. This can be measured on a case by case basis.	-
To improve air quality	+	+	+	This Policy is not over and above the Core Strategy in terms of SEA objectives.	-
To reduce the effect of traffic on the environment	+	+	+	This Policy is not over and above the Core Strategy in terms of SEA objectives.	-
To reduce contributions to climate change	X	x	x	No relationship. This Policy is not over and above the Core Strategy in terms of SEA objectives.	-
To reduce vulnerability to climate change	+	+	+	This Policy is not over and above the Core Strategy in terms of SEA objectives. This can be measured	-

				on a case by case basis.	
To improve water quality	+	+	+	This Policy is not over and above the Core Strategy in terms of SEA objectives. This can be measured on a case by case basis.	-
To provide for sustainable sources of water supply	X	X	X	No relationship. This Policy is not over and above the Core Strategy in terms of SEA objectives.	-
To avoid, reduce and manage flood risk	?	?	?	This Policy is not over and above the Core Strategy in terms of SEA objectives. This can be measured on a case by case basis.	-
To conserve soil resources and quality	+	+	+	This Policy is not over and above the Core Strategy in terms of SEA objectives. This can be measured on a case by case basis.	-
To minimise the production of waste	?	0	0	This Policy is not over and above the Core Strategy in terms of SEA objectives.	-
To improve health of the population	+	+	+	This Policy is not over and above the Core Strategy in terms of SEA objectives.	-
To reduce crime and nuisance	+	++	++	This Policy is not over and above the Core Strategy in terms of SEA objectives.	-
To conserve natural and	+	+	+	This Policy is not over and above the Core Strategy in terms of SEA	-

manmade resources				objectives.	
Overall commentary and any cumulative effects	objectives su	ch as water qualit	y and soil conse	bre Strategy; however cumulative imparrown rvation will be tested on a case by case will help to reduce risk of flooding.	

#### Policy P8 and P8/1 -Old forge industrial area.

#### Additional criteria referencing flooding sequential test

SEA Objective	Assessment of effect (consider cumulative effects, significance of the effect and magnitude of the effect in terms of the three time periods)			Summary Explanation	Enhancement and mitigation opportunities
	Short term (1 – 5 years)	Medium term (6 – 10 years)	Long term (11 years +)		
To maintain and enhance nature conservation (biodiversity, flora and fauna)	0	0	+	This Policy is not over and above the Core Strategy in terms of SEA objectives.	-
To maintain and enhance the quality of landscapes and townscapes	+	+	+	This Policy is not over and above the Core Strategy in terms of SEA objectives.	-
To improve quality of surroundings	+	+	+	This Policy is not over and above the Core Strategy in terms of SEA	-

				objectives.	
To conserve and where appropriate enhance the historic environment and cultural heritage	x	X	X	No relationship. This Policy is not over and above the Core Strategy in terms of SEA objectives.	-
To improve air quality	+	+	+	This Policy is not over and above the Core Strategy in terms of SEA objectives.	-
To reduce the effect of traffic on the environment	+	0	0	This Policy is not over and above the Core Strategy in terms of SEA objectives.	-
To reduce contributions to climate change	0	0	0	This Policy is not over and above the Core Strategy in terms of SEA objectives.	-
To reduce vulnerability to climate change	0	++	++	This Policy is not over and above the Core Strategy in terms of SEA objectives.	-
To improve water quality	0	+	+	This Policy is not over and above the Core Strategy in terms of SEA objectives.	-
To provide for sustainable sources of water supply	x	x	x	No relationship. This Policy is not over and above the Core Strategy in terms of SEA objectives.	-
To avoid, reduce and manage flood risk	+	+	+	This Policy is proposes an extension to the existing employment area within the flood	

				zone 3 of the River Dore		
To conserve soil resources and quality	X	X	X	No relationship. This Policy is not over and above the Core Strategy in terms of SEA objectives.	-	
To minimise the production of waste	0	+	+	This Policy is not over and above the Core Strategy in terms of SEA objectives. Re use of existing buildings will help to minimise waste production.	-	
To improve health of the population	x	x	x			
To reduce crime and nuisance	++	+	+	This Policy is not over and above the Core Strategy in terms of SEA objectives.	-	
To conserve natural and manmade resources	0	+	+	This Policy is not over and above the Core Strategy in terms of SEA objectives.	-	
Overall commentary and any cumulative effects		Overall this policy is not over and above the Core Strategy in terms of SEA objectives and will have a positive cumulative effect.				

#### Policy P9-Landscape.

SEA Objective	Assessment of effect (consider cumulative	Summary Explanation	Enhancement and
	effects, significance of the effect and		mitigation

	magnitude of the effect in terms of the three time periods)				opportunities
	Short term (1 – 5 years)	Medium term (6 – 10 years)	Long term (11 years +)		
To maintain and enhance nature conservation (biodiversity, flora and fauna)	+	+	++	This Policy is not over and above the Core Strategy in terms of SEA objectives.	-
To maintain and enhance the quality of landscapes and townscapes	+	+	++	This Policy is not over and above the Core Strategy in terms of SEA objectives.	-
To improve quality of surroundings	+	+	++	This Policy is not over and above the Core Strategy in terms of SEA objectives.	-
To conserve and where appropriate enhance the historic environment and cultural heritage	+	++	++	This Policy is not over and above the Core Strategy in terms of SEA objectives.	-
To improve air quality	0	0	+	No relationship. This Policy is not over and above the Core Strategy in terms of SEA objectives.	-
To reduce the effect of traffic on the environment	X	X	X	No relationship. This Policy is not over and above the Core Strategy in terms of SEA objectives.	-

To reduce contributions to climate change	X	X	X	No relationship. This Policy is not over and above the Core Strategy in terms of SEA objectives.	-
To reduce vulnerability to climate change	+	+	+	This Policy is not over and above the Core Strategy in terms of SEA objectives. This can be measured on a case by case basis	-
To improve water quality	+	+	+	This Policy is not over and above the Core Strategy in terms of SEA objectives. This can be measured on a case by case basis	-
To provide for sustainable sources of water supply	+	+	+	This Policy is not over and above the Core Strategy in terms of SEA objectives. This can be measured on a case by case basis	-
To avoid, reduce and manage flood risk	+	+	+	This Policy is not over and above the Core Strategy in terms of SEA objectives. This can be measured on a case by case basis.	-
To conserve soil resources and quality	+	+	+	This Policy is not over and above the Core Strategy in terms of SEA objectives. To assess the environmental impact can be measured on a case by case basis	-
To minimise the production of waste	?	+	+	This Policy is not over and above the Core Strategy in terms of SEA objectives. To assess the environmental impact it can be	-

				measured on a case by case basis	
To improve health of the population	+	+	+	This Policy is not over and above the Core Strategy in terms of SEA objectives. To assess the environmental impact can be measured on a case by case basis	-
To reduce crime and nuisance	+	+	+	This Policy is not over and above the Core Strategy in terms of SEA objectives.	-
To conserve natural and manmade resources	+	+	+	This Policy is not over and above the Core Strategy in terms of SEA objectives.	-
Overall commentary and any cumulative effects	Overall this policy is not over and above the Core Strategy in terms of SEA objectives and is likely to have a positive effect on the surrounding environment. This policy will help to safeguard Peterchurch's landscape and townscape character as well as enhancing it.				

#### Policy P10/1 - Green spaces and infrastructure. – Land off Bazeley Lane

SEA ObjectiveAssessment of effect (consider cumulative effects, significance of the effect and magnitude of the effect in terms of the three time periods)	Summary Explanation	Enhancement and mitigation opportunities
---	---------------------	--

	Short term (1 – 5 years)	Medium term (6 – 10 years)	Long term (11 years +)		
To maintain and enhance nature conservation (biodiversity, flora and fauna)	+	++	++	This Policy is not over and above the Core Strategy in terms of SEA objectives.	-
To maintain and enhance the quality of landscapes and townscapes	+	+	++	This Policy is not over and above the Core Strategy in terms of SEA objectives.	-
To improve quality of surroundings	+	+	++	This Policy is not over and above the Core Strategy in terms of SEA objectives.	-
To conserve and where appropriate enhance the historic environment and cultural heritage	+	+	+	This Policy is not over and above the Core Strategy in terms of SEA objectives.	-
To improve air quality	+	+	++	This Policy is not over and above the Core Strategy in terms of SEA objectives.	-
To reduce the effect of traffic on the environment	+	+	+	This Policy is not over and above the Core Strategy in terms of SEA objectives. Additional criteria has been added to encourage more active travel and reduce the use of the private	-

				car for shorter journeys.	
To reduce contributions to climate change	X	x	X	No relationship. This Policy is not over and above the Core Strategy in terms of SEA objectives.	-
To reduce vulnerability to climate change	X	x	X	No relationship. This Policy is not over and above the Core Strategy in terms of SEA objectives.	-
To improve water quality	X	x	X	No relationship. This Policy is not over and above the Core Strategy in terms of SEA objectives.	-
To provide for sustainable sources of water supply	X	x	X	No relationship. This Policy is not over and above the Core Strategy in terms of SEA objectives.	-
To avoid, reduce and manage flood risk	+	+	+	This Policy is not over and above the Core Strategy in terms of SEA objectives.	-
To conserve soil resources and quality	X	x	X	No relationship. This Policy is not over and above the Core Strategy in terms of SEA objectives.	-
To minimise the production of waste	X	x	X	No relationship. This Policy is not over and above the Core Strategy in terms of SEA objectives.	-
To improve health of the population	+	+	+	This Policy is not over and above the Core Strategy in terms of SEA objectives.	-
To reduce crime and	X	X	x	No relationship. This Policy is not	-

Overall commentary and any cumulative effects		Overall this policy is not over and above the Core Strategy in terms of SEA objectives. This policy will help safeguard green space and existing infrastructure against inappropriate development.			
To conserve natural and manmade resources	+	+	+	This Policy is not over and above the Core Strategy in terms of SEA objectives.	-
nuisance				over and above the Core Strategy in terms of SEA objectives.	

#### P11- Heritage Assets

SEA Objective	Assessment of effect (consider cumulative effects, significance of the effect and magnitude of the effect in terms of the three time periods)			Summary Explanation	Enhancement and mitigation opportunities
	Short term (1 – 5 years)	Medium term (6 – 10 years)	Long term (11 years +)		
To maintain and enhance nature conservation (biodiversity, flora and fauna)	+	+	+	This Policy is not over and above the Core Strategy in terms of SEA objectives.	-
To maintain and enhance the quality of landscapes and townscapes	+	++	++	This Policy is not over and above the Core Strategy in terms of SEA objectives.	-

To improve quality of surroundings	+	+	++	This Policy is not over and above the Core Strategy in terms of SEA objectives.	-
To conserve and where appropriate enhance the historic environment and cultural heritage	+	++	++	This Policy is not over and above the Core Strategy in terms of SEA objectives.	-
To improve air quality	+	+	+	This Policy is not over and above the Core Strategy in terms of SEA objectives.	-
To reduce the effect of traffic on the environment	X	x	X	No relationship. This Policy is not over and above the Core Strategy in terms of SEA objectives.	-
To reduce contributions to climate change	+	+	++	This Policy is not over and above the Core Strategy in terms of SEA objectives.	-
To reduce vulnerability to climate change	+	+	+	This Policy is not over and above the Core Strategy in terms of SEA objectives.	-
To improve water quality	x	x	X	No relationship. This Policy is not over and above the Core Strategy in terms of SEA objectives.	-
To provide for sustainable sources of water supply	x	x	x	No relationship. This Policy is not over and above the Core Strategy in terms of SEA objectives.	-
To avoid, reduce and	X	x	X	No relationship. This Policy is not over and above the Core Strategy	-

manage flood risk				in terms of SEA objectives.	
To conserve soil resources and quality	X	x	x	No relationship. This Policy is not over and above the Core Strategy in terms of SEA objectives.	-
To minimise the production of waste	++	+	+	This Policy is not over and above the Core Strategy in terms of SEA objectives.	-
To improve health of the population	+	+	+	No relationship. This Policy is not over and above the Core Strategy in terms of SEA objectives.	-
To reduce crime and nuisance	+	+	+	No relationship. This Policy is not over and above the Core Strategy in terms of SEA objectives.	-
To conserve natural and manmade resources	++	+	+	This Policy is not over and above the Core Strategy in terms of SEA objectives.	-
Overall commentary and any cumulative effects	Overall this policy is not over and above the Core Strategy in terms of SEA objectives and has a positive impact towards the environment. This policy ensures development proposals are in keeping with Peterchurch's historical context. List of heritage assets has been added to the policy.				

# Appendix 11

Objectives a	nd context	Wh	ere referenced in NDP/SEA
	hbourhood Development Plan's and objectives are made clear.	•	Section 1 (paras 1.09 – 1.18).
environm including the Local relevant, protectior	hbourhood Area's ental issues and constraints, acknowledgement of those in Plan (Core Strategy) SA, where and local environmental objectives, are considered in g objectives and targets.	•	Sections 2 and 3; and Tables A2 and A3
	ctives are clearly set out and indicators and targets where te.	•	Section 3 (para 3.5).
programm explained those set	n other locally related plans, nes and policies are identified, l and acknowledgement for out in the SA of the Local Plan ategy) is given, where relevant.	•	Section 3 (para 3.1).
Neighbou objectives and other	that exist between SEA and irhood Development Plan s; and between SEA objectives local plan objectives are and described.	•	Section 3 (paras 3.8 – 3.12)
Scoping			
appropria times on	Consultees_are consulted in te ways and at appropriate the content and scope of the ental Report.	•	Section 2 (paras 2.6 – 2.9) and Appendix 3
• The asse issues.	ssment focuses on significant	•	Sections 2 and 4
difficulties	l, procedural and other s encountered are discussed; ons and uncertainties are made	•	Sections 2 and 4

Alt	ernatives		
•	Realistic alternatives are considered for key issues, and the reasons for choosing them are documented.	•	Section 5 (5.1 to 5.6)
•	Alternatives include 'do minimum' and/or 'business as usual' scenarios wherever relevant.		
•	The environmental effects (both adverse and beneficial) of each alternative are identified and compared.		
•	Inconsistencies between the alternatives and other relevant local plans, programmes or policies are identified and explained.		
•	Reasons are given for selection or elimination of alternatives.		
Ba	seline information		
•	Relevant aspects of the current state of the local, neighbourhood area environment and their likely evolution without the Neighbourhood Development Plan are described. Acknowledgement to the information in the SA of the Local Plan (Core Strategy) is given, where relevant.	•	Section 1 and 4.
•	Environmental characteristics of the local, neighbourhood area, likely to be significantly affected are described, including areas wider than the physical boundary of the designated neighbourhood area, where it is likely to be affected by the Neighbourhood Development Plan.	•	Initial screening report and Section 1.
•	Difficulties such as deficiencies in information or methods are explained.	•	Section 2.

Pr	Prediction and evaluation of likely significant environmental effects						
•	Effects identified include the types listed in the Directive (biodiversity, population, human health, fauna, flora, soil, water, air, climate factors, material assets, cultural heritage and landscape), as relevant; and other local likely environmental effects are also covered, as appropriate.	•	Tables A2, A3 and A4 (Appendix 2)				
•	Both positive and negative effects are considered, and the duration of effects (short, medium or long-term) is addressed.	•	Tables B2 and B3 (Appendix 4) Table D3 Appendix 10				
•	Likely secondary, cumulative (growing in quantity and strength) and synergistic (acting together) effects are identified, where practicable.	•	Table B4 (Appendix 4), Table D3 Appendix 10				
•	Inter-relationships between effects are considered, where practicable. The prediction and evaluation of effects	•	Section 4				
	makes use of relevant accepted standards, regulations, and thresholds (i.e. data gathered for the evidence base).		Section 4				
•	Methods used to evaluate the effects are described.	•	Section 2				
Mi	tigation measures						
•	Measures envisaged to prevent, reduce and offset any significant adverse effects of implementing the Neighbourhood Development Plan are indicated.	•	Section 6 (paras 6.4 to 6.7)				
•	Issues to be taken into account when determining planning applications or other projects, for example funding bids, are identified.	•	Section 4				

The Environmental Report					
•	Is clear and concise in its layout and presentation.	•	N/A		
•	Uses simple, clear language and avoids or explains technical terms.	•	N/A		
•	Uses maps and other illustrations, where appropriate.	•	N/A		
•	Explains the methodology used.	•	Section 2		
•	Explains who was consulted and what methods of consultation were used.	•	Section 2		
•	Identifies sources of information, including expert judgement and matters of opinion.	•	Section 2		
•	Contains a non-technical summary covering the overall approach to the SEA, the objectives of the Neighbourhood Development Plan, the main options considered, and any changes to the Neighbourhood Development Plan resulting from the SEA.	•	Included at page 1		
Consultation					
•	The SEA is consulted on as an integral part of the plan-making process of the Neighbourhood Development Plan.	•	Section 2 (paras 2.4 – 2.5)		
•	Consultation Bodies and the public likely to be affected by, or having an interest in, the Neighbourhood Development Plan are consulted in ways and at times, which give them an early and effective opportunity within appropriate time frames to express their opinions on the draft Neighbourhood Development Plan and Environmental Report.	•	Section 6		

Decision-making and information on the decision				
•	The environmental report and the opinions of those consulted are taken into account in finalising and adopting the Neighbourhood Development Plan.	•	Sections 2 and 6	
•	An explanation is given of how they have been taken into account. Reasons are given for choosing the Neighbourhood Development Plan as adopted, in the light of other reasonable alternatives considered.	•	Section 6 Section 2 and 6	
Мо	nitoring measures			
•	Measures proposed for monitoring the Neighbourhood Development Plan are clear, practicable and linked to the indicators and objectives used in the SEA.	•	Section 5	
•	Monitoring is used, where appropriate, during implementation of the Neighbourhood Development Plan to make good deficiencies in baseline information in the SEA.	•	Section 5	
•	Acknowledgement that monitoring enables unforeseen adverse effects to be identified at an early stage. (These effects may include predictions which prove to be incorrect.)	•	Section 5	
•	Proposals are made for action in response to significant adverse effects arising from the monitoring of the Neighbourhood Development Plan.	•	Section 5	