Cradley Parish Council

Neighbourhood Development Plan

2011-2031



Consultation Statement August 2016

Contents





In compliance with Section 15(2) of Part 5 of the 2012 Neighbourhood Planning Regulations this statement contains:

- a) Details of the organisations, bodies and individuals that were consulted on the proposed neighbourhood plan.
- b) An explanation of how they were consulted.
- c) A summary of the main responses and concerns.
- d) A description of how the issues raised have been taken into account in the formulation of the plan.

From the outset the approach of Cradley and Storridge Parish Council has been to introduce a policy framework which truly reflects the concerns and aspirations of the local community while ensuring that these are compatible with higher level national and local plans and guidance.

The consultation statement includes information on how the public were consulted, who was consulted (including statutory consultees), a summary of the main issues raised, and how these have been addressed in the Neighbourhood Plan.

A compliance statement has been prepared separately to this report and taken together with this statement, a map showing the neighbourhood and the Neighbourhood Plan itself, is considered to be in compliance with Regulation 15 of the Neighbourhood Planning (General) Regulations 2012 and will now be submitted to the Local Planning Authority for consideration and advertisement under Regulation 16 of that statute.

Supporting documents

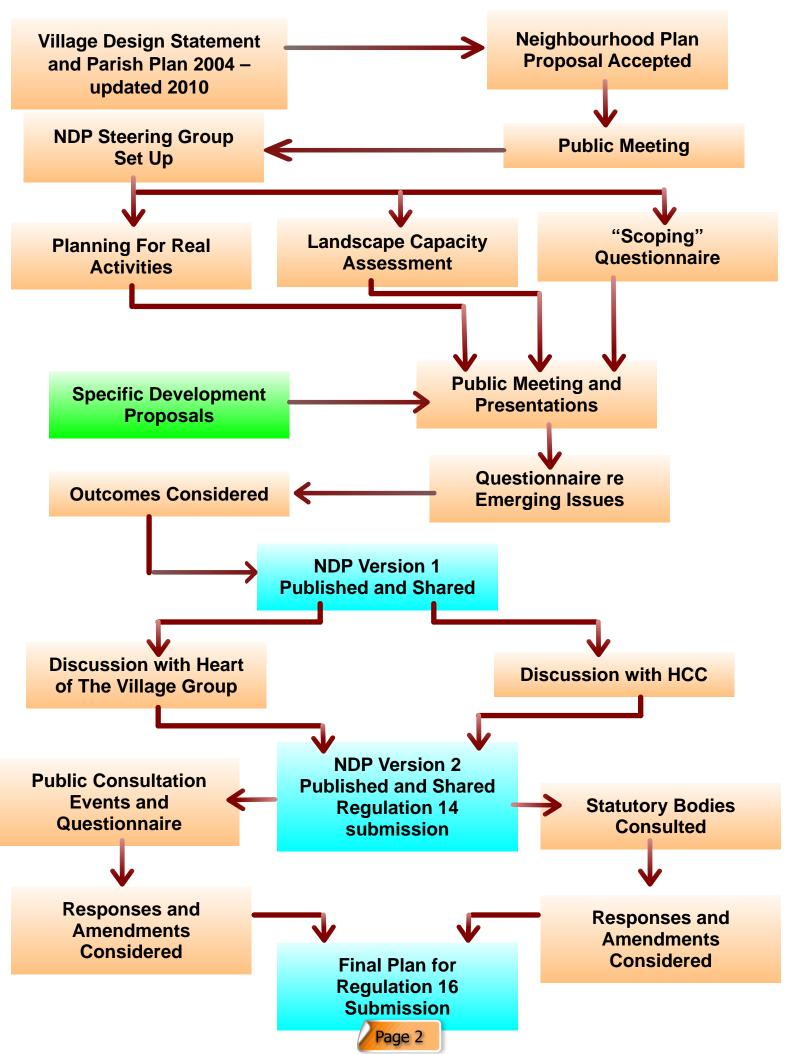
Where important relevant documents are referred to in the statement, they can be accessed using internet hyperlinks in the footnotes.

All supporting documents are also available on the website for the Neighbourhood Plan at www.cradleyparishcouncil.org.uk/NDPSUB





CRADLEY NDP PROGRESS FLOW- CHART



Neighbourhood Plan Key Formation and Consultation Dates			
2009	Parish plan questionnaire consultation		
2010	Publication of reviewed 2004 Parish Plan		
2013	Parish Council resolved to proceed with a neighbourhood plan for the parish area		
May 2013	Set up Plan team of 4 Parish Councillors and hold first meeting		
July 2013	Confirmation that parish boundary application registered and approved		
August 2013	Public launch event attended by Jane Wormald of HCC		
December 2013	Gemma Webster appointed as advisor from HCC. Confirmed at meeting of December 5 nd 2013 that the use of the Parish Plan 2010 as the basis of the Neighbourhood Plan acceptable		
December 2013	Website for NDP included on Parish Council website		
March - April 2014	First questionnaire consultation period		
June 2014	Undertake Planning for Real in Cradley		
July 2014	Undertake Planning for Real in Storridge		
November 2014	Commission Landscape Capacity Assessment		
January 2015	Publish Landscape Capacity Assessment		
June 2015	Public meeting to present Landscape Assessment and view possible options for consideration		
June - September 2015	Prepare consultation questionnaire and distribute to Parish		
September 2015	Settlement boundary consultation open days		
Sept - Dec 2015	Commission consultant to draft plan bringing together the results from the consultation and reference to existing Parish Plan documents		
January - April 2016	Draft plan for Regulation 14 approved by Parish Council		
April - May 2016	Regulation 14 period		
June - July 2016	Public 'drop in' events during Reg 14 period		
	Parish Council approved the Plan for submission under Regulation 16		
	Submission version of the Plan issued to Herefordshire Council under Regulation 16		





The NDP working group has ensured that residents have been informed and continuous communication and consultation, in various forms, has played a major role in formulating the plan.

Use of Parish Plan 2010

The development of the Neighbourhood Development Plan commenced in June 2013. This was less than 3 years after the publication of a comprehensive Parish Plan update in 2010 which had involved the following consultation process:

- Steering group led the process with 6 specialist topic groups covering the following areas: Transport and Community Safety, Footpaths, Wildlife and Environment, Leisure, Sports and Facilities, Health Care & Education, Housing & Planning, Employment, Business & Agriculture.
- Planning for Real events at Storridge and Cradley Village Halls and the British Legion
- A thorough questionnaire that explored all the topics and had a 59% response rate (411 questionnaires returned out of 700 distributed.)

As this was such a relatively recent undertaking it was agreed with Gemma Webster of Hereford County Council (HCC) Neighbourhood Planning that the 2010 Parish Plan and its supporting consultation would be used as the basis of the NDP and further consultation would be undertaken to address any changes that may have taken place in the intervening time period. Minutes of 5th December 2013 at http://www.cradleyparishcouncil.org.uk/NDPSUB/docs.htm

The objectives as identified under the theme headings of the Parish Plan formed the framework of objectives to be taken forward for subsequent stages of consultation.

Methods of communication

The following have been used to inform and communicate with the parish throughout the process:

- A dedicated neighbourhood plan section on the Parish Council website www.cradleyparishcouncil.org.uk/NDPSUB/index.htm
- A report by the NDP Working Group to the Parish Council at each meeting which is recorded in the PC minutes.
- Use of the Parish Council newsletter the Cradley Reporter- which is delivered to every household in the parish. This was used to launch the NDP process and update parishioners at key stages.
- The website provides the latest news, holds a record of all documents, minutes of NDP Working group meetings, notices, consultation material, feedback forms and contact details.
- Newsletter a regular report in the Cradley and Storridge Parish Newsletter
- Consultation events and presentations these are used to consult and to gather comment at various stages of the plan
- Parish notice boards and posters are used to advertise events and meetings.

Consultation events

1. Launch of Neighbourhood Plan at Cradley Village Hall- August 2013

Approximately 120 people attended the meeting. The purpose of neighbourhood planning was explained by the Hereford County Council Neighbourhood Planning officer and Cradley and Storridge Parish Neighbourhood Development Plan process was launched. The main concern raised at the meeting related to the recent closure of the village Post Office and stores. There was discussion about the Post Office facility being retained in a reduced capacity at the Village Hall, and also about attempting to retain the old shop, or establish a new shop or village centre. Approximately 40 people expressed an



interest and were subsequently invited to join the NDP Group.

2. Questionnaire March 2014

A questionnaire, devised by the newly-formed NDP Group, was delivered to all households in the Parish and publicised on the website and on notice boards throughout. The objective was to identify how the views of parishioners had evolved since the Parish Plan regarding the following topics of particular relevance to the NDP

- Future development in the parish
- The suitability of the existing settlement boundary
- The importance or otherwise of environmental protection
- Facilities
- Highways network
- 74 Parishioners responded and the questionnaire and the findings are at Appendix 2.

3. Planning for Real Events June & July 2014

Two Planning for Real events were held one at the British Legion Club in Cradley and the other at Storridge Village Hall thereby ensuring full accessibility for all parts of the Parish. The events were publicised in the Parish Newsletter, online on the Cradley PC website and 30 posters for each event throughout the Parish. Approximately 100 parishioners attended over the two days.

The format included display panels and maps enabling attendees to have detailed discussions with NDP Working group representatives.

The objective was to provide opportunity for further explanation regarding the NDP process and to gain more views from Parishioners with regard to policies and other comments to be considered in drafting the plan. It was, by nature, an open-ended and aspirational exercise.

Following these consultation exercises, two additional factors emerged for consideration -

- a) Landscape Capacity Assessment commissioned by the NDP Group
- b) Specific development proposals for various sites in the Parish which were at this stage initial outline proposals not formally in the planning process

These were considered in the next stage of our consultation process:-

4. Public meeting and 'drop-in' sessions June 2015

A two day information and consultation event held at Cradley

Church and Village Hall. The first day included a public meeting at which the Landscape Capacity Assessment prepared to identify suitability of sites within and adjacent to the settlement boundary was presented by independent consultant Carly Tinkler CMLI. In addition, various options for housing development and/or community facilities were also presented by the respective promoters.

On the second day display panels and maps were available for viewing illustrating the findings of the Landscape Capacity Assessment as well as

the individual schemes being promoted and the opportunity for detailed discussion with NDP Group representatives as well the promoters.

Approximately 200 parishioners attended the event over the two days.







5. Questionnaire September 2015

Due to the number of committed developments already in place in the parish at this time, it was concluded that future proportionate housing growth can be achieved by development within the settlement boundary as well as windfall in the neighbourhood area which could count towards the housing target. Consequently identifying specific proposal sites was not required.

A questionnaire was drafted that focused on the specific issues that needed to be clarified to inform a criteria based policy document.

The questionnaire was delivered to all households in the Parish and publicised on the website and on notice boards throughout the Parish.

301 parishioners responded out of 1368 distributed (22%). The questionnaire and response analysis is at Appendix 3.

Two significant issues emerged from this consultation. One was the need to revisit the Settlement Boundary for Cradley, to ensure that it was up to date and fit for purpose. The second was to consider the views of the 'Heart of the Village' group, who proposed a community facility on land hitherto protected from any development. The questionnaire confirmed the views expressed in earlier documents, that a majority within the parish wish to retain this as open and undeveloped space. However since the Heart of the Village had a different interpretation, further discussion on this issue was undertaken.

6 Settlement Boundary Consultation 10th October 2015

A drop in open day was held at Cradley Village Hall. The format included a display panel and maps enabling attendees to provide suggestions and alterations to settlement boundary.

The objective was to provide the opportunity for parishioners to 'rationalise' the settlement boundary that would be considered in the drafting of the plan.

32 individuals attended and amendments were made as considered appropriate. The record of the response is at Appendix 4.

7. Consultation with Heart of the Village Group - 14th January 2016

A specific consultation meeting held between representatives of the NDP Working Group and five members of the HoV to discuss their concerns which confirmed that the only outstanding issue was the precise wording regarding the policy CSNDP 8 Strategic Gap which it was considered by the group would effectively bar their proposal for a community facility on Morgan's Field located within the 'strategic gap'.

The Strategic Gap is defined as "The single most significant space in the village and central to its character is the "green gap," straddling the Cradley Brook and west valley side, dividing the village into two distinct settlement areas" (paragraph 7.1 Village Design Statement 2004 and 2010).

Morgan's Field is identified as an 'important space' in the Village Design Statement (2004) specifically to retain the rural character of the village and its distinctive settlement pattern. It forms part of the Strategic Gap which has been in place since 1998 to prevent coalescence between the two parts of the village. Any development on the site will set the precedent for development elsewhere in the Strategic Gap contrary to long standing village objectives and supported by the majority of parishioners when consulted in October 2015. It was therefore concluded that the wording should remain.

It should be noted that a planning application was submitted by the Heart of the Village Cradley Ltd (planning ref. 160601 - publication date 31st March 2016) for a '*Proposed change of use from agricultural to community use. Creation of community orchard, children's play area, footpaths and parking for*



church and village events. Construction of community café and shop.' The application generated 380 responses from members of the parish and other interested parties, of which over 60% were objections. This application will be determined by 11th November 2016.

External Consultation

From the outset the Neighbourhood Planning Group has been in close contact with the Herefordshire Neighbourhood Planning Team who have given valuable advice on process, and commented on the draft plan prior to the formal consultation process required under Regulation 14. Meetings have been held with both our assigned Neighbourhood Planning Officers Gemma Webster and Karla Johnson throughout the process.

The Sustainability Appraisal of the plan including a Habitats Regulation Assessment undertaken by the County Council was included in the Regulation 14 Consultation both the public and with the Statutory and other Consultees.



4.1 Formal Notification

The Pre-submission draft Plan was formerly approved by the Parish Council for Regulation 14 consultation on 25th February 2016. Prior to the start of the statutory six week consultation period the formal Notification was issued and publicised as follows:

- 25 posters displayed on Parish Council notice boards and throughout the parish An email notification to key stakeholders comprising local county and parish organisations and statutory/advisory bodies
- A four-page leaflet the Cradley Reporter- explaining the process hand delivered and/or posted to every household in the village Published on the Cradley PC website and Facebook page. http://www.cradleyparishcouncil.org.uk/reporter.htm and Appendix 5

4.2 List of Statutory/Advisory Bodies and Local County/Parish Organisations

The following organisations were consulted and our responses are in Appendix 6c:-

Local County/Parish Organisation	Statutary/Advisory Bodies			
Herefordshire Council	Malvern Hills AONB			
Malvern Town Council	Homes and Communities Agency			
Ledbury and District Civic Trust	Natural England			
Leigh & Bransford Parish Council The Environment Agency				
West Malvern Parish Council Historic England				
Herefordshire Nature Trust	English Heritage			
Acton Beauchamp Group Parish Council	National Trust			
Bishops Frome Parish Council	Highways England			
Bosbury & Coddington Group Parish Council	Wye Valley NHS Trust			
Mathon Parish Council	RWE Npower Renewables Limited			
Malvern Hills District Council	Dwr Cymry Welsh Water			
Worcester County Council	Servern Trent Water			
Ward Councillor- Patricia Morgan	Campaign to Protect Rural England			
	Hereford and Worcester Chamber of Commerc			
	Woodland Trust			
	Western Power Distribution			

4.3 Availability of Documents for Consultation

The consultation process involved three documents:

- 1. Neighbourhood Plan Regulation 14 Pre-Submission Draft March 2016 (Draft version 3)
- 2. Environmental Report Herefordshire Council
- 3. Habitats Regulation Assessment Herefordshire Council

Throughout the statutory six week period all three documents were made available on the Cradley PC website, the Herefordshire Council website and were issued by email to all the stakeholders listed above.

Hard copies of the Plan were available for inspection at two Parish locations accessible to the public and at the public drop in events.

4.4 Public 'Drop in Events' Regulation 14 Consultation

4 half-day sessions were held in Cradley and Storridge Village Halls. A total of 16 residents attended.

4.5 Regulation 14 Questionnaire.

This was available electronically and by hard copy, delivered to all households. All comments received responses and copy is available on the website.

- Neighbourhood Plan Regulation 14 Pre Submission Draft
- Environmental Report
- Habitats Regulation Assessment
- Regulation 14 Representation Form
- Regulation 14 responses.
- All are on: www.cradleyparishcouncil.org.uk/NDPSUB/consult.htm and www.cradleyparishcouncil.org.uk/NDPSUB/docs.html

The consultee responses received at Regulation 14 are at Appendix 6 as follows:

- a) Community submissions and responses
- b) Large community submission and responses
- c) Statutory consultee submission and responses

The detail of all the comments received are in the appendices and for each comment there is a response provided by the Cradley and Storridge NDP Group and any amendments made to the draft Plan as necessary. These amendments in summary are as follows:

- 1. Allow small scale development within or adjacent to the settlement boundary, on land defined as having moderate or high capacity on the Landscape Assessment.
- 2. Strengthen wording to mitigate against high density housing developments.
- 3. Remove capitalisation of east and west Cradley throughout the document.
- 4. Include reference to promotion of affordable housing.
- 5. Strengthen support for all existing facilities. New proposals must demonstrate that they do not threaten viability of existing businesses, and have viable business plan.



- 6. Strengthen local support for AONB and reference Landscape Assessment more explicitly.
- 7. Explicit support for local SSSIs.
- 8. Flood Risk policy to focus on local issues and specified 'pinch points'.
- 9. Review wording and extent of Strategic Green Gap, maintaining protection for the core area between the two settlement areas in Cradley.
- 10. Include a specific policy on design and lighting.
- 11. Review wording re. broadband and access to technology.

Details of all comments, responses and actions

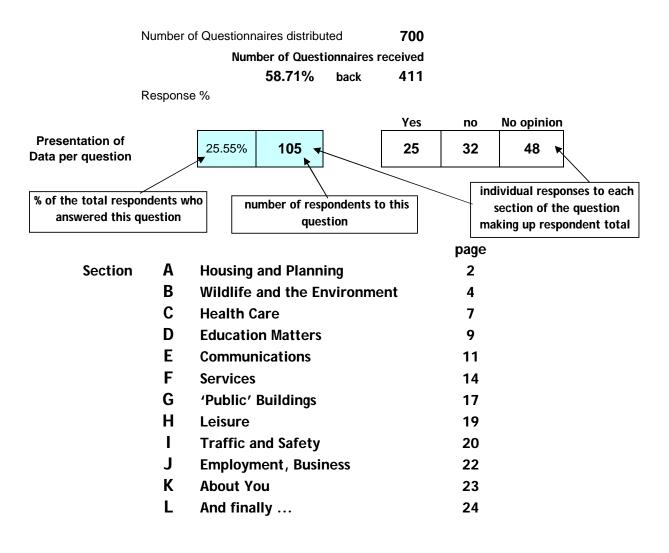
are available on the website: www.cradleyparishcouncil.org.uk/NDPSUB





THE RESULTS

The Steering Group would like to thank all who took part and contributed to supplying invaluable data from which the Parish Plan can be produced







SectionHOUSING AND PLANNINGAThere are proposals to build new dwellings in the Parish in the near future.

1 Do you think additional residential accommodation here should be:

89.29%	367	affordable, for local people to purchase or rent	
64.23%	264	rental homes including social housing	
72.02%	296	small or medium-sized family homes	
63.50%	261	executive homes	
65.45%	269	sheltered accommodation	
47.93%	197	no new building ?	

Yes	No	No Opinion
340	15	12
119	109	36
255	24	17
47	188	26
119	99	51
45	105	47

Are there any young people in your family who would like to remain in the village and have separate housing in Cradley and Storridge if they could afford it?

90.75% 373 Yes 52

2

288

Don't Know 33

3 If any new houses are built in the parish what sort of design should they be

			Yes	No	No Opinion
83.21%	342	traditional designs	298	6	38
62.04%	255	bungalow	150	45	60
57.91%	238	terraced	91	75	72
66.42%	273	eco build	182	34	57
58.64%	241	half-timbered style	115	57	69
78.59%	323	with own garage or off-road parking ?	296	5	22

No

4 Subject to local Planning authority's approval, where in the village may be suitable for various types of development

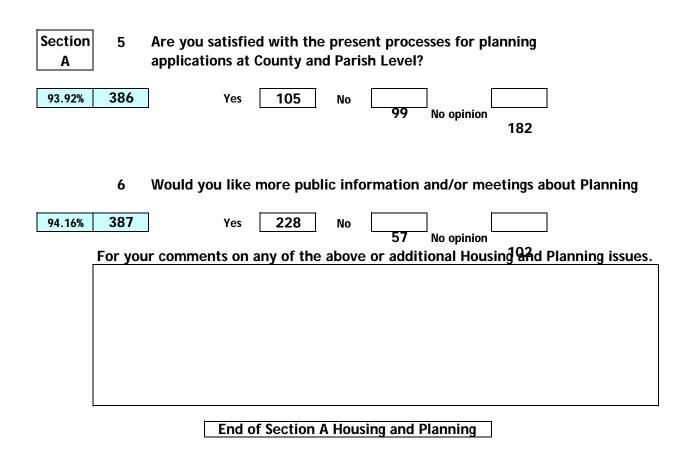
				where you	would pr	efer it to be	
			new low- cost or social housing	new doctors' surgery	more sports facilities	nursery for pre-school age children	no new housing
70.56%	290	field opposite St Katherine's	69	91	28	16	86
149.88%	616	next to new School	113	96	176	194	37
52.80%	217	behind Pixiefield/Chockbury	85	42	17	8	65
32.60%	134	opposite 'Taswold' Farm Storridge	49	6	9	5	65
39.42%	162	west of Westfield Lane/Bumpy Lane ?	38	12	14	9	89
		•	354	247	244	232	342
			24.95%	17.41%	17.20%	16.35%	24.10%

Please tick against the type of development the area
where you would prefer it to be

Section
Α













Section WILDLIFE AND THE ENVIRONMENT

В

Herefordshire Council proposes to introduce recycling collections from Cradley and Storridge on 2nd November 2009. The means of collection is to be by wheelie bin, once every fortnight. For those properties considered unsuitable for such collection, clear sacks will be made available for recycling clean food tins, drink cans, plastic bottles and containers, mixed paper and cardboard.

	1	Are you satisfied with the above proposals?					
96.84%	398	Yes 223 No 157 No opinion 18					
	2	If 'no', what sort of collection arrangements would you prefer					
		40 kerbside 39 doorstep					
		63 colour-coded bags 154 weekly					
		14 other ? please specify					
	3	Would you use recycling banks (clothes, bottles, newspapers, cans,					
		plastics) if they were made available in the parish?					
96.11%	395	Yes 327 No 47 Don't Know 21					
	4	If 'yes' where should they be sited? Please specify.					
	5	Do you consider community composting a sensible option for the villages?					
91.48%	376	Yes 154 No 131 No opinion 91					
	6	If 'yes' where should this amenity be available? Please specify.					
	7	Has the house you live in suffered from flooding in the last 10 years because of:					
	ſ						
3.16%		13 river/stream overflow					
8.03%		33 field run-off					
2.19%		9 sewers overflowing					
9.00%		37 road run-off (drains or ditches unable to cope) ?					

323 not suffered from flooding

Section В

78.59%





Section B	8	Would you support measures to put pressure on Herefordshire Council to minimise flood risk in Cradley and Storridge
98.54%	405	Yes 341 No 19 No opinion 45
	Issues H	nave been raised about public rights of way in both Cradley and Storridge.
	9	A change to the existing network: do you think it would be a benefit to the Parish if Pixiefields Lane were changed from public road to Bridle Path?
92.94%	382	Yes 69 No 125 No opinion 188
	10	Are there other improvements to rights of way that you can suggest, subject to landowner agreement? Please specify.
	11	Street Lighting: would you like to see more street lighting in the parish?
97.32%	400	Yes 69 No 280 No opinion 51
	12	Are you satisfied with the upkeep of footpaths, signposts, and stiles?
96.59%	397	Yes 225 No 106 No opinion 66
	13	Dog mess: Would you support the provision of dog litter bins in the parish?
96.11%	395	Yes 239 No 89 No opinion 67
	14	If 'yes' where would you like them located? Please specify.
	There i	s increasing local and national interest in environmental issues.

15 Would you support any of the following initiatives to improve the local environment; Yes No No Opinion

			Yes	NO	No Opinion
87.35%	359	create wildlife-friendly habitats	287	25	47
86.37%	355	create an area for allotments	256	39	60
89.05%	366	better hedgerow management	301	15	50
85.40%	351	more sensitive verge management	273	17	61
87.83%	361	management of rivers/streams	297	14	50
85.40%	351	create village pond	149	116	86
81.75%	336	local volunteer schemes ?	211	18	107
Section		-			
В					





16

Section B

Do you think that Cradley Parish Council should support and promote community involvement in any of the following climate change initiatives?


88.81%	365	wind turbines	-
87.10%	358	solar panels	1
84.91%	349	water turbines on the brook	-
83.70%	344	geothermal heat exchange systems ?	1

te enange initiatives.						
Yes	No	No Opinion				
117	181	67				
258	44	56				
165	107	77				
182	56	106				

17 Would you be prepared to be directly involved in developing an environmental action plan for the parish?

87.59% 360 Yes 70 No 208 No opinion 82	_			on on on on on a			parisin.		
		87.59%	360	Yes	70	No	208	No opinion	82

For your comments on any of the above or additional issues about Footpaths, Wildlife and the Environment.



Section B





Section HEALTH CARE

С

Cradley surgery offers a wide range of medical services, including diabetic clinics, monthly dermatology sessions, maternity and child health surveillance, minor surgery, family planning advice, emergency contraception, heart disease prevention, 'flu injections and foreign travel advice.

	1	Are you satisfied	d with th	e quality	y and va	ariety of t	he servi	ces provided	?
96.11%	395	Yes	351	No					
		-			6	No opinion	1	-	

This selection of services is restricted by the size of the present building. So, although physiotherapy, chiropody and counselling, for example, can be arranged through the surgery, they can only be provided in Ledbury where there is more space.

2 Are there additional services which you would like to see available in the Parish to patients? Please specify

Demand for these services has increased to a point where, within the next 5 - 7 years, it is likely that a new surgery will have to be built on a larger site.

3 Would you be in favour of such a move if the site chosen were to be in Cradley?

95.38%	392	Yes 328 No
	4	26 No opinion 38 If a new surgery could only provide a broader range of services by combining with another larger village, would you be prepared to travel beyond Cradley or Storridge to take advantage of these?
92.46%	380	Yes 71 No 261 No opinion 48
	-	v Support Group, a volunteer organisation, offers, among other things, otion delivery service, and a home to hospital service.
	5	Have you ever used it?
98.30%	404	Yes 38 No 366
	6	Are you involved in the work of this group as a volunteer?
95.62%	393	Yes 25 No 368
Section C		





Section						
С	7	Would you be w work?	illing to p	orovide (occasiona	I volunteer help to make that
83.21%	342	Yes	85	No	257	

For your comments on any of the above or additional issues about health Care.



End of Section C health Care

Section C





Section EDUCATION MATTERS

D Cradley Primary School is maintained by Herefordshire Council in buildings provided by the Church of England, which also nominates the majority of members of the school's governing body. The school's aim to serve the community is important for all residents of the parish, not just parents present and past.

1 As a parent of a child <u>currently</u> at the school or who has attended the school, which factors influenced you to choose the school ?

			1	2	3
18.98%	78	Location in the village	64	6	8
16.55%	68	esign and quality of buildings		16	29
18.00%	74	General reputation	45	23	6
16.06%	66	Published reports and test results	22	27	17
16.55%	68	Quality of teaching	45	17	6
16.79%	69	Management and governance	26	24	19
16.06%	66	Help for special needs	9	13	44
16.30%	67	Out of school activities	17	22	28
16.06%	66	Status as a Church school	17	24	25
19.22%	79	Local community involvement	33	25	21
15.82%	65	Size of classes	40	18	7
0.00%	0	Other	0	0	0

(1=strong influence,2=some influence,3=no influence)

2 As a parent in the parish who chose <u>not</u> to send your child to Cradley School, which factors influenced you to choose another school ?

(1=strong influence,2=some influence,3=no influence)

			1	2	3
5.11%	21	More convenient	4	1	16
4.62%	19	Design and quality of buildings	2	5	12
5.11%	21	General reputation	15	3	3
4.38%	18	Published reports and test results	6	5	7
4.87%	20	Quality of teaching	12	3	5
4.62%	19	Management and governance	12	3	4
4.87%	20	Help for special needs	4	2	14
4.87%	20	Out of school activities	7	2	11
4.62%	19	Cradley's status as a Church school	2	2	15
4.38%	18	Local community involvement	2	0	16
5.11%	21	Size of classes	8	4	9
4.14%	17	Presence of pre-school group elsewhere	2	1	14
0.00%	0	Other	0	0	0

Section
D





Section	3	As a member of the community, what is your perceptio	n of how	well the	e
D		school is doing			
		(1=very well,2=m	derately,	3=poorly)	
			1	2	3
66.67%	274	Buildings and design	218	47	9
64.48%	265	General reputation	208	51	6
55.72%	229	Published reports and test results	174	53	2
52.80%	217	Management and governance	131	76	10
54.26%	223	Use by groups, clubs and other activities	119	90	14
52.80%	217	Community involvement	103	100	14
1.70%	7	Other ?	3	2	2

Efforts have been made to bring new pre-school facilities to Cradley.

	4	Would you supp	ort this?		
73.97%	304	Yes	213	No	

5 If Yes, how keen would you be that such facilities were located and managed as follows

6

No opinion

85

(1=very keen,2=quite keen,3=not keen)

			1	2	3
50.36%	207	On the campus of Cradley School, run by the school	150	38	19
41.85%	172	On the campus of Cradley School, run by a private provide	e 51	77	44
39.42%	162	At either Cradley village hall or Storridge village hall	29	58	75
34.55%	142	At another site run by a private provider	9	35	98
0.49%	2	Other ?	2	0	0

6 If the following were available locally would you use them

			Yes	Maybe	No
77.62%	319	Evening classes	113	139	67
74.45%	306	Adult education	89	135	82
75.91%	312	Talks, lectures or discussion groups	87	157	68
69.83%	287	Use of school for more community activities	98	146	43
59.12%	243	Activities for young people	83	39	121
1.46%	6	Other ?	3	1	2

For your comments on any of the above or additional Education issues.

Section	
D	End of Section D Education





95.86%

Section COMMUNICATIONS

The Cradley, Mathon and Storridge Newsletter Ε

Do you subscribe to, or see, the Newsletter? 1 394

349

Yes

No 45

What do you find interesting in i (1=very interested,2=moderately interested, 3=not interested) 2

Г

1

97

....

...

. .

			1	2	3
75.67%	311	rector's letter	97	145	69
74.94%	308	church notices	86	134	88
80.29%	330	advertisements	154	162	14
87.35%	359	to keep in touch with what's going on	277	77	5
2.68%	11	other ?	10	1	0

3 What else would you like to see in it:

			Yes	NO	No opinion
70.80%	291	more personal articles	149	44	98
70.32%	289	correspondence	174	33	82
72.99%	300	points of view	198	33	69
66.18%	272	more 'secular' emphasis	65	66	141
2.92%	12	other ?	6	0	6

The Reporter

5

6

4 Do you receive the Parish Council's quarterly publication, the Cradley and Storridge Reporter which should go to every house in the parish?

396 96.35%

Yes 264 132 No

85.40% 351 Is the publication of importance to you? 193 Yes No 61 No opinion

How successful is it in letting you know what the Parish Council is doing? (1=very successful, 2=quite successful, 3=not

		()			
			1	2	3
74.21%	305		85	161	59

7 What else would you find helpful in it:

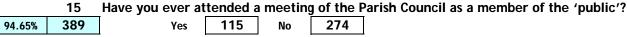
			Yes	No	No opinion
70.32%	289	Useful numbers	218	10	61
63.75%	262	a letters page	132	40	90
65.69%	270	more interviews with local people	128	51	91
72.02%	296	matters of local concern - flooding; footpaths	257	2	37
68.37%	281	'how to ' -make planning applications, get road	219	13	49
0.97%	4	other ?	1	0	3
Section					
Е					





Section												
Ε	Village	Websites a	at www.	.cradley	.org.uk							
	8	Do you kno Parish as a			s a webs	ite which	n covers	the gen	eral in	terest a	nd acti	vities of the
00 (70)	205		Г		ı	105	Т					
93.67%	385		Yes	250	No	135	1					
	9	Have you e	ever ha	d cause	to use it	?						
89.78%	369		Yes	117	No	252]					
	10	lf yes, how	v often	have yo	u used it	t ?						
0.00%]	0 w	eekly									
0.97%		4 m	nonthly									
27.98%		115 oc	ccasiona	ally								
		(1	i=excelle									
31.63%	130		1 3	2 45	3 61	je,4=poor) 4 21						
31.63%	130 12	Which of t	1 3	2 45	3 61	4 21		Parish v	vebsite	provide	e	
31.63%			1 3	2 45	3 61	4 21		Parish v	vebsite	provide Yes	e No	No opinion
31.63% 67.88%			1 3 these se	2 45 ervices v	3 61	4 21		Parish v	vebsite	-		No opinion 40
	12	Which of t	1 3 these se	2 45 ervices v ation	3 61 vould yo	4 21		Parish v	vebsite	Yes	No	-
67.88%	12 279	Which of t	1 3 these se informa se goods	2 45 ervices v ation s or servi	3 61 vould you	4 21 u like to		Parish v	vebsite	Yes 235	No 4	40
67.88% 66.18%	12 279 272	Which of t to provide to advertis give notice opportunit	1 3 these se informa se goods e of soci ies to s	2 45 ervices v ation s or servi ial and c hare tho	3 61 vould yo ices ultural ev ughts, id	4 21 u like to vents eas and c	see the l		-	Yes 235 168 236 149	No 4 42	40 62
67.88% 66.18% 67.40%	12 279 272 277 262 250	Which of t to provide to advertis give notice opportunit	1 3 these se informa se goods e of soci ies to s	2 45 ervices v ation s or servi ial and c hare tho	3 61 vould yo ices ultural ev ughts, id	4 21 u like to vents eas and c	see the l		-	Yes 235 168 236	No 4 42 4	40 62 37
67.88% 66.18% 67.40% 63.75%	12 279 272 277 262	Which of t to provide to advertis give notice opportunit	1 3 these se informa se goods e of soci ies to s	2 45 ervices v ation s or servi ial and c hare tho	3 61 vould yo ices ultural ev ughts, id	4 21 u like to vents eas and c	see the l		-	Yes 235 168 236 149	No 4 42 4 48	40 62 37 65
67.88% 66.18% 67.40% 63.75% 60.83%	12 279 272 277 262 250 4	Which of t to provide to advertis give notice opportunit	1 3 these se informa se goods e of soci ties to sl her loca	2 45 ervices v ation s or servi ial and c hare tho	3 61 vould yo ices ultural ev ughts, id	4 21 u like to vents eas and c	see the l		-	Yes 235 168 236 149 202	No 4 42 4 48 6	40 62 37 65 42
67.88% 66.18% 67.40% 63.75% 60.83%	12 279 272 277 262 250 4	Which of t to provide to advertis give notice opportunit links to oth other ?	1 3 these se informa se goods e of soci ties to sl her loca	2 45 ervices v ation s or servi ial and c hare thou l sites (s	3 61 vould you ices ultural ev ughts, id school, sp	4 21 u like to vents eas and c ports, vill	see the l	parish į	olan)	Yes 235 168 236 149 202 2	No 4 42 4 48 6	40 62 37 65 42
67.88% 66.18% 67.40% 63.75% 60.83%	12 279 272 277 262 250 4 The Pa	Which of t to provide to advertis give notice opportunit links to oth other ?	1 3 these se informa se goods e of soci ties to sl her loca	2 45 ervices v ation s or servi ial and c hare thou l sites (s	3 61 vould you ices ultural ev ughts, id school, sp	4 21 u like to vents eas and c ports, vill	see the l	parish į	olan)	Yes 235 168 236 149 202 2	No 4 42 4 48 6	40 62 37 65 42
67.88% 66.18% 67.40% 63.75% 60.83% 0.97%	12 279 272 277 262 250 4 The Pa 13 389	Which of t to provide to advertis give notice opportunit links to oth other ?	1 3 these set information se goods e of soci ies to si her loca n do you a lot	2 45 ervices v ation s or servi ial and c hare thou hare thou a sites (s	3 61 vould you ices ultural ev ughts, id school, sp ibout the a little	4 21 u like to vents eas and c ports, vill	see the l ppinions age hall,	parish p	olan)	Yes 235 168 236 149 202 2	No 4 42 4 48 6	40 62 37 65 42
67.88% 66.18% 67.40% 63.75% 60.83% 0.97% 94.65%	12 279 272 277 262 250 4 The Par 13	Which of t to provide to advertis give notice opportunit links to oth other ?	1 3 these se informa se goods e of soci ties to sl her loca n do you a lot	2 45 ervices v ation s or servi ial and cu hare thou il sites (s u know a 55 v about i	3 61 vould you ices ultural ev ughts, id school, sp ibout the a little	4 21 u like to vents eas and c ports, vill	see the l ppinions age hall,	parish p	olan)	Yes 235 168 236 149 202 2	No 4 42 4 48 6	40 62 37 65 42
67.88% 66.18% 67.40% 63.75% 60.83% 0.97%	12 279 272 277 262 250 4 The Pa 13 389	Which of t to provide to advertis give notice opportunit links to oth other ?	1 3 these set information se goods e of soci ies to si her loca n do you a lot	2 45 ervices v ation s or servi ial and ci hare thou il sites (s <u>u know a</u> 55 v about i mouth	3 61 vould you ices ultural ev ughts, id school, sp ibout the a little	4 21 u like to vents eas and c ports, vill	see the l ppinions age hall,	parish p	olan)	Yes 235 168 236 149 202 2	No 4 42 4 48 6	40 62 37 65 42

25.30%		104	notice boards		
4.14%		17	website		
44.04%		181	the Reporter		
17.76%		73	other?	please specify	
	15		u over attende	d a meeting of the l	Parish Council as a member of the 'nublic'?







Section		
E	16	Do you think the Parish Council successfully represents your interests?
93.43%	384	Yes 136 No 59 no opinion 189
	17	Does the Parish Council do a good job in publicising its decisions and activities ?
95.62%	393	Yes 171 No 77 no opinion 145

For your comments on any of the above or additional Communication issues.



Section E



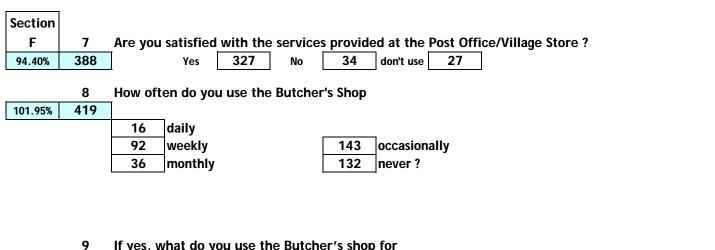


Section	SERVI	ICES
F		
	Public :	Transport
	1	How often do you use local bus services
98.78%	406	7 daily
		22 weekly 75 occasionally
		29 monthly 273 never ?
	2	Would you consider local bus services to be adequate for your needs?
89.05%	366	Yes 68 No 168 No opinion 130
071001		
	3	Would you like to see any of these improvements/changes to the bus services
		in the area
38.20%		157 routes please specify
28.71%		118 timetables
6.57%		27 cost
10.71%		44 reliability
4.87%		20 disability access
2.92%]	12 other? please specify
	4	Would you use the bus services more if they
15.09%		62 were at peak work times
38.44%		158 went to more places
13.87%		57 stopped at more places
8.27%		34 were more reliable
4.87%		20 other? please specify
	1	
	Post Of	ffice and Stores and Butcher's
	5	How often do you use Post Office/ Village Store
100.24%	412	
	1	103 daily
		154 weekly 87 occasionally
		37 monthly 31 never ?
	6	What do you use the Post Office/Village Store for
		8 major shopping
		296 occasional shopping
		255 newspapers
		123 lottery
		335 postal services
Section		65 other ? please specify

Section F







-		
	255	neat
	82	egetables
	86	eneral groceries
	38	ther? please specify

Voluntary Organisations

There are a large number of voluntary organisations in the Parish including; art group; bridge; Christians together; church bell ringers; Evergreens; friends of Cradley school; gardening club; heritage group; Mothers' union; neighbourhood watch; pilates; scout group; sports club; sheepdog trials; support group; tennis club; toddler group; village players; walking group; women's institute; youth group.

11 Would you like to see any of the following provided in the Parish

			Yes	No	No opinion
74.94%	308	drop-in centre for informal meeting	88	64	156
77.86%	320	coffee shop	138	62	120
72.26%	297	community space for plays	102	51	144
73.97%	304	concerts and large gatherings	99	69	136
71.78%	295	skate/bike park	93	83	119
3.16%	13	other? please specify	11	0	2

12 Would you or anyone in your family be prepared to volunteer some time to help one or more of these facilities.

80.78% 332


Yes 93

No 239

Section
F







Section F





'PUBLIC' BUILDINGS Section

2

G

There are three church buildings in Cradley and Storridge, St James', Cradley, St John the Baptist, Storridge, the Countess of Huntingdon Chapel.

			Yes	No	No opinion
			163	NO	
85.16%	350	as a facility for children's groups	254	27	69
81.51%	335	a meeting place for members of other faiths	176	67	92
87.35%	359	a venue for concerts and plays	290	21	48
85.16%	350	coffee mornings	258	29	63
2.43%	10	other? please specify	6	0	4

1 Would you support a proposal to use any of them for purposes other than worship;

2	If the church organisations were willing to make their buildings more available for 'public use' would you be prepared to make a contribution to their upkeep and management?
87.59% 360	Yes 124 No 134 No opinion 102
3	Under the same conditions, would you be prepared to volunteer your time to help run some of these activities?
84.91% 349	Yes 74 No 196 No opinion 79

In Cradley village hall, the following are available for the use of residents; a 'Community Access Point' with computers, projectors and cameras ; a resource centre with photocopying, scanning, internet access; a heritage centre; hall for functions, wedding receptions and meetings.

	4	Are you aware of the range of these facilities on offer?
95.62%	393	Yes 299 No 83 No opinion 11
	5	Are you likely to make use of them in the future?
93.19%	383	Yes 177 No 135 No opinion 71
	Storrid	ge Village Hall is well equipped for social occasions and public meetings.

	6	Are you aware o	f the rar	nge of th	ese faci	lities on o	ffer?
93.43%	384	Yes	251	No	119	No opinion	14

What other events or activities would you like either of these venues to provide? 7

please specify

Section G
G





Section

G Cradley, Storridge and Mathon Royal British Legion and Social Club, a licensed premises, hosts a range of social opportunities including films, bingo, quiz nights and skittles.

	8	Are you aware that the Club is open to all and not merely ex-service personnel?
97.08%	399	Yes 319 No 80
	9	What other activities would you like to see happening at the 'Legion'?
		please specify
	10	Are you likely to attend the 'Legion' in the future?
93.67%	385	Yes 162 No 145 No opinion 78

The Church Lane, St James's church and its lawn and the village hall form a natural village centre; this could be designated as a new Village Green.

11 Would you like to see this area and its buildings used for:

		_		Yes	No	No opinion
90.02%	370	village fetes		326	9	35
87.83%	361	local market		297	21	43
85.40%	351	exhibitions		284	15	52
83.21%	342	bring and buy		246	35	61
81.51%	335	youth activities		229	32	74
1.95%	8	other?	please specify	7	0	1

12 Which of the following 'whole village events' would you be likely to attend:

	 	· ···· · ·····························
80.05%	329	annual fete
56.69%	233	music festival
33.33%	137	village walk
19.71%	81	scarecrow competition
61.07%	251	open gardens
47.45%	195	produce show
4.14%	17	other? please specify

For your comments on any of the above or additional public buildings issues.

Continu		
Section		
G	End of Section G Public Buildings	





ってしいしい	LEISU	IRF	
Н		III and netball are already available on the ground adjacent to the school. To develo	n thas
		unities further the Sports Club needs full-size pitches and a pavilion for changing, soc	-
		nd other uses.	iai
	-		
	1	Would you be in favour of such a development?	
92.94%	382	Yes 288 No 25 No opinion 69	
	2	Do you consider that the present site, extending into the adjacent field, would be sui that?	itable f
91.00%	374	Yes 249 No 15 No opinion 110	
	3	If your answer is 'No' can you mention any other site in the parish which you would li to see developed for sports facilities?	ike
		please specify	
35.04% 30.66%	4	What other adult and sports facilities would you like to see provided in the village 144 cricket 126 bowls 25 crienteering	
8.52%	-	35 orienteering	
26.76%		110 swimming	
8.03%		33 other? please specify	
	Cradlev	y and Storridge, with the advantage of local beauty and natural facilities, could devel	lon its
	-	ces as a tourist attraction.	ю р 110
	5		
	5	Would you welcome initiatives to develop the tourist potential of the parish?	
85.16%	350	Would you welcome initiatives to develop the tourist potential of the parish? Yes 183 No 90 No opinion 77	
85.16%			
85.16%			
85.16%	350	Yes 183 No 90 No opinion 77	nion
	350	Yes 183 No 90 No opinion 77 Would you support the development of any of the following in the Parish	nion
	350 6	Yes 183 No 90 No opinion 77 Would you support the development of any of the following in the Parish Yes No No opin	nion
76.64% 84.18%	350 6 315	Yes 183 No 90 No opinion 77 Would you support the development of any of the following in the Parish Yes No No opinion a camp site 102 157 56	nion
76.64%	350 6 315 346	Yes 183 No 90 No opinion 77 Would you support the development of any of the following in the Parish Yes No No opinion a camp site 102 157 56 walking trail 278 29 39	nion
76.64% 84.18% 78.35%	350 6 315 346 322	Yes 183 No 90 No opinion 77 Would you support the development of any of the following in the Parish Yes No No opinion a camp site 102 157 56 walking trail 278 29 39 mountain bike trail 138 131 53	nion
76.64% 84.18% 78.35% 79.81%	350 6 315 346 322 328	Yes 183 No 90 No opinion 77 Would you support the development of any of the following in the Parish Yes No No opinion a camp site 102 157 56 walking trail 278 29 39 mountain bike trail 138 131 53 annual music/drama/food festival 225 39 64	
76.64% 84.18% 78.35% 79.81% 82.97%	350 6 315 346 322 328 341	Yes183No90No opinion77Would you support the development of any of the following in the ParishYesNoNo opiniona camp siteYesNoNo opinion102157a camp site2782939walking trail13813153mountain bike trail13813153annual music/drama/food festival2253964open garden weekends291941	

Section		
н	End of Section H Leisure	





I

Section TRAFFIC AND SAFETY

3

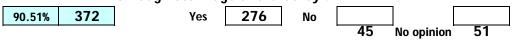
There are specific areas in the Parish which are often considered to present issues of road safety for pedestrians.

1	Have you been affected by or witnessed incidents within the parish involving near
	misses or collisions/accidents at the following locations:
	165 A4102 through Storridge to Parish boundary

	40.15%	165	A4103 through Storridge to Parish boundary		
	4.87%	20	4103 children crossing from school bus to Birchwood Road		
ſ	17.76%	73	34220 Stony Cross to Farleys		
Ī	27.98%	115	ight turn to Bromyard Road at top of Ridgway Cross		
Ī	27.25%	112	Cradley Village Lane between the school and the post office		
	14.11%	58	other? please specify		

Ways in which the risk of danger to pedestrians or other traffic might be minimised.

2 Would you support any proposal to mark double white lines on the A4103 through Storridge and Cradley ?



Which of these measures to improve road safety would you wish to support within the village of Cradley

		1	Yjeşs	2 №0	No opjnion
75:62%	398	FBSECHAHOOFING	48	213	35
69.83%	287	chicanes	52	193	42
79.08%	325	speed cameras	140	157	28
83.21%	342	reducing speed limit	229	78	35
71.78%	295	neighbourhood speed watch	113	128	54
81.51%	335	re-route HGVs	262	44	29
76.89%	316	safe routes to school	244	24	48
74.21%	305	additional street lighting	59	200	46
68.61%	282	village gateway at entrances to village	87	121	74
5.11%	21	other?	19	2	0

4 What do you think of the maintenance of road surfaces in the parish?

-		
(1=very	good,2=good,3=average,4=poor)

<u> </u>	, ,		<u>, , , ,</u>
1	2	3	4
1	35	172	184

5 What do you think of the maintenance of road verges, ditches and drains? (1=very good,2=good,3=average,4=poor)

1	2	3	4
0	33	172	186

Section	ĺ
Ι	

95.13%

95.13%

391

391



Appendi	1	
Section		
	6	Would you support the Parish Council in employing someone to maintain ditches
		drains and repair potholes with a grant from Herefordshire council?
95.13%	391	Yes 348 No 22 No opinion 21
Γ	For y	our comments on any of the above or additional Traffic and Safety issues.

End of Section I Traffic and Safety







Section EMPLOYMENT, BUSINESS AND AGRICULTURE J

There are opportunities for small business development in the Parish.

1 Would you like to see more employment opportunities here in

			Yes	No	No Opinion
83.45%	343	agriculture	257	12	74
77.62%	319	light manufacturing	163	75	81
82.97%	341	craft workshops	247	22	72
74.94%	308	technology	156	44	108
72.51%	298	retail	103	99	96
76.64%	315	tourism	169	63	83
73.72%	303	catering	140	61	102
1.70%	7	other ?	2	0	5

What type of business do you think best suits the parish: 2

			Yes	No	No Opinion
84.18%	346	agriculture	315	6	25
67.64%	278	light manufacturing	144	79	55
79.32%	326	craft workshops	264	17	45
68.13%	280	technology	136	51	93
63.02%	259	retail	64	118	77
72.26%	297	tourism	169	64	64
64.96%	267	catering	121	71	75
1.46%	6	other?	2	0	4

3 Would you support the provision of work/living units to provide employment opportunities in the parish?

89.29%	367	Yes 198 No 78 No opinion 91
	4	If 'yes', which of the following sites would be most suitable for them
26.28%		108 the field behind Pixiefields
14.36%		59 at the bottom of the Leys
3.89%		16 other? please specify
90.27%	5 371 For you	Would you support the principle of converting derelict farm buildings for light industrial use? Yes 250 No 67 No opinion 54 ar comments on any of the above or additional Employment, and Business issues.
Section		
J		End of Section J Employment & Business



Section ABOUT YOU K Please answer these questions about yourself

	1	Which	part of the parish do you live in ?		
85.89%	353	45	Bosbury Road	8	Churchfields
		19	Pixiefields	6	Rectory Lane
		4	Credenleigh	14	village street to Brookside
		22	Oaklands	20	village street
		21	Huntingdon	13	the Leys
		14	Fincher's corner to Kingsbridge	20	Buryfields
		8	King's Orchard	10	Vinesend
		9	Birchwood	47	A4103 Storridge to Cradley Hall Farm
		19	Bromyard Road	9	Halesend
		9	Nupend	8	Coombe Lane
		18	Cowleigh Road	10	the Barrow

2 If you moved to Cradley or Storridge what brought you here (please tick all that apply)

	αρριχ	
17.52%		employment
56.69%	233	attractive area to live
15.09%	62	retirement
15.82%	65	family connections
9.00%	37	other? please specify

	3	Do you						
21.90%		90	work from home					
6.81%		28	work within the parish					
10.71%		44	vithin 5 miles of the parish					
19.95%		82	vithin 20 miles of the parish					
13.63%		56	further than 20 miles					
24.57%		101	not employed					
13.63%		56	other? please specify					

If there is anything that you feel has not been covered in the questionnaire please write your







Section AND FINALLY.....

L

PLEASE NOTE THAT NO LINK WILL BE MADE BETWEEN YOUR NAME AND YOUR ANSWERS TO THE QUESTIONS IN THE QUESTIONNAIRE

There are a number of instances here where you are specifically asked if you would be prepared to give your time/expertise in helping to run voluntary groups or activities for the benefit of the people of the parish. If you have answered 'yes' to any of these, would you please record here your contact details so that we can put you in touch with the organisation concerned:

Name		Tel No	
Email]	
	Interest group(s)]
]
]

Some of the issues identified here are more complex than a series of short answers can tackle effectively. For some time, and in anticipation of this questionnaire, discussion groups have already been examining these and their work is reflected in the questions which feature above. When the questionnaire process is complete and before the Plan is finally completed, we shall wish to develop our findings further in research/focus groups; to give everyone who wishes an opportunity to contribute in this way, you are asked, if you are interested, to record below your contact details and we will get in touch with you directly.

Name Tel No

For further information, please see cradleyandstorridgepp.org.uk







NDP Survey 2014			SURVEY	SUMMA	RY					
					Responde	nts	74			
Ques	tion									
1	How do	you want	Cradley & S	storridge to	develop?	Examples may I	be:			
	1.1	As a Dormitory Village where most people live and commute. Responded							onded	
		Y	16	Ν		N/O		Of total	21.62%	
	1.2	As a Self-co	ontained co	ommunity v	vith shops,	facilities and em	nployment			
		Y	38	Ν	13	N/O	7	Of total	78.38%	
	1.3	Continue t	o develop a	is it is now.				-		
		Y	34	Ν	10	N/O	6	Of total	67.57%	
2		Do you thir	k the Settle	ment Boun	dary should	be changed and	if so how?		<u></u>	
		Y	22	Ν	29	N/O	10	Of total	82.43%	
3	How sho	ould housing	developme	nt be mana	ged within	Cradley? (Tick all	that apply.)		ļļ	
		-	e percentage		•	,				
		Y	33		-			Of total	44.59%	
	3.2	Infill sites be	etween exist	ting develop	ments.					
		Y	45	Of total 60.81%						
	3.3	Developme	nt / conversi	on of existir	ng premises					
		Y	52					Of total	70.27%	
	3.4		on on smalle	est number (of sites i.e. o	create housing es	tates.			
		Y	14					Of total	18.92%	
	3.5	-	new builds	across villag	je area.					
		Y	37					Of total	50.00%	
4	Does you				-	o need specific po				
-		Y	9	N	8	N/A	7	Of total	32.43%	
5	How Im		to protect	the enviroi	nment thro	ugh the plannin	ig process?			
		0								
		Ĩ	1							
		2								
		3	4							
		4	9							

5 60

Of total 100.00%





7

6 With respect to facilities within the parish:

vvitii	i copecti to i		unit une pa	11311.						
6.1	Do you thin	Resp	Responded							
	Y	73	Ν		N/O	1	Of total	100.00%		
6.2	Do you think it important to retain a Dispensary?									
	Y	72	Ν		N/O	2	Of total	100.00%		
6.3	Do you think that a Post Office facility is essential?									
	Y	62	Ν	5	N/O	5	Of total	97.30%		
6.4	Do you thin	k the village	would bene	efit from a d	esignated a	rea for commu	nity use	<u> </u>		
	Y	47	Ν	8	N/O	16	Of total	95.95%		
What	improvem	ents to the	local high	way netwo	rk would b	e beneficial to	theParish a	?		
7.1	Gated Acce	ess	-	-						
	Y	13	Ν	36	N/O	10	Of total	79.73%		
7.2	Speed ram	ps								
	Y	17	Ν	42	N/O	4	Of total	85.14%		
7.3	Lower spe	ed limits			-	-	-			
	Y	41	Ν	19	N/O	7	Of total	90.54%		
7.4	More pavements where needed									
	Y	43	Ν	19	N/O	7	Of total	93.24%		
7.5	Pedestrian	crossings			-					
	Y	16	Ν	47	N/O	4	Of total	90.54%		
7.6	Improved	<u> </u>	-							
	Y	27	Ν	21	N/O	13	Of total	82.43%		



Appendix 3: 2015 NOP Q	uestionnaire &	results
------------------------	----------------	---------

	Cradley Paris	Cradley Parish Council NDP Questionnaire Sept 2015							
	Summary	Total Re	spondents	301	Paper	231	Online	70	
		Yes	No	No Opinion	No Answer	Totals			
Do you want provision in the NDP for a second shop and/or café in addition to the Butchery and General Stores?	Question 1	153	116	24	8	301			
Do you want provision in the NDP for new sports pitches with car parking?	Question 2	182	55	63	1	301			
Do you want the NDP to keep the area pften referred to as the "Strategic Green Gap" between East and West Cradley as an area free from development?	Question 3	211	57	26	7	301			
Do you want the NDP to make restrictions on the size in terms of housing numbers of future housing	Question 4	270	16	14	1	301			
If yes to Q4, please indicate below what you would consider as an acceptable size for a housing development?	Question 5	1 to 3	3 to 5	5 to 10	over 10				
		70	65	107	25	267			
	Comments made	157							

Comments made on questionnaires can be viewed at www.cradleyparishcouncil/NDPSUB/quest%20results.htm

Distribution Code	and the second	Responses	By Area	l		Responses	By Area	
Oaklands	1000-1059	21	35.59%	Postal	1874-2323	68	15.08%	
Credenleigh	1060-1093	5	15.15%	extra		9	6.7	
Farleys	1094-1129	7	20.00%		total	301	22.72%	
Pixiefields	1130-1205	9	12.00%					
Bosbury Rd	1206-1255	10	19.23%				_	
Chockbury/Upper Westfields	1256-1293	12	32.43%					
Finchers Corner	1294-1377	33	39.76%					
Chapel Lane & Chapel Orchard	1378-1459	27	33.33%					
Huntingdon	1460-1513	15	28.30%					
		9	5.08%					
Buryfields	1514-1691							
Buryfields Old Cradley	1514-1691 1992-1881	69	43.40%					





YOUR PARISH COUNCIL IS HOLDING A PUBLIC DROP-IN SESSION ON



CRADLEY VILLAGE HALL , RECTORY LANE , CRADLEY

OPEN 12:00AM UNTIL 6:30 PM

ALL THOSE INTERESTED ARE WELCOME TO ATTEND AND MAKE THEIR VIEWS KNOWN



THIS IS PART OF CRADLEY NEIGHBOURHOOD DEVELOPMENT PLAN COMMUNITY CONSULTATION PROGRAMME





Settlement Boundary Meeting Analysis

Total Number of Response Maps completed: 30

Number of Responders: 32

Current Land Usage within established Domestic Curtilage:	No of Supporters	Including Owner
1. Garden of 'Stoney Villa'	24	Yes
2. Garden of 'The Elms'	10	Yes
3. Garden of 'Elms Bungalow'	10	Yes
4. Garden of 'Barratt's Cottage	3	No
5. Pavilion and garden of 'Church House'	5	Yes
Other Current Land Usage:		
 Land behind St. Katherine's beyond terrace wall 	2	No form
 'Morgan's Field' proposed location for 'Heart of the Village' 	5	No form
 Field beyond garden to 'Church House' 	2	No d uo
 Field beyond garden to 'Stoney Villa' 	2	No UMOUS
 Fields between gardens of Old Village Shop and Barratt's Cottage 	2	Yes Vor show
 Field, part of 'Stoddard's land proposed for Housing. 	2	No form
12. Development at 'Queenswood'.	3	No form
Other Suggestions:		
Remove Settlement Boundaries.	1	N/A



Appendix 5: Regulation 14 Notice

THINK Neighbourhood Development Plan

Your participation in the NDP is needed

community consultation March 9th -April 27th

www.cradleyparishcouncil.org.uk

Page 39

Appendi A BIC for the Future WHO CARES?

Your Parish Council is holding a Public Meeting

Cradley Village Hall

June 3rd 2015 Starts 7:30pm

WHY?

TO VIEW OUR LANDSCAPE ASSESSMENT SURVEY

TO ALLOW THE COMMUNITY TO CONTRIBUTE TO THE PROGRESS OF THE NEIGHBOURHOOD DEVELOPMENT PLAN

> TO LISTEN TO THE MERITS OR OTHERWISE OF OPTIONS FOR DEVELOPMENT

TO DISCUSS THE FUTURE OF CRADLEY OVER THE NEXT 15 YEARS

Also, See detailed plans at the "Options Bazaar" in CVH Thurs 4th June 12.00pm to 6.30 pm

It is YOUR Village monot a Developer's

Appendix 6a: Representations, Regulation 14 consultation March to April 2016

	Cradley Parish Coun Community Consulta	cil NDP tion Submissions and Responses		
No 1	Name	Policy reference & Comment 11 recreation	NDP Group Response	NDP Action
	Pat Edwards	East and West Cradley recreation areas should be treated independently and not in aggregate. Wording needs to be added to ensure that this is spell out for posterity.	. Your comment on the independent reference of each recreation ground looks valid and we will check with our planning consultant to assess the merits of inclusion in the final document	Proposals Map Amended to identify both recreation grounds.
		General Excellent document and well referenced to HUDP. Thank you	Thank you for your support	No change
2	Tom van Vuren	CSNDP3 There are quite a few underused or semi-derelict buildings, which could be re-used or which re-usage could be encourages. For example, the Crown(?) on Bosbury Road which als been an underused eyes ore for 20 years. Planning permission was not granted in the past - should this be reviewed? CSNDP8	CSNDP3: You have a valid point regarding the encouragement of developing under used buildings. We cover this in the NDP. Unfortunately the Parish Council at the moment do not have the powers to force owners into this plan of action merely support them Via the NDP and at the planning stage if the development to development to development to drive it.	No change
L		No building should be allowed in the Green Gap; this includes the proposed Heart of the Village. Once this space has even a single building on it, the case for further development will be significantly strengthened and there will be increased pressure from commercial developers to be allowed to build there.	CSNDP8: Thank you for taking the time to read and fully understand the NDP references to this particular matter and appreciating the possible future consequencies of our planning consultants advice	No change required
		CSNDP7 Further areas of flood risk should be considered, particularly flood due to run-off and poor drainage. Some of these points, such as in the correct of Bostbury Road near the surgery, or along Cowleigh Road lead to quite dangerous traffic aluations	CSNDP7: Your observations on the extra flooding problems caused by run off and flash flooding are valid and we will re-visit our flood risk document to ensure that these problems are addressed property	Detailed flood risk map included for areas of Flash Flooding
3	Daniel Whitehouse	Infill Housing Infill housing is a good idea as it does not increase the footprint, however, allows people to benefit from village life. I do, however, feel that this needs to be managed in terms of respect to the neighbours adjoining any proposed building	Inflil Housing: The normal planning constraints come into play in matters such as these and the Parish Council is always available to base their responses to planning applications on the observations of members of the community. The Planning dept have a very efficient method of allowing anyone to vice their observations on any planning application directly on line. You can access it through the Parish Council web site	No change
		I accept that 10 more properties are required, I also believe that we should not be 'bought' by developers with obviouse bribes such as a 'Community Vinyard'. Economy and Facilities	It is envisaged that the extra required housing would be met through infilling or "windfall" housing as laid out in the NDP. The NDP would of course offer more protection against developments above those wanted by the community in the questionnaire	Policy CSNDP2 amended: Planning applications permission will-be-granted for small scale development eithy within and adjacent to the settlement boundary in areas defined by the Landscape Assessment as having moderate is high capacity to accommodule residential development, and in accordance with the policies of the Herefordshile Core Strategy and other policies of this Plan, will be supported
		for the extra 10 units we should consider live/work units to allow other people to have their quality of life at home aswell as their place of work, this would also manage the transport issue the village experiences.	Economy and Facilities:Indeed your observation is already supported for encouragement in the NDP. The problem is that whilst the Parish Council can support such applications it is for the owners of property or land to come forward with the schemes for consideration	No change
		I am nor sure we have pushed BT hard enough for ensuring that we get broadband. For those people who run their businesses from home, this is their life line. The Parish Council need to work harder on this.	Communications: Whilst BT has updated their exchanges to fibre optic the last hurdle to faster broadband is converting the connections to each house (or business) to the exchanges. This unfortunately is in the hands of the individual ISP's who are reluctant to meet the costs involved in rural areas. The PC will continue to put on whatever pressure they can to resolve the problem	Para 9.5 amended: The parish's distance from major centres and the relatively poor quality of the roads leading to and from it make it even more important that IT connections are good. Continuous improvement of breadband in the parish consistent with national standards and plans will be a top priority, and the Parish Council will endeavour to secure the best possible connections.
4	Ruth Whitehouse	Same address same comments apply		
5 [6 [Graham Whitehouse Michael Sheriff	Same address same comments apply 7.6 Strategic Green Gap		
		As Heather Morgan has been generous enough to give to the community land it should be registered as such. The area subject to all normal planning constraints but if a majority want a facility for the community then it needs to be incorporated	The Strategic Green Gap has been in existence since 1998 and has always included Morgan's Field. The area was specified to prevent the coalescence of the two sections of the Village and maintain the natural beauty of the area	Proposale Map amended to rationalise the extent of the Strategic Green Gap, Annedde tot detining Strategic Gap: The formal identification in this Plan of the strategic gap has regard to Policy SSe of the HCS. This policy requires development proposales to conserve and enhance those environmental assets that contribute towards the county's development of the strategic strategic strategic strategic strategic proving the strategic strategic strategic strategic strategic proving where the gap between them constitutes a distinctive local characteristic and saster which would be encoded or tots by inagpropriate development in it. Policy CSNDPB amended -A Strategic Green Gap, depicted of the Proposale Map; a defined between east and west measures by required for agriculture and forestry purposes on to milliogue measures by required for agriculture and towards provide con- density in the strategicture of the strategicture.
l				
7	Michael Sheriff	5. Housing Having Attended the Church Sile Planning Meeting at the village hall i'm confused. Pixeleids Development, Whilst on hold is approved. Hereford have issued the housing requirement for Cradley until 2030 and we are only a few houses short-however, subject to an application being received, Church Sile propose a development for 30 plus house in an area outside of the Village Boundary in an area designated AONB and willdlie sensitive.1 don't see the requirement or the location works. Or am I missing something!	Housing: The NDP does not prevent anyone making a planning application and nor should it. What it does it to give a framework as desired by this community, within which planning applications must be considered 50 if the NDP asys no building development over 10 houses then the getting of approval over that number becomes much harder for developers.	No change
8	Heather Hughes	7.6 Strategic Gap		
		In section 3.1 it says that the council wishes "to continue to respect and reflect the views of its community" and so I was very disappointed to see that the whole of Morgan's Field is now to be included in the parcel of land referred to as the Strategic Gap. A large proportion of the community have slid that they would like to see a community shop built in the upper area of this field so generately offered to the village by the Murgan tamily for community use. Desite the council means to dery the community this possibility? I would like to seet made clear that Morgan's Field is not to be included included in the Strategic	The Strategic Green Gap has basen in existence since 1998 and has always included Morgan's Field. The area was specified to prevent the coalescence of the two sections of the Village and maintain the natural beauty of the area	Proposals Map amended to rationalise the extent of the Strategic Green Gap, Policy CSNDP3 amended: 'A Strategic Green Gap, depicted on the Proposals Map, is defined between east and west Cradley. Development in it, except for public open space, and that reasonably required for agriculture and forestry purposes or to mitigate flood risk, will not be supported.'
9	Elizabeth Gwyther	5.3 Settlement boundary		
		Why the strong desire to prevent coalescence of East and West Cradley? Having lived in the particle for nearly 30 years I have not previously been aware that local people defined the village in this way. We have always referred to the village as Cradley. It seems that his plan seeks to divide the village for some reason.	The reference to East and West Cradley in the NDP was used for identification purposes as there was a natural split of open countryside between the two sections. The prevention of coalesence coales and the section of the section	Proposale Map amended to rationalise the extent of the Strategic Green Gap. Amended studiening Strategic Gap: The formal identification in this Plan of the stategic gap has regard to Policy SSG of the HCS. This policy environment lasses that combine to works the county's distinctiveness, among them its settlement pattern and landscape. The parks of Cradely is unusual in Awing two settlements in such close proximity, where the gap between them constitutes a distinctive local chancebratics and baset which weals be ended or loss to jumppropriate depicted on the Proposale. Map, is defined between east and weat Cradely. Devolupment in it, second for public open space, and that reasonably required for agriculture and forestry purposes or to mitigate hood risk.
L		6.2 Policy CSNDP 4 This follows my previous comment relating to the determined attempt in this plan to create 2 villages rather than one. By choosing to keep a strategic gab between the newly designated "East" and "West" Cradley this effectively scuppers the Hear of the Village project. This project seeks to provide a community hub and is widely supported by members of the village and parksh. By insisting that no development should take place on the gap the plan gaes against the statement that the Parksh Council will support the provision of additional community facilities as it stops the Heart of the Village scheme in one simple step. What attemative provision for community facilities are suggested by the Parksh Council? Policy CSNDP 8	6.2 policyCSNDP 4: The assertion that the NDP is attempting to create two villages is not bourne out by the facts. As stated the references to east and west are used for identification and not an attempt to remain y desire to keep the gap class of development before they embanded on their scheme. So nothing has been introduced to "scupper" the project. The NDP is not there to define specific schemes but to present a framework for the development of the community until 2031 (and beyond) Any development to the requirements of the NDP and work within the framework. The Council does support the provision of cummunity facilities but within the definitions of the NDP	Amended policy CSNDP4: The Parish Council will support the retention of existing community facilities. The provision of additional community facilities will be supported where the precise use has been specified, the need justified, including assessment of impact on existing facilities, and a business plan submitted and where it can be demonstrated that the proposals are in accordance with the policies of the Herlendrichine Core Strategy and the other policies of this Plan.
		The Strategic Green Gap appears to be an admirable space when first considered. Yet, in this instance actually represents something quile different. Firstly, people do not normally refer to East and Viest Caralley spart from in this document. It seems that there is a clear intention to apil the village and create a new divide that did not easily envoluely. Notwithstanding this, the Heart of the Village project will be stopped completely. This requirement is too rigid.	Policy CNDP 8: Most of this is covered by the comments given to your comments 1.2,&.4	Proposale Map amended to rationalise the extent of the Strategic Green Gap. Amended text defining Strategic Gap: The formal identification in this Plan of the strategic gap has regard to Policy SS2 of the HCS. This policy requires development proposale to conserve and enhance those environmental isasks that contribute towards the county's depicted of Cadety is unsual in having two settlements in such close proximity, where the gap between them constitutes a distinctive local characteristic and asset which would be ended or tost by imappropriate development in . Policy CSNDP amended - X Strategic Green Gap, depicted on the Proposale Map, is defined between east and west Cradety. Development in it, accept for public open gapes, and that reasonably requires that the supported
		The stated aim is that "housing should be in sympathy with immediate surroundings and the character of the vilage as a whole". This is admirable but I would suggest that the Parish Council should not always fear setting any precedent and should seek to achieve this aim by using the design of today rather than looking for architecture that produces a pastiche form of an earlier era. Innovate modern architecture is prefericly capable of stilling well against the established form. Tradley needs to be a living, breathing, evolving village and not fixed in the past. The award winning small development at St Katherines is a refershing example of this.	Policy CSNDP2: The definition of ' in sympathy' is flexible enough to judge each application on it's morits. The Village of Cradley hosts a large range of properties and styles sitting sympathetically side by side. We will continue to support such a viewpoint which will we are sure meet your expectations. There will of course always be a difference of opinion in what is in "sympathy'	New policy CSNDP9 Design: Proposals for development which usine appropriate account of the Village Design Statement in terms of bulk and mass, sitting, design and materials, and which incorporate measures to neckuce energy consumption, will be supported. Proposals for high density of housing, such as the proposed in outline to Procelladds, will not be supported. Proposals for development individing attents of flood lighting will not be supported unless justified by overriding reasons of public safety.
10	Richard Harris	9.1 The statement that major improvements to the cad nativer, in the particle are unikely is not acceptable. The cod infrastructure is essentially unchanged alors the card restored, in the particle area in poor condition. No further developments should be approved until significant improvements are carried out. This is a serious health and safety issue. 10.6	9.1: We agree completely with your viewpoint on what is a statement of fact given to us by Herefordshire Council. Unfortunately the road network is even in its present deteriorating form still held by the County as adequate for future developments	Amended text section 0.1: For reasons of resources and landscape, major improvements to the read referent in the parents are unlikely, although the deterionating condition of references in the parents is an increasing concern.
L		High speed broadband is now available in the village, at least with 'last mile copper'. The NDP needs to be updated. Appendix 3: SD4	10.6: As the NDP is a document designed to meet the communities needs until at least 2031 such a fast changing situation based on todays technology cannot be defined accurately. Who knows what we will be using in 10 years time as updates happen daily. All we can commit to is supporting the communities ability to get the best solution available to it	Para 9.5 amended: The parish's distance from major centres and the relatively poor quality of the road's leading to and from it make it even more important that. It connections are good. Continuous improvement of broadband in the parish consistent with national standards and plans will be a top priority, and the Parish Council will endeavour to secure the best possible connections.
		Logenita's surv Lan find no mention of the long standing parish sewerage problems in the NDP except for this Appendix heading. For many years the sewerage pumping stations in the parish have been overwhetmed after heavy rain, discharging raw sewerage not the roads and Cradley Brook. This is due to all the older parish properties having their storm water fed into the sewerage system. Severing that set full several to the series of the parish properties having their storm water fed into the sewerage planning constraint. It is interesting to note that the default Webh Water assumption is that all storm water goes into the sewerage system and they charge for this 'service' which they collect on behalf of Severn Trent. Individual customers have to prove that it isn't to avoid the charge!	Appendix 3 SD 4:This is a problem that has evaded a solution for some considerable time now and at most planning meetings the material of extra pressure on the infrastructure is quoted. Source and the set of	No change
			Page 41	

11	Apper	ndix 6a	Whole document	1		
		Can I formally congratulate	the NDP team on an excellent piece of work. Logical, well argued, compelling conclusions and an for putting our beautiful village on a sound footing for many years to cone - well done	Whole Document: Thank yo producig it on beha	u for your vote of confidence in the hard work that has been pu into if of the community. Nice to know that it is appreciated.	No change
L		Comments also cover 'CSI maintain and uphold what	CSNDP 1: Settlement Boundary NDPS Strategic gap, which together with the settlement boundary are completely supported. This generations of settlers have known, as well as respect, not to encroachThey harmonise nature with the distinct character of our village.	CSNDP 1: Settlement Bour settlement boundary	ndary and CSNDP 7: Nice to hear that the vital importance of the and the Strategic Gap to the community has not been lost	No change
		mention of the NDP includi	CSNDP 7: Areas of Flood Risk. soffic reference to not allowing development that would increase the risk of flooding, I can see no ng measures to reduce current flood issues. Something along the lives of "Activity working with all stakeholders to reduce" or akin	flood report we submitted to	isk: A fair point raised by others as well and we will re-examine the Hereford to ensure that the proactive action on flooding and flash rom run off is addressed as far as possible	Amended policy CSNDP7: Areas at risk of flooding alongside Cradley Brook are defined on the Proposals Map. Any development proposals in these areas would need to take account of the sequential and exceptions tests set out in national planning guidance, and of the Henefordshine Strategic Flood Risk Assessment 2008. Where appropriate, mitigation The Parish Council will continue to work with hore stakeholders to prevent or alleviate flooding at localised problem areas also identified on the Proposals Map.
		Incorporates comment 2, a definition elsewhere, (CSNDP 8: Strategic Green Gap. CSNDP 1 Settlement Boundaries. But would like clarification in of 'Development', reference to e.g. National planning portal, HCC, other), as on its own, the intention of the wording could be	CSNDP 8: Strategic Green Ga will be	p: A significant point and references to the official planning definition no doubt included in the final document	No change
12	Bill van Marle		challenged without clear definition. 7.6			
		i fe	eel strongly that Morgan's Field abould be removed from the Strategic gap	Field. The area was specifie	s been in existence since 1998 and has always included Morgan's d to prevent the coalescence of the two sections of the Village and ntain the natural beauty of the area	Proposals Map amended to rationalise the extent of the Strategic Green Gap, Amended veri dering Strategic Gap. The formal identification in this Plan of the strategic gap has regard to Policy SS6 of the HCS. This policy requires development proposals to conserve and enhance those environmental assets that contribute towards the county's distinct/veness, among them its settlement patient and landscape. The partial of Cadity is unusual in having two settlements in such obse characteristics and asset which would be ended to less by inappropriate development in it. Policy CSNDP8 amended 'A Strategic Green Gap, depicted on the Proposal Map, is defined between east and west Cradley. Development in it, except for public gen space, and that reasonably required for agriculture and forestly purposes or to mitigate flood risk, will not be supported:
13	Anonynous	•	7.6	1		
		green gap should not be use has been given to the village of the village together in a p	ing the separate identity of East and West Cradley' is also unhelpful to village unity. The idea of a ed as an argument against the development of a village community facility on Morgan's field, which for this specific purpose. Such a facility-shop, café, walks by the brock-would draw the two sides outside way to ehance the character of Cradley. I would therefore want the NDP amended to allow and of the Village scheme on Morgan's field to go ahead, whilst still maintaining the green gap surrounding this small development.		No Comment Made	Proposals Map amended to rationalise the extent of the Strategic Green Gen Arte strategic open has repetir to Policy S66 of the HCS. The policy requires development proposals to conserve and enhance those environmental assets that contribute towards the county's distinctiveness, among them its settlement pattern and landscape. The parish of Cradley is unusual in having two settlements in such close proximity, where the gap between them constitutes a distinctive local characteristic and asset which would be ended or lost by imageroprise development in 1. Policy COMPS annualds '1. Strategic Green Gap, development in 1. Policy COMPS annualds '1. Strategic Green Gap, Condey, Development in it, except for public open space, and that reasonably required for agriculture and forestra purposes or to mitigate flood rak, will not be supported.'
14	David Roys		Strategic Gap			Proposals Map amended to rationalise the extent of the Strategic Green
		Can you please n	ote that I consider the area known as "Morgans Field" should be part of the strategic gap.	Field. The area was specifie	s been in existence since 1998 and has always included Morgan's to prevent the coalescence of the two sections of the Village and nain the natural beauty of the area	Gap, Amended test defining Strategic Gap: The formal identification in this Plan of the strategic gap has regard to Pokky SSG of the HCS. This policy requires development proposals to conserve and enhance those environmental assess that accountibute lowards the county's particle of the strategic strategic strategic strategic strategic processity, where the gap between them constitutes a distinctive local characteristic and assess twich would be encled or lost by inappropriate development in it. Policy CSUPB anneted: 'A Strategic Green Gap, depicted on the Proposals Map, is defined between east and west Cander). Development it is, except for public going paper, and that reasonaby regenerations are except for public going paper, and that reasonaby region that will not be supported.'
15	Bill Van Marie		7.1			
		I would stron	gly object to any development in the village on land that is designated as an AONB.	It is standard procedure for t	he Parish Council to also object to any developpment on the same grounds	Amended policy CSNDPS: Development will be supported where it does not affect the initiatic matural beauty of the landscape and processing the support of the support of the support of the landscape or and their communities and enhance the quality of the landscape or biodiversity.
16	Alan Hughes		1.1 duction of the terms WEST CRADLEY and EAST CRADLEY, they are not on any map I am aware al precedent nor are the terms in Tocal usage. The terms are necessary, divisive and should be	identification purposes only	Cradley were used in the preparation of the NDP document for to aid those reading the document without local knowledge of the ned to be devisive in fact Cradley village has baked a division as shown	Throughout the document amended to 'east' and 'west'
			removed throughout the document.	in 19th century produced ma back as Jan 1992.lts existan 2004, 2010 ar	ps. Malvern Hills council confirmed the desirability of the gap as far ce has been confirmed as desirous by the community to the PC in ad most recently in the questionannaire of 2015	Throughout the document amended to easy and west
			ould not be relied on for any decision making process. It was fatally flawed in wording, design, and s were entirely predictable and designed to get support for the flictitious 'strategic gap' 6.2		proughly examined prior to its issue to obtain answers to simple ward questions the NDP document required	No change
		The statement commits the	e parish council to support community facilities but the NDP contains no future plans for proven of facilities. An opportunity missed (or avoided)	projects. It is a policy docume does not name or comment or	ment do indeed commit the PC to many things including community nt that forms a framework within which projects can be advanced. It. AVY projects. Projects proposed within the framework must comply lefined framework and not conflict with it it.	Amended policy CSNDP4: The Partich Council will support the retention of existing community facilities. The provision of additional community facilities will be supported where the procise use has been specified, the builties point and/or ged and where it an the domentistant that are proposals are in accordance with the policies of the Herefordshire Core Strategy and the other policies of the Herefordshire Core
		to suit circumstances. There single most significant space	7.2 to be an invented term concocted for reasons not clear to me. The extent of it has been changed is no justification for the descriptions of the strategic gap as given in this section, especially? the is in the ullage and central to its character'in whos cointion based on what? Why is it necessary to e separate identities of 'East' and 'West' Cradley?. This is very suspect to me.	Field. The area was specifie	s been in existence since 1999 and has always included Morgan's of to prevent the coalescence of the two sections of the Village and main the natural beauty of the area	Proposals Map amended to microalise the extent of the Strategic Green Gap, Amended text defining Strategic Gap. The formal identification in this Plan of the strategic gap has regarded to Policy SSG of the HCS. This policy requires development proposals to conserve and enhance those environmental assets that contribute forwards the county's distinctiveness, among them its settlement pattern and landscape. The parish of Cradely is unusual in having two settlements in such close proximity, where the gap between them constitutes a distinctive local characteristic and asset which would be ended to its by nappropriate development in it. Policy CSNDPB amended 'A Strategic Green Gap, depicted on the Proposal Map, is defined between reast and west reasonably required for agriculture and foresity purposes or to miligate flood risk, will not be supported.'
17	Alan Hughes	Another opportunity missed	9.1 Why no specific plans to provide pedestrian footways in the village as walking the roads currently is dangerous.	over the years.Unfortunatel	the Parish Council have addressed the matter on several occasions y desires to either add footpaths to the roads or across spen land th the problems of ownership of the land involved	Amended text section 9.4: The Parish Council will continue to work alongside Herefordshire Council to ensure that the public rights of way improvements in and around the settlements, where rights of way could provide a safer alternative to walking on the roads.
-			should have specific plans	community. It does not describ which those projects, when the	sent which forms a framework for development by and within the or specify ANY specific projects. It does give the framework within eye come to fution; can be incorporated. The PC has stated in the es which areas it will give support to.	No change
			should have specific plans appendix 4	An your disk it	As previous statement	No change
		Plan already behind even	ts as planning permission (P153490/F) already granted in an area designated as having LOW to VERY LOW CAPACITY.	community gets the protection in place in our old Parish Plan the community will prevent dev	vold moves on at a pace. And the unfortunate fact is that until the of the NDP in place then essentially aryonic can sidestop the policies (2010) or intended in the NDP. Only the acceptance of the NDP by elopments happening that would not normally be desired by either the or the community they represent.	No change
18	Hugh Forsyth	I agree with the proposed	5.3 changes to the Settlement Boundary which now includes domestic curtilages previously excluded such as my own as now set out in Proposal Map on page 22.		Thank you for your comment	No change
L		not comment on areas set	7.2 Int plan should be amended to fit the areas now shown within the Settlement Boundary as it does out in the former Settlement Boundary. and for areas of domestic curillage with existing buildings all gardens the comments in the Landscape Assessment are inspiropriste.	The Landscape assess	ment pre-dated the Boundary change and remains as printed	No change
19	Caroline Forsyth	I agree with the proposed	5.3 changes to the Settlement Boundary which now includes domestic curtilages previously excluded such as my own as now set out in Proposal Map on page 22.		Thank you for your comment	No change
L		not comment on areas set	such as my own as now set out in Proposit map on page 22. The plan should be amended to fit the areas now shown within the Settlement Boundary as it does out in the former Settement Boundary, and for areas of domestic curtilage with existing buildings al gardens the comments in the Landscape Assessment are inappropriate.	The Landscape assess	ment pre-dated the Boundary change and remains as printed	No change
20	Sue Hyson	I strongly support this prop	CSNDP 8 osal to maintain the strategic green gap, and protect it from all development except which may be		Thank you for your support	No change
L			require to mitigate flood risk CSNDP 1 I support this policy as defined			No change
			CCNDP 6 ly support the protection of wild life sites as defined in the policy statement CSNDP 7			No change
21	Jean Holtom		ree that development should not be permitted in areas identified at risk of flooding CSNDP 8			No change
		I strongly agree with this po	blicy. The strategic green gap should be maintained and should be protected from all development except that which may be required to mitigate flood risk.		Thank you for your support	No change required
22	Veronica Jones	Strategic Green Gap This and in	7.6 must be preserved, and protected from ALL development for the reasons stated, (PolicySNDP8) part, as a valuable natural flood plain for Cradley Brook. (PolicySNDP7)	Page 42	Thank you for your support	No change required

Appendix 6a

23 David Bryce			
;	have found the communications in the parish newsletter regarding the Heart of Village and via email all far too emotive all pund and bound up in red tape and so I have now switched off. I just want to say that I DO support the ideals behind some form of community based development that also endeavour to unite the two halves of the village.	Thanks for your comment but we have no control over what appears in the newsletter	No change
	I went along to the meeting at the hall regarding the other proposed development (commercial residential plus orchard and shop). I agree in principle, but would want to be re-assured there are checks and batinose the particip council will put in place at some contractual later, to ensure they had to shee "princes at the council and half water are staged in development ALEXNESTEE the residential (i.e. not left languishing alter)	The Parish Council will always respond according to each individual case	No change
	Re: Development above Policifields. Poor on the greyscale map handed out to residents. Jis this in the "Additional land within established Domestic Curtilage. And what does this mean in plain English? Will this will contain footpath improvements to access the countryled from my properly "Mart contracted access the countryled from my properly". What community related development is planned here?	All will be considered when a detailed planning application is made	No change
24 Ian & Sue Chadwick	We generally support this plan and are particularly concerned about two aspects detailed below. SENDP We strongly support this policy bearing in mind the recent flooding. <u>CSNDP8</u> We support the definition of the Strategic Green Gap as outlined in the plan. We feel this is of vital importance in maintaining the overall character of the village.	Thank you for your support	No change No change No change
25 James Burton	Section 10.6 The second paragraph states that "High speed broadhand in the partich must be a priority. The majority of houses in the area is already reasying "high-speed broadband" given recent upgrades. This enables house holds to achieve speeds of around 15-20Mbs. However 1 in 10 households nationably are now able to access "SuperFast Broadband" (Bitom Feb 2015) which can achieve speed in excess of 200Mbs. Planks for rolator of Utiliar fast Broadband are able underway which can allever an achieve speed in excess of 200Mbs. Planks for rolator of Utiliar fast Broadband are able underway which can allever an achieve speed in excess of 200Mbs. Planks for rolator of Utiliar fast Broadband are able underway which can allever the partian have the partian the chorology. The second paragraph should be revorted along the lines d. ¹ Continuous improvement of broadband in the partian hational plans must be a priority".	Broadband – thank you for this. The wording will be amended in line with your suggestions	Amended text para 9.5: The partial's distance from major centres and the relatively poor quality of the roads leading to and from it make teven more important that it connections are good. Connections improvement of the stop priority, and the Pariah Council will endeavour to secure the best possible connections.
26 James Burton	1.11 The wording of Question Three in the Questionnaire Aug 2015 was highly ambiguous. No clear definition was provided in the Questionnaire as to the boundary of the Strategic Gap or reference to a document that contained such addinition. The term was previously used in the Village Design Statement. This document provides an outline of the concept of the Strategic Cap defining is a "stratefilting the Candry Brook and west valley slot." The included diagram showed the listed to the Wast of the most providual was an experiment of the strategic Cap. This overlaps with the VDE committee. Nath 2015 includes that the NDP was strateding to introduce an extended definition of the Strategic Cap. Their Strates the following in response to a question by SH as to the definition of the Strategic Cap. This overlaps with the VDE definition of the Strategic Cap that contradis to include all and betwern the two settlement areas. Toulerish 34 with definition of the Strategic Cap. Unclude the Interval of the include settlement areas. Toulerish 34 was bady defined, generated from Claustion 3 are open to challenge especially given the Strategic Cap. extension to the north and coult in this draft of the NDP. Question 3 and upot be removed from Section 11 and and explanation added to Appendix 2 as to why the responses unfortunately cannot be used in this NDP.	Thank you for your observations	No change
	This section states that the "Planning permission was also granted in outline in January 2015 for up to 60 dwellings on land north of Pixelfield, West Cradley." Herefordshire County Council only provided "Outline Permission" and as yet I do not believe that ful planning permission has been granted. The paragraph should be reworded to make this clearer In addition this paragraph, are uncide, effectively means that it is now thank Council attactive to support 60 houses on Pixelfield. A public metry paragraph, are uncide, effectively means that it is now thank Council attactive to support 60 houses on Pixelfield. A public metry paragraph, are uncide, effectively means that it is now that council attactive to support 60 houses on Pixelfield. A public metry paragraph, are well well attactive that the pixel of Question A and 50 houses on Pixelfield. Support should be granted on the site, in the with the results of Question A and 50 houses non-mainter. Merensonal were would be 35 houses on the site. The NDP should look to a identify a second parcel of land to accommodate the remaining -30 houses so that it can make a strong argument to reduce the scale of development at the Pixelfields site.	Pixiefields – Whilet we have no power to influence planning decisions that have already been taken, we will strengthen the working in the Film to counter such high density housing developments. We will also propose amendal working in the Plan to support small solid eleventopments on hald within or adjacent to the settlement boundaries, on land identified as moderate to high capacity on the Landscape Assessment. This will enable any shortfall of housing on the Pixelfields site to be met without the need for another large site.	New Policy CSNDP 9: Design Proposals for development, including householder extensions, which take appropriate account of the recommendations of the Village Design Statement in terms of bulk and mass, siting, design, materials and bundary treatments, and which incorporate measures to reduce energy consumption, will be supported. Proposals for high density housing, such as that opposed in outline Proposals for development mechang street of flood lighting will not be supported unless justified by overriding reasons of public safety
	Section 7.5 Cradey is blessed with a rich network of footpaths around the village assets for which I am grateful. However the village lacks good pedefittion pavements along a number of key roads within the village sasets for which I am grateful. However the village lacks good pedefittion pavements along a number of key roads within the village, especially in East Cradey. Other than residents of Similary residents of the village intervent of the village lacks good pedefittion pavements along a number of key roads within the village, especially in East Cradey. Other than residents of Similary residents of Buryfelds cancel result and resident and the village intervent of the village lacks good pedefitting pavements along a number of key road network within the village boundary could accommodate new pavements (hough mathings on the road network result in the village boundary could accommodate new pavements properties.) Therefore the Paritin Council and NDP should properties. The NDP should state that any proposed development that has one of the strategic toopaths running through it should ensure that it does not degrade there out all (such as lensing) to be come an overgrown moute) but contribute to its lugrade inline with the depective.	PROW - thank you for this. The wording will be amended in line with your suggestions.	
	Section 7.6 The definition of the situategic gap in the KDP has been greatly expanded from the definition used in the VDS without any mitoniale in the NDP as to why the additional link needs to be included. The statement taken from the VDS of the aingle most significant space in the Willage and certain to last characterize in a site an one-statement and is mitolicating within the village. These are a range of locations within the village that are more significant and certral to the character and way of life in the village. These sites a rand the Curluch for examples to clear sites and expressed is actually provided as to the med for a Sitesage Gap. Why dow the village need a "buffer for example." The Sitesage Gap Volution could locat on specific signed to the result of the Volution of the Policy CONP & effectively rules out any development within the Sitesage Gap Alexade to the example with the policy CONP & effectively rules out any development within the Sitesage Gap Alexade to the result in the terro consultation with the Policy CONP & effectively rules out any development within the Sitesage Gap Alexade to the result most any have filewas but the oppotuntity of enfance sites actual at Morgan's field for the community of present is too restrictive and in my opnion should be amended.	The Strategic Green Gap has been in existence since 1998 and has always included Morgan's Field. The area was specified to prevent the coalescence of the two sections of the Village and maintain the natural beauty of the area	Proposale Map amended to rationalise the extent of the Strategic Green Gap. Amended text defining Strategic Gap: The formal identification in this Plan of the strategic gap has regard to Policy SS6 of the HCS. This policy requires development proposals to conserve and enhances those environmental isable that contribute towards the county's provide the strategic gap and experiment in such close proximity, where the gap between them constitutes a distinctive local characteristic and asset which would be ended to fast by imappropriate development in . Folicy CSNPB amended. 'S Strategic Green Gap, depended on the Proposals Map, is defined between sets and west reasonably required for agriculture and foresty purposes or to mitigate flood risk, will not be supported.'
27 Elleen + Eric Payne	CSNDP1 Whilst the strategic gap does serve to enhance the nature of the village it also divides it which is sad. My feeling is that it doesn't need to be quite as large as it is on the current plan	Thank you for your comment	Proposals Map amended to rationalise the extent of the Strategic Green Gap. Amended text defining Strategic Gap: The tornal identification in this produces development proposals to contenve and enhance those environmenti assets that contribute towards the county's destinctiveness, emong them its settlement patern and landscape. The parts of Cradeky is unusual in Anwing two settlements in such close parts of Cradeky is unusual in Anwing two settlements in such close characteristics and asset which would be encoded or tost by imaporprise characteristics and asset which would be encoded or tost by imaporprise characteristics and asset which would be encoded or tost by imaporprise characteristics and asset which would be encoded or tost by imaporprise characteristics and asset which would be encoded or tost by imaporprise characteristics and asset which would be encoded or tost by imaporprise characteristics and asset and the context of the set of the characteristic and the Proposals Map, is defined between east and west Cradely. Development in it, except for public open space, and thet reasonably required for agriculture and forwise public and the supported.
	CSNDP4 With regard to according development the PG seems to support community facilities such as a shop / pub / pub / businesses but the settlement backmarkers are very tight. There are few existing places where development of any kind can take place. A little more housing, another shop /post office could help the village to continue to thrive. Ultimately Cradley could become a dominory village if there is no scope for controlled development when it is required. It doesn't need to be, nor should it be, big existence induction of the settlement of any state of the settlement of any state of the settlement of the settl	We intend to alter the NDP to expand the specification of economic development by including Astrvate estate	Amended Policy CSNDP4: The Parish Council will support the retention of axisting community inselfers. The provision of additional community facilities will be supported where the procise use has been specified, the need justified, including assessment of impact on existing facilities, and a business plan submitted and where it can be demonstrated that the proposes are assumited on the where it can be demonstrated that the proposes are assumited by the submit of the process of the Plan.
	Overall Comment As noted above my feeling is that the plan needs more flexibility to allow the PC to make decisions about housing / other facilitiesespecially for the future. As it is, the plan seems to restrict almost everything! Will this be future proof?	As with Parish Plans no doubt the NDP will be open for review should circumstances change in the future	No change
28 David King	General I have read the document and am in support of the complete draft. I have no objections.	Thank you for your support	No change
29 Maureen Sanders	CSNDP7 No development should be allowed. This will increase flood risk	Thank you for your support	No change required
	CSNDP8 The Strategic Gap must remain. It is part of the character of the village - any development would have an enormous visual impact.		No change required
30 Margaret Edgar	CSNDP1 Housing should preferably be restricted to infill, but any further development if necessary should be near the school and be affordable CSNDP6	Such developments would be reviewed on application	Amended Policy CSNDP 2-Planning applications will be granted for small scale development only within and adjacent to the settlement boundary in areas defined by the Landscape Assessment as having moderate to accordance with the policies of the Herelotathie Core Strategy and other policies of this Plan, will be asyported. The red of the pathi, including the settlement of Storrdge, is defined as cordance with settlement of Storrdge, is defined as conserved by the formation of the settlement of the settlement accordance with feedorathic Core Strategy Policy RAS. Proposals for affordable housing, including exception schemes covered by Herefordahie Core Strategy Policy RAS.
	CSNDP8 CSNDP8 Definitely no development of any description on the Strategic Green Gap between East and West Cradley CSNDP11 Better care and upkee of the two existing outdoor plaving areas (Chapel Lane and Burylields	Thank you for your comment Thank you for your comment	No change required.
31 John Gilbert	7 The "Strategic Green Gap," as referred to on the Plan, is totally illogical. To have such a small village - or two haives if you prefer! - kept apart by a gap rather than being drawn together by development is sheer stupidity. If Craitley is DNE unit, as its clean it is a single entity these days). And "Strategic?" Just what "arategy" would that be ther? Do some people WANT the two halves to remain separate? And if So w/Y Development should be confined to the area between the two haives of the village- obviously NOT on the brock's floodplain, but on the areas each side of that of which there is plenty.	The Strategic Green Gap has been in existence since 1998 and has always included Morgan's Field. The area was specified to prevent the coalescence of the two sections of the Village and maintain the natural beauty of the area	Proposale Mag amended to seturate the second of the Strategic Green Cop. Anne ded nat defining Strategic Grav. The form in learning some in this Pain of the strategic gap has regard to Pkilory SSR of the HCS. This policy requires development proposales to conserve and enhance those environmental assets that contribute towards the county's distinctiveness, among them its sectionment pattern and landscapes. The proximity, where the gap between them constitutes a distinctive local characteristics and asset which would be ended or too the Jun proporties development in it. Policy CSNDPA amended : A Strategic Green Gap, depicted on the Proposale Mag. I defined between east and west reasonably inquired for agriculture and (orasity purposes or to niligate too dri sk, will not be supported:
L	The area which has received Outling Planning Parnliston for 60 houses near Pouldhelds has been poorly tested. Sivily is a ride/advauy large number of dwellings for such a small field, quite spant from the strain on access and on public services such as service which this large number will create. The number must be networked to about 30. NB Posiefield has just 38 houses on a field very little smaller.	The Planning application will be considered when it comes before the Parish Council	New Policy CBNDP 5: Design Proposals for development, including householder extensions, which take appropriate account of the economendations of the Village Design Statement in terms of bulk and mass, sitting, design, materials and bounday treatments, and which in coroprate measures to reduce energy consumption, will be supported. Proposals for high density housing, such as that proposed in outline for Pixlefields, will not be supported. Proposals for Neeloginman involving street or flood lighting will not be supported unless justified by overriding reasons of public safety
		Page 43	



32	David Robertson	CSNDP2		
		The housing policy favours 'infif'. This is at odds with questionnaire findings, where the single greatest number (36%) favoured '5 to 10 units' which could not be achieved by infil. More importantly, excess infill will damage the landscape and character of the village far more than carefully-designed developments on one or more appropriate sites.	Thank you for your comment	Amended Policy CSNDP 2-Planning applications will be granted for small code developments only within and adjacent to the settlement boundary high capacity to accommodate residential development, and in accordance with the policies of the <i>Herefordshire</i> Core Strategy and other policies of this Plann, will be supported. The rest of the partsh, including the settlement of Stornidge, is defined as countryside, where planning permission for housing will be limited to that accordance with thereforedhire Core Strategy Policy IAS. Proposals for affordable housing, including screen screened by Herefordshire Core Strategy Policy IAS.
L		Claims that the Parish Council will 'support additional community facilities' are at odds with policy on the so-called Strategic Gap which, as worked, would prevent the building of the Heart of the Village Project - one of only two community facilities' currently proposed (the other being the sports field).	Proposals will be examined as they appear	Amended policy CSNDP4: The Parish Council will support the retention of existing community facilities. The provision of additional community facilities will be supported where the precise use has been specified, the need justified, including assessment of impact or existing facilities, a business plan submitted, and where it can be demonstrated that the proposals are in accordance with the picilities of the Interfordance Core Strategy and the other policies of this Plan.
		CSNDP8 As the draft correctly states, the so-called 'gap' has traditionally been understood to consist 'mostly of a single very large field'. The proposal to increase it massively, and to prevent any 'development' within it except that designed to limit flood risk, has no logical basis or community support and would, inter alls, prevent the Verlag' project from the basis. This instead to not support and would, inter alls, prevent the Verlag' to prove the work of the provide the server as unvey question dd not support and would, inter alls, prevent the Verlag' to prove the work of the basis of the vertice of the vertex of the	The Strategic Green Gap has been in existence since 1998 and has always included Morgan's Field. The area was specified to prevent the coalescence of the two sections of the Village and maintain the natural beauty of the area	Proposals Map smended to rationalise the extent of the Strategic Green Gap. Amended text defining Strategic Gap. The formal identification in this Film of the artisegic gap has regard to Policy SSG of the HCS. This policy requires development proposals to conserve and enhance those environmental assets that contribute lowering the country's distinctiveness, among them its selferment pattern and landscape. The provinity, where the gap between them constitutes a distinctive local characteristic and asset which would be encoded or lost by inappropriate development in it. Policy CSMP8 amended: A Strategic Cener Gap, depicted on the Proposals Map, is defined between east and west Conder, Development for agriculture and forestry purposes or to mitigate food risk, will not be supported."
		The document offers support for relail development, also regarded as important by the Herefordshire core plan. Yet the draft would prevent the building of the Heart of the Village project which offers precisely that.	All proposals must not conflict with other policies in the document	Amended policy CSNDP4: The Parish Council will support the retention of existing community facilities. The provision of additional community facilities will be supported where the precise use also been specified, the need justified, including assessment of impact on existing facilities, a business plan submitted, and where it can be demonstrated that the proposals as an submitted, and where it can be demonstrated that the proposals as Strategy and the other policies of this Plan.
33	Victoria Mitchell	CSNDP8 I consider the strategic green gap to be an essentia ard of the village to maintain its existing rural character particularly the field known as Morgan's Field. This entire area should continue to be protected from development	Thank you for your comments	No change required
L		I was lucky enough to purchase an affordable house for a local person on a 106 agreement at Fairlea Close and think it is vital for local people to have the opportunity of purchasing a house in the vitage where they have grown up. I think this should be included within the policy document as a requirement for future developments.		Amended Policy CSNDP 2.Planning applications will be granted for small scale development only within and adjuent is the settlement boundary in serea defended by the Landscale Assessment as having moderate to high capacity to accommodate residential development, and in accordance with the policies of the <i>Herefordshire</i> loce Strategy and offer policies of this Nan, will be supported. Countryide, where planning permission for housing will be limited to that essential to agliculture, forestry or other defined rural activities in accordance with Herefordshire Core Strategy Policy RAJ. Proposals for affordable housing, including exception schemes powered by a first data is will be supported.
34	Valerie Mitchell	CSNDP8 I agree with the extent of the Strategic Green Gap as depicted on the Proposals' map and consider that it is essential to	Thank you for your comments	No change required
- 	Devel 2011 1	protect this area against any development. CSNDP8		
35	Paul Mitchell	I consider the strategic green gap to be an essential part of the village to maintain its existing rural character particularly the field known as Morgan's Field. This entire area should continue to be protected from development.	Thank you for your comments	No change required
L		CSNDP2 Our doughter has been fortunate enough to buy an affordable house at Fairles Close under the Section 106. I think this opportunity should be made more available to local residents and should be addressed within the policy document.		Amended Policy CSNDP 2.Planning applications will be granted for small scale development only within and adjacent to the settlement boundary in areas defined by the Landscape Assessment as having moderate to high capacity to accommodate reselutionia development, and in accordance with the policies of the Herefordshine Core Strategy and other policies of this Plan, will be supported. On the policies of this Plan, will be supported to that essential to agriculture, forestry or other defined rural activities in accordance with Herefordshine Core Strategy Policy IRAs. Proposals for alfordable housing, including exception schemes covered by Herefordshine Core Strategy Policy IRAs.
36	Alan Eldridge	See separate document submission]
37				J
31	Malcolm Brown	General	Thank you for your comments of support	No change
		Overall, I consider the NDP document to be thoroughly professional and addresses all of the key issues. CSNDP8		No change
				No change required
38	Julia Maclagan	CSNDP8 CSNDP8 Itotally endorse the protection of the "Strategic Cay" is a vital area to protect the runal nature of the vitage. page 7.3.2 No 5 Most important to improve transport links and better broadband speeds	The PC strives to support this at every opportunity	
38	Julia Maclagan	CSNDP8 I totally endorse the protection of the "Strategic Cay" from any form of development. The "Strategic Cay" is a vital area to protect the rural nature of the vitage. page 7.3.2 No 5 Most important to improve transport links and better broadband speeds page 7.3.2 No 6 Keep the locals informed - even though response may be low. Congratuations to all who produced this document page 7.3.2 No 1	The PC strives to support this at every opportunity Thank you for your support	No change required Amended text para 9.5: The parish's distance from major centres and the relatively poor quality of the roads leading to and from it make it even more broadband in the paratin consistent with national standards and plans will be a top priority, and the Paratin Council will endeavour to secure the best possible connections . No change
38		CSNDP8 CSNDP8 I totally endorse the protection of the Strategic Gay is a vital area to protect the runal nature of the vitage. page 7 3.2 No 5 Most important to improve transport links and better broadband speeds eage 7 3.2 No 8 Keep the locals informed - even though response may be low. Congruitations to all who produced this document DB66 7 3.2 No 1 Only DB4 when dethink need is identified	The PC strives to support this at every opportunity	No change required Amended text para 5.5: The parals's statance from major centres and the relatively poor cetting of the road tag and from it make it even more broadband in the parath consistent with national standards and plans will be a top priority, and the Parath Council will endersour to secure the best possible connections .
38	Julia Maclagan Martin McAleese	CSNDP8 I totally endorse the protection of the "Strategic Cay" from any form of development. The "Strategic Cay" is a vital area to protect the rural nature of the vitage. page 7.3.2 No 5 Most important to improve transport links and better broadband speeds page 7.3.2 No 6 Keep the locals informed - even though response may be low. Congratuations to all who produced this document page 7.3.2 No 1	The PC strives to support this at every opportunity Thank you for your support	No change required Amended text para 9.5: The parish's distance from major centres and the relatively poor quality of the roads leading to and from it make it even more broadband in the paratin consistent with national standards and plans will be a top priority, and the Paratin Council will endeavour to secure the best possible connections . No change
38 39 40	Martin McAleese Wynne Harries	CSNDP8 I totally endorse the protection of the "Strategic Cay is a vital area to protect the runal nature of the vitage. page 7 3.2 No 5 Most important to improve transport links and better broadband speeds Page 7 3.2 No 8 Rece the locals informed - even though response may be low. Compatibilities to all who produced this document Only build when definite need is identified The document is excellent - companylations - I have no comments apart from well done	The PC strives to support this at every opportunity Thank you for your support A very valid point	No change required Ameridad text para 8.5: The parish's distance from major centres and the relatively poor quality of the roads leading to and from it make it even more importain that re parafis consistent with national standards and plans will be a top priority, and the Parafis Council will endewour to secure the best possible connections . No change No change
38 39 40	Martin McAleese Wynne Harries M	CSNDP8 I totally endorse the protection of the "Strategic Cay" from any form of development. The "Strategic Cay" is a vital area to protect the runal nature of the vitage. page 7 3.2 No 5 Most important to improve transport links and better broadband speeds better 7 3.2 No 8 Neep the locals informed - even though response ray to be a strategic day is document page 7 3.2 No 1 Date 7 3.2 No 1 Date 7 3.2 No 1 The document is excellent - companyation of the distributed response was emailed to Mary Barnett 26th April 2016. I look forward to receiving your response to that. Thank you. 41	The PC strives to support this at every opportunity Thank you for your support A very valid point	No change required Ameridad text para 8.5: The parish's distance from major centres and the relatively poor quality of the roads leading to and from it make it even more importain that re parafis consistent with national standards and plans will be a top priority, and the Parafis Council will endewour to secure the best possible connections . No change No change
38 [39 [40]	Martin McAleese Wynne Harries	CSNDP8 I totally endorse the protection of the "Strategic Cay is a vital area to protect the runal nature of the vitage. page 7 3.2 No 5 Most important to improve transport links and better broadband speeds Page 7 3.2 No 8 Rece the locals informed - even though response may be low. Compatibilities to all who produced this document Only build when definite need is identified The document is excellent - companylations - I have no comments apart from well done	The PC strives to support this at every opportunity Thank you for your support A very valid point	No change required Amended text para 0.5: The parish's distance from major centres and the relatively poor quality of the roads leading to and from in make it even more important That T Connections are good. Continuus improvement of the stop priority, and the Parish Council will enderscur to secure the best possible connectors : No change No change Proposals Map amended to indicating the event of the Strategic Green Gas, Amended text defining Strategic Gap. The format identification in the Plan of the arategic gap has regard to Pakicy SSG of the HCS. The policy requires development progosals to construct an enhance the constructions in the Plan of the arategic gap has regard to Pakicy SSG of the HCS. The policy requires development progosals to construct an enhance these proximply, where the gap between them constructs a datancive to clase proparity, where the gap between them constructs a datancive to clase proparity, where the gap between them constructs a datancive to clase proparity, where the gap between them constructs a datancive to clase proparity, where the gap between them constructs a datancive to clase proparity, where the gap between them constructs a datancive to clase proparity is unusual in the store of the Strategic Core of the proparity of Core of the strategic Core of the parts of Core of the strategic Core of the parts of Core of the strategic Core of the parts of Core of the strategic Core of the parts of Core of the strategic Core of the parts of Core of the gap between them constructs a datancive to clase proximity, where the gap between them constructs a datancive to clase prove the gap between them constructs a data class the this to constructs a data class the the constructs and the class of the to class prove them constructs and the class of the top of the parts of Core of the parts of the parts of Core of the parts of the pa
38 [39 [40] [Martin McAleese Wynne Harries M	CSNDPB Itotally endorse the protection of the "Strategic Carlo many form of development. The "Strategic Cag' is a vital area to protect the runal nature of the vitage. page 7.3.2 No 6 page 7.3.2 No 6 Most important to improve transport links and better broadband speeds page 7.3.2 No 8 Most important to improve transport links and better broadband speeds page 7.3.2 No 8 Most important to improve transport links and better broadband speeds page 7.3.2 No 8 Most important to improve transport links and better broadband speeds page 7.3.2 No 8 Most important to improve transport links and better broadband speeds page 7.3.2 No 8 Most important to improve transport links and better broadband speeds page 7.3.2 No 8 Most important to improve transport links and better broadband speeds page 7.3.2 No 8 Most important to improve transport links and better broadband speeds page 7.3.2 No 8 Chry Luid with editivity and the improve transport links response to all who produced this document page 7.3.2 No 1 Chry Luid with editivity and the improvement is apart from well done (response was emailed to Mary Barnett 26th April 2016. I look forward to receiving your response to that. Thank you. 41 CSNDP 8. Strategic Green Gap Please remove Morgan's Field from Strategic Green Gap so that the Heart of the Village shop/cate, an excelent idea with	The PC strives to support this at every opportunity Thank you for your support A very valid point Thank you for your support Thank you for your support The Strategic Green Gao has been in existence since 1988 and has always included Moroan's	No change required Amended text para 9.5: The parish's distance from major centres and the relatively poor quality of the roads leading to and from it make it even more important that if connections are good. Continuous improvement of broadband in the parish consistent with national atandards and para web de a top priority, and parameter of the state of
38 [39 [40 [[Martin McAleese Wynne Harries M	CSNDP8 I totally endorse the protection of the "Strategic Cay is a vital area to protect the runal nature of the vitage. page 7 3.2 No 5 Most important to improve transport links and better broadband speeds endorse the produced this document endorse transport links and better broadband speeds endorse the locats informed - even module regionse may be low. Contraduations to all who produced this document endorse the locats informed - even module regionse may be low. Contraduations to all who produced this document endorse the locats informed - even module regionse may be low. Contraduations to all who produced this document endorse the locats informed - even module regionse may be low. Contraduations to all who produced this document page 7 3.2 No 8 Resp the locats informed - even module regionse may be low. Contraduations to all who produced this document page 7 3.2 No 8 Resp the locats informed - even module regionse may be low. Contraduations to all who produced this document page 7 3.2 No 8 Resp the locats informed - even module regionse may be low. Contraduations to all who produced this document page 7 3.2 No 8 Resp the locats informed - even module regionse may be low. Contraduations to all who produced this document page 7 3.2 No 1 Only built when difficit regions to all who produced this document page 7 3.2 No 1 Contraduations - I have no comments agant from well done response was emailed to Mary Barnett 26th April 2016. I look forward to receiving your response to that. Thank you. 41 CSNDP 8: Strategic Green Gap Please remove Morgan's Field from Strategic Green Cap so that the Heart of the Village shop/cafe, an excellent idea with vest community benefits, can go ahead. Where there is extra housing provision it should be stipulated that no street lighting be included as part of the development.	The PC strives to support this at every opportunity Thank you for your support A very valid point Thank you for your support Thank you for your support The Strategic Green Gao has been in existence since 1988 and has always included Moroan's	No change required Amended text para 0.5: The parish's distance from major centres and the relatively poor quality of the roads leading to and from in make it even more important That T Connections are good. Continuus improvement of the stop priority, and the Parish Council will enderscur to secure the best possible connectors : No change No change Proposals Map amended to indicating the event of the Strategic Green Gas, Amended text defining Strategic Gap. The format identification in the Plan of the arategic gap has regard to Pakicy SSG of the HCS. The policy requires development progosals to construct an enhance the constructions in the Plan of the arategic gap has regard to Pakicy SSG of the HCS. The policy requires development progosals to construct an enhance these proximply, where the gap between them constructs a datancive to clase proparity, where the gap between them constructs a datancive to clase proparity, where the gap between them constructs a datancive to clase proparity, where the gap between them constructs a datancive to clase proparity, where the gap between them constructs a datancive to clase proparity, where the gap between them constructs a datancive to clase proparity is unusual in the store of the Strategic Core of the proparity of Core of the strategic Core of the parts of Core of the strategic Core of the parts of Core of the strategic Core of the parts of Core of the strategic Core of the parts of Core of the strategic Core of the parts of Core of the gap between them constructs a datancive to clase proximity, where the gap between them constructs a datancive to clase prove the gap between them constructs a data class the this to constructs a data class the the constructs and the class of the to class prove them constructs and the class of the top of the parts of Core of the parts of the parts of Core of the parts of the pa
38 [39 [40] [Martin McAleese Wynne Harries M	CSNDP 8 Control of the Strategic Carlos from any form of development. The Strategic Carlos from any form of development from any form any for	The PC strives to support this at every opportunity The PC strives to support A very valid point Thank you for your support The Strategic Green Gap has been in existence since 1998 and has always included Morgan's Field. The area was specified to prevent the coatescence of the two sections of the Vilage and maintain the natural beauty of the area	No change required Amended text para 0.5: The parish's distance from major centres and the relatively poor quality of the roads leading to and from in make it even more important this or consistent with national standards and plans with a set point of the parish consistent with national standards and plans with a set point of the parish consistent with national standards and plans with a set point of the parish consistent with national standards and plans with a set point of the parish consistent with national standards and plans with a set point of the parish consistent with national standards and plans with a set point of the parish consistent with national standards and plans with a set point of the parish consistent with national standards and plans with a set point of the set of point of the set of point of the set
	Martin McAleese Wynne Harries M	CSNDP 8 Control of the Strategic Carl from any form of development. The Strategic Carl is a vital area to protect the runal nature of the vitage. page 7.3.2 No 5 Most important to improve transport links and better broadband speeds energy 7.3.2 No 5 Most important to improve transport links and better broadband speeds energy 7.3.2 No 8 Keep the locable informed - even float/the may be tow. Comparitations to all who produced this document <u>Data 7.3.2 No 8 Keep the locable informed - even float/the may be tow. Comparitations to all who produced this document <u>Data 7.3.2 No 1 Comparitations to all who produced this document Data 7.3.2 No 1 Comparison of the Strategic Carl of the Carl of </u></u>	The PC strives to support this at every opportunity The PC strives to support this at every opportunity The PC strives to support A very valid point Thank you for your support The Strategic Green Gap has been in estimence since 1988 and has always included Morgan's Field. The area was support A valid point under consideration in the Plan A valid point under consideration in the Plan	No change required Amended text para 0.5: The parish's distance from major centres and the relatively poor quality of the roads leading to and from it make it even more important flat. To considions are good. Constructions important flat. Internet of the roads leading to and from it make it even more important flat. To considions are good. Constructions important flat. Internet of the roads leading to and from it make it even more important flat. Internet of the roads leading to and from it make it even more if the set top priority, and the Parish Council will enderscur to secure the best possible connections : Internet of the strategic opp has regard to Parish Council will enderscure to secure the best possible connections : No change Proposals Map atministic the antionalists the antionalist ender of the Strategic Grade text defining Strategic Gap: The formal identification in this Plan of the strategic opp has regard to Parish Cost SSG of the HCS. This policy requires development proposals to conserve an enhance these close proximity, where the gap between them constitutes a distancive local characteristic and satist whith could be ended to be stargoriest and reads of cost by anger and enderscure to be stargoriest proposals of the strategic opp has regard to Parish Cost SSG of the HCS. This policy CSMOP 40 has regard to parish the strategic opp has regard to be too be stargoriest and reads of the proposals too too while the reads to be stargoriest and reads of the reads in unsuling to assist that contribute to a stargoriest proposals of the reads be stargoriest and reads of the the stargoriest proposals of the reads propriate account of the recommendations of the Village Design Statement in terms of build and mass, stiffing, edesting, mate
	Martin McAleese Wynne Harries M Andrea Harries	CSNDP 8 Control of the Strategic Carlos from any form of development. The "Strategic Carlos" is a vital area to protect the runal nature of the vitage.	The PC strives to support this at every opportunity The PC strives to support this at every opportunity The PC strives to support A very valid point Thank you for your support The Strategic Green Gap has been in estimence since 1988 and has always included Morgan's Field. The area was support A valid point under consideration in the Plan A valid point under consideration in the Plan	No change required Amended text para 0.5: The parish's distance from major centres and the relatively poor quality of the roads leading to and from it make it even more important flat. To considions are good. Constructions important flat. Internet of the roads leading to and from it make it even more important flat. To considions are good. Constructions important flat. Internet of the roads leading to and from it make it even more important flat. Internet of the roads leading to and from it make it even more if the set top priority, and the Parish Council will enderscur to secure the best possible connections : Internet of the strategic opp has regard to Parish Council will enderscure to secure the best possible connections : No change Proposals Map atministic the antionalists the antionalist ender of the Strategic Grade text defining Strategic Gap: The formal identification in this Plan of the strategic opp has regard to Parish Cost SSG of the HCS. This policy requires development proposals to conserve an enhance these close proximity, where the gap between them constitutes a distancive local characteristic and satist whith could be ended to be stargoriest and reads of cost by anger and enderscure to be stargoriest proposals of the strategic opp has regard to Parish Cost SSG of the HCS. This policy CSMOP 40 has regard to parish the strategic opp has regard to be too be stargoriest and reads of the proposals too too while the reads to be stargoriest and reads of the reads in unsuling to assist that contribute to a stargoriest proposals of the reads be stargoriest and reads of the the stargoriest proposals of the reads propriate account of the recommendations of the Village Design Statement in terms of build and mass, stiffing, edesting, mate
	Martin McAleese Wynne Harries M Andrea Harries	CSNDPB Itetally endorse the protection of the "Strategic Cap" is a vital area to protect the read values of the vitage. page 7.3.2 No 5 Most important to improve transport links and better broadband speeds page 7.3.2 No 5. Most important to improve transport links and better broadband speeds page 7.3.2 No 8. Keep the locate informed - even module regions mixed better broadband speeds Driv built wind datate cased is identified The document is excellent - community better. Only built wind datate cased is identified The document is excellent - community apart from any formations - 1 have no comments apart from well done versponse was emailed to Mary Barnett 26th April 2016. I look forward to receiving your response to that. Thank you. 41 CSNDP 8. Strategic Green Gap CSNDP 2. Housing Provision Where there is extra housing provision is should be stipulated that no street lighting be included as part of the development. 1.11 The NDP questionnaire was antigouous as there was no provision for respondents to support a second shop/cafe, in many for a second shop/cafe is in SGG without also approvision is should be stipulated that no street lighting be included as part of the development. 1.11 The NDP questionnaire was antigouous as there was no provision for respondents to support a second shop/cafe is in the SGG without also approving luther hou	The PC strives to support this at every opportunity The PC strives to support Teark you for your support A very valid point Teark you for your support Thank you for your support The Strategic Green Gap has been in existence since 1998 and has always included Morgan's Field. The area was specified to prevent the colleaconce of the two sections of the Village and maintain the natural beauty of the area A valid point under consideration in the Plan Thank you for your observation Thank you for your observation	No change required Amended text para 0.5: The parish's distance from major centres and the supported by poor quality of the roads leading to and from in make it even more important that IT connections are good. Continuous imporvement of broadband in the parish consistent with national standards and pains will be a top poorted by consistent with national standards and pains will be a top poorted by consistent with national standards and pains will be a top poorted by consistent with national standards and pains will be a top poorted by consistent with national standards and pains will be a top poorted by consistent with national standards and pains will be a top poorted by consistent with national standards and pains will be a top poorted by consistent with national standards and pains will be consistent of the standards of the standards and pains will be roads of the standards of the st
	Martin McAleese Wynne Harries M Andrea Harries	CSNDP8 Intellige endones the protection of the Strategic Gap's in a vital area to protection the strategic Gap's in a vital area to protection the strategic Gap's in a vital area to protection the strategic Gap's in a vital area to protection the strategic Gap's in a vital area to protection of the strategic Gap's in a vital area to protection of the strategic Gap's in a vital area to protection of the strategic Gap's in a vital area to protection of the strategic Gap's in a vital area to protection of the strategic Gap's in a vital area to protection of the strategic Gap's in a vital area to protection of the strategic Gap's in a vital area to protection of the strategic Gap's in a vital area to protection of the strategic Gap's in a vital area to protection of the strategic Gap's in a vital area to protection of the strategic Gap's in a vital area to protection of the strategic Gap's in a vital area to protection of the strategic Gap's in a vital area to protection of the strategic Gap's in a vital area to protection of the strategic Gap's in a vital area to protection of the strategic Gap's in a vital area to protection of the strategic Gap's in a vital area to protection of the strategic Gap's in a vital area to protection of the strategic Gap's in a vital area vital ar	The PC strives to support this at every opportunity The PC strives to support Thank you for your support A very valid point Thank you for your support The Strategic Green Gap has been in existence since 1998 and has always included Morgan's Field. The area was specified to prevent the collescence of the two sections of the Village and maintain the natural beauty of the area A valid point under consideration in the Plan Thank you for your observation Thank you for your comments The Strategic Green Gap has been in existence since 1998 and has always included Morgan's Field. The area was specified to prevent the collescence of the two sections of the Village and maintain the natural beauty of the area Thank you for your observation Thank you for your comments The Strategic Green Gap has been in existence since 1998 and has always included Morgan's Field. The area was specified to prevent the coalescence of the two sections of the Village and Thank you for your comments	No change required Image:



	I found this questionnaire ambiguous as to the meaning of development in the SGG. I am in favour of retaining the SGG with no housing or other development allowed. However I am in favour of a second hispicatife in this area. It was not possible to specify this option. As the majority of people in the NDP survey supported a second hispicatif, if the definition of development includes a second community shopicatife it is not clear where this would be allowed in the proposed NDP.	Thank you for your comments	No change
	7.6 My view is a second shopicaté should be allowed in the SGG. If not here has the NDP identified an area where this would be allowed. This is an area where adults and chaltern could meet. It opens up a beautiful, representative area of where we live that could be walked and roarned. At the moment it is largely hidden behind hedges and exccessible.	A shop can be considered anywhere it does not conflict with the NDP policies	Proposals Map amended to rationalise the extent of the Strategic Green Gap. Amended text defining Strategic Gap: The formal identification in the Plan of the animetic gap has regred to Policy SSG of the TCS. This policy requires development proposals to conserve and enhance those distinctiveness, more than its settlement pattern and indicators. The partial of Cradity is unusual in having two settlements in such does proximity, where the gap between theme more mark administer development in P. Policy (SSD/BM) amended / SBR/BM/BMC Green Gap. Cradity, Development in 4, except for public spein space, and that reasonably regulated for agriculture and forestly purposes or to mitigate Bood risk, will not be supported.
	3.3 I support the proposed extension to the existing satisfient with the addition of allowance for a community shopicate in the SGG if the council is opposed to the have they identified another area that would be acceptable to the residents of the parish?		Amended policy CSNDP4: The Parish Council will support the retention of existing community facilities. The provision of additional community facilities will be supported where the process use has been specified; the process plan submitted, and where it can be demonstrated that the proposals are in accordance with the policies of the teleroflashine Core Strategy and the other policies of this Plan.
44 Rhianong Boultor	See separate sheets	Thank you for your comments	
45 Joanne Eldridge	policy CSNDP 8 Ido not support the NDP as I believe the questionnaire sent out is invalid. I did not know where the strategic gap was + I know that many others I have spoken bails ob did not. It is no understanding that the chair of the PC said I was "werything that can be seen from Cockstot HIT. This is not a assistance with the I believe the questionnaire should have diffued associly where the go and the set of the text of the PC said I was "werything that can be seen from Cockstot HIT. This is not a assistance with the I believe the questionnaire should have diffued associly where the go and the set of the text of the text of the text of the PC said I was "werything that can be seen from Cockstot HIT. This is not a assistance with the text of the questionnaire should have diffued associly where the go and the set of the text of text of the text of text of the text of text of the text of text of the text of the text of the text of text of text of the text of text of text of the text of	Thank you for your comments and observations	Nochange
46 Rupert Devereux	1.1 Questions were simplistic and somewhat leading directive. Therefore the results of the questionnaire should be given low credence and not be considered robust views and outcomes. The inclusion of these questions devalues what otherwise acpears a well writen document.	Thank you for your comment	No change
	Housing Commentary of five year targets is fair however all too soon will make the plan seem out of date. Many areas in the UK are considering their area in terms of the next 34 years to 2050. Should the plan look further into the future.	We are working to the time lines given by Hereford.	No change
	5.1 The New Eco houses at Finches comer shows that ECO Low energy building can be developed. Is it possible to state in the plan that the Council will always look for the best standard in building. Houses that are Energy neutral (Zero emissions) or generating energy will be encouraged. 7.6	Your comments are noted	New Policy CSNDP 9: Design Proposals for diversionment, including householder extensions, which take appropriate accound of the recommendations of the Village Design Statement in terms of bulk and mass, aking, design, materials and boundary identiments, and which incorporate measures to reduce energy consumption, will be supported. Proposals for high density housing, such as that proposed in outline for Proposals for high density housing, such as that proposed in outline for Proposals for high ensity pousing, such as that proposed in outline for Proposals for high ensity outging states of the lighting will not be supported unless justified by overding reasons of public safety
	The Strategic gap - this feature is being given unnecessary importance. The Large field is a productive agricultural field and worth protecting as such. The Proposal to develop a volunteer run community owned facility on poor quality grazing land is realistic. This could be more resilent than a pixele owned retain II. The Council seems to have become blinkered and narrow minded on this in recent weeks.	The Strategic Green Gap has been in existence since 1998 and has always included Morgan's Field. The area was specified to prevent the collescence of the two sections of the Village and maintain the natural beauty of the area	Proposals Map amended to rationalise the extent of the Strategic Green Gap. Amended text defining Strategic Gap: The formal identification in the Phan of the satingic gap has registed to Policy SSG of the PCS. This policy environmental assets that contribute towards the county's distinctiveness, among them is settlement pattern and androgape. The partial of Cradley is unusual in having two settlements in such dose proximity, where the gap between them constitutes as distinctive local characteristic and asset which reculd be ended or text by inappreprint operational assets which reculd be ended or text by inappreprint destinctiveness. In the Proposite State, a defined texterne and out and cardinal count of the proposite state, a defined texterne and out most Cradley. Development in a, except for public open space, and that masonably regulated for agriculture and towards proposes or to mitigate Bood risk, will not be supported.
47 Christopher Lowde	NDP 7 It is essential to protect the green spaces in the parish. We have lost huge swathes of 'lungs of the village' over the past decade, thanks in the main to housing development. In this, the retention of the so called 'green gap' is essential. This is a	Thank you for your support	No change required
	village, not a small town. NDP 2 Development which is 'sensitive' and mainly infill is crucial. To receast, Cradlev is a village, not a small town. Anything which		No change
48 Gillian Lowder	threatens this status should be stopped. NDP 7.4 It is essential to protect green spaces in the village and protect our important and andemt hedegrows. I agree with the policies presented in the NDP, but stress hedgeroxy please. I also support relaining the Green Strategic gop. I am concerned about just policies and would with to NDP a paragraph stating no more stret lighting in the light policies on induced in the NDP approxempt stating no more stret lighting in the lighting including on	Thänk you for your support	No change required
	Ingen polausient and vectore wind of exploration of an intervention of a state of the state of t		
	Village. NDP 8 Local people must be consulted over all development in the village, whether housing or community projects.		I
49 K Aydon	8 The Strategic Green Gap is a distinctive feature of the village and cherished by the majority of residents. To retain it is in a great British tradition of maintaining green spaces within developed areas (eg London parks, Malvern Hills)	Thank you for your support	No change required
	2 Restriciting developent to infill within the village makes it doubly importanyt to retain the SGG (see comments above) as	Thank you for your support	No change required
	development of established gardens can be detrimental to wildlife etc. 7 Flood alleviation and drainage should be encouraged esp.in new developed. Is this addressed in the NDP?	Yes-flood policy included	No change required
	11 Recreational facilities (for all age groups)should ideally be shared equally throughout the parish and not concentrated on one side of the village.	The Plan should support this	No change required
50 S Roffe	Thank you for the work and effort so far. Poloicies and objectives must be measurable. Please can specific targets be added to each policy. These can then be used to inform protects and support programmes.	This is a good point- we would be grateful if you were able to join us and develop such targets	No change required
	Unspecific tersm such as 'small scale' 'additional' 'n sympathy' and 'continue to work' should be replaced with clear detail of action.	comments noted and will review wording-any suggestions	Amended Policy CSNDP 2-Plavning applications will be granted for ama- scale development only within and adjacent to the settlement boundary in areas defined by the Landscape Massestment as having moderate to high capacity to accommodate residential development, and in accordance with periodication of the settlement of the policies of the Parv, will be supported. The met policies of the Parv, will be supported. The settlement of the provide the settlement of the accordance with therefore there Cons Strategy Policy RA3. Proposals for affordable housing, including exception schemes covered by herefordable: Col Strategy Policy 12 and on the Published site, will be supported.
	A policy or proposals for maintaining or developing the Parish's communication links should be added.	see comment 2	Proposals Map amended to rationalise the extent of the Strategic Green
51 B Herriot	and West Cradley is describe the village of Cradley. I think that these terms are made up by the NDP group' to support the concept of the Strategic Gener Gap, Perforging Cradley with East and West is, Iteld, which and unheight for our single strategic Creen Gap (another term that have never heard before in my many years as a resident of Cradley). There was no map to define this GAP with the questionnaire and northing that was consistent could be tourd on the www. The NDP group, stated that everyone knows what the 'gap is, but on questioning many pecifie in the Village about it, it is clear that there is a lot of differing goins about its as and which fields are involved. At street PC meeting the Chaliman stated that was no well with included in the NDP Strategic Gene Gap map, as are many other fields NOT included in previous documents which task about the Strategic Gap (whot the emotive word GREEN) I an aware that stome poler responded to the question on the SGC by salving that they dirk it want development on the SGC, but in the comments section they qualified their answer by support they define they dirk it want development on the sGC. But in the comments section they qualified their answer by support be more development on the sGC. But in the comments section they qualified their answer by support be more strategic Gap reports as they have only counted Ves or NO answers and ignored any comments when analyzing the results.	The Strategic Green Gap has been in existence since 1998 and has always included Morgan's Field. The area was specified to prevent the coalecterics of the two sections of the Village and maintain the natural beauty of the area	Gap. Amended test defining Strategic Gap. The formal identification in the Plan of the astrategic gap has regard to Policy SS of the HCS. The policy requires development proposals to conserve and enhance those environment assets that controllable towards the eventy? The particle of Cadelby is unsulated in having two settlements in such dose proximity, where the gap between them constitutes a datancture local characteristic and sasset which would be evolved or lost by impropriate development P. Philicy (SSNP) amended / Stategic Casen Cade Cadevic, Development in a, secupit for public gaps again casenable required for agriculture and forestly purposes or to mitigate local rule, will not be supported."
	The policy states that planning permission will be given to in-fill development within the Settlement Boundary. Have any suitable sites for this been identified? Do they fill with the 35% response from the NDP questionnnaire, which wanted developments of 5 - 10 units?? I don't believe any such alse exist and I think that the policy is written to prevent any development in the willage. It is possible that the priority building land for development in the willage. It is School Physical Fredoritor Development in 1 a possible that the priorite building land for development in the willage. It is School Physical Fredoritor Development 2 and the priorite building land for development in the willage. It is School Physical Fredoritor Development 2 and the state of the willage, even when the NDP document ref. 6.2 Facilities states that a 'paucity of retail facilities obliges residents to travel elsewhere for many food and drink requirements'.	Landscape capacity. Assessment can inform sites. We believe the settlement boundary will meet demands for housing on infill sites. Playing fields should be protected from development	Amended Policy CSNDP 2-Planning applications will be granted for smat scale development only within and adjacent to the settlement boundary in areas defined by the Landrage Assessment as having moderate to high capacity to accommodate residential development, and the sociations with polices of the Film, will be supported. The rest of the parisit, including the settlement of Slonidge, is defined as countryside, where planning permission for housing will be imited to that essential to agriculture, loneatry or other defined runal activities in Proposals for affordable housing, muchange sections convect by herefordable housing, muchange section schemes covered by herefordable housing muchange section schemes covered
	4,7 This is laughable to read, in view of the NDP's response to the Morgan's Field proposal. Areas of Flood Risk - I feel that this isn't in the remit of the NDP and would be covered by National Polocy. We seem to have many Flood experts in the Village withfink that their knowledge is greater than consultants dealing with Flood Risk, and the Environment Agency.	The NDP does not support the Community Benefit Society because it conflicts with other plan policies. National policy on flooding should not be deplicated in the NDP but it will be addressed in term of local issues, particularly flash flooding	Amended Policy CSNDP 7: Areas at risk of flooding alongside Cradley Brook are defined on the Proposals Mag. Any development proposals in the second second second second second second second second sector set out on method planning publicity. And of the Herefordshift Strategic Flood Task Assessment 2008: Where appropriate, mitigation measures should be included. The Pethol Social and second second second second second second second second second second problem energies the definition of the Proposal floor.
	As stated already. If think that this area has not been clearly defined and that the parishioners have been misled. I also don't think that this extensive area of CREEN BELT is allowed under NDP guidance. Strategic Green Carp is not a term found is any of the following: National Penting Folicy Francework (NPFF), hereoffs 2 core Strategy or Hereford's Punning Guidance for brightborrinde Local rink, is more than the NDP with a there is the participation of the strategy or thereford's Punning Guidance for brightborrinde Local rink, is more than the NDP with allow the core is the analytic point of the strategy of the s	We are reviewing terminology and description of the area between the 2 settlement boundaries, in line with the wishes of the community Options in the computation process have been deemed adequate by HCC	Proposals Map amended to rationalise the extent of the Strategic Green Gap. Amended text defining Strategic Gap: The formal identification in this provide the strategic Gap. The formal identification in this provide development proceeds to conteners and enhance those environmental assets that contribute twards the county's distinctiveness, among them is settlement pattern and fanckages. The particle of Credity is unsual in having tex settlements in such close distinctiveness, among them is settlement pattern and fanckages. The particle of Credity is unsual in having tex settlements in such close development in it. Policy CSNDPB amended -/ & Strategic Green Capt. depicted on the Proposals Map. Is defined between east and west reasonably required for agriculture and foresity purposes or to mitigate Bood risk, will not be supported."



52	Robert Hughes	The NDP is an excellent and well-prepared document which I strongly support. 7.4	Thank you for yous support	No change
		The tributary stream feeding into Cradley Brook via the old shop and post office should be protected from any upstream development which would increase the flood risk.	A valid point which will be considered	Detailed flood risk map included for areas of Flash Flooding
		7.2, 8.2 The AONB abnd Conservation Area should be 'out of bounds' for housing or commercial development to preserve east	These designations have policy protection independent of the NDP	No change required
		Cradley's character and environment.		reo change required
53	Elaine Hughes	The NDP is an excellent and well-prepared document which I strongly support. 7.4	Thank you for your support	No change
		The tributary stream feeding into Cradley Brook via the old shop and post office should be protected from any upstream development which would increase the flood risk.	A valid point which will be considered	Detailed flood risk map included for areas of Flash Flooding
		& 2,8.2 The AONB abnd Conservation Area should be 'out of bounds' for housing or commercial development to preserve east		
		Cradley's character and environment.	These designations have policy protection independent of the NDP	No change required
54	Jack Haddon and Mo Haddon	We want any building (probably only windfall) to be restricted to within the settlement boundary as shown on the map in the NDP proposal.	Thank you for your support it is hoped that the plan will help us influence future planning decisions	No change required
	Haddon	1,2		
l.		No building should be allowed in the 'Strategic Gap' between east and west Cradley.		
		It seems that the rest of the parish outside the settlement boundary is considered to be 'countryside' and as such planning		
		permission to be confined to that essential to agriculture forestry and other defined rural activities. We have just heard permission has been granted in a field at Stoney Cross - in the countyside so where does that leave this statement? We do		
		however agree to the Stoddard plan which we think will add substantial amenity value to the village.		
		Green Gap		
				Proposals Map amended to rationalise the extent of the Strategic Green Gap. Amended text defining Strategic Gap: The formal identification in this
				Gap. Amended text defining Strategic Gap: The formal identification in this Plan of the strategic gap has regard to Policy SS6 of the HCS. This policy requires development proposals to conserve and enhance those
				environmental assets that contribute towards the county's distinctiveness, among them its settlement pattern and landscape. The
55	Heather Morgan	This should be left as it is now, however Morgan's Field should be taken out to be hopefully used for the purposed Heart of the	Morgan's field will be decided by HCC planners	parish of Cradley is unusual in having two settlements in such close
	ricution morgan	Village Community Project which would benefit us all.		proximity, where the gap between them constitutes a distinctive local characteristic and asset which would be eroded or lost by inappropriate development in it. Policy CSNDPB amended 'A Strategic Green Gap,
				development in it. Policy CSNDP8 amended :'A Strategic Green Gap, depicted on the Proposals Map, is defined between east and west
				Cradley. Development in it, except for public open space, and that reasonably required for agriculture and forestry purposes or to mitigate
				flood risk, will not be supported.'
		Building Cradley does not need any more development i.e.houses. The infrastructure couldn't handle any more i.e surgery, school,		No change
		power. sewerage. Traffic	We note your comments on Infastructure and traffic	No change
	The	e is clearly too much traffic gooing through Cradley. The volume that goes past Finchers Corner from the Ledbury area is		
		horrendous - vehicles which are much too big to be on a village road, its worse than you see in Malvern		
56	S Clarke	This document has clearly had an enormous amount of input and I support it in its entirety. It supports local people, business	Thank you for your support	No change
		and development without sacrificing the village's character. 7.6		
		Strategic Green Gap - described as a 'buffer by LA and 'single most important space' VDS and repeatedly shown to be of great importance to the community - so why is development in this area up for discussion? It should not be considered. RE NDP = I support what it says on this matter and hope it will have the necessary weight to stave off opportunistic developers		
		NDP = I support what it says on this matter and hope it will have the necessary weight to stave off opportunistic developers determined to get in by whichever means.		
		2		
				Amended Policy CSNDP 2:Planning applications will be granted for small scale development only within and adjacent to the settlement boundary
				in areas defined by the Landscape Assessment as having moderate to high capacity to accommodate residential development, and in
				accordance with the policies of the Herefordshire Core Strategy and other
57	Judith Aldridge	Agree with policy proposed for housing sites. However important that more stress is laid on so-called starter houses, rather	This is a valid point which we will try to include	policies of this Plan, will be supported. The rest of the parish, including the settlement of Storridge, is defined as countryside, where planning permission for housing will be limited to that
		than as at Fairlea Close mainly4,5 (or larger0 bedroom houses.		essential to agriculture, forestry or other defined rural activities in
				accordance with Herefordshire Core Strategy Policy RA3. Proposals for affordable housing, including exception schemes
				covered by Herefordshire Core Strategy Policy H2 and on the Pixiefield site, will be supported.
				Fixiencia site, will be supported.
		5,6,7		
		These refer to avoidance of increasing flooding, damaging the natural environment and appearance of the Strategic Gap. The decision to refuse development in this, andother currently protected areas, is very important and should be maintained		
		decision to refuse development in this, andother currently protected areas, is very important and should be maintained especially in the face of the HoV proposal. A second shop / cafe could be usefully placed in the school site, easy of access from Buryfields and those using / calling at the school.	we note your points regarding the Strategic Gap and Shop	No change required
		from Buryfields and those using / calling at the school.		
1		I am displeased to see the unnecessary and potentially divisive formal division of Cradley in to West Cradley and East		
58	John C.S. Turner	Cradley and particularly the use of upper case lettering for West and East. I have lived most of my life in or near a new town in Hertfordshire and have seen the divisions between teo communities not helped by the tersm Old Town and New Town (note	We note you comments and have amended to lower case	Amended to 'east' and 'west' throughout the document.
		capitals). Cradley should be united and not divided and at most western and eastern (lower case) might be used.		
		1		Proposals Map amended to rationalise the extent of the Strategic Green
				Gap. Amended text defining Strategic Gap: The formal identification in this
				Plan of the strategic gap has regard to Policy SS6 of the HCS. This policy requires development proposals to conserve and enhance those
		Despite your concluosion that you do not need ti cover for new housing (5.1) I am sure that over time this will happen and the		environmental assets that contribute towards the county's distinctiveness, among them its settlement pattern and landscape. The
		plan only allows for infill within selected parts of the boundary. No doubt new hoousing will be needed or imposed in the future	we note your points regarding the Strategic Gap and Shop	parish of Cradley is unusual in having two settlements in such close proximity, where the gap between them constitutes a distinctive local
		and I feel that 'the gap' is the place to build and so unite the village rather than spread out into the surrounding countryside.		characteristic and asset which would be eroded or lost by inappropriate
				development in it. Policy CSNDP8 amended :'A Strategic Green Gap, depicted on the Proposals Map, is defined between east and west
				Cradley. Development in it, except for public open space, and that reasonably required for agriculture and forestry purposes or to mitigate flood risk, will not be supported.
		8		flood risk, will not be supported.'
		0		Proposals Map amended to rationalise the extent of the Strategic Green
				Gap. Amended text defining Strategic Gap: The formal identification in this Plan of the strategic gap has regard to Policy SS6 of the HCS. This policy
				requires development proposals to conserve and enhance those environmental assets that contribute towards the county's
		As I understand it the so called 'strategic gap' was created strategically and also fairly recently to counteract a proposed	The Strategic Green Gap has been in existence since 1998 and has always included Morgan's	distinctiveness, among them its settlement pattern and landscape. The
		As I understand it the so called 'strategic gap' was created strategically and also fairly recently to counteract a proposed development west of the brook. With the possibility of a community project for a community shop and cafe (note CSNDP4) on Morgan's Teld is should not now be included in a blanket gap on all development.	Field. The area was specified to prevent the coalescence of the two sections of the Village and maintain the natural beauty of the area	parish of Cradley is unusual in having two settlements in such close proximity, where the gap between them constitutes a distinctive local characteristic and asset which would be eroded or lost by inappropriate
		worgan's ried is stiduid not now be included in a blanket gap on all development.	maintain the natural beauty of the area	characteristic and asset which would be eroded or lost by inappropriate development in it. Policy CSNDP8 amended "A Strategic Green Gap
				development in it. Policy CSNDP8 amended :'A Strategic Green Gap, depicted on the Proposals Map, is defined between east and west Credity. Development in it evcent for while onen scace, and that
				Capitals Or well republic on the second black of the second black
		8		
				Proposals Map amended to rationalise the extent of the Strategic Green
				Gap. Amended text defining Strategic Gap: The formal identification in this Plan of the strategic gap has regard to Policy SS6 of the HCS. This policy
				requires development proposals to conserve and enhance those environmental assets that contribute towards the county's
50		I do not think that Morgan's Field should be in the area of Strategic Green Gap. It is an excellent location for a centralised	Thank you for your comment	distinctiveness, among them its settlement pattern and landscape. The parish of Cradley is unusual in having two settlements in such close
59	Dr Susanna Van Marle	resource for the village.	i nank you for your comment	proximity, where the gap between them constitutes a distinctive local characteristic and asset which would be eroded or lost by inappropriate
				characteristic and asset which would be eroded or lost by inappropriate development in it. Policy CSNDP8 amended :'A Strategic Green Gap, development on the Poneorele Nee, is defined between over and work
				depicted on the Proposals Map, is defined between east and west Gradley. Development in It, except for public open space, and that reasonably required for agriculture and forestry purposes or to mitigate
				reasonably required for agriculture and forestry purposes or to mitigate flood risk, will not be supported.'
ļ				
60	Roman Iwanczuk	Scanned and responded separately.		[
<u> </u>		5.1		· · · · · · · · · · · · · · · · · · ·
61	Frank Hare	If housing of the magnitude of 10% are built then to combine it with a village shop, then the Stoddards scheme fits perfectly is accessable to many	We note your comment	No change
		6.1		
		With no pub-no shop at one end of the village where folk live this should be addressed within the plan. The doctors surgery is not enough. Also to maintain and support this village a new larger surgery will be neded. The pharmacy is being overun now	we note your comment	No change
62	Bernard Wright	Prior to any implementation of the NDP a full synopsos must be addressed. 1 the present design and functioning of the pumping station at Kings Bridge 2. The infrastructure of the road network within the village and the access roads from the state of the state of	This is outside the remit of a local plan	No change
		A4103 (Hereford road) to the village. It is absolutely madness going any further with the present matchbox mentality trying to fit 21 century polocies to within the current 18219th century structure of the village.		
63	Tony Madsen	CSNDP8		
	l	no development whatsover should be built on the stragic green gap. One new development will open the flood gates.	Thank you for your support	No change required
		CSNDP2 When considering planning permission thought should be given to way housing property privicy	We note your comment	No change
		CSNDP7		
				Amended Policy CSNDP 7: Areas at risk of flooding alongside Cradley Brook are defined on the Proposals Map. Any development proposals in
				these areas would need to take account of the sequential and exceptions
		No planning permission should ever be considered in areas alongside Cradley Brook	The policy is intended to protect the area around the brook	tests set out in national planning guidance, and of the Herefordshire Strategic Flood Risk Assessment 2009. Where appropriate, mitigation
				measures should be included. The Parish Council will continue to work with other stakeholders to prevent or alleviate flooding at localised
				problem areas also identified on the Proposals Map.
į		CSNDP1		
64	Diane Merker	proctected area of open space. There is a covenant on this area held by the owners of the bungalows preventing building on the ??? Could this area also include that which is council owned eg. Both sides of the road to poundbridge	Please could you clarify your comment	No change
		CSNDP8		
		CSNDP8 Stragic Green gap this should be left undeveloped to maintain the querky historical development of cradley	We note your comment on the Strategic Green Gap	No change required
65	John Davies	1 The development in Chapel Lane should be in a sympathetic to the existing buildings.	Please clarify your comments reference development in Chapel Lane as we are unaware of any	No change
	· · · -	2	proposals	
				Amended Policy CSNDP 2:Planning applications will be granted for small
				scale development only within and adjacent to the settlement boundary in areas defined by the Landscape Assessment as having moderate to
				high capacity to accommodate residential development, and in
				accordance with the policies of the Herefordshire Core Strategy and other
		Designated housing developments to include affordable houses to help keep the village varied in its life	We note your comments	The rest of the parish, including the settlement of Storridge, is defined as countryside, where planning permission for housing will be limited to that
				essential to agriculture, forestry or other defined rural activities in accordance with Herefordshire Core Strategy Policy RA3.
				Proposals for affordable housing, including exception schemes
				covered by Herefordshire Core Strategy Policy H2 and on the Pixiefield site, will be supported.
		3		
				Amended text section 9.4: The Parish Council will continue to work alongside Herefordshire Council to ensure that the public rights of way
		To research a footpath/cycleway to link west to east to provide a safe route to amenities in the village	This will need to be pursued once the plan is in place	alongside mereordishine Council to ensure that the public rights or way network remains in good condition, and to secure significant improvements in and around the settlements, where rights of way could
				provide a safer alternative to walking on the roads .



2	Apper	ndix 6a		
66	Simon Wilson	5.Housing should there be specific reference within CSNDP2 to the fact that in the village survey 81% of respondents favoured developments of 10 units or fewer to frame this wish of the village in policy	We note your comments and thank you for your support	No change
	s	General The is a thorough and comprehensive document. In my opion it reflects the wishes of the village as appressed in the village way of August September 2015. I agree with the principals the document is trying to achieve through the individual policies		
67	Marie clare Blinman	5.3 A good clear document I particularly support the following statements- the NDP will not need to allocate sites for housing and	We note your comments and thank you for your support	No change
		that any new development will be infill/windfall 7.1 neither Herefordshire Council nor the parish Council have the power to alter ANPB boundaries and that the ANOB has additional protection from development		No change
		3 And finally I support the statement that the Parish has a very limited capacity to accommodate further residential development		No change
68	Marie clare Blinman	Attached sheet		
69	Gillian Howard	Amend draft to exclude Morgans Field from the green gap please	We note your comments	Proposals Map amended to rationalise the extent of the Strategic Green Gap. Amended text defining Strategic Gap: The formal identification in the Plan of the strategic gap has regard to Policy SSG of the HCS. This policy requires development proposals to conserve and extensions those districtiveness, among them its settlement pattern and landscapes. The partial of Cradeby is unsual in having the cettlements in such class partial of Cradeby is unsual in having the cettlements in such class proximity, where the gap between them constitutes a distinctive local characteristics and east which would be encoded not only inspropriate depicted on the Proposals Map. is defined between east and weat cradeby. Development in it. except for public open gates, and that reasonably required for apriculture and forestry purposes or to mitigate fixed his, when the supported?
-		8	-	
70	Mrs. E. Gillbert	Since this area is designated an ANOB surely this precludes any more development above Pixi fields as it is. Fairly close maerely fills a gap though trees were lost. The oaks would be in danger as also the ancient hollow way.	We note your comments but Pixiefields is not within the AONB. Comments regarding joining the village settlement areas are noted	No change
		7.2 policy CSNOP5 re East and West Cradley since the primary school is already bulk we have to accept it, but development of village should be to unity East and West-not to encroach outwards into the countryside or to make 1970's development a further eyescre from the malwern hills, see above reference 6.3 CSNOP8		No change
		any development needs to unly the village with modern building techniques there is no impediment to building here, so lets us do what our forebares were unable to accomplish unity the village at the stragic gap		Proposala Map amended to rationalise the each of the Stratege Creen Gap, Amended set defining Stratege Gap. The formal identification in the Plan of the strategic gap has regard to Policy SSG of the HCS. This policy requires development proposales to conserve and enhance those environmental assets that contribute towards the country's period of Condense and the theory of the country's period of Condense and the theory of the country's period of Condense and the country's the period how the the pap between them constitutes a distinctive local characteristics and asset which working the cellerance is such close approximity, where the pap between them constitutes a distinctive local characteristics and asset which working the cellerance east and west condery. Development in it, except for public open space, and that trasonably required for agriculture and forestry purposes of to migger
71	Tracey lwnczuk	8 Attached comment	1	noo nak, minor be apported.
L		Thoughout documement		
72	lan Edger	Generally a well prepared documant.however I have an objection to the terms West and East Cradley, we are one village. There is no West and East Cradley, there is ONE village an amendment to the document is needed to allow for the development of a much needed community facility on Margans Field	Thank you for your support. West and East Cradley will be lower case and purely descriptive. We note your comments regarding Morgan's Field	Proposals Map amended to rationalise the extent of the Strategic Green Gap. Amended text defining Strategic Gap: The formal identification in this Plan of the strategic gap has regardly to PAICS 350 and the FCS. This policy requires development proposals to conserve and enhance those strategic gap and sequely to the strategic strategic and admentioness. Sumos them its bottlement patient and strategic characteristics and asset which would be ended or loss by interpretents, where the gap between them constitutes a distinctive local characteristic and asset which would be ended or loss by integropriste development in P. Policy CSMPB amended 'A Strategic Green Gap, depictation on the Proposals Map, is defined between east and west Crakely. Development in it, escaped to public open gapes, and that reasonaby required to apriculture and lowarpy puppess or to mitigate fixed risk.
L		5.1		
73	Fran Doidge	completions and commitments do not total 93 dwellings as it is unikely 60 houses will be built at PlufileIds. The developer has withdrawn possible due to access and none may peruse this further	We note your comments. Outline planning permission for Pixiefields remains valid for 5 years	No change
ļ		CSNDPA7.6		
		I strongly support heat of the village and am sure some sort of arrangement can be made to support the current butchers who have given us good reliable service. Community is much needed		Proposali Map amended to rationalise the extent of the Strategic Green Gap, Amende tak defining Strategic Gap. The formal identification in the Plan of the strategic gap has regard to Policy SSG of the HCS. This policy requires development proposalis to conserve and enhance those environmental assets that contribute towards the county's distinctivenesa, among them its solutionent pattern and landscape. The proximity, where the pap between them constitutes a districtive local characteristics and asset which would be orded of role by inappropriate development nit. Policy CSNDP amended: 'A Strategic Green Gap, appliced on the Proposali Map, is defined between east and west Cradely. Development in it, except for public open space, and that freasonably required for agriculture and clinesity poposes or to mitigate fibed risk, will not be supported.'
		Although it is stated there is a clear excess of outdoor playing space development this space into actual sports facilities eg. Football field is fraught with delay		No change
74	Sarah Herriot	attached pages		Ţ
				1

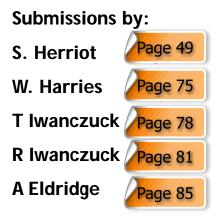
End Of Consultation Submissions



Cradley Parish Council NDP Group

Submissions made as part of the public consultation held in the Parish from March 9th until April 27th 2016 for regulation 14 of the NDP

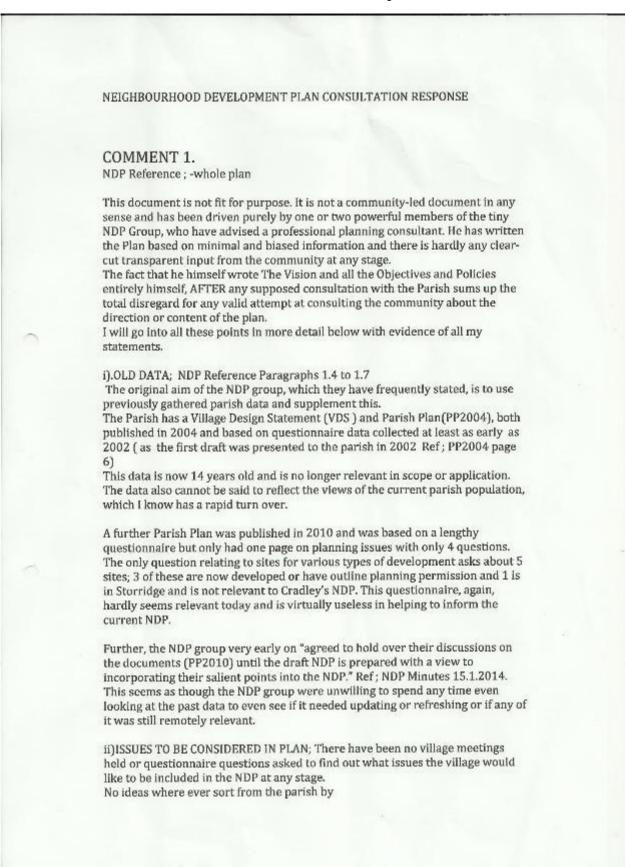
The submissions here were made on separate sheets from the ones provided and are presented as additional to the form submissions submitted







Submission to NDP Consultation by Sarah Herriot







-holding a specific meeting to discuss ideas

- asking for ideas on the Cradley Parish website
- asking for ideas by questionnaire

Furthermore, no local stakeholder groups were identified by the NDP group. No meetings appear to have been held with the NDP group and local stakeholders. I believe there might have some individual chats eg Chris Lowder saw Dr P Dye. Local Businesses were not consulted either individually or collectively. No Parish groups such as the British Legion Club, the School, were consulted. At the inception of the Heart of The Village group, the group was never formally consulted.

iii) OBJECTIVES; I have gone through all the NDP Minutes available on line. This is not a complete record as some are empty of text (eg December 5th 2013), some missing(eg August 18th 2015) and some will not open on line.

I can find no record at all of any discussion about the vision or objectives of the NDP and what policies the NDP group might wish to discuss with the village prior to the first survey being carried out or even afterwards. It is obviously impossible to ask any meaningful questions to inform an NDP if the Objectives and Policies have not be considered first. This is the case here.

iv) 2014 SURVEY; NDP Reference paragraph 1.8

The NDP group in fact chose to base their first " survey " on one used by another NDP group from Cuckfield.(Ref; NDP Minutes 17.7.2013)

It is hard to see how this random collection of questions could be relevant or helpful to inform any unformed plan.

This first survey of just seven questions is just a token attempt at " consultation" by a lazy NDP group. It got the appalling returns it deserved, with only 74 responses, showing just how disengaged the parish were with the perfunctory survey and the whole NDP process itself.

There is a "survey analysis" on the NDP website produced as a document by one NDP member but it is not mentioned in any minutes and never seems to be referred to or mentioned again by the group or used for any purpose by them.

v) POLICIES; The NDP group were repeatedly asked to come up with their objectives and policies by the Hereford Planning Department NDP support team members and repeatedly failed to do so.

Ref ;NDP Minutes 7.8.2014 Gemma Webster said the next steps are "1.prepare draft policies ie the key issues to be included in the plan."

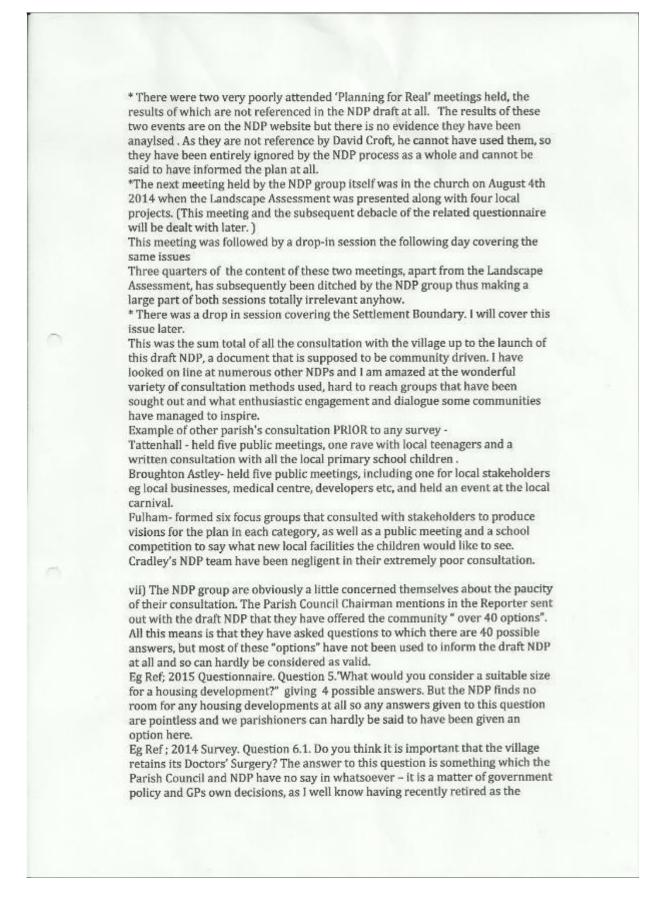
Ref; NDP Minutes 24.3.2015 Karla Johnson "indicated the need to move to vision statement, objectives, policy for the NDP."

vi) PUBLIC MEETINGS -

These have been minimal, especially prior to launch of the draft plan: *The NDP was launched very briefly at the end of a meeting held in response to the closure of the Cradley PO and Stores in 2013.

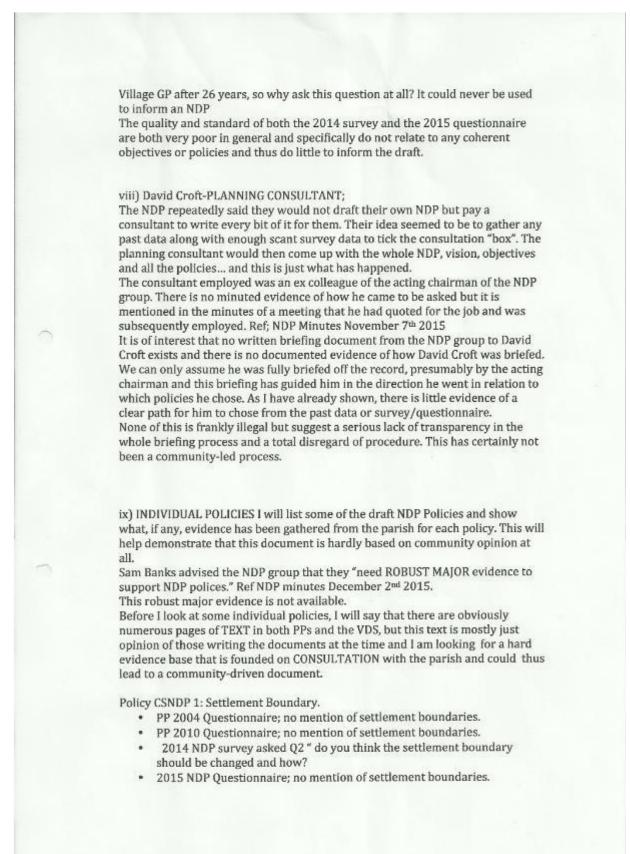






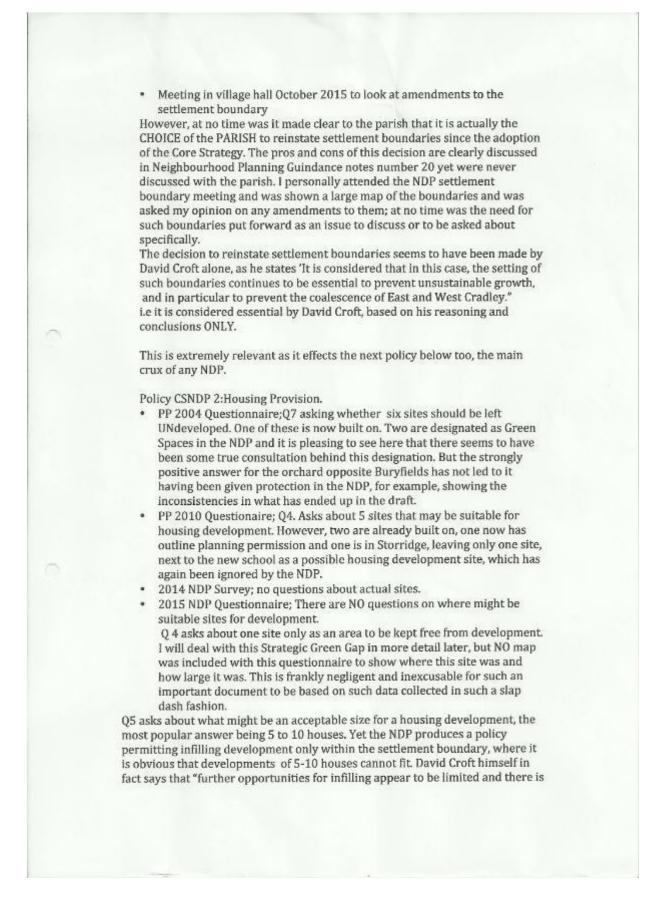
















no scope for the allocation of further sites for housing within the existing settlement boundary. Ref. NDP paragraph 8.1

The acting chairman of the NDP group said herself that 'The PC have decided to go for smaller housing plots and windfall, clearly showing the parish itself have not influence this decision". Ref; NDP minutes December 2nd 2015.

Thus not only have the parish not be consulted on this policy but it is totally inconsistent to offer up the settlement boundary as the ONLY place in the parish where housing development can take place yet assert further on in the same draft that there is not room for this, and certainly no room for the 5-10 house developments the parish favour. Furthermore, this demonstrates that this is not a positive planning document making any provision at any future housing save limited windfall.

Sam Banks said " a small allocation/infill could be suggested as well to ensure deliverability the (sic) housing figures." Ref; NDP minutes December 2.2015, a meeting at which David Croft was present. This has not been done

Landscape Assessment March 2015

This document was produced at great expense and presented to the village at a meeting on August 4th 2014 and at a further drop in session on August 5th 2014. It was billed as being the basis for the whole NDP and it was suggested it would be used in a similar way to that used by Colwall in their NDP is sites for residential development would be identified, colour coded and prioritized on the basis of the assessment.

However, this expensive assessment seems to have been fundamentally ignored by both the NDP group and David Croft after its presentation to the parish. It's result show 9 sites with medium capacity or above for residential development but no suggestion is made ever that these sites be used for such and David Croft goes so far as to say "thus it can be concluded that from an environmental and landscape perspective, the parish has a very limited capacity to accommodate further residential development without significant adverse effects." Ref NDP paragraph 7.2. Again, this is a conclusion apparently reached by David Croft alone, and certainly not based on any discussion or consultation with the parish. If there is only "limited "capacity, in 9 sites, should we not be discussing this and asking the parish which areas are most suitable and so utilizing any available capacity it in a positive planning document? The whole management of this Assessment seems very inconsistent and it does not actually appear to have been used to inform any of the draft policies at all in the end

The issue of the LCA and the Strategic Green Gap will be discussed later.

Policy CSNDP 6; Local Wildlife Sites.

There is no mention of any hard evidence of consultation about this site in any documents.





Policy CSNDP 7; Areas of Flood Risk. There is no mention of any hard evidence of consultation about these areas in any documents

Policy CSNDP 9; Conservation Area. There is no mention of any hard evidence of consultation about this area in any documents.

Policy CSNDP 10; Protected areas of open spaces. The only hard evidence of consultation about these areas was produced in 2002 or earlier.

COMMENT 2.

NDP REFERENCE-CSNDP POLICY 3; ECONOMIC DEVELOPMENT This is labeled as economic development on page 10 and mentions Ashvale Industrial Estate. On page 19 it is labeled REDUNDANT BUILDINGS and does not mention Ashvale industrial estate.

I suggest this is altered to be consistent.

COMMENT 3.

NDP REFERENCE -CSNDP POLICY 7; AREAS OF FLOOD RISK i) I do not understand the wording of this policy. Does it mean development in the DEFINED AREA will not be permitted? Or does it mean that the NDP will not be permitting destruction of the Indonesian rain forests for a palm oil planation or any other development anywhere at all?

I suggest the wording is altered to be entirely clear about the area in which development will not be permitted, or the Policy remains entirely meaningless.

ii) Flood risk is covered by national Policies and is overseen and enforced by the Environment Agency. I do not believe this policy should be in the NDP at all.

 iii) The NDP group itself appears to uphold this view when it says it plans to write in the next issue of the Reporter to correct any misunderstandings that;
 "4) Concerns outside the remit of the NDP –eg Flood Risk, Transport Problems" etc.

Ref; NDP Minutes 11th April 2016

COMMENT 4. NDP REFERENCE -CSNDP POLICY 8; Strategic Green Gap.





This policy is the most flawed from the outset. I will outline the many issues involved.

1. TWO SETTLEMENTS?

The Draft NDP says the village of Cradley is actually two distinct settlements and it goes so far as to name them Cradley and Westfields, based on OS maps. Initially the draft used these terms throughout, but this was quickly amended by the NDP group as being unacceptable. The draft now goes on to use the terms West Cradley and East Cradley, saying this is "local usage." This is not local usage- I have lived and worked in this village for 28 years and have never heard anyone refer to anywhere at all in the village in such terms.

The village is indeed made up of two parts with somewhat of a space in it's middle but both parts still remain Cradley. The Church is in Cradley, the Surgery is in Cradley , the School is in Cradley, the Butchery is in Cradley .It is one village.

Looking at the space that exists in the middle of the village, it is not really a gap at all but contains several houses along the whole length of Chapel Lane to Pound Bridge, almost equal in density to those houses along the B4220 at Stoney Cross which are included in the Settlement Boundary. Logically the whole of Chapel Lane could be included in the Settlement Boundary but for some reason it appears not to be.

The Hereford Core strategy itself, Policy RA2, in fact defines Cradley as one settlement.

Parish documentation is confused about the issue: the PP 2004 talks about "maintaining the green area between two parts of village" (i.e. one settlement) REF; PP 2004 Housing and Planning 6.2.

The VDS talks about "the single most significant space IN the village" (i.e. one settlement) yet also goes on to say " it divides the village into two distinct settlements". VDS seems to want two settlements to exist whilst at the same time confirming a single village entity.

My point here is that it is not a cut-and-dried FACT that the village consists of two separate distinct settlements with individual characters and identities; we are ONE village. I would go as far to say that MHDC planning department were wrong to use the term in the first instance.

The village has never been asked if it wishes to consider itself two such separate settlements. I think the resounding answer would be that it does not wish to do so. To describe Cradley village as two separate settlements is a convenient fiction invented by those writing planning documents for the village for many years and appears to have taken on an accepted reality for some.





2.THE STRATEGIC GAP DEFINITION

It is agreed there is a space in the middle of Cradley. But to define it as a Strategic Gap is not just a name; it carries specific planning meanings;

It is a term previously used in planning to achieve a number of strategic planning AIMS-

-to maintain the separate identity and amenity of settlements. -to prevent settlements coalescing.

It would appear that this term cannot be applied to the area in the middle of one village with an inclusive identity (see 1. above) if it's actual AIM is preserve the identity and amenity of TWO separate settlements.

It would seem the specific term has been specifically chosen by those writing the planning documents precisely to utilize the second aim, to prevent coalescence (i.e to stop housing development) whilst ignoring the first aim.

The village has never been asked if it wishes to be prevented from coalescing. For the village, it could be considered socially divisive and detrimental to village cohesion and unity to have such a big space.

Ken Nason, vice PC Chairman, has recently offered a new definition of the strategic gap as "that between two settlement boundaries". This does not define the gap in the draft NDP. If it did, the gap would also include all the land inside a straight line between the western border of the new school site all the way to Stoney Cross at the junction of the B4220 and the A4103. The proposed gap has a differently defined north/north west border, but it is impossible to say on what grounds this border has been chosen and would appear to be arbitrary.

3. THE HISTORY OF THE STRATEGIC GAP- from parish documents available on the PC website.

a) The Malvern Hills Local Plan map 1992(1994)

Ken Nason and the NDP acting Chairman both say the area proposed in the draft NDP was first described by The Malvern Hills Council in a map produced in 1992. This map itself is not quoted or reproduced in the PP 2004 or the VDS or PP 2010. This map is not on the current NDP website nor is not quoted in the draft NDP as a reference. The MHC map is 24 years old and is obviously of no relevance now that Cradley is in the planning jurisdiction of Herefordshire.

b)PP 2004 and VDS

The PP 2004 seems to have no detailed map at all of the strategic gap attached to it on the Parish Council website, just a photograph with Strategic Gap written over the Bean field/Green Farm field.

The VDS has the same photo (map 1) and two maps of the strategic gap- one a Google map (map 1) and two plans (map 2 and 3)

Both these maps have STRATEGIC GAP written in bold type over the Bean Field/Green Farm Field, with no boundaries to the area drawn in .It is impossible for anyone to clearly interpret the shape and extent of this gap from any of these maps. Taking it at face value, it is reasonable to assume the writing refers to the





field over which it is written as NO boundaries in any direction are drawn. This is particularly the case with Map 2, which shows Morgans' Field as a different coloured space from the Bean Field/Green Farm Field, thus lending weight to the idea that Morgans' Field is excluded from the gap. However the text does say the gap straggles the brook, so it is possible the gap may include Morgans' Field, but it is far from certain from the map alone.

If we go on to analyse the text of the VDS in more detail, it says the Strategic Gap "is surrounded in the main by hedges with willows and other native tree species ...and is used principally for grazing and silage/hay production." This text does not seem to me to be describing a very large area including two roads, a bridge, a footbridge, numerous houses and gardens and the old village pub that the draft NDP proposes.

Furthermore, in the VDS appendix C view 731.469 it states that the "bank rises up to the 16 acre field that forms the MAJOR part of the strategic gap ". This 16 acre field forms less than a third of the new proposed gap, so could hardly be described as forming a major part of such a gap.

These quotes above demonstrate the ambiguity in trying to define the extent and boundaries of the strategic gap, as is discussed in the VDS.

My own view is that the VDS is talking about a moderate gap of either the Green Farm Field only or the Green Farm Field and Morgans' Field, but it is impossible to know from any hard data available.

c)Carley Tinkler's Landscape Capacity Assessment.

Carley Tinkler talks in her report about yet another strategic gap in landscape terms. She defines it as the land between two settlements, again reinforcing the myth that there ARE two settlements in the village. In the map she supplies (NDP website, Landscape Assessment, "Study Area") she shows a very large gap very similar to the proposed draft NDP gap.

Yet in 4.4.9 she clearly states "it should be noted that the strategic gap referred to here is not the same as that in the VDS."

Why should she state this if the VDS gap and the gap she describes are virtually the same? It only makes sense if she thinks that the VDS gap is very different i.e smaller ?

Again this just demonstrates the utter confusion about the extent of the strategic gap and how unclear the issue is, and this is from a consultant employed by the NDP itself.

d) NDP draft

The HOV group have always known that the VDS was inconclusive in its determination of the strategic gap. This is why we asked the NDP group to include a map clearly showing the extent of the gap with their 2015 questionnaire to the parish. This request was made by myself and Alan Eldridge at the NDP meeting on August 18th 2015. There are no minutes of this meeting currently available on the parish website. The request for a map was turned down by the NDP group as a whole and I remember the words "everyone knows"





where the strategic gap is" and several members of the group offered their own, differing definitions.

The NDP group missed the opportunity to be clear and transparent about the proposed gap's exact extent and one may wonder why. It is clearly poor practice for a group producing a supposedly evidence- based planning document to be deliberately unclear and not straightforward about trying to ascertain the views of the Parish on the strategic gap.

It is possible that there was some degree of manipulation of the question and the information supplied to receive the answer the NDP were actually seeking, although this remains impossible to prove one way or the other.

The points a) to d) above show the lack of clarity and precision in all the parish planning documents to date. The extent of this gap has been shown NOT to be clearly or transparently defined and never has been.

The first clear and conclusive evidence shown to anyone in the parish of the new proposed strategic gap's extent was when the NDP draft was printed, long after the NDP questionnaire concerning the strategic gap had been issued, answered by the parish, analysed and incorporated into the draft.

4.THE STRATEGIC GAP in planning.

The term strategic gap is not a term reference in the Nation Planning Policy Framework (NPPF)

It is not a term used in Hereford's Core Strategy or in Hereford's Planning Guidance for Neighbourhood Planning, or in its glossary of planning terms.

NPPF paragraphs 76 and 77 are specific in terms of what Neighbourhood Plans can do in terms of identifying green areas for protection.

The area proposed in the draft NDP is too large to be designated as a Local Green Space. In any case the NDP lists other areas to be preserved as such Local Green Spaces.

The area is clearly not Green Belt land.

Thus it is unclear what the statutory basis for the strategic gap is.

5.EVIDENCE THE COMMUNITY WISHES THE GAP TO BE MAINTAINED.

What evidence has been used to clearly demonstrate that the parish wish the strategic gap to be maintained, as currently defined by the draft NDP, and in the current context of options available to the parish? The NDP has a duty to reflect the views of the parish so it is vital that the evidence base used is robust, clear and transparent, up to date and inclusive. I plan to demonstrate that the evidence used in the formulation of Policy 8 is none of the above.

i) Again, as in COMMENT 1, I am looking at hard evidence of the parish being CONSULTED about the strategic gap here, not references in any text that are just opinions of those writing the documents.

There are NO specific references to the Strategic Gap in any of the following; PP 2004 Questionnaire

PP 2010 Questionnaire





NDP Survey 2014

ii) The NDP questionnaire 2015;

This asks specifically about a new entity, the Strategic *GREEN* Gap. This is the only site they ask about .Why? It is suddenly important for them to ask about this one area, and I suggest this is because they realized themselves that they was actually no data at all to support the idea of the gap or the apparent sanctity of the gap or its supposedly cherished status.

Before we look any further at this questionnaire, we now need to consider the Heart of the Village project.;

This is a Community Benefit Society set up by 6 locals with the intention of providing a community shop, café, play area in he centre of the village

At the request of the Parish Council, the Heart of the Village group looked at all options available to the parish for this community shop and cafe. Numerous stakeholders where seen and consulted, including two developers, over many months. An Options workshop was held in January 2015 in the village school attended by about 50 parishioners, including some NDP members, who worked in small groups looking at pros and cons of each option. Following this meeting an options matrix was produced showing the four main viable options. This is just the sort of work the NDP group should have been doing themselves. One of the options was taken up by the HOV, namely a community shop, café and play area in Morgans' Field. This field has been generously offered as a gift by the owner to the HOV CBS. Three other village shops were also proposed by two separate landowners, all involving housing developments.

In April 2015 The NDP met with the proposers of the options and it was agreed that the following would happen -

Four options would be put to the parish by the proposers at a PC run meeting with short presentations from each, followed up by stalls at the back of the church with more information.

This was held on June 3rd 2015 and 200 or so locals attended. The Parish Council chairman announced that a questionnaire on all the options would be put to the parish by the end of June. Ref; contemporary notes kept by HOV member and tape recording of meeting.

On the 4th of June a drop in 'Options Bazaar" was held in the village hall when the same information was presented. This was also well attended and well received.

The landscape assessment was also presented at both these events.

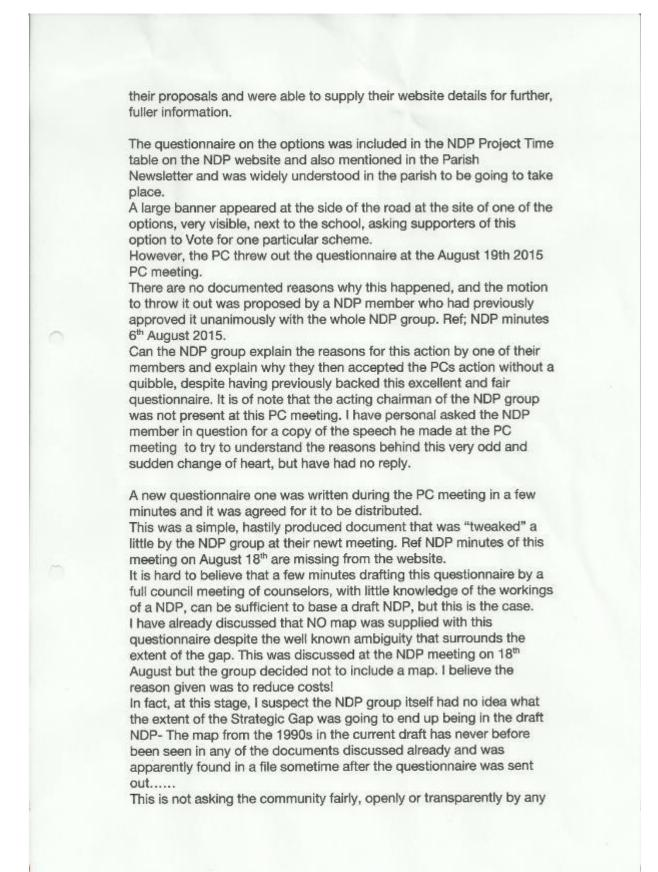
Next a consultation questionnaire for these options was produced by NDP group.

- work on this complex questionnaire took until August 2015.

- proposers of the options were each allowed 60 words to put forward











stretch of the imagination.

The HOV group also asked the NDP group to define the word "development", as we felt many people would assume it mean housing only. The NDP group took the term to mean ANY development. The arrogance that no definition was required to help make the question as clear and simple as possible is astounding.

This questionnaire is flawed and not fit for purpose.

The PC Reporter Autumn 2015 was delivered to each residence in the parish along with the new questionnaire.

The PC Chairman wrote an article that was deeply misleading and appears to have been deliberately so over two issues.

 He said that "three of the four projects which have been presented in one way or another to the community over the past six months or so, were more or less dependent upon the backing of commercial finance."

Two options were fully commercial but two were not - the HOV project and the sports club project. The PC Chairman had know this, since at least April when the HOV project was formally presented to the NDP as a purely Community- Led venture with no commercial element whatsoever.

This particular comment shows a total disregard by the PC chairman to attempt to correctly inform the village, and I believe it was a deliberate attempt to misinform the parish. I am unable to say it is a frank lie, but it as close as possible as it can be to being so.

2) The PC Chairman also comments that the original questionnaire "might appear to be promoting commercial development."

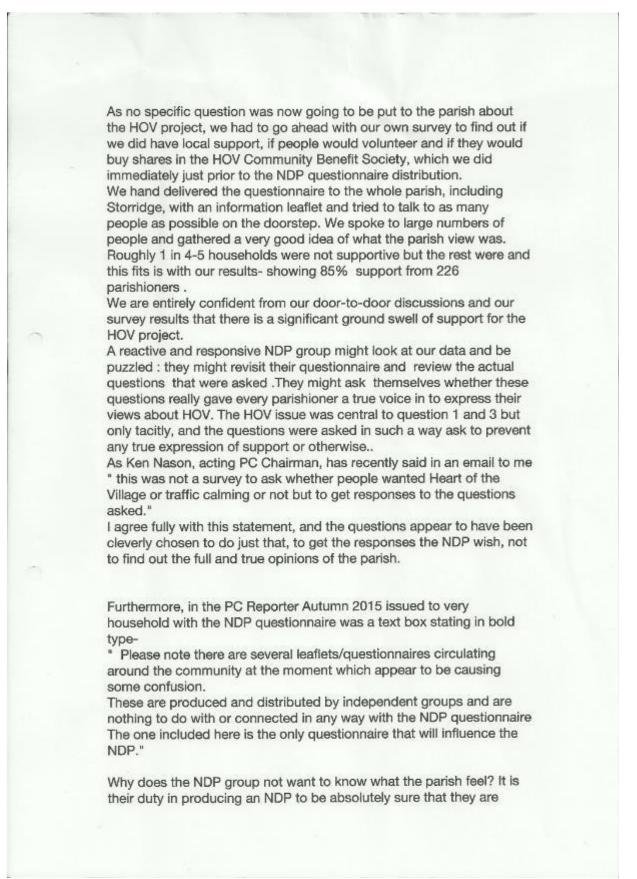
This has been discussed with Sam Banks, Head of Herford Council Planning Department NDP Support Team, who agrees that asking a question about commercial projects is NOT "promotion" and that asking such questions about such projects is exactly what NDP groups should be doing. This has been pointed out to the NDP group numerous times, along with suggestions to check this with all the NDP guidelines, both national and local, and with their local NDP support officer.

I believe this article by the PC Chairman was not just incompetent but was a deliberate attempt to misinform the parish about the HOV project.

I also firmly believe that the original questionnaire was not only fit for purpose but offered the parish an opportunity to voice their views about some very real and relevant options and that they have now been denied this. There is now in the parish, genuine confusion and upset about both the draft NDP itself and the planning applications of two of these options that could have been prevented at this stage by the clear and helpful original questionnaire.

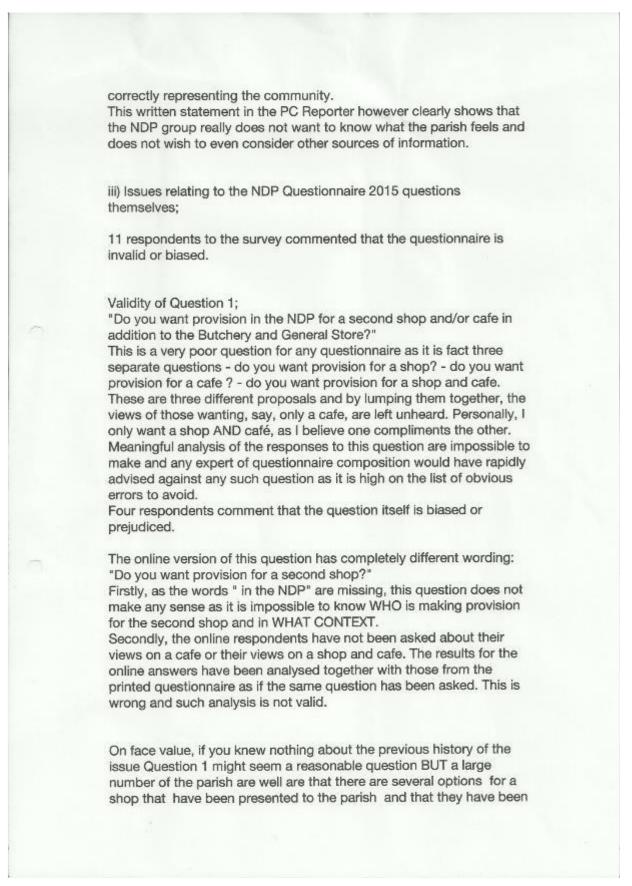
















promised a vote on these options by the Parish Council Chairman. This completely alters how people will answer this question as they struggle to give their views. This can be demonstrated by the following example- a respondent could be firmly against the HOV project but not be unhappy about a shop at Church Stile Farm. They know there are at least these two options for a shop but can't see how to answer this question to express their view. In the end, they might be so agonist HOV that they feel forced to answer NO to the question, whilst actually supporting the Church Stile shop. This example sounds pedantic but clearly shows that asking this simplistic question is not valid in the context of the parish back story. This is upheld by the comments accompanying the questions 1 and 3 where many people have tried to express a view about where they want a shop although they have not been directly asked to do so.

The parishioners have been totally disenfranchised by this simplistic question.

Validity of Question 3;

Do you want the NDP to keep the area often referred to as the "Strategic Green Gap" between East and West Cradley as an area free of development?

No map was proved with this question as already stated. 8 respondents commented they did not know where the gap was/ why was no map provided, or that the question was misleading. It is not a valid question as the area in the question is not defined. Had any parishioner turned to the NDP website for clarification, the only maps are the inadequate ones already decribed. Can the NDP group reassure me that every parishioner in Cradley and

Storridge knew the exact and full extent of the gap as defined in the NDP draft? They cannot.

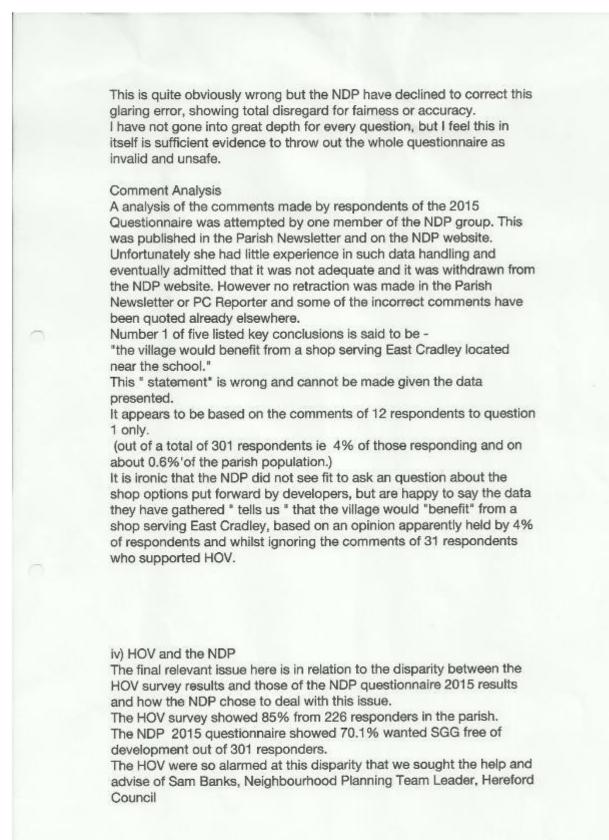
Questionnaire results themselves;

The presentation of the results of Question 3 data is invalid. This has been pointed out to Councillor Ken Nason who correlated the data by myself and by another parishioner. Ref; email from Ros Pickering to Parish Council He stands by his analysis.

17 respondents to this question clearly qualified their answers saying they did not wish HOUSING development in the strategic gap but were happy for the HOV project to be built in the gap. 'Despite these clearly stated qualifications, these respondents answers have been taken by the NDP to mean that they want NO development of any sort in the strategic gap, thus counting towards the "70.1% who are in favour of preservation of the strategic green gap" (ref NDP draft page 4)

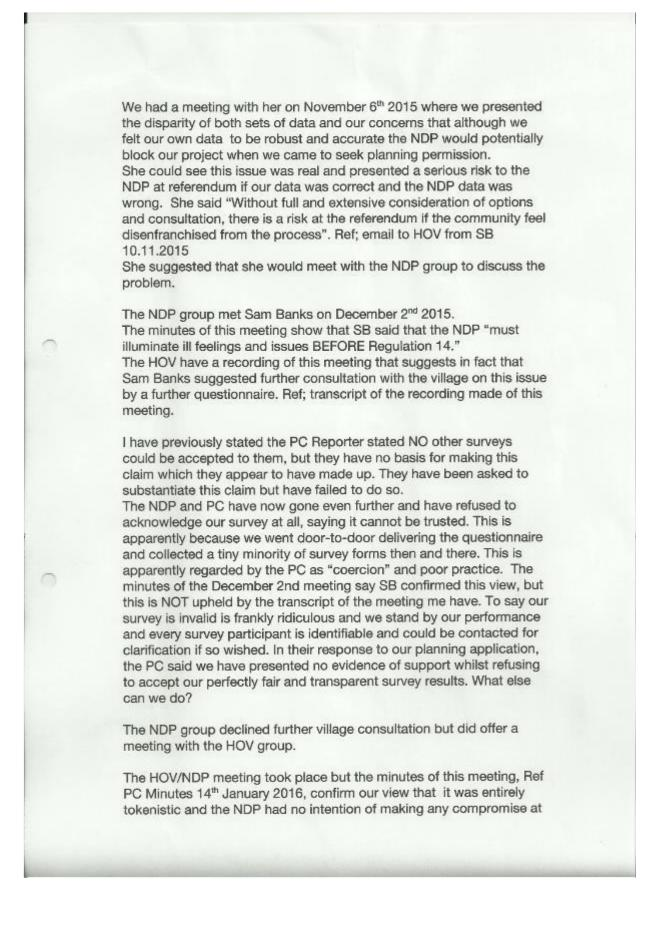
















all to accommodate the HOV project in any way. Eg The acting chairman of the NDP group reiterated the claim as they "can only use the particular evidence received for the NDP" and that, more alarmingly, "any proposal has to conform within the policies of the plan", showing that the NDP had already decided their policies and no intention of altering anything at all

David Croft was unable to suggest anyway out of the stalemate. The NDP thus moves to Regulation 14 with a recognized issue with their consultation process that they have decided not to resolve. It is hardly surprising that there is now further confusion and division, which so easily could have been resolved by a clear, transparent questionnaire in the first place.

The points above demonstrate the defects in the whole NDP 2015 Questionnaire upon which Policy 8 is based. The flaws are such that the whole NDP could possibly be rejected by the Inspector.

I would suggest the NDP and the PC revisit the whole issue of the original options and present the original questionnaire to the parish to resolve the issue fairly and transparently once and for all.

The other simple option would be for the NDP group to recognize the HOV survey showing 85% support for the HOV project, coupled with a recognition of the inadequacy of their consultation process on the Strategic Gap. This would leave the way forward for a simple compromise to alter the SG extent to EXCLUDE Morgans' Field. The CSNDP Policy 8 would remain strong and powerful, the NDP remains a Policy based document and risk to the NDP at referendum is removed.

27.4.2016





REG 14 RESPONSE TO S HERRIOT

Please note we cannot respond to any comments that refer to recordings unless you can provide us with full copies of the recordings (not transcripts).

1. Use of Parish plans 2004, 2010 and Village Design Statement (VDS) as basis of the NDP evidence base

The development of the NDP commenced in June 2013. This was less than 3 years after the publication of a comprehensive Parish Plan update in 2010 which had involved the following consultation process:

- Steering group led the process with 6 specialist topic groups covering the following areas: Transport and Community Safety, Footpaths, Wildlife and Environment, Leisure, Sports and Facilities, Health Care & Education, Housing & Planning, Employment, Business & Agriculture.
- Planning for Real events at Storridge and Cradley Village Halls and the British Legion
- A thorough questionnaire that explored all the topics and had a 59% response rate (411 questionnaires returned out of 700 distributed.)

As this was such a relatively recent undertaking it was agreed with Hereford County Council (HCC) Neighbourhood Planning that the 2010 Parish Plan and its supporting consultation would be used as the basis of the NDP and further consultation would be undertaken to address any changes that may have taken place in the intervening time period. *Ref NDP minutes: 5th December 2013*.

The VDS had been considered fit for purpose as part of the Parish Plan 2010 update and continued to be used to support planning decisions by the Parish Council (PC), hence these documents form the evidence base for the NDP.

2. Use of Cuckfield NDP

Neighbourhood planning only came into being in April 2012 under the Localism Act. Cuckfield was appointed by the Department of Community and Local Government (DCLG) 'Front

Runner' status in 2011 and was part of an early group of Town and Parish Councils to adopt the principal of developing a neighbourhood plan i.e. it had been selected by the Government to lead the way in neighbourhood planning. Hence it was selected by the NDP working group as a suitable template to follow at that time in the absence of local examples.

3. Consultation

See Consultation Statement for full review of all consultation undertaken. Summary:

- Detailed consultation for updated Parish Plan 2010 (described above)
- Launch of NDP process at public meeting in August 2013 (attended by HCC neighbourhood planning officer)
- Questionnaire circulated to all households in the village and publicised on the website and throughout the village 74 responses
- Planning for real events at Cradley Village Hall, Storridge Village Hall and British Legion attended by in excess of 100 people.
- Public meeting to launch Landscape Capacity Assessment August 2015 over 2 days attended by over 200 parishioners.





- Questionnaire September 2015 301 responses out of 1368 distributed (22%)
- Settlement boundary review October 2015 attendance 40
- Specific consultation meeting 14th January 2016 with HoV to discuss their concerns which confirmed that the only outstanding issue was the definition of the 'strategic gap' (see minutes 14.1.2016).
- 4. Membership of the NDP Group

The NDP Group was set up as a working party by the PC in June 2013. A core membership of four Parish Councillors including the PC Chair and the individual who would later become the Chair of the Heart of the Village Group (HoV) have been members since the inception. Other members drawn from the PC as well as other parishioners have joined and left throughout the lifetime of the project.

At the launch meeting of August 2013 approximately 40 people expressed an interest. As agreed at the NDP Meeting of 21st August 2013 some of these were contacted by the individual who was to become the Chair of the HoV (email dated 15.9.13). None of those contacted chose to join the NDP Group.

During the lifetime of the project any individual who has expressed an interest has been encouraged to join as evidenced by attendance lists at all meetings and has included representatives of HoV as well as landowners of other proposal sites. All NDP meetings are advertised on the PC website and agendas and minutes are also held on the website for public viewing.

5. Option analysis

The Cradley and Storridge Environmental Report (HCC Mar 2016) identifies 48 options that have been considered as part of the NDP process (including the HoV project).

The Landscape Capacity Assessment Mar 2015 identified 82 parcels of land in and around the developed area of the parish and ranked those sites in terms of capacity of development.

The HCC Core Strategy was approved in October 2015. Cradley is listed under the Core Strategy Policy RA2 policy as a village where proportionate housing growth will be appropriate NB. Storridge is not on the RA2 list and is classified as 'open countryside' Using the 14% requirement, 103 is the minimum housing target figure for Cradley parish in the period 2011-31. A large housing development at Pixiefield was granted planning permission for upto 60 houses in May 2015 which brought the total committed developments to 93.

It was concluded on the basis of consultation that as the parish did not need to find a large number of houses it is not appropriate to select further sites and rely on infill/windfall development. This approach was confirmed as acceptable at the meeting with HCC Neighbourhood Planning (December 2nd 2015). This is consistent with the expressed views of the community in favour of small developments, whilst enabling sufficient allocation of housing to be provided

Strategic Gap

The Strategic Gap is defined as "The single most significant space in the village and





central to its character is the "green gap," straddling the Cradley Brook and westside, dividing the village into two distinct settlement areas" (paragraph 7.1 Village Design Statement 2004 and 2010).

Morgan's Field is identified as an 'important space' in the Village Design Statement (2004) specifically to retain the rural character of the village and its distinctive settlement pattern. It forms part of the Strategic Gap which has been in place since 1998 to prevent coalescence between the two parts of the village. Any development on the site will set the precedent for development elsewhere in the Strategic Gap contrary to long standing village objectives and is supported by the majority of parishioners when consulted in October 2015.

7. Commissioning and briefing of consultant

It was decided early in the process that using an external consultant to draft the plan would be the most time efficient approach. Paul Esrich, Unit Officer of the Malvern Hills AONB offered his professional support and provided a fee quote (*Letter dated 14th September 2014*).

The NDP group were advised by HCC Neighbourhood Planning in August 2015 (see *minutes* 6th August 2015) that it was strongly recommended to use an MRTPI planner to draft the plan, to both enable a claim for funding as well as to deliver a good product. Up until that point it had been the PC's intention to commission Paul Esrich of the AONB, but he is not MRTPI and, therefore, was no longer considered appropriate. A list of consultancies was provided by HCC, all of which were mainstream planning consultancies. Knowledge of the sector and the rates that are charged, given the available budget, it was realised that the majority of the work would be undertaken by a junior if a mainstream consultancy was commissioned. Instead, recommendations were sought for an experienced independent planner. David Crofts of Estcourt Planning was suggested as a MRTPI registered planning professional with over 40 years' experience.

David Crofts was approached to see if he would be interested in the project and the Parish clerk invited him to meet the PC. Following the meeting, David Crofts prepared his proposal which was approved by the PC by a majority at the meeting of 13th October 2015.

All subsequent communication has been by email and can be made available for review if required. The brief was agreed at a meeting of 18th August 2015 (attended by the respondent) and is attached.





Sarah Herriot Response **Cradley Neighbourhood Development Plan** Brief for initial draft. 1. Review of relevant background documents, listed below. Cradley Conservation Area Map June 1976 Hard Copy Malvern Hills District Local Plan Pt3 - Draft written statement 1992. Hard Copy • Parish Plan 2004 Website Village Design Statement 2004 Hard Copy HFDS UDP Public Enquiry for Parish Plan 2005 Hard Copy Cradley Parish Plan 2010 - Footpath, Wildlife and Environment Group First Meeting **Brief Review of Previous Plan 2008** Hard Copy 'Planning for Real' prior to Parish Plan Review 2009 Hard Copy Parish Plan Questionnaire for 2010 Plan Review Hard Copy • Parish Plan Review 2010 Website and Hard Copy Core Strategy Pre-submission - Rural Policies July 2013 Hard Copy 'Planning for Real' Questionnaire and Responses June/July 2014 Hard Copy HFDS NDP Scoping Report July 2014 Hard Copy HFDS Map for NDP Survey showing Settlement Boundaries etc. Hard Copy HFDS Land Liable to Flooding Map (policy DR7) Hard Copy HFDS Settlement Boundaries and Tree Preservation Orders Map Hard Copy HFDS TPOs, Listed Buildings and Conservation Map 2008 Hard Copy HFDS **Coded Location Plan for Public Rights of Way and Highway 2015** Hard Copy Thumbnails of Photographs used in Reports CDs and Hard Copy Cradley Neighbourhood Development Plan Landscape Assessment Report 2015 Website Cradley Parish Council Flooding Report Hard Copy Parish Plan Review 2010 - Comments on changes and progress since publication Hard Copy





Sarah Herriot Response

Hard copies are retained in the Heritage Room, Cradley Village Hall. Electronic copies available from <u>http://www.cradleyparishcouncil.org.uk/NDPSUB</u>

2. Produce draft plan for Cradley and Storridge, based on above documents, contents and level of detail based on Tattenhall Neighbourhood Plan (<u>http://tattenhallpc.co.uk</u>) and Whitbourne draft plan (<u>http://www.whitbourneparishcoucil.org.uk</u>.

Cradley Plan should be approximately 30 pages long, plus maps / images / appendices for reference documents.

Suggested headings (drawn from model plans above):-

Introduction and Background Vision and Objectives Sustainable Growth Housing Growth and the Settlement Boundary Local Character, Conservation Area and AONB Landscape, Environment and Flooding Local Facilities Local Economy Transport and Communications Building Standards Plan Delivery and Implementation

Sarah Herriot - responses to points raised re. CSNDP policies.

CSNDP1

Throughout all consultations and previous plans there was an assumption that Cradley village has a settlement boundary which protects unmanaged spread of the settlement. No suggestion has been raised at any previous stage that this should be removed. Therefore, when our consultant advised the NDP group through the first draft plan, that the adoption of the HCC Core Strategy removed all settlement boundaries unless specifically included in local NDPs, he included a recommendation that the NDP should review and include settlement boundaries for Cradley. Consultation with HCC confirmed that this would be an appropriate element of the plan, and following HCC advice a separate consultation exercise on the settlement boundary was held. This has led to some amendments. At no point in any consultation process has it been suggested that Cradley would benefit from removal of the settlement boundary. The consultant drew the attention of the NDP group to the fact that the settlement boundary effectively does not exist unless / until specified in the NDP and assumed from information in previous plans and consultations that the community would wish to re-establish it. It was not his decision to do so.

CSNDP2

Early in the NDP process, it was decided following discussion with HCC that the plan would not identify specific sites for development. This was consistent with the expressed views of the community in favour of small developments, whilst enabling sufficient allocation of housing to be provided. Provision of additional housing through windfall /infill does allow





Sarah Herriot Response

for developments of 5 - 10 dwellings, evidenced by sites such as Fairlea Close.

In considering amendments to the NDP following this consultation exercise, direct references to the findings of the Landscape Assessment re. suitability of different sites for development will be reviewed.

CSNDP 6 No specific consultation was conducted as wildlife protection is governed by national policy and the NDP will need to be fully compliant.

CSNDP 7 The NDP will be fully compliant with national and local flood policies, and will also address specific 'flash point' events raised by members of the community.

CSNDP 6 No specific consultation was conducted as conservation is governed by national policy and the NDP will need to be fully compliant.

CSNDP 10 Comments are noted. Consultations have by implication involved responses re. protection of open spaces.

CSNDP 3 The draft will be amended to correct this inconsistency.

CSNDP 7 - Flood Risk.

As the title of the plan indicates, all policies relate to the parish of Cradley and Storridge. In reviewing the plan we will seek to ensure that all policies are as specific as possible.

Although flood risk is governed by EA policy, it is appropriate for local plans to include local issues and to be informed by local intelligence on how and where flood risk exists. This is because flooding that can cause local impact which is significant locally but not necessarily captured by national agency data.

CSNDP 8

Usage of 'East Cradley' and 'West Cradley' will be removed from the plan. Where necessary east and west will be used descriptively for the two settlement areas that constitute the single village of Cradley.

Terminology used to describe the area between the two settlements will also be reconsidered, to make it as specific and appropriate as possible, and to refer more explicitly to the findings of the Landscape Assessment. The outcomes of various consultation exercises indicate majority support within the community for the principle of keeping the distinctive space between the settlement boundaries free from development, and this principle will therefore be retained as a core Policy in the NDP.

End of Submission by S Herriot & NDP Response





<u>Wynne Harries - Consultation comments on the draft Cradley</u> <u>Neighbourhood Development Plan as at April 2016</u>

At this stage, I should like to make the following points for your consideration, and I very much hope that there will be a positive response. The NDP must surely take into account a range of views on various parish matters – I am concerned that the process leading to this Plan has been questionable in many respects, and therefore adjustments should be considered now to ensure the best Plan for the future, taking into account a greater range of views and aspirations within the Parish.

1.11 NDP Questionnaire [also refer to Appendix 2 on Page 25]

The process leading up to the adoption by the Parish Council of the format for the questionnaire was extremely dubious in that a detailed questionnaire worked up by the Cradley NDP working group was altered and "simplified" dramatically by the full Council, resulting in a questionnaire that had various problems:

Question 1 – second shop favoured by a majority. The questionnaire did not allow for opinions to be expressed on the location for such a shop, even though this choice had been promised to the Parish beforehand (and had been in the working group's proposals put to full Council).

Question 3 – strategic gap. The results of this question must be in doubt as no map was attached to the questionnaire indicating where exactly the gap was proposed to be. In addition, it has become clear since this questionnaire was issued that some people said "no" to development feeling strongly that they did not want housing, but were happy to support a community facility such as a shop/café in this area. The questionnaire, by being "simplified", made it extremely difficult to put forward the more sophisticated position as represented by the previous sentence.

In Appendix 2 the current draft NDP states that there were 157 comments, but no analysis of those comments is included; the analysis that was published in the Parish some time ago had serious flaws in it, and I am not aware that this has been revisited and corrected publicly (e.g. where a second shop should be). In summary I maintain that there are serious question marks over any weight given to this questionnaire, particularly with regard to the 2 questions (and related issues) listed above.

5. Housing

I have previously raised the issue of including a **street lighting policy** within the NDP – there is no such policy listed and I feel it should be included. In the 2010 Parish Plan questionnaire, residents were asked if they wanted "**more street lighting**" – 69 said yes and **280 said no**. I spoke to Councillor Tanya Lloyd Jones who is leading the Cradley NDP group and emailed her about this issue. She in turn has raised it with David Croft, the planning consultant engaged to help draft the NDP. Nothing has happened since to my knowledge. The 2010 survey does indicate a wish for the area to be kept as free from street lighting as possible, and therefore I feel we should have such a policy on all developments, particularly in view of our proximity to and inclusion in the Malvern Hills Area of Outstanding Natural Beauty.

7.6 Policy CSNDP 8 Strategic Green Gap

1. I understand clearly that there is a wish locally for no housing in the central area of this proposed gap. However, I do not see the rationale for quite such an **extensive area going to the north-east and south-west** of this, when those two areas already have some housing within





W Harries Submission

them.

2. With regard to the central area of this proposed gap, it was well known by the NDP group and Cradley Parish Council as a whole that Morgan's Field in the Kingsbridge area was being donated to the Heart of the Village Community Benefit Society for the purpose of establishing a shop/café facility for the whole community and beyond in this central position in the village. Also, the Heart of the Village had to conduct its own survey of residents because the Parish Council refused to include this in the NDP questionnaire (see 1.11 above). Returns to that survey showed 84% support. Therefore, it seems to me that the Parish Council and its NDP group should have found a way to accommodate the desire for this facility in some way. Abject refusal is not the act of a listening, responsive and respectful council - the parish deserves better. It may not be the role of an NDP to support the details of a particular project, but, given the evidence above, it should surely keep open the possibility of a community facility at Morgan's Field in the future, not attempt to rule it out completely. The field would in any case only be gifted "in perpetuity" for the purpose specified, so the field could not be used for other purposes such as housing. Given all this, I suggest strongly that Morgan's Field is taken out of the Strategic Gap and allocated for community-owned facilities only. Furthermore, the NDP could ensure it is used for nothing else other than Heart of the Village by designating it specifically only for Heart of the Village. This does not tie the NDP to a specific building etc. (that would still have to go through the normal planning process), but it would ENABLE IT TO HAPPEN WITHOUT ALLOWING ANYTHING ELSE.

3. In responding to the paragraph above, I hope the Council and NDP group will bear in mind the following policies and points listed elsewhere in the draft Plan:

- Policy CSNDP 4: Community Facilities - The Parish Council will support the provision of additional community facilities in accordance with the policies of the Herefordshire Core Strategy and the other policies of this Plan.

- 3.2 Objectives

NDP3- to sustain and improve high quality local facilities for existing and new residents

NDP4- to strengthen and support economic activity

- 10.3 Economy - The Parish Council will encourage businesses to improve local employment opportunities.

- 10.4 Facilities - The Parish Council will <u>work with local organisations</u> and Herefordshire Council to improve facilities and services for local people. The creation of more retail units in the parish will be encouraged.

1.9 Landscape Assessment (Carly Tinkler's report) – capacity of parcels of land to "accept new <u>residential</u> development, from a landscape and environmental perspective" [N.B. – the word residential]

I look forward to receiving your comments on the above points and I hope that between us all we can arrive at a Plan that can be supported generally in the Parish. I do not think we are there yet, so some adjustments would be welcome to ensure approval at later stages and successful adoption at referendum.

Page 76



W. Harries Response

Wynne Harries

Wynne Harris- responses to points raised re. CSNDP policies.

Questionnaire

Your points about the questionnaire are noted. This was an exercise to provide a basis for drafting a plan for further consultation and subsequent amendments. It provided a framework for further 'fine tuning' and an indication of issues that should be covered by the NDP. It has never been considered the sole evidence base for the NDP. At all stages, NDP consultations have been discussed with and followed guidance provided by HCC. A full consultation document will include all elements of community engagement and set this questionnaire in the wider context.

CSNDP 5 The issue of street lighting is well made and the policy will be reviewed to include this.

CSNDP 8 - the 'Strategic Green Gap'.

Terminology used to describe the area between the two settlements will also be reconsidered, to make it as specific and appropriate as possible, and to refer more explicitly to the findings of the Landscape Assessment. The proposals for the creation of a 'Heart of the Village' within this space have been debated at length. Explicit advice from our consultant states that provision for 'community development' would significantly increase the probability of further building in this space. The outcomes of various consultation exercises indicate majority support within the community for the principle of keeping the distinctive space between the settlement boundaries free from development, and this principle will therefore be retained as a core Policy in the NDP.

This policy is consistent with others in the NDP. Appropriate community and economic facilities will not be adversely impacted - indeed it would be inappropriate to support a community subsidised retail establishment that would draw footfall and custom from businesses within the parish. AS explained above, it is considered that any building on the protected space would increase vulnerability to the inappropriate residential development specified in the Landscape Assessment.

End of Submission by W Harries & NDP Response





Submission by T Iwanczuk

Policy CSNDP 8 will prevent all development within a huge section of Cradley.

I believe:

- 1. this is contrary to national planning policy
- the NDP group has not engaged with community groups and, due to some members' personal agendas, has written a policy to purposefully exclude a potential community project
- 3. data which the NDP group claim supports this policy is bogus
- 4. CPC has NOT adopted a positive planning approach

1. Contrary to national planning policy:

I include an extract from a planning statement prepared by William Bloxsome BA Hons, MRTPI:

"Core Strategy policy RA2 defines Cradley as one settlement. The relevance of this policy is that Cradley is identified as a location where a sustainable community should be maintained and strengthened. Housing development within it should bolster existing service provision, improve facilities and infrastructure and meet the needs of the community.

NPPF Paragraphs 76 and 77 are specific in terms of what Neighbourhood plans can do in terms of identifying green areas for special protection of particular importance to them by designating them 'Local Green Space' in order to rule out development. It needs to be consistent with sustainable development and complement development in essential services among others. The Strategic Green Gap is in reasonably close proximity to the community it serves. It is demonstrably special to the community but its particular local significance is not fully defined. Examples of significance for Local Green Space include its beauty, historic significance, recreational value (including as a playing field), tranquility or richness of its wildlife which are environmental criteria. More importantly such areas must be local in character and not an extensive tract of land. The defining of the strategic gap involves such an extensive tract of land. The defining of settlement or development boundaries for east and west Cradley should offer sufficient protection for the gap while enabling flexibility for limited measures consistent with other policies in the Core Strategy and subsequently CSNP. Such measures may be those that seek to retain the integrity of the physical gap but draw the two parts of the community together supporting its cohesion."

 The NDP group has not engaged with community groups and, due to some members' personal agendas, has written a policy to purposefully exclude a potential community project

Policy CSNDP 8 will prevent the progress of Heart of the Village (HoV) project. HoV is a community initiative that has wide support but is now caught up in the extensive Strategic Green Gap (SGG). The NDP group has been aware of this project since its inception but have refused to consider its relevance to the NDP. After the first HoV meeting with the community in August 2014, even the Parish Clerk realized and put in an email "Quite clearly the whole HoV business will now need to be incorporated into the NDP anyway due to its major impact on the Village as whole".





Submission by T Iwanczuk

The HoV team have offered alternative wording for the NDP policies which would allow for community projects within the SGG. The team has also suggested the site for HoV be excluded from the SGG. All suggestions were immediately rejected by the NDP group.

Although members of the HoV team are on CPC and one member is also on the NDP group, they have always declared a non-pecuniary interest and been ineligible for any votes relating to the project. This has not been the case for CPC or NDP members that have shown an equally strong opposition to the project.

3. Data which the NDP group claim supports this policy is bogus

In the most recent NDP questionnaire instead of using it as an opportunity to truly find out what the community want, a simplistic set of questions was asked in a way that gave the NDP group the answers *they* wanted. No maps were included to indicate the extent of the SGG. I know from talking with members of the community that some people indicated in their questionnaire responses that they were opposed to 'development' within the SGG but also indicated they were in support of HoV*. This shows that members of the community were not aware of the extent of the SGG. Also, again through talking with members of the community, I believe that a lot of people take the word 'development' to mean residential development and do not associate it with a community project. At a recent meeting with Hereford's Neighbourhood Planning Team the NDP group were advised that they should seek to clarify the SGG question but have chosen not to do so.

In an attempt to prove support for HoV, the team distributed its own, very clear, questionnaire. CPC discounted the responses even before they were announced. The Parish Council Reporter stated "Please note that there are several leaflets/questionnaires circulating around the community at the moment which appear to be causing some confusion. These are produced and distributed by independent groups and are nothing to do with or connected in any way with the NDP questionnaire. The one included here is the only questionnaire that will influence the NDP." This statement is completely contrary to all NDP guidance.

4. CPC has NOT adopted a positive planning approach

From the outset, Cradley Parish Council's (CPC) goal for the NDP was to do the least amount of work needed to minimize residential development. The threat of mass housing is really what has driven the NDP and completely skewed what CPC and the community perceive an NDP to be. Although this point isn't necessarily pertinent to this specific policy, I feel it is important to note because of its impact overall.

Conclusion:

I would like to see unbiased and extensive community consultation about the Strategic Green Gap before the NDP progresses to its next stage.

* The HoV team member, who is also a Parish Councillor and NDP group member, has asked several times to look at the questionnaire data. He would like to clarify exactly how many people gave these conflicting responses but, to date, he still has not been allowed to view the responses!





Reg 14 response to T Iwanczuk submission

Point 1

Terminology used to describe the area between the two settlements will be reconsidered, to make it as specific and appropriate as possible, and to refer more explicitly to the findings of the Landscape Assessment. Nevertheless, the area of land concerned is defined as "The single most significant space in the village and central to its character is the "green gap," straddling the Cradley Brook and west valley side, dividing the village into two distinct settlement areas" (paragraph 7.1 Village Design Statement 2004 and 2010). As such it has local significance and acts as a rural buffer in maintaining the settlement pattern and landscape character of this part of the parish.

Point 2

The objective of the NDP is to provide a framework for all future development for the next 15 years. A criteria policy based NDP was selected as the preferred approach, which has been endorsed as acceptable by the HCC Neighbourhood Planning team (meeting 2nd December 2014). As such it was not appropriate to include individual projects particularly if they were potentially in conflict with the Core Strategy and other policies in the draft NDP, and furthermore did not have the overwhelming support of the community.

The NDP Group has undertaken a thorough consultation and engagement process over the past 7 years and has included the extensive evidence base that had been collated for previous Parish Plans with additional surveys and public events.

It should be noted that the Chairman of the HoV community group is a member of the NDP Group and has been a member since its inception.

Point 3

The PC questionnaire was drafted to elicit community views on the key points that needed resolution prior to drafting the plan. It was succinct and clear and used recognised terminology. The 'strategic gap' was originally defined in the Malvern Hills District Local Plan (1998). It was adopted in the 2004 Village Design Statement, as defined above, and was referenced in consideration of planning applications by the PC since its inception. Furthermore, it had been identified on maps used at public meetings and planning for real events held prior to the publication of the questionnaire.

'Development' is recognised terminology to describe any change of use and is unlikely to be construed as for residential only.

Point 4

Protection against unlimited housing development has been consistently supported by the majority of the community throughout various consultation processes. The intention of the NDP is to provide a local framework for future development of the community living in the parish, including provision of housing as required. The process has been conducted in line with advice from HCC professionals, and no concerns have been raised by external bodies in terms of the integrity of the process.

Final Paragraph

Your assertion is completely misguided in that: The person quoted has only been refused

permission to copy or remove data. He has been offered the ability to view it under supervision to prevent copying or removal of data but has to date not made the appointment to do so.

End of Submission by T Iwanczuk & NDP Response





Submission by R Iwanczuk

CSNDP1

The current approach that the NDP team and Parish Council are taking is akin to metaphorically holding a gun to the community's head. The message is that as we no longer have a settlement boundary the NDP has to be accepted by the community because if the community does not there is the chance of rampant development in and around Cradley. This is being used to scare and steamroll people into accepting a document that is not fit for purpose.

CSNDP2

The NDP team's primary focus from the outset has been on housing development and how to stop it. Their view has been that Cradley has met it's current housing goals for 2031 so they have set out to make it difficult to build any more housing. This is naive as the expectation (based on past experience) should be that this housing requirement will change and needs to be positively addressed.

In the first paragraph of section 8.1 the document says:

"The loose-knit nature of the built environment in east Cradley is one of its most important characteristics and one which survives, notwithstanding recent infilling ...*

Here infilling is decried yet this policy says that the only way that new housing is going to be allowed is by infilling! If there is one thing that will change the nature and character of the village it will be excessive infilling.

I would like to see one or more areas of Cradley set aside for development and, if need be, the settlement boundary changed to incorporate these areas. I find the current proposal utterly wrong-headed.

CSNDP3

This policy will ensure that Cradley will only ever be a dormitory settlement. It provides no future for children who are born here to remain and work here. In my opinion we need more small businesses to be set up in Cradley and we should be actively allowing for the creation of suitable premises for these businesses. A lot can happen between now and 2031 and the blinkered approach represented by this policy is unacceptable.





Submission by R Iwanczuk

CSNDP4

Superficial fluff and, based on the NDP teams recent actions, disingenuous. I say this because more recently an additional factor has appeared in Cradley's NDP process which has been to design in barriers to stop the Heart of the Village project while trying to seem as if this isn't being done. My observations have led me to believe that this is driven by specific members of the NDP team. For reasons I can't fathom this approach has been accepted as an operating principle by the majority of the NDP group and Parish Council. I feel that this blatant procedural bias and hidden ulterior motive brings the whole NDP process into disrepute and presents a huge barrier to its acceptance.

CSNDP5

I appreciate and like the fact that we have an AONB but would like to point out a simple fact. It is the <u>Malvern Hills AONB</u> and was designed so that the landscape viewed from the Malvern Hills was not blighted. It is wrong to use this as just another way to object to any development that is near the AONB. The AONB should remain and it's strict rules should be adhered to for proposals within its boundaries.

CSNDP6

I have no problem with the definition of Local Wildlife Sites. I do have a problem with the March 2015 Landscape Assessment which had no formal brief. The community paid for this and we have never been told the basis for it's direction. Apparently this was given verbally and, given the bias exhibited by the NDP team (see comments on CSNDP4), has to be viewed sceptically. I object to this on the basis of it's being used to stop a community project from being considered fairly.

CSNDP7

This policy should defer to the Environment Agency. All flooding risk assessment should be based on their data. If there is a concern with their data it needs to be addressed with them and the data amended.





Submission by R Iwanczuk

CSNDP8

The incompetence and bias of the NDP team have shone in this area of policy. The related question on the questionnaire that was produced was a travesty and the results are no basis for decision making. No map was produced to define the green gap and the question on the paper questionnaire and that on the web site were different. No definition of "development" which most people take to mean housing was given. A sensible, simple, and clear question was defined and unilaterally, at the last minute, thrown out.

At a recent meeting with Hereford's Neighbourhood Planning Team the Cradley NDP team were advised that they should seek to clarify the strategic gap question but have not done so. This NDP seeks to turn the strategic green gap into a huge tract of land. It's about 1/3 of the village! Even in a rural location this is incongruous. Until this matter is settled the NDP should not be accepted.

CSNDP9

I think that the conservation area should be limited to the oldest parts of the eastern part of the village. The extent shown on the map is too large.

General Concerns

This applies to many of the policies. The NDP is meant to be a positive planning document and I do not see this in the document and especially not in the process used to achieve it. The whole approach to the NDP has been about stopping further residential development and the NDP team's approach to every other aspect that should be covered by an NDP (business development, recreational and community facilities, community health) has been superficial.

Reg 14 response from NDP

CSNDP1 Comments noted. The plan is intended to reflect the views of the community which have repeatedly included a desire to control housing development. Settlement boundaries are the recommended means of doing this within the remit of local plans.

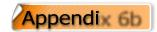
CSNDP2 Protection against unlimited housing development has been consistently supported by the majority of the community throughout various consultation processes. It has therefore been included as a policy in the NDP. Infill / windfall can sustain small developments of 5 - 10 dwellings, as shown in the current Fairlea Close development.

CSNDP3 The policy does allow for establishment of small businesses and such developments will be encouraged within the parish.

CSNDP4 Meetings and records have all been open to the public and the NDP group has consistently maintained that, since it is not necessary to identify particular sites for additional housing, no specific projects should be referenced in the plan.

CSNDP5 As a statutory national body, the views of the AONB are considered by planning authorities and the NDP must therefore comply with AONB requirements. The





Response to R Iwanczuk

protection of land adjacent to the AONB is in line with Landscape Assessment recommendations.

CSNDP6 The Landscape Assessment was commissioned from a professional consultant recommended by HCC, with some knowledge of the area from previous work for Colwall PC. The purpose of the LA was to provide impartial assessment of suitability of land for development, including impact on environment and wildlife. A copy of the Brief (dated 9.11.14) is available on the PC website.

CSNDP7 Although flood risk is governed by EA policy, it is appropriate for local plans to include local issues and to be informed by local intelligence on how and where flood risk exists. This is because flooding that can cause local impact which is significant locally but not necessarily captured by national agency data.

CSNDP8 Terminology used to describe the area between the two settlements will also be reconsidered, to make it as specific and appropriate as possible, and to refer more explicitly to the findings of the Landscape Assessment. The proposals for the creation of a 'Heart of the Village' within this space have been debated at length. Explicit advice from our consultant states that provision for 'community development' would significantly increase the probability of further building in this space. The outcomes of various consultation exercises indicate majority support within the community for the principle of keeping the distinctive space between the settlement boundaries free from development, and this principle will therefore be retained as a core Policy in the NDP.

CSNDP9 The extent of the Conservation Area is not within the remit of the NDP.

General comments.

The intention of the NDP is to provide a local framework for future development of the community living in the parish, including provision of housing as required. The process has been conducted in line with advice from HCC professionals, and no concerns have been raised by external bodies in terms of the integrity of the process.

End of Submission by R Iwanczuk & NDP Response





REGULATION 14 RESPONSE BY ALAN ELDRIDGE.

PARISH COUNCILLOR, NDP GROUP MEMBER AND CHAIR OF THE HEART OF THE VILLAGE GROUP.

Purposes.

- To make sure that the parish is properly consulted.
- To ensure that the NDP is inclusive of the HOV and other proposals.
 - To counteract the charge that I have been "sabotaging" the NDP (as said by several members of the NDP group).

Glossary.

•

- NDP = Neighbourhood Development Plan.
- HOV = Heart of the Village.
- PC = Parish Council.
- NPPF = National Planning Policy Framework.
- SGG = Strategic Green Gap

I am passionate about the future of our community, and I believe it is of utmost importance that the community are properly consulted before finalising the NDP.

BACKGROUND

Cradley's population in 1963 was 340. Since then, there has been a huge amount of housing development: Buryfields, Pixiefields, Huntingdon, Oaklands, Credenleigh, The Farleys, Brookside, Old School Close, Kings Orchard, Chapel Orchard, Finches Corner, St Katherines and Fairlea Close as well as numerous individual dwellings. Three bedroom houses are gradually being extended into five bedroomed ones. The population of the Parish is pushing towards 2000. I doubt if any of the developments listed above were wanted by parishioners before they were built. Many people feel strongly that this village needs to have a centre - although we have the church, village hall, school, the British Legion, the Butchery and the Red Lion on the main road - we have no focal point. There is definitely a good sense of community here but there is nowhere for the community to focus.

The NDP is the appropriate opportunity to consider how we want to manage inevitable change and should not be viewed ONLY as a means of stopping development. It is the key chance to create a plan for our neighbourhood's development, to find out what, if anything is wanted.

Although there is large support for the Heart of the Village project in the population, I am the only one who represents this view amongst the seven NDP group members. The NDP group have not wanted "a single issue lobbying group" to be over represented. Other members of the HOV group have asked to join the NDP group and been turned down.





The idea of an NDP was first discussed at the PC in 2013, and as I have always shown an interest in planning, the PC chairman looked to me and of course

happy to be involved in the NDP but we would need to keep it simple.

I said at the time that I was simple.

i. For

HEART OF THE VILLAGE (HOV).

I had long had in the back of my mind the concept of HOV

. I have tried to discuss this with her. I have said that it is only her opinion that HOV could never be allowed within the NPPF and the Core Strategy but she has always replied that it is a "fact", not just an opinion

instance, the Environment Agency, in response to the HOV planning application have ' no objection'.

By insisting it was a 'fact', there was no reason to consider the merits and viability of an emerging idea that could be absolutely central to Cradley's Development. (Herefordshire Council advises NDP groups to consider emerging proposals and to engage in discussions with stakeholders such as local community organisations and landowners.)

In June 2014 I shared my HOV ideas with 3 other likeminded parish councillors and the HOV group was born.

In July 2014 the HOV ideas were put to PC **Exercise**). The PC applauded the concept and agreed to write to the landowners in the area to explore possibilities. Amazingly, Heather Morgan offered to donate Morgan's Field. In August 2014 the PC/HOV hosted a Village meeting to introduce the HOV ideas. The meeting was attended by c.200 people. 63% were in favour of the general idea as presented. Foolishly, we did not ask for number against or abstentions.

Advice from various planning professionals, community advice groups and a Herefordshire planning officer was that HOV is exactly the kind of thing that the NDP should be considering.

Herefordshire Council's own NDP guidance notes suggest having discussions with key landowners to help identify appropriate sites. They also explain how the NDP should look to the community for its Vision and Objectives. The notes clearly say "it will be necessary for the steering group to understand whether there are any current or emerging proposals that could affect the area."

Projects like HOV should be specifically included if, after consultation, it was found that there was substantially more than 50% support. Or, if the support was substantial but not conclusive then policies could be drafted so as not to block the projects and the wording could be supportive of them.





Around August 2014, two landowners came forward with proposals that involved housing and a community shop/cafe. One was at Church Stile Farm and the other was on the Beanfield, with an option to include Dilwyn's field as well.

CONSULTATION

In JAN 2015 the HOV group (now separate from PC) held a Public ' Options' consultation meeting, attended by 70 people, to discuss 15 different options for a shop/ cafe at different locations within the village and to gauge public opinion. From my reading of all of the guidance, this is exactly what the NDP should have done. But, as can be shown by various emails (and one newsletter sent out to all the parish) from the Chairman of the PC, the general opinion of the majority of the PC and NDP group was that NDP' s were all about housing only.

Following the HOV Options Consultation, the HOV group were interested in exploring the possibilities of the Beanfield option but in the end we judged that public opinion would not support a deal with housing developers. We felt our goals would be more achievable if we purely concentrated on a plan for a shop and cafe in Morgan' s field.

The PC/ NDP group did not want to be seen to be supporting or in any way encouraging developers and because the HOV group had been talking to developers, they treated the HOV group the same as developers, even though, by now, it was purely a community project involving no developers. I was a lone voice on the NDP group, but with the help of advisors managed to persuade the NDP team that they should present the options available to the parish. And so it was that a public meeting was held in June 2015 in the church, attended by 200 people at which presentations were made by Mr Stoddard (Church Stile Farm), Mr Thomas (Bean Field / Dilwyns Field) and the HOV group, who showed a 5-minute video. The Chairman of the PC promised the public that they would soon be consulted on these options in a questionnaire.

Various draft questionnaires were written and debated particularly concerning bias and spin. Councillor Geoff Fielding's draft began by referring to our "Quintessential Herefordshire Village", the implication being that nothing could possibly be done to improve it. I

I did not resign but instead fought long and hard for a fair and un-biased questionnaire and I believe we achieved it in the end. On 5th Aug, after several months and many hours of meetings, the NDP (in my absence) unanimously agreed to present the questionnaire to the PC.

Although the Draft questionnaire was unanimously agreed by the NDP, it was rejected by the PC following a vitriolic 3-minute speech by Geoff Fielding who made accusations of "bringing the PC into disrepute" and "gerrymandering" by the HOV group. No evidence was given for the charge of gerrymandering

Provide the NDP process, and had not, unlike the NDP group, spent 3 months working on the questionnaire, felt able to vote out the hard work of their own experienced NDP group. Those present at this PC meeting who are also members of the NDP group voted as follows: one for the process of the NDP group voted as follows: one for the process of the NDP group voted as follows: one for the process of the NDP group voted as follows: one for the process of the NDP group voted as follows: one for the process of the NDP group voted as follows: one for the process of the NDP group voted as follows: one for the process of the NDP group voted as follows: one for the process of the process of the NDP group voted as follows: one for the process of the process





(myself) and one abstention (The Chairman). The acting chairman of the NDP group (was not present at this meeting and the 3 lay members of the NDP group were obviously absent too - so the views of 4 other NDP group members were never formally sought or heard. Within about 10 minutes the PC voted in a "simplified" questionnaire asking 4 questions and once voted in, it was a ' fait accompli'.

The questions were: -

Q1. (Online version). Do you want the provision for an additional shop?

Q1. (Paper version). Do you want the provision in the NDP for a second shop and/or café in addition to the Butchery and General Stores?

Q2. (Online version). Do you want provision in the NDP for sports pitches?

Q2. (Paper version). Do you want the provision in the NDP for new sports pitches with car parking?

Q3. (Online version). Do you want the strategic gap kept clear of development?

Q3. (Paper version). Do you want the NDP to keep the area often referred to as the 'Strategic Green Gap' between East and West Cradley as an area free of development?

Q4. (Online version). Do you want restrictions on housing development?

Q4. (Paper version). Do you want the NDP to make restrictions on the size in terms of housing numbers of future housing development?

(I don't know why the online version was different to the paper version.)

These questions were basic, but some were in my opinion 'loaded' questions, intended to give the desired results. If you ask people if they want development without indicating what that development might be, the answer is almost bound to be "no". Pick any of the fields that surround Cradley and ask "would you like this field to be kept free of development?", the answer is bound to be "Yes". The evidence for the community's desire for the gap is based entirely on this questionnaire. As far as I can discover, the Strategic Gap was defined and thought to be a good thing as part of the Malvern Hills Plan in the 1990's. Although it was written into previous documents, there were no surveys to back up the desire for the strategic gap. The 'gap' came about through the writings of groups of well-meaning people who wrote the Malvern Hills Plan and the Village Design Statement in 2004. There is no mention of the Strategic Gap in the 2010 Parish Plan.

All of the proposals (except the sports field) involved a <u>community</u> shop and cafe and yet, the question asked was "Do you want provision in the NDP for a second shop and/or cafe in addition to the Butcher's?" The inclusion of the reference to the Butcher's may have been a deliberate attempt to steer to people towards a "no" answer. The was no need to include the reference to the Butcher's in the question.





HOV QUESTIONNAIRE. Autumn 2015.

The HOV group felt that it was crucial to find the genuine opinion of the community and, as the PC had decided not to ask about our (or any other) proposal, HOV decided to do our own questionnaire. We planned to submit this information to the NDP group, whether they wanted it or not! 3 questions were asked.

- Do you support the proposal for a Heart of the Village at Morgan's Field?
- Would you be interested in being a volunteer to help in the shop/cafe?
- Would you be interested in buying shares in Heart of the Village (£10 minimum)?

We tried to be as fair as possible and to gain opinions both for and against. Although the questionnaires were hand delivered, very, very few people filled their questionnaire in as we waited. The majority of the responses were received online. In order to have a valid response, we asked for named responses only, and the outcome was approximately 85% in favour. About 50% of those in favour of HOV were interested in volunteering and around 85% were interested in buying shares. There were around 250 responses. Because HOV is a new concept, we found that there were many people who did not feel ready to respond and lots of people who were in favour but didn' t bother to respond. The assertion by one of the NDP group, that all those who didn' t respond are probably against is totally unsubstantiated.

The PC/NDP have said that the HoV questionnaire results are not valid because they were "the result of a lobbying exercise", and they will not even give these figures the slightest consideration.

NDP QUESTIONNAIRE. Autumn 2015

Meanwhile, the NDP questionnaire was due to run from late August until 22nd September. All NDP meetings are poorly advertised and the meeting on 22nd sept was only attended by likeminded NDP members. I was away on holiday. At this meeting it was decided to allow responses right up until the PC meeting on 13th Oct. This information was not conveyed to the general public and therefore there may well be a bias in the results because of this.

Crucially, the NDP questionnaire gave no definition of the Strategic Gap and although the NDP group are now adamant that people knew the definition, they are wrong. This is proved by the amount of people, myself included, who voted for "no development on the strategic gap" and yet want HOV on Morgan's field. Although many of the NDP group agreed that it would be a good idea to include a map with the questionnaire, it was rejected due to cost and because "we have defined the Gap", even though she had always thought that the map showing the Strategic Gap only in the Bean Field was "a bit misleading". The definition of the SGG given by the Chairman of the PC at public meetings is "anything that can be seen from the top of Cockshot Hill"! In the most recent PC meeting he explained in more detail how at the time of the Visual Design Statement a team had gone up this hill and seen the green area between the two settlements, and that was the gap that they wanted to preserve.

Morgan' s Field cannot be seen from Cockshot Hill and is therefore not part of the Strategic Gap according to the Chairman of the Parish Council! If he doesn' t know the precise outline of the Strategic Gap, then I think it's safe to assume that there is widespread confusion amongst many residents of Cradley.

During the previous questionnaire negotiations, HOV members had constantly encourage the NDP to define 'development'. The NDP group were themselves confused about the definition of this word. Jeff White, who does not want a building on Morgan's Field said 3 times at the NDP meeting prior to publication of the questionnaire that people would not think of a





community facility as 'development'. And yet the NDP group, including Jeff White (but excluding me) have now decided that everyone knew that a community facility was a 'development'.

211 out of 301 said "Yes" to question 3 - "Do you want to keep the area often referred to as the "Strategic Green Gap" between East and West Cradley as an area free from development?"

After the questionnaire, it was decided that it was time to write up our NDP document

, David Croft and the PC agreed – no additional quotes were obtained. I abstained in the vote but did not argue as there was an obvious bias against me whenever I spoke in Parish Council meetings. When David was guestioned further about the Strategic Gap policy, he sought more advice from

On its own this is a trivial thing to point out, but it is part of the bigger picture which all point to a lack of belief and trust in the impartiality of our NDP team.

The NDP had taken 3 months to arrive at an agreed fair and unbiased wording in its original questionnaire, which was thrown out by the PC and replaced after minimal debate by the final, simplistic version. When this circulated throughout the parish, I was amazed to find that it was enclosed within a totally biased and misleading Cradley Reporter. The Reporter is a publication by the Chair and Vice-Chair, it is not approved in any way by the rest of the PC prior to distribution. The Reporter dismissed the HOV questionnaire, saying "Please note that there are several leaflets/questionnaires circulating around the community at the moment which appear to be causing some confusion. These are produced by independent groups and are nothing to do with or connected in any way with the NDP questionnaire. The one included here is the only questionnaire that will influence the NDP." This was the leadership making it absolutely clear that they had no intention of listening to the public's opinion regarding HOV. The HOV group had valid data and should at least have some influence on the NDP. The introduction of the Reporter claimed that the NDP rejected the previous questionnaire which of course is untrue, it was rejected by the PC. The reason it gave for the rejection was that commercial schemes should not be promoted. Again, they have chosen to ignore the guidance from Herefordshire Council that advises NDP groups to consider emerging proposals and to engage in discussions with stakeholders such as local community organisations and local landowners.

Herefordshire Council also advise that plans should focus on guiding development rather than stopping it. The message put out to our community has been quite the opposite

Although in this article I have fought the corner for the HOV, I also feel particularly indignant that the villagers have not been given the opportunity to consider other proposals. Landowners were open to debate about the possibilities but the PC/ NDP would not discuss with developers.

POLICY CSNDP 8; STRATEGIC GAP.

A Strategic Green Gap depicted on the proposals Map, is defined between East and west Cradley. It is protected from all development except that which may be required to mitigate flood risk.

This policy will block any proposal by HOV.

IN CONCLUSION.

- The NDP/PC has failed to properly consult the community, with fairness and adequate information.
- Alternative proposals have been ruled out without adequate research or consultation.
 - Clear guidance from Herefordshire Council in their NDP notes has been ignored to the detriment of this community.





Consultation 14 Response to submission received from Alan Eldridge By NDP

Date: 27th May 2016

The response for clarity is structured around the headings used by the respondent and addresses any concerns or claims made. In overview the key points are:

- The objective of the NDP is to provide a framework for all future development for the next 15 years. A criteria policy based NDP was selected as the preferred approach, which has been endorsed as acceptable by the HCC Neighbourhood Planning team (meeting 2nd December 2014).
- Due to the number of committed developments already in place in the parish, future proportionate housing growth can be achieved by development within the settlement boundary and consequently identifying proposal sites is not required.
- A comprehensive evidence base was already available from the consultation and supporting documentation developed for the Village Design Statement 2004 and Parish Plans 2004 and 2010. This has been supplemented by extensive subsequent consultation. The HCC Cradley Environmental Report March 2016 identifies 48 options that have been considered in the development of the draft NDP including the Heart of the Village (HoV) proposal.
- 1. Background

The NDP Group was set up as a working party by the Parish Council in June 2013. A core membership of four Parish Councillors and one parishioner, including the PC Chair and the respondent, who would later become the Chair of the HoV, have been members since the inception. At the launch meeting of August 2013 approximately 40 people expressed an interest. As agreed at the NDP Meeting of 21st August 2013 these were contacted by the respondent (email dated 15.9.13) None of those contacted chose to join the NDP Group.

During the lifetime of the project any individual who has expressed an interest has been encouraged to join as evidenced by attendance lists at all meetings and has included representatives of HoV as well as landowners of other proposal sites. All NDP meetings are advertised on the Parish Council website and agendas and minutes are also held on the website for public viewing.

With regard to the 'large support for the HoV' it should be noted that the current application for the proposal under consideration at HCC has received 302 representations to date of which a 62% majority have objected.

2. Heart of the Village (HoV)

At the NDP Working group meeting on 7th August 2014, attended by the then HCC case officer, the HoV group stated that they should be included in the NDP. The case officer advised that in order for that to happen the project needed to demonstrate that it does not conflict with Core Strategy policies (then a draft), and other policies in the draft NDP, is viable and is deliverable.

The 'facts' that apply to the site and make it unsuitable for inclusion in the NDP as a proposal site are as follows:

 A large part of the site is in Zone 2 and 3 flood plain. Development in or near the flood plain is contrary to NPPF and Core Strategy requirements unless there is an adequate flood risk assessment and attenuation provided. The respondent and his colleagues have only recently commissioned a Flood risk Assessment (FRA) which was published in February 2016. The applicants' consultants have demonstrated how the flood risk might be attenuated but acknowledge in their statement of 13th April 2016 that they have relied on the indicative extent of the flood plain as provided by the EA and have not considered the recent flood events that have





A EldridgeResponse

occurred on the site in the past 10 years as they have not been provided with that information. Local knowledge confirms that the extent of flooding is greater than that of the EA flood plain therefore the flood risk assessment has not fully addressed the risk.

- As part of the preparation of the NDP the PC and the AONB commissioned an independent Landscape Capacity Assessment undertaken by Carly Tinkler MLI and published as a report in March 2015. The report considered a total of 82 parcels of land around and between East and West Cradley and assessed them in terms of their capacity, from a landscape and environmental point of view, to accommodate development. The study placed all parcels in to categories ranging from very low (capacity to accommodate development) to very high, with a mixture of categories in some cases (eg moderate to high). No parcel fell into the "very low" category. However, 14 were classed as low to very low, including parcel 61 which covers the whole of the HoV site (Morgan's Field), and was therefore considered to be one of the most constrained sites with regards to accommodating development.
- The proposed HoV site is identified as an 'important space' in the Village Design Statement (2004) specifically to retain the rural character of the village and its distinctive settlement pattern. The location of the site acts as a gateway into the village from the south and it is key in its role as part of the strategic rural gap and buffer between the two parts of the village. The Strategic Gap has been in place since 1998 to prevent coalescence between the two parts of the village. Any development on the site, residential or otherwise, will set the precedent for development elsewhere in the Strategic Gap contrary to long standing village objectives and supported by the majority of parishioners when consulted in October 2015.

Furthermore, despite the claims of the vociferous minority interest group there is not a demonstrable need or support for the proposal and there is a real concern that it will have a negative impact on existing community facilities such as the Cradley Butchery/General Store, Crumpton Hill farm shop, Cradley Village Hall and British Legion. In line with our support for existing commercial and social enterprises, the NDP cannot support a subsidised community enterprise that will potentially compromise their viability.

3. Consultation

The consultation process has been undertaken over the past 7 years and has included the extensive evidence base that had been collated for previous Parish Plans with additional surveys and public events as follows:

- Detailed consultation for the 2010 Parish Plan which included a questionnaire that achieved a 59% response rate.
- Questionnaire and two planning for real events in 2014.
- Landscape capacity assessment undertaken by independent consultant Carly Tinkler. This
 was presented to the parish as part of a public consultation in June 2015 attended by in the
 order of 200 parishioners.
- A questionnaire issued in October 2015 which was distributed to the whole parish and had a 22 % response rate.
- Settlement boundary consultation which was attended by approximately 40 individuals.
- Further consultation with all members of the HoV Group on 14th January 2016.





A.Eldridge 94Response

Due to the number of committed developments already in place in the parish, future proportionate housing growth can be achieved by proportionate development within the settlement boundary and consequently identifying proposal sites is unnecessary. A criteria policy based approach to the NDP was selected as the preferred approach, which has been endorsed as acceptable by the HCC Neighbourhood Planning team (meeting 2nd December 2014). To better inform the process the simpler questionnaire was selected for use by the Parish Council in October 2015, as it was unnecessary to look at option sites for development.

4. HoV Questionnaire

The Parish Council cannot use a questionnaire that it has had no input into the content or the analysis. The HoV group reference the numbers that responded but have never produced documentary evidence to support their claims. Furthermore, from their own admission the responses were collected by door to door lobbying. As confirmed by HCC Neighbourhood Planning at the meeting of 2nd December 2015, when undertaking consultation using questionnaires the approach should not involve lobbying or direct engagement, therefore, the results cannot be used to inform the NDP.

5. NDP Questionnaire 2015 - Commissioning of consultant

The respondent states that there were no additional quotes this is factually incorrect. Paul Esrich of the AONB also provided a quote to undertake the drafting of the NDP. However, we were advised by HCC Neighbourhood Planning that in order to secure funding we needed to commission an MRTPI Planner. David Crofts was the selected supplier who is a chartered planner with 41 years experience of both private and local authority work.

End of Submission by A Eldridge & NDP Response





Cradley and Storridge Neighbourhood Development Plan

Regulation 14: Draft Plan 9 March until 27 April 2016

Responses from Herefordshire Council service providers were made in in tabular form and have been reproduced below unaltered, including the note below preceding the table. Responses from other consultees in other forms, for example by letter, have been paraphrased. Responses from NDP Group have orange background.

Below are combined comments from the Planning teams, the comments related to the practicality of the policy in relation to development management usage and relation to general conformity with the Core Strategy and its requirements.

Department	Comments	
Planning Services	Overall the plan is well constructed and written, it is clear that a lot of hard work has gone into producing the Neighbourhood Plan.	
Neighbourhood Planning	Further detailing of Policy CSNDP7 Areas of Flood risk, this is already covered by policy SS6, SS7 and SD3 of Core Strategy. To make it more locally specific, add in appropriate mitigation measures to the areas identified with flooding issues. This will add more flexibility for potential development according to Policy SD3 in the Core Strategy.	
	There are no comments to make in respect of the presentation, structure and layout and design of the NDP, as it is clear what part of the text within the plan is the policy and which part is the supporting text, as well as what exactly the policy is. It is recognisable as a neighbourhood plan for the purposes of the Town and Country Planning Act (1990).	
	Response: locally specific references added to Policy CSNDP7.	
Development Management	Observations are limited to policies due to resource constraints.	
	Policy CSNDP 1: Settlement boundary	
	Refers to HCS (throughout policies different wording appears to be used) best state: - 'Herefordshire Local Plan Core Strategy 2011- 2031 Adopted October 2015'	
	Probably best to use word "limited" as opposed to "restricted".	
	Refers to "in accordance with housing, design and other policies of the HCS and this Plan"	
	This Plan does not appear to have a design policy - a point expanded upon later.	
	We think that the existing School site should just be included within the settlement boundary (on the plan)	
	Response: the balance between CSNDP1 and CSNDP2 was recast, the former now referring in only general terms to housing provision.	
	Design: new policy included.	
Page 94	Proposal to include school within settlement boundary: not accepted, on the grounds that greater protection in the longer term for certain kinds of developed sites can better be achieved by leaving them outside the settlement boundary	



Development Management	Policy CSNDP 2 - Housing Provision
	Not sure of using word infilling as this implies placing a dwellinghouse between existing. One may for example redevelop. Knock one down and replace with two which would be a minor redevelopment.
	So I would consider replacing the word "infilling" with "small scale" and omit the word "only".
	In second para. I would consider replacing the word "confined" to "limited".
	Response: policy redrafted in the light of these comments and those of the Planning Policy Team (see below).
	Policy CSNDP 3 Economic Development
	Consider attaching a plan showing location of Ashvale Industrial Estate.
	Policy may be slightly too restrictive. May wish to consider a policy which goes onto state something like:-
	Development proposals that would involve the loss of employment floorspace would need to demonstrate that:-
	 The employment land and / or buildings have been marketed in accordance with an appropriate marketing strategy and on reasonable terms for a period of at least 12 months
	Response: Ashvale Industrial Estate depicted on the Proposals Map. Suggested refinement of policy incorporated.
	CSNDP 4 :- Community Facilities
	I think one should define Community Facilities
	I would omit the words:- "The Parish Council will support".
	I would say something like:- 'The provision of additional community facilities will be supported where it is demonstrated that"
	I am concerned that a policy that is too permissive could lead to a number of alleged "community facility" buildings hat one cannot find a use for or soon become redundant.
	I think that the precise use should be specified, the need justified and perhaps even a business plan submitted.
	What about policy trying to retain existing community facilities.
	Response: policy redrafted to reflect all of these points.



Appendix 6c	
Development Management	CSNDP5 : Area of Outstanding Natural Beauty.
	Not sure of only allowing where "small scale" - what about "medium". Probably best to re-word to prevent Major.
	In that regard look carefully at wording in para. 116 of NPPF. How about stating:-
	"Planning applications for major developments within the Malvern Hills Area of Outstanding Natural Beauty will be resisted in except in exceptional circumstances and where it can be demonstrated they are in the public interest. Consideration of such applications must include an assessment of:-
	? the need for the development, including in terms of any national
	considerations, and the impact of permitting it, or refusing it, upon the local economy;
	??the cost of, and scope for, developing elsewhere outside the designated area, or meeting the need for it in some other way; and
	? any detrimental effect on the environment, the landscape and recreational opportunities, and the extent to which that could be moderated.
	In all other non- major development cases development will only be supported where it does not affect the intrinsic natural beauty of the landscape and is necessary to promote the economic and social well being of the designated area and their communities and enhance the quality of the landscape or bio-diversity.
	One could even define "Major development" in the context of Cradley.
	So one could say that:-"For the purposes of this NDP Major Development means development involving any one or more of the following—
	(a) the winning and working of minerals or the use of land for mineral- working deposits;
	(b)waste development;
	(c)the provision of dwellinghouses where —
	(i)the number of dwellinghouses to be provided is 10 or more; or
	(ii) the development is to be carried out on a site having an area of 0.5 hectares or more and it is not known whether the development falls within sub-paragraph (c)(i);
	(d) the provision of a building or buildings where the floor space to be created by the development is 1,000 square metres or more; or
	(e)development carried out on a site having an area of 1 hectare or more;
	Response: suggested addition of parts of paragraph 116 of the NPPF not accepted, on the grounds of repetition. Parts a and b of the suggested redrafting not accepted on the grounds that minerals and waste are not appropriate topics for an NDP. The thresholds in parts c d and e were considered unnecessary in the light of the eventual



simplification of the policy with a more positive stance.

Appendix 6c	
Development Management	Policy CSNDP 6 : Local Wildlife Sites
	Appears to word(s) missing. After " Development proposals which could (surely should be would) directly or
	indirect" one should then have "affect" or "impact upon"
	Response: amendments accepted.
	Policy CSNDP7 - Areas of Flood risk
	Not convinced that this policy is necessary or indeed that well refined.
	Why is such a policy needed given the Core strategy policies SS6, SS7 and SD3 of Core Strategy???
	If one does have a policy surely one distinguishes between Flood Zones 1, 2 and 3.
	Response: see above in relation to Neighbourhood Planning.
	Policy CSNDP 8 - Strategic Gap This is the policy that I really think is much too restrictive etc. Is it required given settlement boundary. Even if it is, there are very significant issues as to whether this policy is too restrictive as it proposes to "protects from all development".
	Development would include the erection of an agricultural building, the change of use of agricultural land to public open space, the erection of a stable etc.
	Does the Parish really mean "all development".
	So I would say why not restrict development to that:-
	 a) Reasonably required for agricultural and forestry purposes; b) Public open space; c) Community facility (or facilities
	Response: policy considered necessary in the light of Core Strategy Policy RA2 which allows for development outside and adjacent to a settlement boundary as well as within it. The policy was considered justified given the nature of the gap, the proximity of the two settlements, the origin of the gap in an earlier development plan, and the importance attached to it by the majority of electors. Suggested clauses a and b added, but not c.

Page 97

Appendix 6c	
Development Management	Policy CSNDP 9 - Conservation Area
	Delete words "not" and "unless" and insert where "unless" is with "where it"
	Response: policy redrafted to reflect this approach.
	CSNDP 10 - Protected Areas of Open Space Is this policy necessary? Surely the Church & environs are protected re:
	character and appearance of conservation area and setting of listed building(s).
	Surely Brookside green space would be protected by way of conservation area and landscape policies?
	Response: policy retained in order to maintain the approach of the Herefordshire Unitary Development Plan in which these protected areas were first identified.
	CSNDP 11 - Recreational open space
	Replace word "not" with "only" and replace word "unless" with "where"
	Response: policy redrafted to reflect this approach.
	Moving on, I think there are other areas where the NDP may wish to include policies. For example:-
	 ●Design ●Household extensions ●Equestrian related development
	•Tourism - should self -catering tourism accommodation ion open countryside be limited to conversions (any building or buildings of merit). Is one happy with new build tourism accommodation in open countryside etc etc
	Response: a new policy (CSNDP9) on design, including a reference to householder extensions included; Policy CSNDP3 amended to reflect the comment on tourism.
	Page 98

Appendix 6c

Planning Policy			
、 、、、、、、、、、、、、、、、、、、、、、、、、、、、、、、、	Equivalent CS policy (if appropriate)	In general conformity	Comments
CSNDP1- Settlement Boundary	RA2	Υ	Tightly drawn boundaries- could the required amount of windfall developments be accommodated within them to meet the remaining target?
			Response: Neighbourhood Planning Team endorsed approach of making no allocations. See also cell below.
			Flexibility should be given for development proposals that are <i>adjacent</i> to the settlement boundary as well as within it, in accordance with Policy RA2.
			Response: policy amended to be consistent with RA2.
CSNDP3- Economic Development	RA4, RA5, RA6, E2, E3, E4	Y	
CSNDP4- Community Facilities	SC1	Υ	This policy is quite basic and the issue is covered more comprehensively by the equivalent Core Strategy policy. It could be more effective if it was set out to supplement to the Core Strategy policy, with a local flavour specific to the needs and aspirations of the Parish. For instance, should any particular community facility proposals be sought/encouraged that there is an identified need for? Are there existing specific community facilities that special protection should be afforded to? Response: policy amended to reflect these concerns.
CSNDP5- Area of Outstanding Natural Beauty	SC1LD1, LD2	Y	
CSNDP6- Local Wildlife Sites	LD2, LD3	Y	





ſ

Planning Policy			
CSNDP7- Areas of Flood Risk	SD3	Ν	Development should be located in accordance with the Sequential Test and Exception Tests (where appropriate) outlined in the NPPF paragraphs 100-104. It must also have regard to the Strategic Flood Risk Assessment (SFRA) 2009 for Herefordshire. Where there is an identified issue with flooding, appropriate mitigation measures should be included. These would be more in accordance with policy SD3 of the Core Strategy and National Policy, and offer greater flexibility. Response: see above under the comments of the Neighbourhood
			Planning Team.
CSNDP8- Strategic Green Gap	LD3	N	This may not be strictly necessary to designate. It is arguably an extensive tract of land, which would not be consistent with the criteria for an NDP Local Green Space designation set out in National Guidance. The defined separate settlement boundaries for Cradley East and West, along with CS policies for countryside development, can provide sufficient protection against development of a scale that could threaten any future coalescence of the two settlements.
			Response: see above under the comments of the Development Management Team.



Appendix 6c			
Planning Policy			
CSNDP9- Conservation Area	LD1, LD4	Y	As with CSNDP4, this policy is quite basic and is covered in more detail by the equivalent Core Strategy policies, making it seem superfluous. It would have greater purpose if it acted as a supplement to the Core Strategy policies, applying them to a local context. For instance, it could require development to incorporate certain design features or materials that conserve and enhance the setting of the Conservation Area. Response: policy redrafted in the light of the comments of the Development Management Team.
CSNDP10- Protected Area of Open Space	LD1, LD3, LD4	Y	
CSINDF91 -16 Oresencentiiom a A Cep en Space	0\$3	Y	

Other comments/conformity issues:

Issues with Core Strategy conformity in this NDP are relatively minor. However, Neighbourhood Planning affords Parishes the opportunity to *supplement* Local Plan policies to reflect their own local needs and aspirations, rather than echoing them. In a number of cases it is clear that this could be exploited better, which would give the policies in question more purpose and make them seem less superfluous.

Response: The Parish Council has endeavoured to introduce locally distinctive elements to some policies. It has also identified potential areas for action by the Parish Council independently of policies and has identified in the supporting text (for example) a fuller range of local services and facilities and environmental assets.

Landscape / Archaeology/ Conservation	No responses received.
Strategic Housing	No responses received.

Economic Development	General comments:
	Cradley and Storridge Neighbourhood Plan appears to be in general conformity to the Core Strategy. It has almost achieved its requirement for housing growth identified in the Core Strategy but is open to working with the Herefordshire Council and developers to identify new and suitable sites, if required.
	Consideration has been giving to the majority of NDP areas up to 2031, however, these are lacking in detail somewhat. The Plan outlines a number of key areas for action (below) and ED comments are alongside each:

Appendix 6c	
Economic Development	10.1 Housing
	The Parish Council will work with Herefordshire Council, and developers where necessary, to ensure that any additional housing growth takes place in the right locations and is of any appropriate standard - almost reached required housing target and agreeable to additional development where appropriate.
	Response: noted.
	10.2 Re-use of Land and Buildings
	The Parish Council will work with residents, owners of land and buildings, and other stakeholders to bring back into economic use any brownfield sites and vacant properties, especially those which make a positive contribution to the character of the area - very encouraging to see but no sites or buildings identified at this stage. It might be worth drawing up a set of criteria to be used when assessing applications for this type of development or refurbishment as well as identify potential sites.
	Response: noted.
	10.3 Economy
	The Parish Council will encourage businesses to improve local employment opportunities - majority of residents travel outside of the parish for employment. What is going to be put in place to improve local employment opportunities? No detail. Examples could include re-use of redundant buildings, office space, small scale manufacturing, live/work.
	Response: amendments to policies CSNDP3 and CSNDP4 cover these points.
	10.4 Facilities
	The Parish Council will work with local organisations and Herefordshire Council to improve facilities and services for local people. The creation of more retail units in the parish will be encouraged. The Plan states that a number of village facilities and services will be run by the community and volunteers - is this sustainable in the long term? What retail sites have been identified?
	Response: the NDP does not actually state this.
	10.5 Natural and Built Environment
	The Parish Council will work with all relevant bodies to ensure that wildlife and the countryside in the parish is protected - no comment.
	10.6 Transport and Communications
	The Parish Council will work to find ways to improve road safety, and address speed and parking issues. High speed broadband in the parish must be a priority - what is being done to progress this if wishing to encourage home working and employment opportunities within the parish?
Page 102	Response: spread of broadband outside the scope of an NDP.



Economic Development	Overall, the vision and objectives within the plan are appropriate for the size of the settlement and growth will be managed at the appropriate level whilst allowing the parish to maintain its rural identify. More detail would be beneficial around the key issues identified that they wish to take forward. Response: noted.
Environmental Health	I refer to the above and would make the following comments with regard to the proposed housing development area identified in the 'Cradley & Storridge Neighbourhood Development Plan- 2011-2031- Consultation Draft-Third Draft-February 2016':
	My understanding is that apart from the two sites referred to throughout the NDP; Pixiefield and Fairlea Close, which have already been granted planning approval, no other specific sites have been identified in this plan and as such I would advise:
	 Given that no other specific sites have been identified in the plan I am unable to provide comment with regard to potential contamination.
	General comments:
	Developments such as hospitals, homes and schools may be considered 'sensitive' and as such consideration should be given to risk from contamination notwithstanding any comments. Please note that the above does not constitute a detailed investigation or desk study to consider risk from contamination. Should any information about the former uses of the proposed development areas be available I would recommend they be submitted for consideration as they may change the comments provided.
	It should be recognised that contamination is a material planning consideration and is referred to within the NPPF. I would recommend applicants and those involved in the parish plan refer to the pertinent parts of the NPPF and be familiar with the requirements and meanings given when considering risk from contamination during development.
	Finally it is also worth bearing in mind that the NPPF makes clear that the developer and/or landowner is responsible for securing safe development where a site is affected by contamination.
	These comments are provided on the basis that any other developments would be subject to application through the normal planning process.
	Response: noted. No action necessary given the acknowledgement in the last sentence.



Appendix 6c

Parks and Countryside	No response received.
Education	No response received.
Transportation and Highways	No response received.
Waste	No response received.

Natural England	NE welcomes proposed policies CSNDP5 Area of Outstanding Natural Beauty and CSNDP6 Local Wildlife Sites. It also identifies and names the five Sites of Special Scientific Interest which lie wholly or partly in the parish. In a separate letter, NE confirms that a Habitats Regulations Assessment will not be required.
	Response: all five SSSIs identified in the Plan. Material on the concept of green infrastructure also added.
Natural England	Support the NDP as a good example of community led planning. Disagree with it on the subject of the value of locally listed buildings.
	Response: on careful reflection, no change.
Malvern Hills AONB	Comprehensive response under the following headings: the special character of Cradley, housing provision and design, non-residential development, landscaping and landscape management, nature conservation, the AONB itself, views and listed buildings.
	Response: detailed scrutiny of the entire plan, resulting in amendments to policies and additions to supporting text.
Turleys, on behalf of local landowners	Representations on behalf of the owners of two parcels of land originally put forward for consideration as potential sites for housing through the Strategic Housing Land Availability Assessment (SHLAA). These sites were assigned the reference numbers HLA024001 and HLAA024003.
	Response: no change, on the grounds that both sites were rejected in the 2009 SHLAA.
	Objection not only to the omission of these sites but also to the draft policies.
End Page 104	Response: no change, on the grounds that the objections raised no issues in addition to those by the Development Management and Planning Policy teams. The draft Plan has incorporated most of their comments, and where it has not done so, reasons have been given.