


Herefordshire Minerals & Waste Local Plan

Publication Draft

Annex A

January 2021



herefordshire.gov.uk

Annex A

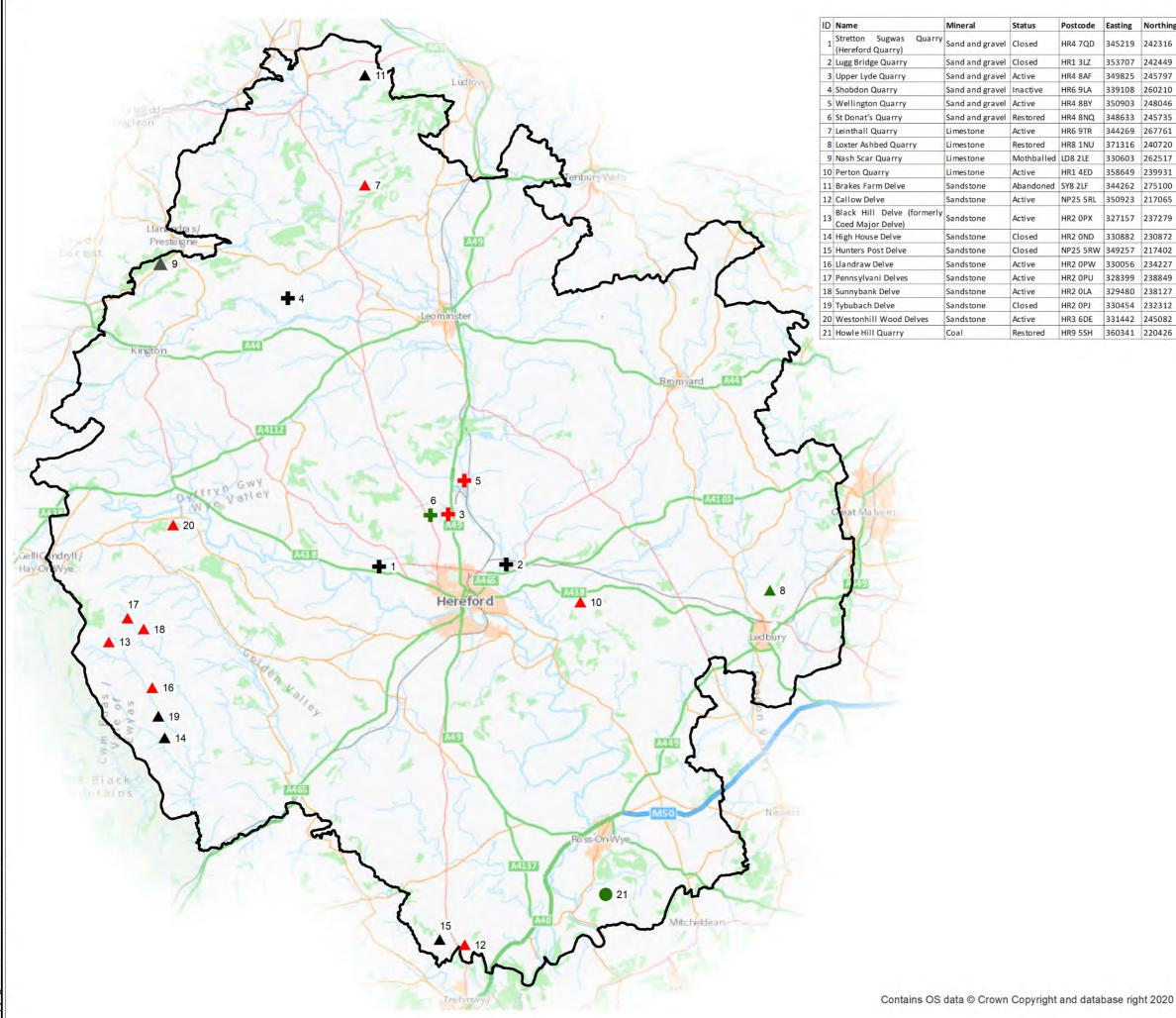
Figure 3 Minerals Sites, 2020

Figure 4 Waste Facilities, 2020

Figure 6 Key Diagram

Figure 7 Minerals Safeguarded Areas including Rail Heads


The contents of this document are all designed to be printed at A3.

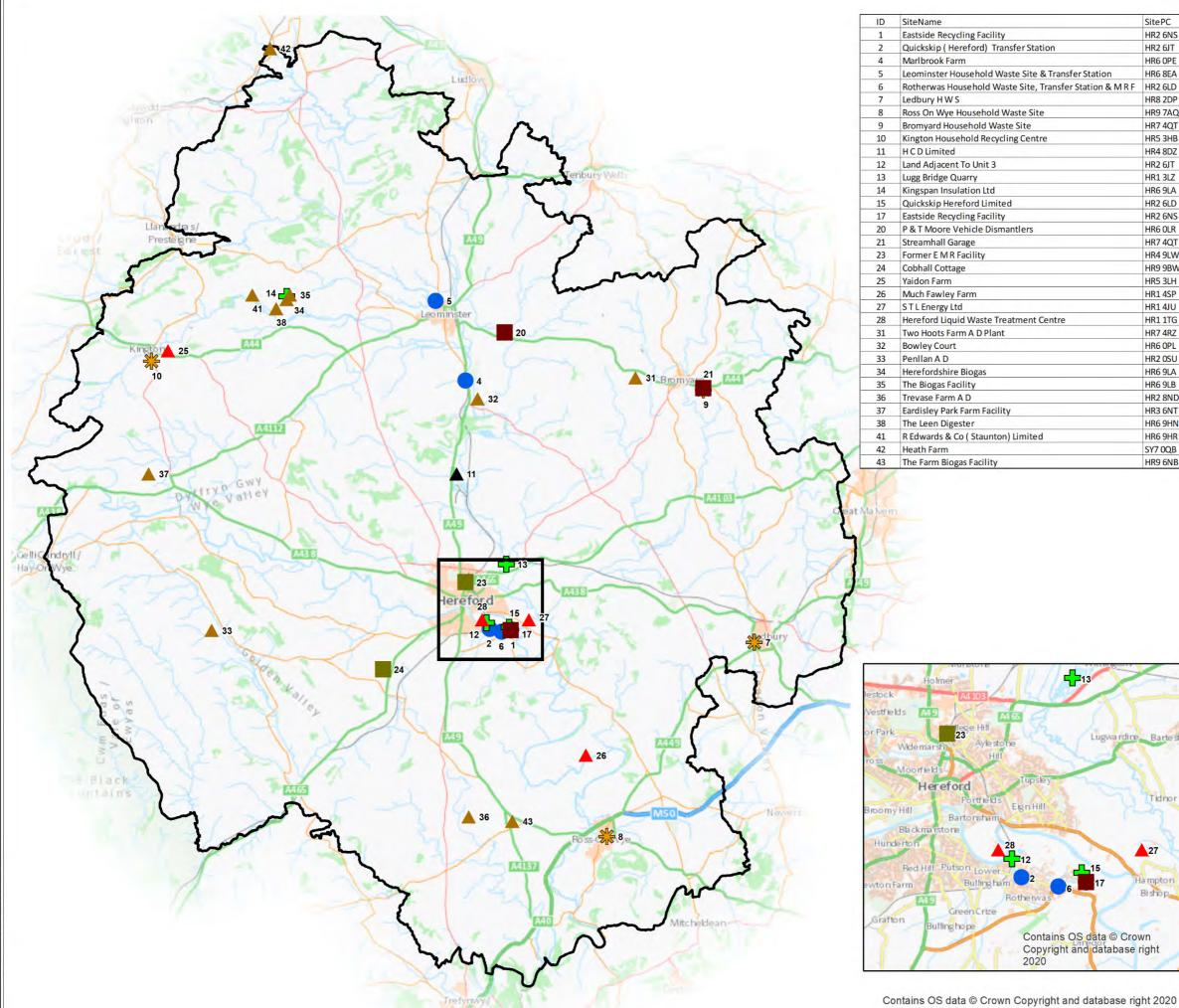


Northing
242316
242449
245797
260210
248046
245735
267761
240720
262517
239931
275100
217065
237279
230872
217402
234227
238849
238127
232312
245082
220426

Herefordshire Minerals and Waste Local Plan

Figure 3 Minerals Sites, 2020





SitePC
HR2 6NS
HR2 6JT
HR6 OPE
HR6 8EA
HR2 6LD
HR8 2DP
HR9 7AQ
HR7 4QT
HR5 3HB
HR4 8DZ
HR2 6JT
HR1 3LZ
HR6 9LA
HR2 6LD
HR2 6NS
HR6 OLR
HR7 4QT
HR4 9LW
HR9 9BW
HR5 3LH
HR1 4SP
HR1 4JU
HR1 1TG
HR7 4RZ
HR6 OPL
HR2 OSU
HR6 9LA
HR6 9LB
HR2 8ND
HR3 6NT
HR6 9HN
HR6 9HR
SY7 OQB
HR9 6NB

Tidnor 27 la mpto n Bishop

Herefordshire Minerals and Waste Local Plan


Figure 4 Waste Facilities, 2020

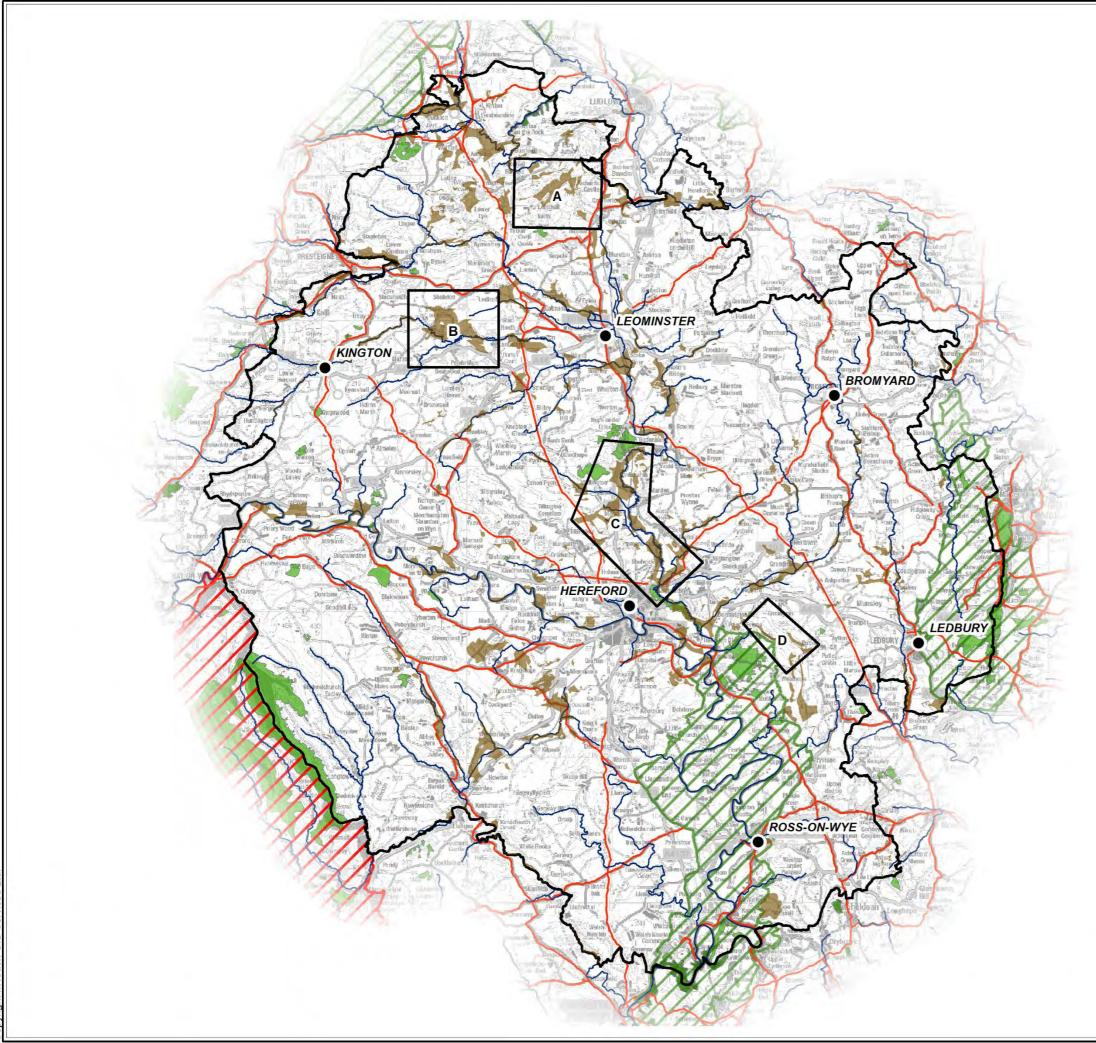
Legend

Waste Facility Type

- Anaerobic Digestion (Farm Waste)
- **Biological Treatment**
- CA Site
- Non-Haz Waste Transfer
- Non-Haz Waste Transfer / Treatment
- **Physical Treatment**
- Car Breaker

- Metal Recycling
- Haz Waste Transfer
- Material Recycling Facility
- Herefordshire County Boundary





pyriaht InTouch GIS Services Lto



Figure 6 Key Diagram

