

Habitats Regulations Assessment

Report for:

Garway Neighbourhood Area

December 2019



Garway Neighbourhood Plan HRA

HRA Screening Assessment

Contents

1	Introduction
	Map of the Neighbourhood Area with European sites shown

- 2 The requirement to undertake Habitats Regulations Assessment of Neighbourhood Plans – Legislative background
- 3 Methodology HRA Stages
- 4 Results of the Initial Scoping Report and qualifying features of European sites
- 5 Description of the Garway Neighbourhood Plan
- Assessment of the 'likely significant effects' of the Garway NDP policies

 Table 1 Colour coding key for Matrix
- 7 Conclusions from the Screening Matrix and if any 'likely significant effects'
- 8 Identification of other plans and projects which may have 'in-combination' effects
- 9 Conclusion
- 10 Next steps

Appendix 1 – Initial Screening Report (October 2014)

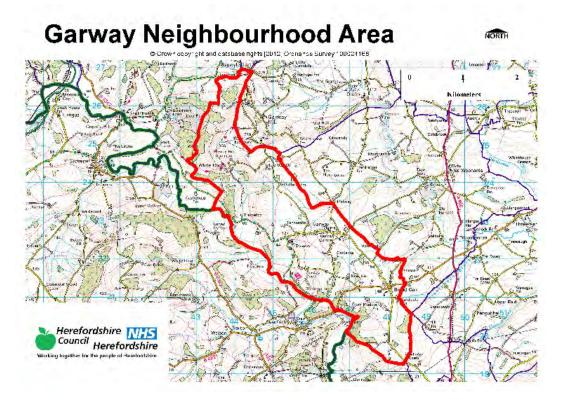
Appendix 2 - Consultation responses to Reg14

Appendix 3 -Re- Screening matrix of modified policies

1 Introduction

1.1 This Screening Assessment relates to a Neighbourhood Development Plan that is considered to be in general conformity with higher level strategic plans, such as the Herefordshire Core Strategy and the National Planning Policy Framework. The screening stage involves assessing broadly whether the final Neighbourhood Plan is likely to have a significant effect on any European site(s).

- 1.2 Garway Parish Council has produced a Neighbourhood Development Plan for Garway, in order to set out the vision, objectives and policies for the development of the area up to 2031. This HRA reviews the draft Garway Plan (November 2019).
- 1.3 The NDP allocates sites has designated a settlement boundary to meet the growth requirements of the strategic policies. It provides general criteria policies that clarify and given more detail to those within the Herefordshire Core Strategy.
- 1.4 This requires a high level screening assessment to build upon the HRA Screening Assessment Report for the Core Strategy. It should be read in combination with the Core Strategy Habitat Regulations Assessment Report and ensures that there will not be any significant impacts upon Natura 2000 sites.
- 1.5 The map below shows Garway Neighbourhood Area to which this assessment related.



2 The requirement to undertake Habitats Regulations Assessment of neighbourhood plans

2.1 The requirement to undertake HRA of development plans was confirmed by the amendments to the "Habitats Regulations" published for England and Wales in July 2007 and updated in 2013. Therefore, when preparing its NDP, Garway Parish Council is required by law to carry out an assessment known as "Habitats Regulations Assessment". It is also a requirement in Regulation 32 schedule 2 of the Neighbourhood Planning Regulations 2012.

- 2.2 Article 6(3) of the EU Habitats Directive provides that:
 Any plan or project not directly connected with or necessary to the management of the [European] site but likely to have a significant effect thereon, either individually or in combination with other plans or projects, shall be subject to appropriate assessment of its implications for the site in view of the site's conservation objectives. In the light of the conclusions of the assessment of the implications for the site and subject to the provisions of paragraph 4, the competent national authorities shall agree to the plan or project only after having ascertained that it will not adversely affect the integrity of the site concerned and, if appropriate, after having obtained the opinion of the general public.
- 2.3 HRA is an impact-led assessment and refers to the assessment of the potential effects of a neighbourhood plan on one or more European sites, including Special Protection Areas (SPAs) and Special Areas of Conservation (SACs):
 - SPAs are classified under the European Council Directive 'on the
 conservation of wild birds' (79/409/EEC; 'Birds Directive') for the protection of
 wild birds and their habitats (including particularly rare and vulnerable
 species listed in Annex 1 of the Birds Directive, and migratory species).
 - SACs are designated under the Habitats Directive and target particular habitats (Annex 1) and/or species (Annex II) identified as being of European importance.
- 2.4 For ease of reference during HRA, general practice has been that these three designations are collectively referred to as either **Natura 2000** or **European sites**. This means that a Screening Assessment is carried out with regard to the Conservation Objectives of the European Sites and with reference to other plans or projects to identify if any significant effect is likely for any European Site.
- 2.5 Herefordshire Council is aware of the recent judgement (People over Wind, Peter Sweetman vs Coillte). The Court of Justice of the European Union (CJEU) ruled that Article 6(3) of the Habitats Directive must be interpreted as meaning that mitigation measures should be assessed within the framework of an appropriate assessment and that it is not permissible to take account of measures intended to avoid or reduce the harmful effects of the plan on a European site at the screening stage. The initial screening undertaken in August 2013 and concluded that a full HRA would be required. Mitigation was not taken into account at this stage.
- 2.6 The purpose of this HRA Report is to detail the findings of the screening and reviewed in terms of the implications of *Sweetman* of the draft NDP.

3 Methodology

- 3.1 Although the Garway NDP is not directly regarding the management of any European sites, it does includes proposals for development which may affect European sites. Therefore, it is necessary under Regulation 102(1)(a) of the Habitats Regulations 2010 to undertake screening for likely significant effects on European sites.
- 3.2 The HRA of neighbourhood plans is undertaken in stages and should conclude whether or not a proposal or policy in a neighbourhood plan would adversely affect the integrity of the site in question. This is judged in terms of the implications of the plan for a site's 'qualifying features' (i.e. those Annex I habitats, Annex II species, and Annex I bird populations for which it has been designated) and are measured with reference to the conservation objectives for those qualifying features as defined by Natural England.

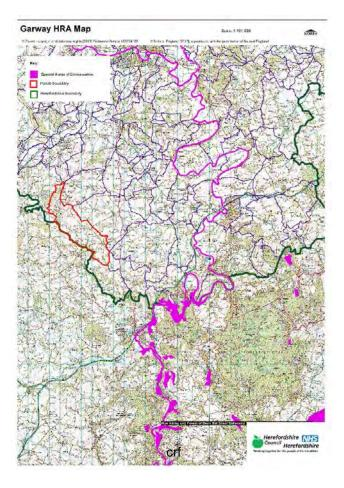
This demonstrates and the filler feet big Council

- 3.3 The first process is to undertake an initial screening report to determine the need to undertake the requirement for a HRA, this initial screening identifies whether the Plan could impact upon any European site that could be within the Neighbourhood Area or nearby.
- 3.4 If a European Site is within the Neighbourhood Area or the Neighbourhood Area could impact upon a European site then this will need to be taken into account and a full screening assessment will need to be undertaken.
- 3.5 The full screening stage consists of a description of the plan, identification of potential effects on European Sites, assessing the effects on European Sites. For Neighbourhood Plans the outcome should demonstrate there are no likely effects upon the European sites. If any likely effects occur then there will need to be amendments to the NDP made and be re-screened until all likely effects have been addressed.

4 Results of the Initial Screening Report and qualifying features of the European Sites

4.1 The initial Screening report (October 2014) found that the Neighbourhood Area is in the hydrological catchment of the River Wye (including the River Lugg) SAC and is 8.26km (within 10km) of the Wye Valley Woodlands SAC. Therefore a full screening assessment is required.

Figure 2 below highlights the location of River Wye (including the River Lugg) SAC, Wye Valley and Wye Valley Woodlands SAC in relation to the neighbourhood area.



4.2 There is also a duty under the Water Framework Directive to ensure that proposals for growth do not adversely affect the river water quality and this included the associated watercourses flowing into the rivers.

Site integrity of the River Wye (including the River Lugg) SAC

- 4.3 The issues associated with maintaining the sites integrity include water levels and flow, water quality, eutrophication (nitrogen enrichment), sedimentation, disturbance and species maintenance.
- 4.4 The River Wye SAC can be sensitive to changes in water quantity and quality. As outlined within the Habitat Regulation Assessment to the Herefordshire Core Strategy, the water supply in this area comes from Dwr Cymru Welsh Water (DCWW) and no likely significant effects on European sites as a result of changes in water quality are expected in relation to the proportional growth outlined with the Herefordshire Core Strategy.
- 4.5 In relation to water quality, Policy SD4 of the Herefordshire Core Strategy indicates that any development should not undermine the achievement of water quality targets within the county's rivers. This should ensure that developments within the area can be accommodated within existing water discharge permits would not be likely to have a significant effect upon the River Wye SAC. This position is confirmed within the HRA of the Core Strategy in April 2015.
- 4.6 The addition of the Nutrient Management Plan for the River Wye SAC will support this policy. DCWW have indicated that there are water pressure issues in the area but the Garway No.3 Fairview WwTW has available headroom to accommodate growth within the Core Strategy. Although located adjacent to the River Wye SAC, the level of phosphate is not an issue which is causing concern within Garway and NMP actions are unlikely to be required.

Site integrity of the Wye Valley and Forest of Dean Bat Sites SAC and Wye Valley Woodlands SAC

- 4.7 The Greater Horseshoe Bat and Lesser Horseshoe bat feature within the Wye Valley and Forest of Dean Bat Sites. The Greater Horseshoe Bat are known to migrate between 20-30km between their summer and winter roosts whereas the Lesser Horseshoe migrate 5km and 10km between their summer and winter roosts. The Lesser Horseshoe Bat is vulnerable to disturbance, noise and vibration, light pollution and habitat lost.
- 4.8 NDPs sites within 10 km of the Wye Valley and Forest of Dean Bat Sites will need to consider development impact to these species and their habitats. NDPs closest to the Wye Valley Woodlands will need to consider: Woodland habitat buffer. Lesser Horseshoe Bat: Old buildings; woodland locations; sheltered valleys, extensive deciduous woods or dense scrub, close to roost sites. In areas of fragmented habitats, linear habitats such as hedgerows are important corridors. Vulnerable to loss or disturbance of both summer and winter roosts and removal of linear habitat.
- 4.8 The issues associated with maintaining the sites integrity include impact of development result in changes in landscape and townscape. As outlined within the Habitat Regulation Assessment to the Herefordshire Core Strategy, impact on European sites is dependent on scale and proximity to the European sites.
- 4.9 In relation to impact on biodiversity and important species, Policy LD2 of the Herefordshire Core Strategy indicates that any development should conserve, restore and enhance biodiversity and geodiversity assets of Herefordshire. Development within close proximity to internationally and local designated sites will need to

incorporate sympathetic design components to enhance their nature conservation interests.

Summary of NDP effect on site integrity

- 4.7 For full details of the two relevant SAC attributes which contribute to and define their integrity and vulnerable data see Appendix 1 of the Garway Initial Screening Report. The Initial Screening Report, October 2014, can be found in Appendix 1 of this HRA report.
- 4.8 This information made it possible to identify the features of each site which determine site integrity, as well as the specific sensitivities of each site, therefore enabling later analysis of how the potential impacts of the Garway Neighbourhood Plan may affect site integrity.
- 4.9 The initial screening assessment indicated that a full screening assessment is required to assessment the likelihood of significant effects on the River Wye (including the River Lugg) SAC, the Wye Valley Woodlands SAC of the policies within the Garway NDP.

5 Description of the Garway Neighbourhood Development Plan

- 5.1 The draft Garway NDP presents detailed policies for development in the Neighbourhood Area, which is equivalent to the group parish boundary, up to 2031. The Plan begins by introducing its preparation and highlighting its issues.
- The NDP then details the vision for the parish over the Plan period together with a number of primary objectives to realise that visions:
 - 1 The Neighbourhood Development Plan defines the Settlement Boundaries where development will be supported.
 - The rural character of both village and countryside will be conserved and enhanced by new development.
 - New development will be integrated into its setting, whether at the heart of the villages, or in the more rural areas.
 - 4 All development will be designed to ensure it has minimal impact on the area's distinctive character and environment.
 - All development will maintain the layout of the villages, taking into account features such as ribbon development and ensuring significant views are protected.
 - 6 Important issues such as access and road safety are taken into account.
 - Rainwater and sewage drainage systems are fit for purpose avoiding risks to health and safety.
 - 8 Distinctive features such as landscape and dark skies are preserved.
 - 9 All development is essential to support the needs of the local community, including affordable housing.
 - 10 Community facilities are protected (such as pubs, school, community centre etc.)

Fire decreased in a contributed by the foundation of the contributed by the contributed b

From these 10 objectives further sub-objectives around housing, environment and facilities have been included to further development of the overall objectives into specific policies.

5.3 The initial options for the NDP (refer to appendix 2) were assessed to determine their environmental impact that could affect the River Wye SAC, the Wye Valley Woodland SAC. Of the four options put forward the 'no NDP / do nothing' option was not considered viable for the parish. All of which indicated towards growth however all the options would be seeking to provide proportional growth in line with the Core strategy and are therefore unlikely to have a significant impact on the three SACs

Option 1 Prepare and NDP
Option 2 Not to prepare an NDP

- As Garway Neighbourhood Plan progressed from options to draft NDP policies, the Plan needed to identify ways in which the least effect on the two European sites could be achieved, alongside taking forward the preferred option from the consultation from the community.
- 5.5 The NDP also sets out 10 general policies on various topics based on the objective headings above, including 2 site allocations within Policy GAR1, these include:

Policy GAR1: New Housing Development in Garway Village

and Broad Oak

Policy GAR2: Design in Garway Parish

Policy GAR3 - Flooding and Drainage

Policy GAR4 - Protecting Local Landscape Character

Policy GAR5 - Dark Skies

Policy GAR6 - Rural Environment and Tranquillity

Policy GAR7- Protecting and Improving Community Facilities

Policy GAR8 – Tourism in Garway Parish

Policy GAR9 - Rural Businesses and Homeworking

Policy GAR10- Highways and Transport

6.0 Assessments undertaken to date of the emerging Garway NDP policies

- 6.1 Regulation 102 of the Habitats Regulations 2010 requires that a Screening Assessment be undertaken, in order to identify the 'likely significant effects' of an NDP. Accordingly, a screening matrix was prepared and this determined the extent to which any of the policies within the Garway NDP would be likely to have a significant effect on the River Wye SAC, Wye Valley Woodlands.
- 6.2 In light of the *Sweetman* case all policies have been reviewed to ensure compliance with the ruling. The finding can be found in appendix 3.
- 6.3 The findings of the screening matrix can be found in the appendix. Colour coding was used to record the likely impacts of the policies on the European site and its qualifying habitats and species as shown in the table 1 below.

Red	There are likely to be significant effects
Green	Significant effects are unlikely

6.4 Following the recent *Sweetman* judgement, it is not permissible to take account of measure intended to avoid or reduce the harmful effects of the plan on the River Wye SAC and Wye Valley Woodlands SAC, at this final screening stage. Any likely significant effects would require an Appropriate Assessment to be required.

Screening of the draft plan (Reg14)

- None of the draft Garway Neighbourhood Plan policies were concluded to be likely to have a significant effect on the River Wye SAC and Wye Valley Woodlands SAC.
- 6.6 Policy LD2 of the Core Strategy indicates that any development should conserve, restore and enhance biodiversity and geodiversity assets of Herefordshire. Development within close proximity to internationally and local designated sites will need to incorporate sympathetic design components to enhance their nature conservation interests.
- 6.7 Garway NDP allocates sites, however the location and scale of the sites have been screened within the policy and seen to have an unlikely significant effect on the Wye Valley Woodlands SAC.
- 6.8 In addition, as any development will require to meet the criteria of Policy LD2, legal opinion has indicated that an AA is not required.. The sites likely impact on the SACs can be determined further at planning application stage when further details of the proposed housing schemes are known.
- 6.9 Dwr Cymru Welsh Water (DCWW) have indicated that there is headroom to accommodate growth within the Core Strategy. Although located adjacent to the River Wye SAC, the level of phosphate is not an issue which is causing concern within Garway and NMP actions are unlikely to be required.
- 6.10 In addition, the Nutrient Management Plan for the River Wye SAC should ensure that development within Herefordshire which can be accommodated within existing water discharge permits would not be likely to have a significant effect upon the River Wye SAC.
- 6.11 No mitigation measures have been included within the screening of the policies of the NDP. Policies of the Core Strategy and the NDP will form part of the development plans. A key requirement of the Core Strategy is to meet the Water Framework Directive.
- 6.12 This review has concluded that the policies are unlikely to result in significant effects on the River Wye SAC and the Wye Valley woodland SAC *It is therefore concluded that the Garway Plan will not have a likely significant effect on the aforementioned three European Sites.*
- 7 Screening of modifications to the NDP (Reg16)
- 7.1 The submission Garway NDP has been revised following the Reg14 consultation. No additional objectives have been added or amended. Three policies have been amended. These changes have been minor in nature and do not affect the stance of the policies. However, these two changes have added new criteria or removed areas of text and therefore these changes have been reassessed.
- 7.2 The following policies have been reassessed:
 - Policy GAR1
 - Policy GAR7

- 7.3 No mitigation measures have been included within the screening of the policies of the NDP. Policies of the Core strategy and the NDP will form part of the development plan. A key requirement of the Core Strategy is to meet the Water Framework Directive.
- 7.4 Legal opinion following the Sweetman case has indicated that in areas where there is adequate sewerage treatment works capacity and where Policy SD4 would apply to developments, then no likely significant effect could be concluded with regards to the NDP and there is no requirement for NDPs to include additional mitigation.
- 7.5 This review and rescreening have been found to be unlikely to result in significant effects on the River Wye SAC and the Wye Valley Woodlands SAC. It is therefore concluded that the modifications made have not resulted in any policy changes that would mean that the **Garway NDP would not have a likely significant effect on the aforementioned three European Sites**.
- 8 Identification of other plans and projects which may have 'in-combination' effects
- 8.1 There are a number of potentially relevant plans and projects which may result in incombination effects with the Core Strategy across Herefordshire, these plans have been reviewed and can be found in Appendix 2 of the publication of the Herefordshire Local Plan Core Strategy Habitats Regulations Assessment (Oct 2015).
- 8.2 It is seen that as this NDP does not go over and beyond the requirements set out in the Core Strategy.
- 8.3 Adjacent neighbourhood plans include Ewyas Harold (made), Orcop and St Weonards (drafting), Welsh Newton (made). These plans have not gone over and beyond the requirements set out within the Core Strategy for their area.
- 8.4 The HRA for the Core Strategy also identifies that both the Water Cycle Study for Herefordshire, which indicates the potential for planned water abstraction requirements combined with pressures on European Sites from the Core Strategy policies, and the work on the Nutrient Management Plan, to ensure the favourable conservation status of the SAC in respect of phosphate levels as soon as possible and at the latest by 2027, have both been considered as part of the in-combination assessment.
- 8.5 It is unlikely that the Garway Plan will have any in-combination effects with any plans from neighbouring parish councils as the level of growth proposed is the same as that proposed for the Ross-on-Wye Housing Market Area in the Herefordshire Core Strategy.

9.0 Conclusion

9.1 With reference to sections 6 to 9 above, the NDP will not have a likely significant effect on the River Wye SAC and the Wye Valley Woodland SAC.

10.0 Next steps

10.1 This report will be published alongside the submission Garway NDP and the earlier HRA reports. This will be subject to consultation with the statutory bodies prior to the examination.

Appendix 1



Initial Habitat Regulations Assessment and Strategic Environmental Assessment Screening Notification

The Neighbourhood Planning (General) Regulation 2012 (Reg. 32)

Conservation of Habitats and Species Regulations 2010 (d)

Neighbourhood Area:	Garway Neighbourhood Area	
Parish Council:	Garway Parish Council	
Neighbourhood Area Designation Date:	22/11/2012	

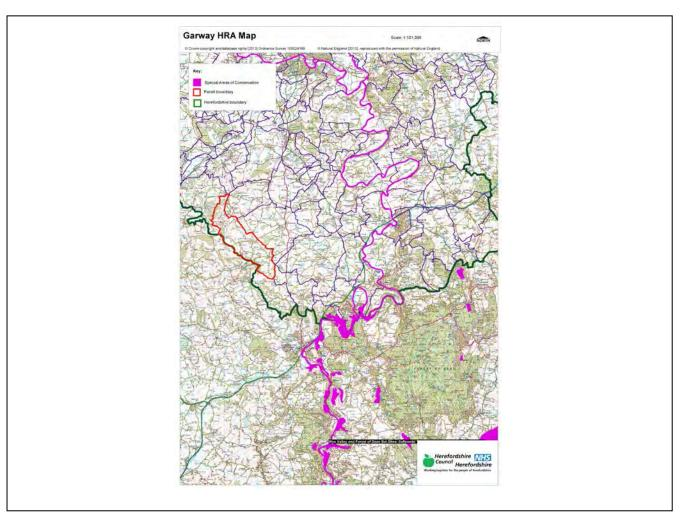
Introduction

This Initial Habitat Regulations Assessment (HRA) and Strategic Environmental Assessment (SEA) Screening has been undertaken to assesses whether any European sites exist within or in proximity to the neighbourhood area which could be affected by any future proposals or policies.

Through continual engagement the outcomes of any required assessments will help to ensure that proposed developments will not lead to Likely Significant Effects upon a European Site or cause adverse impacts upon other environmental assets, such as the built historic or local natural environment.

This document is copyright of Herefordshire Council, please contact the Neighbourhood Planning team if you wish to reuse it in whole or part

HRA Initial Screening: Map showing relationship of Neighbourhood Area with European Sites (not to scale)



Initial HRA Screening

River Wye (including the River Lugg) SAC:

Does the Neighbourhood Area have the River Wye (including the River Lugg) in or next to its boundary?	N	The River Wye is 8km away from the Parish
Is the Neighbourhood Area in the hydrological catchment of the River Wye (including the River Lugg) SAC?	Y	The east of the Parish is within River Wye hydrological catchment area.
If yes above, does the Neighbourhood Area have mains drainage to deal with foul sewage?	Υ	There is mains drainage at Garway

Downton Gorge SAC:

Is the Neighbourhood Area within 10km of Downton Gorge SAC?	N	Downton Gorge is 44.6km away from the Parish
---	---	--

River Clun SAC:

Does the Neighbourhood Area include: Border	N	River Clun does not border the Parish
Group Parish Council or Leintwardine Group Parish Council?		

Usk Bat Sites SAC:

Is the Neighbourhood Area within 10km of the	N	Usk Bat Sites are 25.8km away from the
SAC boundary?		Parish

Wye Valley & Forest of Dean Bat Sites SAC:

Is the Neighbourhood Area within 10km of any of the individual sites that make up the Wye Valley &	The Group Parish is 16.4km away from Wye Valley and Forest of Dean Bat Sites
Forest of Dean Bat Sites?	

Wye Valley Woodlands SAC:

Is the Neighbourhood Area within 10km of any of the individual sites that make up the Wye Valley	The Parish is 8.26km away from the Wye Valley Woodlands
Woodlands Site?	

HRA Conclusion:

The assessment above highlights that the following European Sites will need to be taken into account in the future Neighbourhood Development Plan for the Garway Neighbourhood Area and a Full HRA Screening will be required.

European Site

(List only those which are relevant from above)

River Wye (including the River Lugg) SAC

Wye Valley Woodlands SAC

Strategic Environmental Assessment Initial Screening for nature conservation landscape and heritage features

The following environmental features are within or in general proximity to the Garway Neighbourhood Area and would need to be taken into account within a Strategic Environmental Assessment. In addition, the NDP will also need to consider the other SEA topics set out in Guidance Note 9a to ensure that the plan does not cause adverse impacts.

SEA features	Total	al Explanation	
Air Quality Management Areas	0	There are no AQMA's within the Group Parish	N
Ancient Woodland	10	Burnt House Wood; Charity Orls Wood; Copse Wood; Little Corras Wood; Castlefield Wood; Oldfield Coppice; Cockshoot Wood; Newhouse Wood; Daren Wood; Nantywain Wood	Y
Areas of Archaeological Interest	0	There are no AAI's within the Parish	N
Areas of Outstanding Natural Beauty	0	There is no AONB's within the Parish	N
Conservation Areas	0	There are no Conservation Areas within the Parish	N
European Sites	0	There are no SAC's within the Parish	N
Flood Areas		Flood Zones follow the River Monnow along the eastern border of the Parish	Υ
Listed Buildings	Numerous	There are numerous Listed Buildings scattered throughout the Parish	Y
Local Sites (SWS/SINCs/RIGS)	8 (SWS)	Burnt House Wood; Garway Hill Common; Castlefields and Little Corras Wood; Garway Common; Cockshoot Wood; Daren Brook; Daren Wood; Nantywain Wood	Y
Long distance footpaths/trails	1	Herefordshire Trail	Υ
Mineral Reserves	0	There are no Minerals Reserves Sites within the Parish	N
National Nature Reserve	0	There are no NNR's within the Parish	N
Registered & Unregistered parks and gardens	1 Registered 1 Unregistered	Registered: Kentchurch Court Unregistered: Glenmorrow	Y
Scheduled Ancient Monuments	1	Garway Dovecote	Υ
Sites of Special Scientific Interest	0	There are no SSSI's within the Parish	N

Decision Notification:

The initial screening highlights that the Neighbourhood Development Plan for the Garway Neighbourhood Area:

a) Will require further environmental assessment for Habitat Regulations Assessment and Strategic Environmental Assessment.

Assessment date: 05/06/2013

Assessed by: James Latham

Appendix 1: European Sites

The table below provides the name of each European Site, which has been screened in for the purposes of neighbourhood planning in Herefordshire; includes their site features of integrity; and vulnerability data. This is based on the sites individual features of integrity and their vulnerabilities, which could include distance criteria. This has been used in identifying which parishes are likely to require a full HRA Screening of their future Neighbourhood Development Plan, to establish if their plan might have Likely Significant Effects on a European Site.

Downton Gorge

Site Features: *Tilio-Acerion* forests of slopes, screes and ravines

Vulnerability data: 10km for air quality associated with poultry units or other intensive agricultural practices.

River Clun

Site Features: Freshwater pearl mussel Margaritifera margaritifera

Vulnerability data: Water quality is important to maintain the site feature. Parishes either side of the River Clun will be affected.

River Wye

Site Features: Water courses of plain to montane levels with the *Ranunculion fluitantis* and *Callitricho-Batrachion* vegetation. Transition mires and quaking bogs. White-clawed (or Atlantic Stream) crayfish *Austropotamobius pallipes*. Sea lamprey *Petromyzon marinus*. Brook lamprey *Lampetra planeri*. River lamprey *Lampetra fluviatilis*. Twaite shad *Alosa fallax*. Atlantic salmon *Salmo salar*. Bullhead *Cottus gobio*. Otter *Lutra lutra*. Allis shad *Alosa alosa*

Vulnerability data: Proximity: Developments should not be within 100m of the designated bank. Some developments beyond 100m may also have impacts based on proximity and these issues should be addressed where possible when developing NDP policy and choosing site allocations.

Water Quality: Within the whole catchment of the River Wye, which includes the River Lugg, mains drainage issues with regards to water quality are being resolved through the Core Strategy / Local Plan and development of a Nutrient Management Plan. Welsh Water should be consulted to ensure that the proposed growth will be within the limit of their consents.

Otters: "An otter will occupy a 'home range', which on fresh waters usually includes a stretch of river as well as associated tributary streams, ditches, ponds, lakes and woodland. The size of a home range depends largely on the availability of food and shelter, and the presence of neighbouring otters. On rivers, a male's home range may be up to 40km or more of watercourse and associated areas; females have smaller ranges (roughly half the size) and favour quieter locations for breeding, such as tributary streams.

Otters without an established home range are known as 'transients'. They are mostly juveniles looking for a territory of their own, or adults that have been pushed out of their territories. Transient otters may use an area for a short while, but they will move on if conditions are not suitable or if they are driven away by resident otters. Transients will have been important in extending the range of otters, but they are very difficult to identify from field signs.

Within a home range an otter may use many resting sites. These include above-ground shelters, such as stands of scrub or areas of rank grass, and underground 'holts' – for example, cavities under tree roots and dry drainage pipes."

(Source: EA website: http://www.environmentagency.gov.uk/static/documents/Business/Otters the facts.pdf accessed 09/04/2013)

Usk Bat Site

Site Features: Annex I habitats present as a qualifying feature, but not a primary reason for site selection: European dry heaths, Degraded raised bogs still capable of natural regeneration, Blanket bogs, Calcareous rocky slopes with chasmophytic vegetation, Caves not open to the public, *Tilio-Acerion* forests of slopes, screes and ravines. Annex II species of primary reason for site selection: Lesser horseshoe bat *Rhinolophus hipposideros*, UK population 5%, although it is suggested this is an underestimate.

Vulnerability data: Lesser Horseshoe bats are known to migrate between 5km and 10km between their summer and winter roosts. The Lesser Horseshoe Bat is vulnerable to disturbance; light pollution; and habitat loss. Check with the planning ecologist for other issues.

Wye Valley and Forest of Dean Bat Sites

Site Features: Annex II species that are a primary reason for site selection: Lesser horseshoe bat *Rhinolophus hipposideros*. Greater horseshoe bat *Rhinolophus ferrumequinum*

Vulnerability data: Lesser Horseshoe bats are known to migrate between 5km and 10km between their summer and winter roosts. The Lesser Horseshoe Bat is vulnerable to disturbance; light pollution; and habitat loss. Check with the planning ecologist for other issues.

Greater Horseshoe bats are known to migrate between 20-30km between their summer and winter roosts.

NDPs closest to the European Site will need to consider:

Woodland habitat buffer.

Lesser Horseshoe Bat: Old buildings; woodland locations; sheltered valleys, extensive deciduous woods or dense scrub, close to roost sites. In areas of fragmented habitats, linear habitats such as hedgerows are important corridors. Vulnerable to loss or disturbance of both summer and winter roosts and removal of linear habitat.

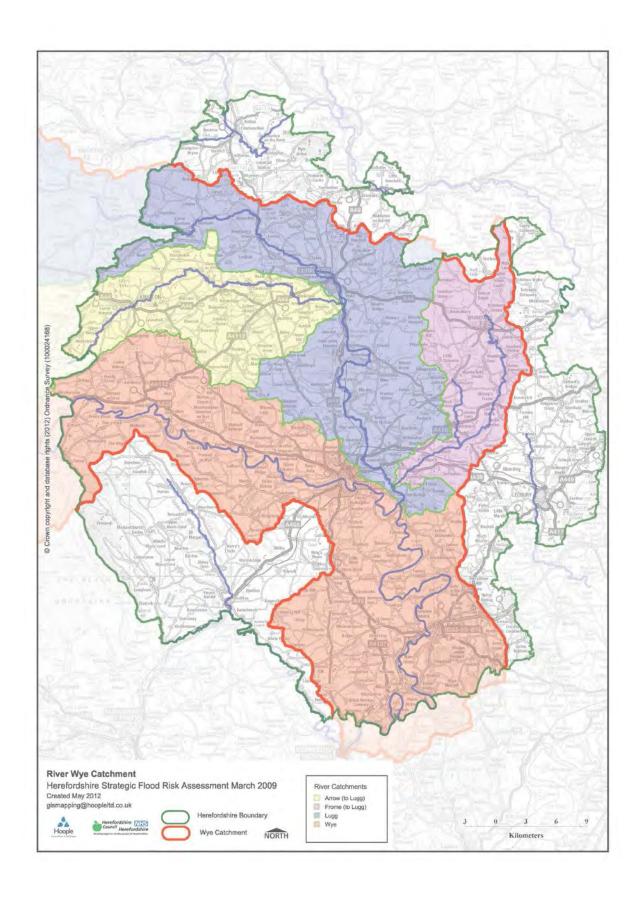
Greater Horseshoe Bat: Large buildings, pasture, edge of mixed deciduous woodland and hedgerows. Mixed land-use especially south-facing slopes, favours beetles, moths and insects they feed on. During the winter they depend on caves, abandoned mines and other underground sites for undisturbed hibernation. A system/series of sites required. Vulnerable to loss of insect food supply, due to insecticide use, changing farming practices and loss of broad-leaved tree-cover and loss / disturbance of underground roosts sites.

Wye Valley Woodlands

Site Features: Annex I habitats that are a primary reason for site selection: Beech forests *Asperulo-Fagetum, Tilio-Acerion* forests of slopes, screes and ravines, *Taxus baccata* woods of the British Isles. Annex II species present as a qualifying feature, but not a primary reason for site selection: Lesser horseshoe bat *Rhinolophus hipposideros*, 51-100 residents

Vulnerability data: Lesser Horseshoe bats are known to migrate between 5km and 10km between their summer and winter roosts. The Lesser Horseshoe Bat is vulnerable to disturbance; light pollution; and habitat loss. Check with the planning ecologist for other issues. NDPs closest to the European Site will need to consider: Woodland habitat buffer. Lesser Horseshoe Bat: Old buildings; woodland locations; sheltered valleys, extensive deciduous woods or dense scrub, close to roost sites. In areas of fragmented habitats, linear habitats such as hedgerows are important corridors. Vulnerable to loss or disturbance of both summer and winter roosts and removal of linear habitat.

Appendix 2: Wye Catchment Map



Appendix 2

Appendix 2: HRA Consultation Feedback

This consultation feedback is **only** for comments received on the HRA of the Neighbourhood Development Plan

Parish Council Name: Garway

Neighbourhood Development Plan Name: Garway NDP

Details of consultation: Regulation 14 Draft Plan consultation

Consultation date: 23 January to 6 March 2019

Response Date	Consultee	Summary of Comments	Response to Comments

No comments on the HRA were received.

This document is copyright of Herefordshire Council, please contact the Neighbourhood Planning team if you wish to reuse it in whole or part.

Appendix 3

Table 3: HRA Screening of Significant Changes (Objectives, Options and Policies) following Draft Plan Consultation

Parish Council Name: Garway

NDP Title: Garway NDP

Date undertaken: December 2019

NDP objectives, options and policies significantly	HRA Screening of significant changes (objectives, options and policies) following Draft Plan Consultation					
changed following Draft Plan Consultation	Likely activities (operations) to result as a consequence of the significant change to the objective, option or policy	Likely effect if changed objective, option or policy is implemented. Could it have LSE on any European Site? (Yes/No, with reasons) (If no, progress onto next objective/option/policy. If yes, progress onto next set of columns in row)	European Sites potentially affected (Refer to Initial Screening)	Potential mitigation measures to be considered through redraft of changed objective, option or policy and as necessary, to be considered as part of Appropriate Assessment of these changes	If recommendations are implemented, would it be possible that the changes would result in no likely significant effect? (Yes/No, with reasons)	
Policies						
GAR1	New Housing Development in Garway Village and Broad Oak. Increase in vehicle traffic. Increased demand for	Small scale development proposed. Unlikely that there will be any significant effects on the European Site. All developments are required to meet the criteria of Policy LD2 to	River Wye (including River Lugg) SAC Wye Valley Woodlands SAC	No	No, implementation of Core Strategy policy SD4, LD2, SD1 and to grant planning permission will ensure water quality issues are addressed.	

This document is copyright of Herefordshire Council, please contact the Neighbourhood Planning team if you wish to reuse it in whole or part.

	water abstraction and sewage treatment.	protect biodiversity and wildlife, and SD4 which seeks to ensure water quality of the SAC is not detrimentally effected.			
GAR7	Protecting and Improving Community Facilities Increased demand for water abstraction and sewage treatment.	Any developments near the River Wye will need to take account of the water quality and flooding issues. Developments of this scale are unlikely to have any significant effects given the safeguards within Core Strategy policy SD3 and SD4.	River Wye SAC Wye Valley Woodlands SAC	No	No. The implementation of Core Strategy policy SD4, LD2, SD1 to grant planning permission will ensure water quality issues are addressed.

This document is copyright of Herefordshire Council, please contact the Neighbourhood Planning team if you wish to reuse it in whole or part.